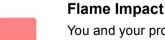


Bush Fire Survival Map



Conargo

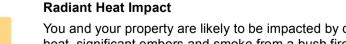
What is Your Bush Fire Threat?



bush fire.

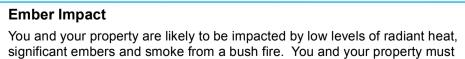
You and your property are likely to be directly impacted by flame, deadly levels of radiant heat, significant embers and smoke from a bush fire. The risk of death and property destruction from bush fire is greatest within this zone. Leaving early is your safest option.



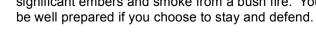


You and your property are likely to be impacted by deadly levels of radiant heat, significant embers and smoke from a bush fire. You and your property must be well prepared if you choose to stay and defend.









Be Aware Embers can cause fires kilometres from the main fire and can impact on houses up to one hour before the fire arrives and several hours after the fire has passed. It only takes one ember to ignite your house and property. Ensure that you and

your property are well prepared and monitor your property carefully during a



A well designed and prepared building will provide more protection against bush fire.

Your Bush Fire Survival Options



Stay informed about local fire conditions. Check the NSW RFS website or listen to the local emergency radio broadcaster for information on the Fire Danger Rating and Bush Fire Alert Level.



and are based on an Extreme Fire Danger Rating. Information provided on this map is not to be used for building / planning purposes.



The Three Bush Fire Alert Levels.





Other NSP Options:

Jerilderie

Your nearest NSP is located at:

Conargo Hall Carpark, Conargo Road Conargo

Deni Ute Muster Site, Conargo Road Deniliquin

Neighbourhood Safer Place

Neighbourhood Safer Places are a *Place of Last Resort* during a bush fire. Have you identified a Neighbourhood Safer Place and Other Safer

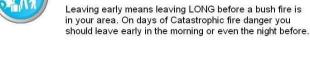


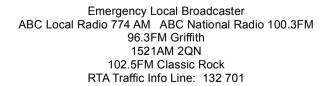
Main Road Roads may become impassable during a bush fire



PRODUCTION INFORMATION

Map Projection: GCS GDA 1994





KEEP YOURSELF INFORMED

Monash Park, Corner of Bolton and Mahonga Streets





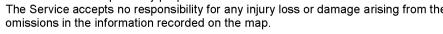
Print Date / Time: 05/01/2015 Produced by: NSWRFS CSC-South K White

Base Data: LPMA Casastre and Topo Database



WARNING INFORMATION

- 1. This map has been prepared by the NSW Rural Fire Service ("The Service") using data supplied to it by other agencies and entities. See the "Data Dictionary" for further information about the sources of this data. 2. The Service has not verified or checked the data used to prepare this map. The map may contain errors and omissions. The
- Service has not made any attempt to ground truth the map. 3. There will be a margin of error in relation to the location of features recorded on the map. The Service is unable to specify
- the extent or magnitude of that margin of error. 4. Significant changes may have occurred;
- i. In the time between which the data was originally collected and the map produced; and ii. Since the map was produced 5. Users must, wherever possible, ground truth the map before relying on it or the accuracy of the map or the information
- recorded on the map for any purpose. 6. The Service accepts no responsibility for any injury loss or damage arising from the use of this map or any errors or



Have you prepared your Bush Fire Survival Plan? Download a copy of the Bush Fire Survival Plan from www.rfs.nsw.gov.au