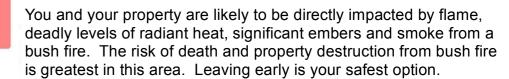


# Bush Fire Survival Map



## Red Head Villages CPP **Berringer Lake**

## What is Your Bush Fire Threat?





### Radiant Heat Impact

You and your property are likely to be impacted by deadly levels of radiant heat, significant embers and smoke from a bush fire. You and your property must be well prepared if you choose to stay and defend.



## Ember Impact

You and your property are likely to be impacted by lower levels of radiant heat, significant embers and smoke from a bush fire. You and your property must be well prepared if you choose to stay and defend.



#### Be Aware

Embers can cause fires kilometres from the main fire and can impact on houses up to one hour before the fire arrives and several hours after the fire has passed. It only takes one ember\_ to ignite your house and property. Ensure that you and your property are well prepared and monitor your property carefully during a bush fire.



NOTE: Impact areas have been prepared at a community level and are based on an Extreme Fire Danger Rating. Information provided on this map is not to be used for building / planning purposes.

A well designed and prepared building will provide more protection against bush fire.



-Manyana Community Hall

-Milton Showgrounds

Cnr The Barbette & The Palisade, Manyana

## **Neighbourhood Safer Place**

Neighbourhood Safer Places are a *Place of Last* a Neighbourhood Safer Place and Other Safer Locations in your Bush Fire Survival Plan? Your nearest NSP are located at:

#### Main Road Roads may become impassable during a bush fire Your safest option is to Leave Early.

Leave Early

Leaving early means leaving LONG before a bush fire is

# in your area. On days of Catastrophic fire danger you

## **Your Bush Fire Survival Options**

Know the Fire Danger Rating

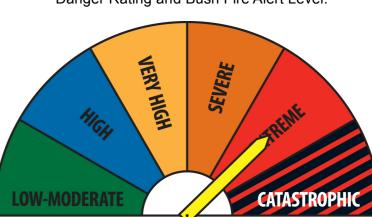


Stay and Defend a Well **Prepared Property** 

**Leave Early** 

Have a Back Up Plan!

Stay informed about local fire conditions. Check the NSW RFS website or listen to the local emergency radio broadcaster for information on the Fire Danger Rating and Bush Fire Alert Level.



WATCH AND AC EMERGENCY WARNING

The needle indicates the Fire Danger Rating.

PREPARE.

The Three Bush Fire Alert Levels.

## SURVIVE.

## **KEEP YOURSELF INFORMED**

Emergency Local Broadcaster ABC Local Radio 95.7FM/ 97.3FM / 90 9FM/603AM Power FM 94.9FM 2ST 106.7FM RTA Traffic Info Line: 132 701 www.facebook.com/nswrfs

www.twitter/nswrfs





## PRODUCTION INFORMATION

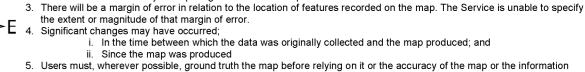
Base Data: LPMA Casastre and Topo Database Map Projetion: GCS GDA 1994

Produced by: K White NSWRFS PESC-South

BFMC Approval: 08/03/2017

## WARNING INFORMATION

 This map has been prepared by the NSW Rural Fire Service ("The Service") using data supplied to it by other agencies and entities. See the "Data Dictionary" for further information about the sources of this data. The Service has not verified or checked the data used to prepare this map. The map may contain errors and omissions. The Service has not made any attempt to ground truth the map.



recorded on the map for any purpose. 6. The Service accepts no responsibility for any injury loss or damage arising from the use of this map or any errors or omissions in the information recorded on the map.

FIRE HAS A PLAN DO YOU?

Get prepared for the Bush Fire Season and make your Bush Fire Survival Plan Now. Go to www.myfireplan.com.au and discuss with your family what to do if a fire starts near you.