Annex A to Bush Fire Coordinating Committee Policy No. 1/2008 Bush Fire Risk Management

Blue Mountains Bush Fire Management Committee



Bush Fire Risk Management Plan

Bush Fire Coordinating Committee –Policy No 1/2008 Adopted by the Bush Fire Coordinating Committee – Minute No.24/2008

Contents

Glossary	6
Chapter 1. Introduction	8
1.1 Background	8
1.2 Aim and Objectives	8
1.3 Description of the Blue Mountains BFMC and Greater Blue Mountains World Heritag	e Areas 9
1.3.1 Location and land tenure	9
1.3.2 Climate and bush fire season	
1.3.3 Population and demographic information	
1.3.4 History of bush fire frequency and ignition cause	10
Chapter 2. Identifying and Assessing the Bush Fire Risk	12
2.1 Process	12
2.2 Communication and Consultation	12
2.3 Identifying the Bush Fire Risk	13
2.3.1 Assets	13
2.3.2 Assessing the Bush Fire Risk - Consequence	14
2.3.3 Assessing the Bush Fire Risk - Likelihood	15
2.3.4 Identifying the level of risk	15
2.3.5 Evaluating the Bush Fire Risk	15
2.3.6 Prioritising Treatments	15
2.3.7 Risk Acceptability	16
Chapter 3. Treating the Risk	17
3.1 Bush Fire Management Zones	17
3.2 BFMC Wide Treatments	19
3.3 Asset Specific Treatments	20
3.4 Fire Thresholds	22
3.5 Annual Works Programs	22
3.6 Implementation	23
Chapter 4. Performance Monitoring and Reviewing	24
4.1 Review	24
4.2 Monitoring	24
4.3 Reporting	24

4.4 Performance Measurements	24
Appendices	25
Appendix 1 Community Participation Strategy	26
1. The Community Participation Strategy	26
1.1 Who developed this community participation strategy?	26
2. Our target audience	27
3. Our issues to be communicated	27
4. Communication methods	28
5. How much consultation will be undertaken in the review of the current Plan?	29
Appendix 2 Review of the Southern Strategic Corridor (SSC)	30
Appendix 3 Asset Register	31
Appendix 4 Treatment Register	47
Appendix 5 Maps	66

List of Tables

Table 1.1 Land Tenure	9
Table 3.1 Bush Fire Management Zones: Purpose, objectives and characteristics	18
Table 3.2 Asset specific treatments used in the Blue Mountains BFMC area	21
Table 3.3 Times between Fire Thresholds for Vegetation Categories in Years	22

List of Figures

re 2.1 Overview of the risk assessment process12
--

Authorisation

In accordance with Part 3 Division 4 of the Rural Fires Act 1997, this Plan has been prepared by the Blue Mountains Bush Fire Management Committee and has been endorsed at the BFMC meeting on 13th November 2014 for submission to the Bush Fire Coordinating Committee.

BUSA

Recommended

uder 5-1-2015

Chairperson Blue Mountains Bush Fire Management Committee WALES

Approved On behalf of the NSW Bush Fire Coordinating Committee

Amendment List

Amendment		Entered		
Number	Date	Signature Date		

Glossary

Assets: anything valued by the community which includes, but not limited to: houses; crops; heritage buildings and places; infrastructure; the environment; businesses; and forests that may be at risk from bush fire.

Bush Fire: a general term used to describe fire in vegetation, including grass fire.

Bush Fire Hazard: the potential severity of a bush fire, which is determined by fuel load, fuel arrangement and topography under a given climatic condition.

Bush Fire Risk: the chance of a bush fire igniting, spreading and causing damage to the community or the assets they value.

Bush Fire Risk Management: a systematic process that provides a range of treatments which contribute to the well being of communities and the environment, which suffer the adverse effects of wildfire/bush fire.

Bush Fire Threat: potential bush fire exposure of an asset due to the proximity and type of a hazard and the slope on which the hazard is situated.

Consequence: the outcome or impact of a bush fire event.

Display area: geographic area determined by the Bush Fire Management Committee which is used to provide a suitable area and scale for community participation and mapping display purposes.

Fire Fighting Authorities: the NSW Rural Fire Service, Fire and Rescue NSW, the National Parks and Wildlife Service and Forests NSW.

Fire Threshold: the upper and lower time limits or range of fire intervals recommended to support ecologically sustainable fire management of native vegetation.

Likelihood: the chance of a bush fire igniting and spreading.

Major Bush Fire: a bush fire that requires the attendance of multiple brigades, or causes damage to property or injury to one or more persons.

Recovery costs: the capacity of an asset to recover from the impacts of a bush fire.

Risk Acceptance: an informed decision to accept the consequences and the likelihood of a particular risk.

Risk Analysis: a systematic process to understand the nature of and to deduce the level of risk.

Risk Assessment: the overall process of risk identification, risk analysis and risk evaluation.

Risk Identification: the process of determining what, where, when, why, and how something could happen.

Risk Treatment: the process of selection and implementation of measures to modify risk.

Vulnerability: the susceptibility of an asset to the impacts of bush fire.

Chapter 1. Introduction

1.1 Background

Under the *Rural Fires Act 1997*, the Bush Fire Coordinating Committee (BFCC) must constitute a Bush Fire Management Committee (BFMC) for each area in the State that is subject to the risk of bush fires. Each BFMC is required to prepare and submit to the BFCC a draft Bush Fire Risk Management Plan (BFRMP) for approval.

A BFRMP is a strategic document that identifies community assets at risk and sets out a five-year program of coordinated multi-agency treatments to reduce the risk of bush fire to the assets. Treatments may include such things as mechanical hazard reduction (e.g. slashing, mowing), hazard reduction burning, grazing, community education and fire trail maintenance.

Annual programs to implement the treatments identified in this Plan will be undertaken by the relevant land managers and fire fighting authorities.

In exercising its functions under the *Rural Fires Act 1997*, including the preparation of a draft BFRMP, the Blue Mountains BFMC is required to have regard to the principles of ecologically sustainable development (ESD).

This document and the accompanying maps together form the BFRMP for the Blue Mountains BFMC area.

This BFRMP has been prepared by the Blue Mountains BFMC and covers both public and private lands. This BFRMP must be reviewed and updated within each successive five-year period from the constitution of the BFMC.

The BFCC recognises that climate change has the potential to increase bush fire risk. The risk assessment process applied in this BFRMP is based on current climatic conditions. The BFCC will monitor information on climate change and will modify the process when necessary.

1.2 Aim and Objectives

The aim of this BFRMP is to minimise the risk of adverse impact of bush fires on life, property and the environment.

The objectives of this BFRMP are to:

- reduce the number of bush fire ignitions that cause damage to life, property and the environment;
- manage fuel to reduce the rate of spread and intensity of bush fires, while minimising environmental and ecological impacts;
- reduce the community's vulnerability to bush fires by improving its preparedness;
- effectively contain fires which have the potential to cause damage to life, property and the environment.

1.3 Description of the Blue Mountains BFMC and Greater Blue Mountains World Heritage Areas

1.3.1 Location and land tenure

The Blue Mountains BFMC area is located 55 kilometres west of the Sydney Metropolitan Area and stretches to 95 kilometres from Sydney GPO, New South Wales, and includes the Local Government Area of Blue Mountains City Council.

The Blue Mountains settlements are mostly confined to a narrow plateau / ridge system gradually rising from the Cumberland Plain to the Great Dividing Range north of Lithgow. The climate, terrain, vegetation and development pattern varies along this plateau. The exception is the Megalong Valley which is below the escarpment. The settlements border the Blue Mountains National Park which is part of the Greater Blue Mountains World Heritage Area (GBMWHA).

The GBMWHA was inscribed on the World Heritage List in 2000. The area was listed because it:

- Possesses outstanding examples of ecological and biological processes significant in the evolution of ecosystems and communities of plants and animals; and
- Contains important and significant natural habitats for the conservation of biological diversity, including threatened species of outstanding value.

The outstanding natural values of the Blue Mountains have evolved under a long history of varying fire regimes and require the management of fire on a landscape level such that the appropriate fire regimes are maintained to protect vegetation communities and the fauna species they support. These fire regimes are detailed in the fire management strategy for the respective National Park that together comprises the World Heritage Area.

The management of the GBMWHA fragile ecosystem, while maintaining sustainable economic development, is the principle bush fire management challenge for the National Parks and Wildlife Service.

The City of Blue Mountains is regarded as a unique place and is located on the traditional lands of the Darug, Wiradjuri and Gundungurra Nations.

The area covered by the Blue Mountains BFMC is 143,168 hectares and includes the land tenures outlined in Table 1.1.

Land Manager	% of BFMC area
National Parks & Wildlife Service	74.2
Department of Lands	2.8
Local Government	4.2
Private	15.9
All other	2.9

Table	1.1	Land	Tenure

1.3.2 Climate and bush fire season

The typical/ average climate in the Blue Mountains BFMC area is warm temperate with an average summer-autumn rainfall peak associated with summer storms (November to June) and a drier early spring. The climate in the higher mountain areas can tend towards cool temperate. The bush fire season generally runs from September through to February.

Prevailing weather conditions associated with elevated fire danger conditions in the Blue Mountains BFMC area are westerly or north-westerly winds which, if associated with drought-like conditions, can lead to severe weather and fire behaviour.

1.3.3 Population and demographic information

The population of the Blue Mountains BFMC area is approximately 78,500 and is spread across 26 towns and villages. These diverse centres include highly urbanised towns and isolated rural townships. There are approximately 33,000 dwellings and 18 key commercial/industrial precincts prone to bush fire impact. The total Gross Regional Product that is generated for the area is \$1.96 billion. The major population centres are Springwood and Katoomba/Leura.

The following issues have been identified within the Blue Mountains BFMC area as potentially impacting on the ability of certain sections of the community to prepare themselves for bush fire:

1. The key industry in the Blue Mountains is tourism. The major retail commercial centre is Katoomba, a popular destination for day-trippers and overnight visitors. The Tourism & Hospitality Sector is the primary economic driver for the region with 3 million visitors generating over \$550 million in revenue per annum and employing over 13% of the regions workforce. The Blue Mountains area is one of Australia's top three tourist attractions with the peak periods being June/July, October and January/February. Tourist activity is concentrated mainly in the upper mountains with short stay visits; therefore, there are many holiday homes, B & B's and guest accommodation.

2. There is a significantly higher concentration of residents in the lower mountains, comprising mainly young families. The upper mountains have a higher proportion of older residents relatively dispersed throughout the area.

3. The estimated total number of employed persons in the Blue Mountains is 41,600 with more than half of whom leave the Blue Mountains BFMC area daily for work.

- 4. Primary transportation corridors within the Blue Mountains BFMC area includes:
 - i. The Great Western Highway (60km);
 - ii. Bells Line of Road (24km);
 - iii. Darling Causeway (10km); and
 - iv. Main Western Railway Line (75km)

This exposes travellers between townships to significant bushland interface areas.

1.3.4 History of bush fire frequency and ignition cause

The Blue Mountains BFMC area has had at least seven major fire events over the past

twenty years. Throughout this time, bush fires have been constant, although the number has varied each year according to seasonal conditions.

The main sources of ignition in the Blue Mountains BFMC area:

- Human the most likely wildfire ignition risk is from arson. Deliberately lit fires either within the urban areas or close to highways, roads and tracks. Other human-caused fires are not as common as arson. Campfires are mainly found along rivers, camp grounds and walking tracks in the more popular recreational areas of the Blue Mountains National Park whereas ignitions from domestic causes are much higher within urban areas. Escapes from hazard reductions are rare.
- Lightning ignitions from lightning strikes occur throughout the mountains particularly in spring and summer when storms are more common.

Chapter 2. Identifying and Assessing the Bush Fire Risk

2.1 Process

The Australia/New Zealand Standard AS/NZS 4360: 2004 Risk Management was used as the basis for the risk assessment process. See Figure 2.1 for the steps involved. For a detailed description of the process undertaken, see the *Bush Fire Risk Management Planning Guidelines for Bush Fire Management Committees* on the RFS website: www.rfs.nsw.gov.au.

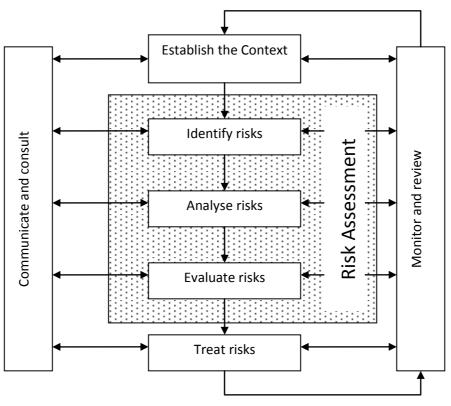


Figure 2.1 Overview of the risk assessment process

2.2 Communication and Consultation

Community participation is an integral part of risk management. The Community Participation Strategy involves developing and implementing a process to address the needs, issues and concerns of stakeholders within the BFMC area in regards to the BFRMP. See Appendix 1 for the Community Participation Strategy used by the Blue Mountains BFMC in preparing this BFRMP.

2.3 Identifying the Bush Fire Risk

Identifying the level of bush fire risk firstly involved identifying important community assets considered to be at risk from bush fire in the Blue Mountains BFMC area, and then assessing the likelihood and consequence ratings.

2.3.1 Assets

BFMC members and the community, including RFS volunteers, identified assets within the Blue Mountains BFMC area that they believed was at risk of bush fire. The assets are divided into four asset types:

Human settlement

- Residential areas including urban bushland interface areas and rural properties;
- Special Fire Protection areas including schools, hospitals, nursing homes, and tourist facilities; and
- Other human settlement areas including commercial and industrial areas where distinct from major towns.
- Neighbourhood Safer Place (NSP) is defined by the Rural Fires Act 1997 as land or a building designated as a neighbourhood safer place under section 62C. NSPs provide a place of last resort for people during a bush fire. All designated NSP locations for Blue Mountains LGA are available at <u>http://www.rfs.nsw.gov.au/plan-andprepare/neighbourhood-safer-places/blue-mountains-lga</u>.

<u>Economic</u>

- Agricultural: e.g. major silos, cropping/grazing land;
- Commercial /industrial: e.g: major industries, waste treatment plants, sawmills;
- Infrastructure: e.g. large power lines, gas and oil pipelines, railway lines, electricity substations, communication facilities;
- Tourist and recreational: e.g. tourist sites and facilities, resorts, retreats;
- Mines;
- Commercial forests: e.g. Pine plantations, eucalypt plantations and commercial native forests; and
- Drinking water catchments.

Environmental

- Threatened species, populations and ecological communities; and
- Locally important species and ecological communities, such as species and ecological communities especially sensitive to fire.

<u>Cultural</u>

- Aboriginal significance Aboriginal Places and items of significance;
- Non-indigenous heritage places and items arising from the early occupation of NSW by European or other non-indigenous settlers; and
- Other cultural assets libraries, community halls, clubs and recreational facilities.

See Appendix 3 for the full list of assets identified in the Blue Mountains BFMC area. See Appendix 5 Maps 1-10 for the location of assets to be treated under this BFRMP.

2.3.2 Assessing the Bush Fire Risk - Consequence

Once the assets were identified, the consequence of a bush fire impacting on these assets was assessed.

See Appendix 3 for the consequence ratings assigned to each asset identified in the Blue Mountains BFMC area.

The different asset types had different assessment processes used to determine the consequence. These processes are identified below.

Human settlement

A potential fire behaviour model using vegetation type, slope and separation distance was used to produce a threat rating for human settlement assets. The vulnerability of the asset to a bush fire was also assessed and a rating assigned. These ratings were then used to assess the consequence of a bush fire impacting upon a human settlement asset.

Special Fire Protection (SFP) assets were considered inherently more vulnerable to bush fire due to mobility capacity, knowledge or other issues relating to their inhabitants, (e.g. the elderly, infirmed, children or tourists) and therefore stricter requirements for vulnerability assessment and rating were applied.

Due to circumstances surrounding NSPs and their use during a bush fire, stricter requirements for vulnerability assessment and rating will also apply to these assets.

<u>Economic</u>

The level of economic impact e.g. local, regional or state, as well as the economic recovery costs (how long and complicated a financial recovery will be) of the asset were identified. These ratings were used to assess the consequence of a bush fire impacting upon an economic asset.

<u>Environmental</u>

Environmental assets with known minimum fire threshold were assessed to determine if they were at risk of a bush fire within the 5-year life of the BFRMP using fire history data. Those environmental assets, which were within or above the fire threshold, were not assessed in the BFRMP, as the negative impact of a fire within the 5-year period was determined as being low and may even be of benefit to the asset and surrounding habitat (see also Section 3.4 Fire Thresholds).

The vulnerability of an environmental asset was determined by its conservation status and its geographic extent (distribution across the landscape). Vulnerability and potential impact of bush fire were used to assess the consequence of a bush fire impacting upon an environmental asset.

<u>Cultural</u>

For non-indigenous historical, Aboriginal and other cultural assets a potential fire behaviour model using fuel load, slope and proximity was used to produce a threat rating. The physical vulnerability of the asset to a bush fire was also assessed. These ratings were then used to assess the consequence of a bush fire impacting upon a cultural asset.

2.3.3 Assessing the Bush Fire Risk - Likelihood

For all asset types the likelihood of a bush fire occurring was assessed. This involves considering fire history, including ignition cause and patterns, known fire paths, access, containment potential and potential fire run (size of the vegetated area).

See Appendix 3 for the likelihood ratings assigned to each asset identified in the Blue Mountains BFMC area.

2.3.4 Identifying the level of risk

The consequence and likelihood ratings were then used to identify the level of risk. See Appendix 3 for the risk ratings assigned to each asset identified in the Blue Mountains BFMC area.

2.3.5 Evaluating the Bush Fire Risk

Once the risk ratings for each asset were identified, they were evaluated to:

- a) Confirm that risk levels identified in the risk analysis process are appropriate
- and reflect the relative seriousness of the bush fire risk;
- b) Identify which assets require treatments; and
- c) Identify treatment priorities.

2.3.6 Prioritising Treatments

No organisation has limitless resources to deal with adverse risk. It is therefore necessary to define priorities. The bush fire risk ratings determined were used to prioritise the risk treatments, i.e. areas of extreme risk were considered first for treatment, then very high, cascading down to low. It was also necessary to prioritise within the risk levels i.e. determining which of the high risks was the most serious. This was done on the basis of the consequence and likelihood ratings.

2.3.7 Risk Acceptability

Risks below a certain level were assessed as not requiring treatment within the life of this Plan. This is due to a combination of the number of extreme and very high risk priorities and the capacity to undertake the works. Within the Blue Mountains BFMC area, the level of acceptability is high. Areas of high, medium or low risk are likely to be managed by routine procedures and so do not require a specific application of resources.

There is one exception to this:

1. The area of Megalong Reserve was rated as 'high' risk. Specific treatment for this area has been included in the Plan as the BFMC was already committed to such works to minimise the risk of ignition and fire escaping up the escarpment.

All NSPs for a BFMC area will require ongoing treatment by the applicable landowner to ensure that the asset remains viable as a place of last resort for people during a bush fire. Therefore, all NSP assets are allocated specific treatments in this Plan, regardless of the level of bush fire risk identified and the risk acceptability nominated by the Blue Mountains BFMC.

Chapter 3. Treating the Risk

3.1 Bush Fire Management Zones

Bush Fire Management Zones were identified within the Blue Mountains BFMC area and mapped (see Appendix 5 Maps 1-10). These zones identify the fire management intent for a specific area. See Table 3.1 for descriptions of the zones and their purposes. The four categories of Bush Fire Management Zones are:

- Asset Protection Zone (APZ);
- Strategic Fire Advantage Zone (SFAZ);
- Land Management Zone (LMZ); and
- Fire Exclusion Zone (FEZ).

Appendix 5 Maps 1-10 identify Strategic Fire Advantage Zones that are considered priority for treatment over the next 5 years. A total of 76,058ha has been identified within the BFRMP as Strategic Fire Advantage Zone representing 53% of the BFMC area.

Fire Exclusion Zones have also been identified in the BFMC area as rainforest vegetation communities, which comprise 1.4% land area. These fire sensitive communities are largely confined to moderate to high soil fertility sites on protected lower slopes and creek lines of deep sandstone valleys (see Appendix 6 Maps 1-10). Escarpments, gorges, and moist conditions have played a role in isolating these unique communities from bush fires.

BFMC agency specific bush fire management plans include strategies for ongoing fuel management practices surrounding these sensitive vegetation types. BFMC inter-agency procedures also exist aimed at early bush fire detection and suppression using existing fire trail networks, fire towers, and ground / aerial surveillance on high to catastrophic fire danger days to limit as far as is practical bush fire impact on FEZs.

Due to its geography and vegetation, the Blue Mountain's susceptibility to bush fire risk is extensive and therefore requires a longer-term plan for managing fuels across this landscape. The Blue Mountains BFMC will continue to plan for strategic hazard reduction treatments over a longer timeframe and these have been identified in this Plan.

Zone	Purpose	Suppression Objective(s)	Zone characteristics
Asset Protection Zone	To protect human life, property and highly valued public assets.	To enable the safe use of Direct Attack suppression strategies within the zone. To minimise bush fire impacts on undefended assets.	As per RFS document Standards for Asset Protection Zones.
Strategic Fire Advantage Zone	To provide strategic areas of fire protection advantage which will reduce the speed and intensity of bush fires, and reduce the potential for spot fire development; To aid containment of wildfires to existing management boundaries.	To improve the likelihood and safe use of: Parallel Attack suppression strategies within the zone. and/or Indirect Attack suppression strategies in high to very high fire weather conditions within the zone. To reduce the likelihood of: Crown fire development within the zone; and/or Spot fire ignition potential from the zone.	Zone width related to suppression objectives and dependent upon: • Topography • Aspect • Spotting propensity • Location of adjacent firebreaks • Mosaic pattern of treatment Assess Overall Fuel Hazard (OFH) once vegetation communities reach minimum fire thresholds within this Plan. Management practices should aim to achieve mosaic fuel reduction patterns so that the majority of the SFAZ has an OFH of less than high.
Land Management Zone	To meet relevant land management objectives in areas where APZs or SFAZs are not appropriate.	As per the land management and fire protection objectives of the responsible land management agency. To reduce the likelihood of spread of fires. To undertake mosaic burning	As appropriate to achieve land management e.g. heritage and/or fire protection e.g. broad scale mosaic burning objectives.
Fire Exclusion Zone	To exclude bush fires under prescribed fire conditions.	N/A	Variable dependant on size of fire sensitive area requiring protection.

Table 3.1 Bush Fire Management Zones: Purpose, objectives and characteristics

NB: OFH refers the Overall Fuel Hazard Guide as described in the document published by Dept. of Sustainability and Environment (3rd ed. 1999 & NPWS version); State-wide procedures for assessment of fuel hazard will be developed in conjunction with the BFCC.

Note: All areas that are not mapped or described as APZs, SFAZs or FEZs are considered as LMZs.

3.2 **BFMC** Wide Treatments

BFMC wide treatments are activities which reduce the overall bush fire risk within the BFMC area and are undertaken on an ongoing basis as part of normal business. These treatments are not linked to specific assets in the BFRMP, rather they are applied across all or part of the BFMC area as designated by legislation or agency policy. BFMC wide treatments include the following:

• Reviewing the bush fire prone land map

These maps identify bush fire prone land and are used to trigger whether a development application is assessed using Planning for Bush Fire Protection¹.

• Ensuring developments in bush fire prone land comply with Planning for Bush Fire Protection

This assessment process requires new applications for development to include bush fire protection measures.

• Using the Local Environment Plan/s (LEPs) to control developments in areas with a bush fire risk

LEPs can be used to exclude development in extreme bush fire risk areas or where bush fire protection measures cannot be incorporated.

• Varying the standard bush fire danger period as required

In years where the weather is particularly adverse the bush fire danger period may be brought in early or extended. This is assessed every year by the BFMC.

• Requiring permits during the bush fire danger period

In the bush fire danger period a fire safety permit is required to light a fire in the open. Permits specify conditions such as fire fighting equipment that must be on site, or restrict burns based on weather conditions.

• Prosecution of offenders in relation to deliberate ignitions

Under the *Rural Fires Act 1997*, persons may be prosecuted for breaching the conditions on a fire permit, lighting a fire during a Total Fire Ban, allowing fire to escape their property, or other breaches of the Act. In addition, the member agencies of the BFMC will cooperate with the NSW Police in relation to the prosecution of arsonists under the Crimes Act 1900.

• Investigation of bush fire cause

All bush fires, which do not have a known cause, are investigated to identify how they started.

• Normal fire suppression activities

Responding to bush fire is a normal business activity for the fire fighting authorities.

¹ NSW Rural Fire Service 2006 Planning for Bush Fire Protection: A guide for councils, planners, fire

authorities and developers.

• Assessing and managing compliance with strategic fire fighting resource allocation provisions

Strategic fire fighting resource allocation provisions is the process used to identify the number of stations, brigades and appliances required in an area, and considers members, training, assets and hazards.

• Preparation of a S52 Operations Coordination Plan

The Operations Coordination Plan is prepared biannually and sets out how coordinated fire fighting will occur. It includes specific operational restrictions on fire fighting techniques in certain areas, where fires will be managed from, and how agencies involved can communicate during operations.

• Fire Management Plans or Plans of Management

Some land management agencies have developed fire management plans or plans of management with specific fire or fuel management strategies, for example a Blue Mountains National Park Reserve Fire Management Strategy. These publicly exhibited plans form the basis for operational fire planning on National Park Reserves.

• Bush Fire Hazard Complaints

If someone is concerned about possible bush fire hazards on a neighbouring property or any other land, then this can be reported to the RFS Commissioner or their local RFS Fire Control Centre. The complaint will be investigated and may result in a notice being issued to the landowner or manager to reduce the hazard.

• Appointing Environmental Experts to Incident Management Teams (IMTs)

Appropriately qualified persons, able to assess and advise on threatened species, are to be made available to IMTs during Class 3 incidents.

3.3 Asset Specific Treatments

There are six broad strategy groups available to treat the bush fire risk to assets identified in the BFRMP.

The types of asset specific treatments in each strategy group used in the Blue Mountains BFMC area are listed below. A full list of the treatment strategies in the Blue Mountains BFMC area are in Appendix 4.

The Blue Mountains BFMC, within the life of this Plan, is also to investigate options for the location of a Southern Strategic Corridor (SSC) as an additional strategy and treatment to protect southern townships of the Blue Mountains from bush fires (See Appendix 2).

Strategy	Targeted treatments used in the Blue Mountains BFMC
Ignition Management	Manage access to potential ignition sources Patrol reserve on extreme/catastrophic fire days
Hazard Reduction	Inspect/maintain APZs as required Conduct mosaic pattern fuel management in LMZ/SFAZ Inspect/maintain powerline easements Inspect/maintain railway corridor
Community Education	Implement community engagement strategy or plan.
Preparedness	Inspect/maintain/construct fire trail as required
Property Planning	Conduct Community Protection Planning.
Other	Implement Northern Strategic Line* Maintain NSP's in accordance with RFS Guidelines.

Table 3.2 Asset specific treatments used in the Blue Mountains BFMC area

*An identified strategic control line consisting of fire trails, tracks, and hand tool lines used in bush fire suppression, mitigation and prevention activities to protect human settlements located from Mount Victoria to Hawkesbury Heights that directly adjoin the Grose Valley Catchment Area (see maps in Appendix 5).

3.4 Fire Thresholds

The vegetation in the Blue Mountains BFMC area was classified into fire threshold categories (Table 3.3).

Vegetation formation	Minimum SFAZ Threshold	Minimum LMZ Threshold	Maximum Threshold	Notes
Rainforest	NA	NA	NA	Fire should be avoided.
Wet Sclerophyll forest (shrubby subformation)	25	30	60	Crown fires should be avoided in the lower end of the interval range.
Wet Sclerophyll forest (grassy subformation)	10	15	50	Crown fires should be avoided in the lower end of the interval range.
Grassy woodland	5	8	40	Minimum interval of 10 years should apply in the Southern Tablelands area. Occasional intervals greater than 15 years may be desirable.
Grassland	2	3	10	Occasional intervals greater than 7 years should be included in coastal areas. There was insufficient data to give a maximum interval; available evidence indicates maximum intervals should be approximately 10 years.
Dry sclerophyll forest (shrub/grass subformation)	5	8	50	Occasional intervals greater than 25 years may be desirable.
Dry sclerophyll forest (shrub subformation)	7	10	30	Occasional intervals greater than 25 years may be desirable.
Heathlands	7	10	30	Occasional intervals greater than 20 years may be desirable.
Freshwater wetlands	6	10	35	Occasional intervals greater than 30 years may be desirable.
Forested wetlands	7	10	35	Some intervals greater than 20 years may be desirable.

Table 3.3 Times between Fire Thresholds for Vegetation Categories in Years

3.5 Annual Works Programs

The land management agencies and fire fighting authorities responsible for implementing the treatments identified in this Plan will include those treatments in their annual works programs detailing how, when, and where the required activities will be undertaken.

3.6 Implementation

When the treatments identified in this BFRMP are implemented, there are a number of issues that need to be considered by the responsible agency including environmental assessments and approvals, smoke management and prescribed burn plans. Smoke management as far as practical aims at reduce smoke impact on residential areas, industrial/commercial areas, special fire protection areas (such as schools and nursing homes), tourist sites and major road/rail corridors located across the Blue Mountains BFMC area.

Chapter 4. Performance Monitoring and Reviewing

4.1 Review

This BFRMP must be reviewed and updated within each successive five-year period from the constitution of the BFMC, or more often as identified by the BFMC. The Blue Mountains BFMC will also review this Plan as necessary to account for any changes in context or risk. This may be triggered by a range of circumstances, including but not limited to:

- changes to the BFMC area, organisational responsibilities or legislation;
- changes to the bush fire risk in the area; and/ or
- following a major fire event.

4.2 Monitoring

The BFMC is required to monitor progress towards the completion of treatment works listed in the BFRMP, and the timeliness of the works.

4.3 Reporting

The BFMC is required to report annually to the BFCC on its progress in implementing the bush fire risk management activities identified in this Plan.

4.4 Performance Measurements

State wide performance measurements, which are linked to the BFRMP, have been identified by the BFCC. All BFMCs must use these to monitor and report on their success in reducing the bush fire risk in their BFMC area.

Appendices

- Appendix 1 Community Participation Strategy
- Appendix 2 Review of the Southern Strategic Corridor
- Appendix 3 Asset Register
- Appendix 4 Treatment Register
- Appendix 5 Maps 1-10

Appendix 1 Community Participation Strategy

Effective communication requires time, discussion and exchange of information rather than a one-way flow of information from the BFMC to other stakeholders. Communication and community participation must be undertaken throughout the BFRMP process.

This strategy is based on Section 2 of Annex B of the Bush Fire Coordinating Committee (BFCC) Policy No 1/2008 *Bush Fire Risk Management*. In preparing this strategy the Communication and Consultation Working Group has also considered Blue Mountains City Council's Community Consultation Policy and Department of Urban Affairs and Planning Ideas for Community Consultation.

1. The Community Participation Strategy

The Community Participation Strategy (CPS) involves a process to address the needs, issues and concerns of stakeholders within the BFMC area in regards to bush fire.

The purpose of this CPS is to:

- ensure that specific and targeted communication occurs between the BFMC and our community and other stakeholders throughout the development of our BFRMP;
- ensure prominent stakeholders do not make judgements on the acceptability of a risk based on their own perception;
- provide greater opportunity for local brigades, land holders and other stakeholders to have input into the bush fire risk management process;
- ensure that the community's concerns and perceptions of bush fire risk are identified, understood, documented and addressed;
- improve community confidence in bush fire risk management across the landscape and provide the community with a sense of ownership of the BFRMP; and
- educate the community regarding bush fire risk management in the area and their responsibilities, so that they can contribute towards risk reduction.

The CPS is an essential part of our BFRMP process. Communication and consultation with our community is an essential tool in ensuring the success of the BFRMP. The support of our community for the BFRMP is important.

The community will not only participate during the preparation of the BFRMP, they will also be involved during the implementation phase and any subsequent reviews.

1.1 Who developed this community participation strategy?

This CPS has been developed by the Bush Fire Risk Management Plan (BFRMP) Working Group.

2. Our target audience

This strategy aims to ensure that all persons within the community have equal opportunity to provide input into the development and implementation of the BFRMP, utilising both formal and informal networks, organisations and individuals.

Our audiences are broadly defined as follows:

Geographic Audiences – Areas defined in accord with the Map Display Areas determined by the BFMC.

Areas of Interest Audiences – Areas defined by background or special focus.

- Land Management
- Infrastructure
- Commercial Services
- Emergency Services
- Tourism Operators

Special Audiences – Where an audience might overlap between Geography and Areas of Interest, or other criteria. Some examples might be:

- Agency Networks
- Community Networks
- BFMC Committees
- Neighbouring Areas

3. Our issues to be communicated

There are essentially five main areas that need to be considered when determining what issues need to be communicated. They are:

- 1. Consider the community context and criteria for identifying bush fire risk in the area;
- 2. Consider limitations and modifications to existing data on local fire history, fire behaviour and impacts;
- 3. Involving the community in the identification of valuable community assets;

- 4. Raising the awareness of, and getting the community involved in, risk analysis and evaluation by getting the community to discuss and consider areas they think are a bush fire hazard. This could include discussions about the likelihood ratings for the area and assets that have been identified as well as the methods used to determine consequence ratings; and
- 5. Raising the awareness of and getting the community involved in applying risk treatment strategies and prioritisation by getting the community to discuss and consider treatment options and prioritisation for identified risks.

4. Communication methods

Communication is a two-way flow of information. At all stages of the BFRMP process submissions from all of our audiences are encouraged. Each submission will be acknowledged and considered by the relevant BFRMP Working Group.

Submissions should be marked "BFRMP Submission" and forwarded to:

The Executive Officer Blue Mountains Bush Fire Management Committee C/- PO Box 600 Katoomba NSW 2780

Written submissions received between the 1/7/2014 until the 30/9/2014 will be considered. We will be utilising the following communication methods in the review of the currently approved Blue Mountains BFMC BFRMP for ALL Audience types:

-Internet (Blue Mountains RFS Website & RFS Facebook),
-Public Exhibition Displays
-Word of mouth
-Email
-Newspaper Print Media (Gazette)
-Telephone
-BFMC/LEMC distribution.

5. How much consultation will be undertaken in the review of the current Plan?

The consultation process during the review of the current Plan will involve the following:

Consultation Type	Location	Date	Time
Static Public Display	Blackheath (NPWS Office)	1/7/2014 to 30/9/2014	During office hours
Static Public Display	Katoomba (RFS FCC)	1/7/2014 to 30/9/2014	During office hours
Static Public Display	Katoomba (Council Chambers)	1/7/2014 to 30/9/2014	During office hours
Static Public Display	Lawson (Public Library)	1/7/2014 to 30/9/2014	During office hours
Static Public Display	Springwood (Public Library)	1/7/2014 to 30/9/2014	During office hours
Static Public Display	Blaxland (Public Library)	1/7/2014 to 30/9/2014	During office hours
Blue Mountains Gazette Heat Beat Article	Blue Mountains wide distribution	25/6/2014	NA
Blue Mountains Gazette Public Notices	Blue Mountains wide distribution	25/6/2014	NA
BFMC Working Group Sessions	*Blue Mountains Fire Control (monthly)	May 2013 –Oct 2014	1000-1230hrs
BFMC Meeting Presentations & Information distribution.	*Blue Mountains Fire Control (quarterly)	April 2013- November 2014	1000-1230hrs

It is anticipated that the Draft BFRMP will be released for public exhibition on 1/7/2014.

Appendix 2 Review of the Southern Strategic Corridor (SSC)

The Blue Mountains Bush Fire Management Committee (BFMC) within the next 5 year review period of this BFRMP is to revisit the previously known Southern Strategic Line (SSL) project first conducted in 1999 (now known as the Southern Strategic Corridor (SSC)) with the aim of finalising a viable set of options to assist in the protection of the southern townships of the Blue Mountains from bush fire attack.

This project will involve revisiting the initial geographical area extending from Narrow Neck Plateau to the Nepean River and look at alternative options of either relocating and/or extending the SSC in conjunction with previous historical data captured relating to bush fire behaviour potential to evaluate the likely containment options.

The Blue Mountains BFMC currently has in place a Northern Strategic Line strategy detailed with various viable control line options for the northern townships as treatments in this Plan and it is envisaged to obtain a similar strategy for the SSC. However, this concept is somewhat more limited in its effectiveness given much of the previous SSL proposal has been linked to walking tracks together with cliff lines, rainforest, and major creek lines which have shown to be very ineffective to contain fires occurring on extreme and catastrophic fire danger days.

Some strategies that will need to be considered in the SSC review would include:

*Establishing **asset protection zones** around all buildings located on the perimeter of the bushland/urban interface.

*Establishing **interface control lines** as part of, or in conjunction with Asset Protection Zones around buildings.

*Establishing **strategic fire advantage zones** between the interface control line and an outer control line.

*Establishing in key locations **ancillary control lines** between the interface control line and the outer control line.

*Establish an **outer control line** at the outer perimeter of the strategic fire advantage zone and/or establish an outer control line potentially to control low to moderate intensity wildfire.

Appendix 3 Asset Register

Map Ref		Asset								
No	Asset Type	Sub-type	Asset Name	Asset Location	Display Area	Likelihood	Consequence	Risk	Priority	Treatment No
	Human	Desidential	Mount Tomah - South	Maxim t Tana ak	The Maximum	Alexand a set in	Octoothership	E. to a	1.0	5 0 00
1	Settlement Human	Residential	Division	Mount Tomah	The Mounts	Almost certain	Catastrophic	Extreme	1A	5;6;20
2	Settlement	Residential	Bell - Village	Bell	The Mounts	Almost certain	Catastrophic	Extreme	1A	7;8;9;10;90
	Human			20			Caldonopino			.,0,0,.0,00
3	Settlement	Residential	Bell - Dispersed	Bell	The Mounts	Almost certain	Catastrophic	Extreme	1A	11;12;13;90;123
	Human			Mount Victoria / Mount						
4	Settlement	Residential	Mount Victoria - Dispersed Blackheath - North Division	York	Blackheath	Almost certain	Catastrophic	Extreme	1A	14;15;16;89
5	Human Settlement	Residential	& Dispersed	Blackheath	Blackheath	Almost certain	Catastrophic	Extreme	1A	17;18;19;91;100
5	Human	Residential		Diackineatin	Diackneath	Aimost certain	Catastrophic	LAtrenie		17,10,19,91,100
6	Settlement	Residential	Blackheath - East Division	Blackheath	Blackheath	Almost certain	Catastrophic	Extreme	1A	21;22;23;92;101
	Human									
7	Settlement	Residential	Blackheath - South Division	Blackheath	Blackheath	Almost certain	Catastrophic	Extreme	1A	24;25;26;93;102
8	Human Settlement	Residential	Medlow Bath Village & Dispersed	Medlow Bath	Blackheath	Almost cortain	Catastrophia	Extreme	1A	27;28;29;94;103
0	Human	Residential	Katoomba - West		Diackileatii	Almost certain	Catastrophic	Extreme	IA	27,20,29,94,103
9	Settlement	Residential	Escarpment Division	Katoomba	Katoomba	Almost certain	Catastrophic	Extreme	1A	30;31;32;33
	Human		Katoomba - North Division				•			
10	Settlement	Residential	Outer	Katoomba	Katoomba	Almost certain	Catastrophic	Extreme	1A	34;35;36;95;104
44	Human	Desidential	Katoomba - NorthWest	Kataamha	Kata anaka		Catastrankis	E due ve e	1.0	27.20.20.00.405
11	Settlement Human	Residential	Division Outer	Katoomba	Katoomba	Almost certain	Catastrophic	Extreme	1A	37;38;39;96;105
12	Settlement	Residential	Leura - North Division	Katoomba/Leura	Katoomba	Almost certain	Catastrophic	Extreme	1A	40;41;42;97;106
	Human		Wentworth Falls - North							,,,
13	Settlement	Residential	Division Outer	Wentworth Falls	Katoomba	Almost certain	Catastrophic	Extreme	1A	43;44;45;98;107
	Human	–	Wentworth Falls - East	Wentworth Falls /						
14	Settlement Human	Residential	Division Dispersed Bullaburra / Lawson - North	Bullaburra	Katoomba	Almost certain	Catastrophic	Extreme	1A	46;47;48;49;108
15	Settlement	Residential	Division	Bullaburra / Lawson	Hazelbrook	Almost certain	Catastrophic	Extreme	1A	50;51;52;99;109
	Human									
16	Settlement	Residential	Hazelbrook - North Division	Hazelbrook	Hazelbrook	Almost certain	Catastrophic	Extreme	1A	53;54;55;56;110
	Human	–								
17	Settlement	Residential	Hazelbrook - East Division	Hazelbrook	Hazelbrook	Almost certain	Catastrophic	Extreme	1A	57;58;59;60;111
18	Human Settlement	Residential	Woodford - North Division	Woodford	Hazelbrook	Almost certain	Catastrophic	Extreme	1A	61;62;63;64;112
10	Human	1 tooldontial				, amost contain	Cataotropino	Extreme		01,02,00,04,112
19	Settlement	Residential	Faulconbridge - Southwest	Faulconbridge	Springwood	Almost certain	Catastrophic	Extreme	1A	2;3;4;113;114
_	Human							_		
20	Settlement	Residential	Hawkesbury Heights	Hawkesbury Heights	Springwood	Almost certain	Catastrophic	Extreme	1A	65;66;67;115;116

31 | P a g e

Map Ref		Asset								
No	Asset Type	Sub-type	Asset Name	Asset Location	Display Area	Likelihood	Consequence	Risk	Priority	Treatment No
	Human	Special Fire	Hawkesbury Heights-Child				0 / / /·			70 74 447
21	Settlement	Protection	Care Facility Winmalee Christian	Hawkesbury Heights	Springwood	Almost certain	Catastrophic	Extreme	1A	73;74;117
22	Human Settlement	Special Fire Protection	Conference Centre	Winmalee	Springwood	Almost certain	Catastrophic	Extreme	1A	75;76;77
	Human	Special Fire		Willindlee	Springwood	Aimost certain	Catastrophic	LXIIeille	IA	13,10,11
23	Settlement	Protection	St Columbas High School	Springwood	Springwood	Almost certain	Catastrophic	Extreme	1A	78;79;80;81;118
20	Human	Special Fire	St Thomas Aquinas Primary	opinighteed	opinighteed	7 amoot oontaan	outdotrophio	Extronito		10,10,00,01,110
24	Settlement	Protection	School	Springwood	Springwood	Almost certain	Catastrophic	Extreme	1A	82;83;119
	Human	Special Fire					•			
25	Settlement	Protection	Springwood High School	Faulconbridge	Springwood	Almost certain	Catastrophic	Extreme	1A	68;69;120
	Human	Special Fire	Faulconbridge Public							
26	Settlement	Protection	School	Faulconbridge	Springwood	Almost certain	Catastrophic	Extreme	1A	70;71;72
07	Human	Special Fire					0 / / /·			04.05.404
27	Settlement	Protection	Steiner Private School	Hazelbrook	Hazelbrook	Almost certain	Catastrophic	Extreme	1A	84;85;121
28	Loonomio	Tourist and Recreational	Mount Tomah Botanic Gardens	Mount Tomah	The Mounts	Almost cortain	Cotostranhia	Extreme	1A	87;88;122
20	Economic Human	Special Fire	Gardens	Mount roman		Almost certain	Catastrophic	Extreme	IA	07,00,122
29	Settlement	Protection	Winmalee High School	Winmalee	Springwood	Likely	Catastrophic	Extreme	1B	290;291;400
20	Human	Special Fire	Winnaice High Concer	Winnalee	opinigwood	Lintery	Outdotrophio	Extreme		200,201,400
30	Settlement	Protection	Katoomba High School	Katoomba	Katoomba	Likely	Catastrophic	Extreme	1B	315;316;401
	Human					,				128;129;130;131;
31	Settlement	Residential	Mount Irvine / Touri	Mount Irvine	The Mounts	Likely	Catastrophic	Extreme	1B	352
	Human		Mount Wilson / Mount Irvine							132;133;134;353;
32	Settlement	Residential	- Dispersed	Mount Wilson	The Mounts	Likely	Catastrophic	Extreme	1B	354
	Human									135;136;137;138;
33	Settlement	Residential	Mount Wilson - North	Mount Wilson	The Mounts	Likely	Catastrophic	Extreme	1B	355
34	Human Settlement	Residential	Berambing - West of Berambing Cres	Berembing	The Mounts	Likelv	Cotostranhia	Extrama	1B	139:140:141:356
34	Human	Residential	Mount Tomah - North	Berambing	The Mounts	Likely	Catastrophic	Extreme	ID	142:143:144:145:
35	Settlement	Residential	Division	Mount Tomah	The Mounts	Likely	Catastrophic	Extreme	1B	357
	Human	Residential	Mount Victoria - North				Gatastrophic	LAUCINC		001
36	Settlement	Residential	Division	Mount Victoria	Blackheath	Likelv	Catastrophic	Extreme	1B	146:147:151:358
	Human		Mount Victoria - South						-	.,,,,
37	Settlement	Residential	Division	Mount Victoria	Blackheath	Likely	Catastrophic	Extreme	1B	148;149;150;152
	Human		Blackheath - West Division				•			
38	Settlement	Residential	& Dispersed	Blackheath	Blackheath	Likely	Catastrophic	Extreme	1B	351;153;154;155
	Human		Shipley Plateau &							156;157;158;159;
39	Settlement	Residential	Dispersed	Shipley	Megalong Valley	Likely	Catastrophic	Extreme	1B	360
			Megalong Valley - Rural							
10	Human	De side stiel	Residential Dispersed	NA		1.9	Octostanti	E. transie	40	160;161;162;361;
40	Settlement	Residential	Bushland	Megalong Valley	Megalong Valley	Likely	Catastrophic	Extreme	1B	362
44	Human Sottlomont	Posidontial	Katoomba - Pulpit Hill &	Kataamba	Kataomha	Likoly	Cotostrophic	Extromo	1B	162-164-165-262
41	Settlement	Residential	Dispersed	Katoomba	Katoomba	Likely	Catastrophic	Extreme	IB	163;164;165;363

32 | Page

Map Ref		Asset								
Ňo	Asset Type	Sub-type	Asset Name	Asset Location	Display Area	Likelihood	Consequence	Risk	Priority	Treatment No
10	Human		Katoomba - East Division						45	400 407 400 004
42	Settlement	Residential	Outer Katoomba - East Division	Katoomba	Katoomba	Likely	Catastrophic	Extreme	1B	166;167;168;364
43	Human Settlement	Residential	Inner	Katoomba	Katoomba	Likely	Catastrophic	Extreme	1B	169;170;365
43	Human	Residential		Natoomba	Katoomba	LIKEIY	Catastrophic	LAUGING		103,170,303
44	Settlement	Residential	Leura - Southwest Division	Leura	Katoomba	Likely	Catastrophic	Extreme	1B	171;172;173;174
	Human		Leura - South Division &				•			
45	Settlement	Residential	Escarpment	Leura	Katoomba	Likely	Catastrophic	Extreme	1B	175;176;177;366
	Human		Leura - East Division &					_		
46	Settlement	Residential	Escarpment	Leura	Katoomba	Likely	Catastrophic	Extreme	1B	178;179;180;367
47	Human Settlement	Residential	Wentworth Falls - North Division Inner	Wentworth Falls	Katoomba	Likely	Catastrophic	Extreme	1B	181;182;368
47	Human	Residential	Wentworth Falls -	wentworth Fails	Katoomba	LIKEIY	Catastrophic	Extreme	ю	101,102,300
48	Settlement	Residential	SouthWest Division	Wentworth Falls	Katoomba	Likely	Catastrophic	Extreme	1B	183;184;185;369
	Human		Wentworth Falls -			2	Culucii opino			100,101,100,000
49	Settlement	Residential	SouthEast Division	Wentworth Falls	Katoomba	Likely	Catastrophic	Extreme	1B	186;187;370
	Human		Wentworth Falls - South							
50	Settlement	Residential	Division	Wentworth Falls	Katoomba	Likely	Catastrophic	Extreme	1B	188;189;190;191
54	Human	Desidential	Dellaharma Orath Disisian	Dellaharma	Kata and a	1. Hereiter	Ostastasti	F . t	45	400 400 404 074
51	Settlement Human	Residential	Bullaburra - South Division Bullaburra - South Division	Bullaburra	Katoomba	Likely	Catastrophic	Extreme	1B	192;193;194;371
52	Settlement	Residential	Dispersed	Bullaburra	Hazelbrook	Likely	Catastrophic	Extreme	1B	195;196;197;372
	Octionent	Residential	Dispersed	Dullabulta		LIKCIY	Oddastrophic	Extreme		100,100,107,072
	Human		Lawson / Hazelbrook -							
53	Settlement	Residential	South Division & Dispersed	Lawson/Hazelbrook	Hazelbrook	Likely	Catastrophic	Extreme	1B	198;199;200;373
	Human		Hazelbrook / Woodford -							
54	Settlement	Residential	South Division & Dispersed	Hazebrook/ Woodford	Hazelbrook	Likely	Catastrophic	Extreme	1B	201;202;203;374
	Human	Desidential	Linden / Woodford - South	Linden AA/aa difami	Li e e lleve e le	1. Starley	Ostastasti	E.t.	40	004 005 000 075
55	Settlement Human	Residential	Division Dispersed	Linden/Woodford	Hazelbrook	Likely	Catastrophic	Extreme	1B	204;205;206;375 207;208;209;210;
56	Settlement	Residential	Faulconbridge - Northwest Division	Faulconbridge	Springwood	Likely	Catastrophic	Extreme	1B	207,208,209,210, 376
	Human	Residential	Faulconbridge - Southeast	radioonbilage	opinigwood	Likely	Outdotrophio	Extreme		010
57	Settlement	Residential	Division	Faulconbridge	Springwood	Likely	Catastrophic	Extreme	1B	211;212;377
	Human		Faulconbridge - North							
58	Settlement	Residential	Division	Faulconbridge	Springwood	Likely	Catastrophic	Extreme	1B	213;214;378;379
	Human	_	Faulconbridge - North							215;216;217;218;
59	Settlement	Residential	Division Dispersed	Faulconbridge	Springwood	Likely	Catastrophic	Extreme	1B	380
60	Human Settlement	Residential	Faulconbridge - East Division	Faulconbridge/Springw ood	Springwood	Likely	Catastrophic	Extreme	1B	219;220;221
00	Human	Residential	Springwood - South	000	Springwood	LIKEIY	Catastrophic	Extreme		219,220,221
61	Settlement	Residential	Division	Springwood	Springwood	Likely	Catastrophic	Extreme	1B	222;223;224;225
51	Contonic	·····	2	-pgrood			Caldoliopino			,0, ,,0

No.Asset TypeSub-typeNatesyAsset NameAsset LocationDisplay AreaLikelihoodConsequenceRiskPriorityTrastment No66SettlementResidentialDivisionHeights:SpringwoodSpringwoodLikelyCatastrophicExtreme18228.227.33168SettlementResidentialDivisionValley Heights: SpringwoodSpringwoodLikelyCatastrophicExtreme18228.229.203.23364SettlementResidentialDivisionSpringwoodSpringwoodLikelyCatastrophicExtreme18237.238.234.3465SettlementResidentialDivisionSpringwoodSpringwoodLikelyCatastrophicExtreme18235.236.386.38666SettlementResidentialWinmalee - SouthweatWinmaleeSpringwoodLikelyCatastrophicExtreme18237.238.238.240.337.337.237.240.337.337.240.247.348.247.3438.337.337.247.247.247.247.247.247.247.247.247.24	Map Ref		Asset								
Base Settlement Residential Division Heights/Springwood Springwood Likely Catastophic Extreme 18 228,227,331 63 Settlement Residential Division Valley Heights - South Valley Heights - South Springwood Likely Catastophic Extreme 18 228,229,230,382 64 Settlement Residential Springwood - North Division Springwood Springwood Likely Catastophic Extreme 18 237,238,2383 66 Settlement Residential Northweat Division Springwood Springwood Likely Catastophic Extreme 18 237,238,2383 67 Numan Residential (Minalee - North Division Winnalee Springwood Likely Catastophic Extreme 18 337,238,2383 68 Settlement Residential (Minalee - Springwood Likely Catastophic Extreme 18 347,242,243384 68 Settlement Residential Umalee - North Unitian Winmalee - North Unitian<		Asset Type	Sub-type		Asset Location	Display Area	Likelihood	Consequence	Risk	Priority	Treatment No
Human 63Settlement ResidentialValley HeightsSpringwoodLikelyCatastrophicExtreme18228.229.230.382Human HumanResidentialSpringwood - North DivisionSpringwoodSpringwoodLikelyCatastrophicExtreme18231.232.383Human HumanNorth DivisionSpringwoodSpringwoodSpringwoodLikelyCatastrophicExtreme18231.232.383Human HumanResidentialWinnalee - SpringwoodSpringwoodSpringwoodLikelyCatastrophicExtreme18235.236.386.386Human HumanResidentialWinnalee - Winnalee - HumanSpringwoodMinnaleeSpringwoodLikelyCatastrophicExtreme18237.238.238.240,237Human HumanResidentialWinnalee - SpringwoodWinnaleeSpringwoodLikelyCatastrophicExtreme18237.238.238.240,237Human HumanResidentialWinnalee - SpringwoodLikelyCatastrophicExtreme18247.242.243.2383,238,239,240,237Human HumanResidentialWinnalee - SpringwoodLikelyCatastrophicExtreme18247.242.243,238,238,240,237SettlementResidentialWinnalee - SpringwoodLikelyCatastrophicExtreme18247.242.243,238,238,240,237SettlementResidentialDivisionWinnalee - SpringwoodLikelyCatastrophicExtreme18247.242.242,248,238,238,243,233,243,233,243,233,243,233,243,233,243,23				, ,					_	. –	
663 Settlement Human Residential Division Valley Heights Springwood Likely Catastrophic Extreme 18 228.229.233.32 64 Settlement Human Residential Springwood - North Division Springwood - North Division Springwood Springwood Likely Catastrophic Extreme 18 231.232.383 65 Settlement Human Residential Division Springwood / Winmalee / Springwood Springwood Likely Catastrophic Extreme 18 233.234.384 66 Settlement Human Residential Minmalee - Northwest Division Springwood Likely Catastrophic Extreme 18 233.234.384 67 Heitement Residential Minmalee - Northwest Division Winmalee Springwood Likely Catastrophic Extreme 18 237.236.236.238.238.238.238.238.238.238.238.238.238	62		Residential		Heights/Springwood	Springwood	Likely	Catastrophic	Extreme	1B	226;227;381
Human Residential Springwood - North Division Springwood Springwood Likely Catastrophic Extreme 1B 231/232/333 64 Settlement Residential Division Springwood Springwood Likely Catastrophic Extreme 1B 231/232/333 65 Settlement Residential Springwood Springwood Likely Catastrophic Extreme 1B 233/234/334 Human Residential Winmalee - North Division Springwood Springwood Likely Catastrophic Extreme 1B 235/236/385/386 Human Residential Winmalee - North Division Winmalee Springwood Likely Catastrophic Extreme 1B 367 Human Residential Winmalee - North Division Winmalee Springwood Likely Catastrophic Extreme 1B 367 Human Residential Winmalee - North Division Winmalee Springwood Likely Catastrophic Extreme 1B 241/242/243	62		Posidontial		Valley Heighte	Springwood	Likoly	Catastraphia	Extromo	10	220.220.220.202
64 Settlement Residential Springwood - North Division Springwood - Springwood Likely Catastrophic Extreme 18 23:1232:383 65 Settlement Residential Division Springwood / Winnalee - Springwood / Winnalee Springwood / Winnalee Springwood / Winnalee Extreme 18 23:232:383 66 Settlement Residential Northwest Division Springwood / Winnalee Springwood / Winnalee Extreme 18 23:23:23:23:24:03 67 Settlement Residential Winnalee - North Division Winnalee Springwood / Winnalee Springwood / Winnalee Springwood Likely Catastrophic Extreme 18 23:23:23:23:24:03 68 Settlement Residential Winnalee - Springwood Likely Catastrophic Extreme 18 24:24:24:24:33:88 70 Settlement Residential Division Winnalee / Yellow Rock Springwood Likely Catastrophic Extreme 18 25:252:23:23 71 Settlement Residential Division Citeeeee	03		Residential	Division		Springwood	LIKEIY	Catastrophic	Extreme	ID	220,229,230,302
HumanWinmalee / SpringwoodWinmalee / Springwood / Winmalee / Springwood / WinmaleeSpringwood / Winmalee / Springwood / WinmaleeSpringwood / Winmalee / Springwood / WinmaleeSpringwood / Winmalee / Springwood / UkeyCatastrophicExtreme18235:236:385:38666SettlementResidentialNorthwest DivisionSpringwood / WinmaleeSpringwood / WinmaleeSpringwood / UkeyCatastrophicExtreme18237:238:239:24076SettlementResidentialWinmalee - North DivisionWinmaleeSpringwoodLikelyCatastrophicExtreme18237:238:239:24077HumanWinmalee - South DivisionWinmaleeSpringwoodLikelyCatastrophicExtreme18237:238:239:24078HumanWinmalee - SoutheastWinmaleeSpringwoodLikelyCatastrophicExtreme18247:245:246:33070SettlementResidentialOlivisionWinmaleeSpringwoodLikelyCatastrophicExtreme18247:248:249:33171SettlementResidentialYellow RockYellow RockSpringwoodLikelyCatastrophicExtreme18250:251:252:33271SettlementResidentialVellow RockSpringwoodLikelyCatastrophicExtreme18250:251:252:33273SettlementResidentialSun Valley DivisionSun Valley / WarrimooSpringwoodLikelyCatastrophicExtreme18250:252:266:257:39574Settlement <t< td=""><td>64</td><td></td><td>Residential</td><td>Springwood - North Division</td><td>Springwoood</td><td>Springwood</td><td>Likelv</td><td>Catastrophic</td><td>Extreme</td><td>1B</td><td>231:232:383</td></t<>	64		Residential	Springwood - North Division	Springwoood	Springwood	Likelv	Catastrophic	Extreme	1B	231:232:383
HumanSpringwood //Vinmalee -DataDataCatastrophicExtreme18235;236:385:36666SettlementResidentialWinmalee - Southexest DivisionWinmalee - Springwood //VinmaleeCatastrophicExtreme18237;236:239:240;67SettlementResidentialWinmalee - East DispersedWinmalee - SoutheastWinmalee - Southeast241;242:243:388;88SettlementResidentialWinmalee - SoutheastWinmaleeSpringwoodLikelyCatastrophicExtreme18243;242:243;388;99SettlementResidentialDivisionWinmaleeSpringwoodLikelyCatastrophicExtreme18244;245:246;3009SettlementResidentialDivisionWinmalee/Yellow RockSpringwoodLikelyCatastrophicExtreme18247;248:249;33171SettlementResidentialDivision DispersedWinmalee/Yellow RockSpringwoodLikelyCatastrophicExtreme18250;251:252;39517SettlementResidentialVellow Rock - NorthYellow RockSpringwoodLikelyCatastrophicExtreme18255;256;257:39517SettlementResidentialSun Valley / WarrimooSpringwoodLikelyCatastrophicExtreme18255;256;257:39518HumanResidentialWarrimoo - North DivisionSun Valley / WarrimooSpringwoodLikelyCatastrophicExtreme18261;262;263;39519Huma											
66 Settlement Residential Northwest Division Springwood/Winmalee Springwood Likely Catastrophic Extreme 18 235;236;385;38 67 Settlement Residential Winmalee - North Division Winmalee Springwood Likely Catastrophic Extreme 18 235;236;385;38 68 Settlement Residential Winmalee - North Division Winmalee Springwood Likely Catastrophic Extreme 18 241;242;243;388; 69 Settlement Residential Division Winmalee Springwood Likely Catastrophic Extreme 18 242;242;243;388; 70 Settlement Residential Objects Winmalee Springwood Likely Catastrophic Extreme 18 242;242;243;389; 71 Muman Vellow Rock Springwood Likely Catastrophic Extreme 18 255;256;257;392; 72 Settlement Residential Onklow Rock - South Yellow Rock Springwood Likely Catastrophic Extreme 18 255;256;257;393;	65	Settlement	Residential		Springwood	Springwood	Likely	Catastrophic	Extreme	1B	233;234;384
Human 67Residential SettementWinmalee - North Division Winmalee - East Dispersed (Hawkesbury Rd)Winmalee WinmaleeSpringwoodLikely LikelyCatastrophic CatastrophicExtreme1838768Settlement Residential(Hawkesbury Rd) DivisionWinmaleeSpringwoodLikelyCatastrophicExtreme1838969Settlement Human Human ResidentialDivision DispersedWinmaleeSpringwoodLikelyCatastrophicExtreme18244:245:248:39070Settlement ResidentialDivision DispersedWinmaleeSpringwoodLikelyCatastrophicExtreme18247:248:249:39171Settlement Human HumanResidentialYellow RockYellow RockSpringwoodLikelyCatastrophicExtreme18250:251:252:39272Settlement ResidentialYellow RockYellow RockSpringwoodLikelyCatastrophicExtreme18250:251:252:39373Settlement ResidentialPellow RockSpringwoodLikelyCatastrophicExtreme18253:254:393:39474Human HumanPellow Rock - North Pellow RockSpringwoodLikelyCatastrophicExtreme18255:256:257:39574Settlement ResidentialDivisionSun Valley / WarrimooSpringwoodLikelyCatastrophicExtreme18256:256:257:39576Settlement Human ResidentialBiaxland / Mount 									_		
667 Settlement Residential Winnalee - North Division Winnalee - Springwood Likely Catastrophic Extreme 18 387 66 Settlement Residential (Hawkesbury, Rd) Winnalee Springwood Likely Catastrophic Extreme 18 389 68 Settlement Residential Division Winnalee Springwood Likely Catastrophic Extreme 18 241;242;243;388; 70 Settlement Residential Division Winnalee Springwood Likely Catastrophic Extreme 18 241;242;243;388; 70 Settlement Residential Division Winnalee/Yellow Rock Springwood Likely Catastrophic Extreme 18 250;251;252;392 71 Settlement Residential Pellow Rock - North Springwood Likely Catastrophic Extreme 18 250;251;252;392 73 Settlement Residential Division Yellow Rock Springwood Likely Catastrophic Extreme 18 255;256;257;395 74 Se	66		Residential	Northwest Division	Springwood/ Winmalee	Springwood	Likely	Catastrophic	Extreme	1B	, , ,
HumanWinmalee - East DispersedWinmaleeSpringwoodLikelyCatastrophicExtreme18241:242:243;388;69SettlementResidentialWinmalee - SoutheastWinmalee - SoutheastWinmalee - SpringwoodLikelyCatastrophicExtreme18244:245:246;39070SettlementResidentialDivisionWinmalee - Yellow Rock - West DivisionWinmalee/Yellow RockSpringwoodLikelyCatastrophicExtreme18244:245:246;39071SettlementResidentialVellow Rock - West DivisionWinmalee/Yellow RockSpringwoodLikelyCatastrophicExtreme18247:248:249;39172SettlementResidentialYellow Rock - NorthYellow Rock - SpringwoodLikelyCatastrophicExtreme18250:251:252:39273SettlementResidentialDivisionDivisionYellow RockSpringwoodLikelyCatastrophicExtreme18253:254:393:39474SettlementResidentialDivisionSun Valley / WarrimooSpringwoodLikelyCatastrophicExtreme18255:256:257:39574SettlementResidentialDivisionSun Valley / WarrimooSpringwoodLikelyCatastrophicExtreme18261:262:263:35076SettlementResidentialDivisionBaxland / MarrimooBlaxland / MarrimooBlaxlandLikelyCatastrophicExtreme18264:265:266:34977SettlementResidential<	67		Posidontial	Winmaloo North Division	Winmaloo	Springwood	Likoly	Catastrophic	Extromo	18	
68SettlementResidential(Hawkesbury Rd)WinmaleeSpringwoodLikelyCatastrophicExtreme1838969SettlementResidentialDivisionWinmaleeSpringwoodLikelyCatastrophicExtreme18244;245;246;39070SettlementResidentialDivisionWinmaleeSpringwoodLikelyCatastrophicExtreme18247;248;249;39171SettlementResidentialVellow RockYellow RockSpringwoodLikelyCatastrophicExtreme18250;251;252;39271SettlementResidentialVellow RockYellow RockSpringwoodLikelyCatastrophicExtreme18250;251;252;39273SettlementResidentialDivisionYellow RockSpringwoodLikelyCatastrophicExtreme18255;256;257;35574HumanYellow Rock - SouthYellow RockSpringwoodLikelyCatastrophicExtreme18255;256;257;35575SettlementResidentialSun Valley DivisionSun Valley / WarrimooSpringwoodLikelyCatastrophicExtreme18261;262;263;35076HumanResidentialWarrimoo - North DivisionWarrimooSpringwoodLikelyCatastrophicExtreme18261;262;266;34977SettlementResidentialDivisionBlaxland / WarrimooSpringwoodLikelyCatastrophicExtreme18261;262;266;349 <t< td=""><td>07</td><td></td><td>Residential</td><td></td><td>VVIIIIIalee</td><td>Springwood</td><td>LIKEIY</td><td>Catastrophic</td><td>LAUGING</td><td>ID</td><td></td></t<>	07		Residential		VVIIIIIalee	Springwood	LIKEIY	Catastrophic	LAUGING	ID	
Human 69WinmaleeSoutheast DivisionWinmaleeSpringwoodLikelyCatastrophicExtreme1B244;245;246;390Human 70SettlementResidentialDivision DispersedWinmalee/Yellow RockSpringwoodLikelyCatastrophicExtreme1B247;248;249;39171SettlementResidentialYellow RockYellow RockSpringwoodLikelyCatastrophicExtreme1B247;248;249;39173SettlementResidentialDivision DispersedYellow RockSpringwoodLikelyCatastrophicExtreme1B250;251;252;39274SettlementResidentialDivision DispersedYellow RockSpringwoodLikelyCatastrophicExtreme1B253;254;393;39473SettlementResidentialDivisionSun Valley / WarrimooSpringwoodLikelyCatastrophicExtreme1B255;256;257;39574SettlementResidentialSun Valley DivisionSun Valley / WarrimooSpringwoodLikelyCatastrophicExtreme1B261;262;263;35076SettlementResidentialWarrimoo - North DivisionWarrimooSpringwoodLikelyCatastrophicExtreme1B264;265;266;34977SettlementResidentialDivisionSun Valley / WarrimooSpringwoodLikelyCatastrophicExtreme1B264;265;266;34976SettlementResidentialDivisionBlaxland / Glenbrook /Blax	68		Residential		Winmalee	Springwood	Likely	Catastrophic	Extreme	1B	
Human 70Human DispersedYellow Rock - West Division DispersedWinmalee/Yellow RockSpringwoodLikelyCatastrophicExtreme1B247:248:249:39171SettlementResidentialYellow Rock - North Division DispersedYellow RockSpringwoodLikelyCatastrophicExtreme1B250:251:252:39272SettlementResidentialDivision DispersedYellow RockSpringwoodLikelyCatastrophicExtreme1B250:251:252:39373SettlementResidentialDivisionYellow RockSpringwoodLikelyCatastrophicExtreme1B250:251:252:39374SettlementResidentialSun Valley DivisionSun Valley / WarrimooSpringwoodLikelyCatastrophicExtreme1B258:259:260:39674SettlementResidentialSun Valley DivisionSun Valley / WarrimooSpringwoodLikelyCatastrophicExtreme1B258:259:260:39674SettlementResidentialSun Valley DivisionSun Valley / WarrimooSpringwoodLikelyCatastrophicExtreme1B261:262:263:35075SettlementResidentialWarrimoo / Blaxland - East DivisionBlaxland / Mount RiverviewBlaxlandLikelyCatastrophicExtreme1B264:265:266:34976SettlementResidentialDivisionBlaxland / Mount RiverviewBlaxlandLikelyCatastrophicExtreme1B347:267:268:266 <td< td=""><td></td><td>Human</td><td></td><td>Winmalee - Southeast</td><td></td><td></td><td>, i i i i i i i i i i i i i i i i i i i</td><td>•</td><td></td><td></td><td></td></td<>		Human		Winmalee - Southeast			, i i i i i i i i i i i i i i i i i i i	•			
70SettlementResidentialDispersedWinmalee/Yellow RockSpringwoodLikelyCatastrophicExtreme1B247;248;249;39171SettlementResidentialYellow RockYellow RockSpringwoodLikelyCatastrophicExtreme1B250;251;252;39272SettlementResidentialDivision DispersedYellow RockSpringwoodLikelyCatastrophicExtreme1B253;254;393;39473SettlementResidentialDivisionYellow Rock - SouthYellow RockSpringwoodLikelyCatastrophicExtreme1B255;256;257;3954HumanYellow Rock - SouthYellow RockSpringwoodLikelyCatastrophicExtreme1B255;256;257;39574SettlementResidentialSun Valley DivisionSun Valley / WarrimooSpringwoodLikelyCatastrophicExtreme1B256;256;257;39575SettlementResidentialWarrimoo - North DivisionWarrimooSpringwoodLikelyCatastrophicExtreme1B261;262;263;35076SettlementResidentialDivisionBlaxland / Mount RiverviewBlaxland / MountLikelyCatastrophicExtreme1B264;265;266;34977SettlementResidentialEastern EscarpmentMount RiverviewBlaxland / MountElastand / Mount RiverviewBlaxland / Mount RiverviewBlaxland / Mount RiverviewBlaxland / Glenbrook /Extreme1B247;247;275;274;275	69		Residential		Winmalee	Springwood	Likely	Catastrophic	Extreme	1B	244;245;246;390
Till TotalHuman ResidentialYellow RockYellow RockSpringwoodLikelyCatastrophicExtreme1B250;251;252;39272SettlementResidentialDivision DispersedYellow RockSpringwoodLikelyCatastrophicExtreme1B250;251;252;39273SettlementResidentialDivisionYellow Rock - South Yellow Rock - South UnisionYellow RockSpringwoodLikelyCatastrophicExtreme1B253;254;393;39474SettlementResidentialSun Valley DivisionSun Valley / WarrimooSpringwoodLikelyCatastrophicExtreme1B256;256;257;39574SettlementResidentialSun Valley DivisionSun Valley / WarrimooSpringwoodLikelyCatastrophicExtreme1B256;256;257;39575SettlementResidentialWarrimoo - North DivisionWarrimooSpringwoodLikelyCatastrophicExtreme1B261;262;263;35076SettlementResidentialWarrimoo / Biaxland - East DivisionBlaxland / Mount RiverviewBlaxlandLikelyCatastrophicExtreme1B264;265;266;34978SettlementResidentialEastern EscarpmentBlaxland / Glenbrook / Mount RiverviewBlaxland / Glenbrook / Mount RiverviewBlaxlandLikelyCatastrophicExtreme1B247;267;268;26978SettlementResidentialEastern EscarpmentBlaxland / Glenbrook / Mount RiverviewBlaxland <td>=0</td> <td></td> <td>5 // .</td> <td></td> <td></td> <td></td> <td></td> <td></td> <td></td> <td></td> <td>o /= o /o o /o oo /</td>	=0		5 // .								o /= o /o o /o oo /
71SettlementResidentialYellow RockYellow RockSpringwoodLikelyCatastrophicExtreme1B250;251;252;39272SettlementResidentialDivision DispersedYellow Rock - NorthLikelyCatastrophicExtreme1B253;254;393;39473SettlementResidentialDivision DispersedYellow RockSpringwoodLikelyCatastrophicExtreme1B253;254;393;39473SettlementResidentialDivisionYellow Rock - SouthCatastrophicExtreme1B255;256;257;39574HumanResidentialSun Valley DivisionSun Valley / WarrimooSpringwoodLikelyCatastrophicExtreme1B256;256;257;39575SettlementResidentialWarrimoo - North DivisionWarrimooSpringwoodLikelyCatastrophicExtreme1B261;262;263;35076SettlementResidentialDivisionBlaxland / WarrimooBlaxlandLikelyCatastrophicExtreme1B264;265;266;34977SettlementResidentialDivisionBlaxland / MountBlaxlandLikelyCatastrophicExtreme1B264;265;266;34978HumanResidentialDivisionBlaxland / MountBlaxlandLikelyCatastrophicExtreme1B270;271;272;34878HumanResidentialEastern EscarpmentMount RiverviewBlaxlandLikelyCatastrophicExtreme1B270;271;272;3	70		Residential	Dispersed	Winmalee/Yellow Rock	Springwood	Likely	Catastrophic	Extreme	1B	247;248;249;391
Human SettlementYellow Rock - North Division DispersedYellow RockSpringwoodLikelyCatastrophicExtreme1B253:254:393:39473SettlementResidentialDivision DispersedYellow RockSpringwoodLikelyCatastrophicExtreme1B255:256:257:39574SettlementResidentialSun Valley DivisionSun Valley / WarrimooSpringwoodLikelyCatastrophicExtreme1B255:256:257:39574SettlementResidentialSun Valley DivisionSun Valley / WarrimooSpringwoodLikelyCatastrophicExtreme1B256:259:260:39675SettlementResidentialWarrimoo - North DivisionWarrimooSpringwoodLikelyCatastrophicExtreme1B261:262:263:35076SettlementResidentialDivisionBlaxland - WarrimooBlaxland / MountRiverviewBlaxland / MountLikelyCatastrophicExtreme1B264:265:266:34977SettlementResidentialBlaxland / Mount RiverviewBlaxland / MountRiverviewBlaxlandLikelyCatastrophicExtreme1B347:267:268:26978SettlementResidentialEastern EscarpmentBlaxland / Glenbrook / Mount RiverviewBlaxlandLikelyCatastrophicExtreme1B270:271:272:34879SettlementResidentialDivisionBlaxland - West DivisionBlaxland - GlenbrookBlaxlandLikelyCatastrophicExtreme <t< td=""><td>71</td><td></td><td>Residential</td><td>Yellow Bock</td><td>Yellow Rock</td><td>Springwood</td><td>Likely</td><td>Catastrophic</td><td>Extreme</td><td>1B</td><td>250.251.252.302</td></t<>	71		Residential	Yellow Bock	Yellow Rock	Springwood	Likely	Catastrophic	Extreme	1B	250.251.252.302
72SettlementResidentialDivision DispersedYellow RockSpringwoodLikelyCatastrophicExtreme1B253;254;393;39473SettlementResidentialDivisionYellow Rock - SouthSpringwoodLikelyCatastrophicExtreme1B255;256;257;39574HumanResidentialSun Valley DivisionSun Valley / WarrimooSpringwoodLikelyCatastrophicExtreme1B258;259;260;39675SettlementResidentialWarrimoo - North DivisionWarrimooSpringwoodLikelyCatastrophicExtreme1B261;262;263;350HumanMarrimoo - North DivisionWarrimooBlaxland / WarrimooSpringwoodLikelyCatastrophicExtreme1B261;262;263;350HumanResidentialDivisionBlaxland / WarrimooBlaxlandLikelyCatastrophicExtreme1B261;262;263;35076SettlementResidentialDivisionBlaxland / MountBlaxland / MountRiverviewBlaxlandLikelyCatastrophicExtreme1B347;267;268;26977SettlementResidentialDivisionBlaxland / Glenbrook / Mount RiverviewBlaxlandLikelyCatastrophicExtreme1B346;273;274;27579SettlementResidentialDivisionBlaxland / Glenbrook / Mount RiverviewBlaxlandLikelyCatastrophicExtreme1B346;273;274;27579SettlementResidentialDivision<	/		Residential			opinigwood	LIKCIY	Oatastrophic	Extreme		200,201,202,002
73SettlementResidentialDivisionYellow RockSpringwoodLikelyCatastrophicExtreme1B255;256;257;39574SettlementResidentialSun Valley DivisionSun Valley / WarrimooSpringwoodLikelyCatastrophicExtreme1B258;259;260;39675SettlementResidentialWarrimoo - North DivisionWarrimooSpringwoodLikelyCatastrophicExtreme1B261;262;263;35076SettlementResidentialWarrimoo / Blaxland - EastMarrimooBlaxland / WarrimooBlaxlandLikelyCatastrophicExtreme1B264;265;266;34976SettlementResidentialDivisionBlaxland / MountRiverviewBlaxland / MountLikelyCatastrophicExtreme1B264;265;266;34977SettlementResidentialBlaxland / Mount RiverviewBlaxland / MountBlaxland / MountLikelyCatastrophicExtreme1B347;267;268;26978SettlementResidentialEastern EscarpmentMount RiverviewBlaxland / Glenbrook /< Mount RiverviewBlaxland / Glenbrook / Mount RiverviewBlaxlandLikelyCatastrophicExtreme1B270;271;272;34879SettlementResidentialDivisionMarimoo / BlaxlandBlaxlandLikelyCatastrophicExtreme1B346;273;274;2758HumanBlaxland / Glenbrook - SottlementBlaxland / Glenbrook - SottlementBlaxland / GlenbrookLikely	72		Residential		Yellow Rock	Springwood	Likely	Catastrophic	Extreme	1B	253;254;393;394
Human SettlementResidentialSun Valley DivisionSun Valley / WarrimooSpringwoodLikelyCatastrophicExtreme1B258;259;260;39675BettlementResidentialWarrimoo - North DivisionWarrimooSpringwoodLikelyCatastrophicExtreme1B261;262;263;35076BettlementResidentialDivisionWarrimoo / Blaxland - EastBlaxland / WarrimooBlaxland / WarrimooBlaxlandLikelyCatastrophicExtreme1B264;265;266;34976SettlementResidentialDivisionBlaxland / Mount RiverviewBlaxland / Mount RiverviewBlaxland / Mount RiverviewExtreme1B264;265;266;34977SettlementResidentialEastern EscarpmentBlaxland / Mount RiverviewBlaxland / Glenbrook / Mount RiverviewBlaxlandLikelyCatastrophicExtreme1B247;267;268;26978SettlementResidentialEastern EscarpmentBlaxland / Glenbrook / Mount RiverviewBlaxlandLikelyCatastrophicExtreme1B270;271;272;34879SettlementResidentialDivisionBlaxland / Glenbrook - Warrimoo / Blaxland / Glenbrook - Blaxland / GlenbrookBlaxlandLikelyCatastrophicExtreme1B346;273;274;27580SettlementResidentialSouthwest Outer DivisionBlaxland / GlenbrookBlaxlandLikelyCatastrophicExtreme1B345;276;277;27881SettlementResidentialDivisio		Human		Yellow Rock - South							
74SettlementResidentialSun Valley DivisionSun Valley / WarrimooSpringwoodLikelyCatastrophicExtreme1B258;259;260;39675SettlementResidentialWarrimoo - North DivisionWarrimooSpringwoodLikelyCatastrophicExtreme1B261;262;263;35076SettlementResidentialWarrimoo / Blaxland - East DivisionBlaxland / WarrimooBlaxland / WarrimooBlaxlandLikelyCatastrophicExtreme1B264;265;266;34976SettlementResidentialDivisionBlaxland / Mount Riverview Northwest DivisionBlaxland / Mount RiverviewBlaxland / Mount RiverviewBlaxland / Mount Blaxland / Glenbrook / Mount RiverviewExtreme1B264;265;266;34977SettlementResidentialEastern EscarpmentBlaxland / Glenbrook / Mount RiverviewBlaxland / Glenbrook / Mount RiverviewBlaxland / Glenbrook / Mount RiverviewExtreme1B270;271;272;34878SettlementResidentialEastern EscarpmentMount Riverview Mount RiverviewBlaxlandLikelyCatastrophicExtreme1B346;273;274;27579SettlementResidentialDivisionWarrimoo / BlaxlandBlaxlandLikelyCatastrophicExtreme1B346;273;274;27580SettlementResidentialDivisionBlaxland / Glenbrook - Southwest Outer DivisionBlaxland / GlenbrookBlaxlandLikelyCatastrophicExtreme1B345;276;277;278<	73		Residential	Division	Yellow Rock	Springwood	Likely	Catastrophic	Extreme	1B	255;256;257;395
Human SettlementResidentialWarrimoo - North DivisionWarrimooSpringwoodLikelyCatastrophicExtreme1B261;262;263;350Human 76SettlementResidentialDivisionBlaxland - East DivisionBlaxland / WarrimooBlaxland / WarrimooBlaxlandLikelyCatastrophicExtreme1B264;265;266;34977SettlementResidentialOvorthwest DivisionBlaxland / Mount RiverviewBlaxland / Mount RiverviewBlaxland / Mount RiverviewLikelyCatastrophicExtreme1B264;265;266;34978SettlementResidentialEastern EscarpmentBlaxland / Glenbrook / Mount RiverviewBlaxland / Glenbrook / Mount RiverviewBlaxland / Glenbrook / Mount RiverviewBlaxlandLikelyCatastrophicExtreme1B270;271;272;34879SettlementResidentialDivisionWarrimoo / Blaxland - West Mount RiverviewBlaxlandBlaxlandLikelyCatastrophicExtreme1B346;273;274;27580SettlementResidentialDivisionBlaxland / GlenbrookBlaxlandLikelyCatastrophicExtreme1B346;273;274;27581SettlementResidentialDivisionBlaxland / GlenbrookBlaxlandLikelyCatastrophicExtreme1B346;273;274;27581SettlementResidentialDivisionBlaxland / GlenbrookBlaxlandLikelyCatastrophicExtreme1B345;276;277;27881Settleme	74		Desidential			On the many of	1 Hereiter	Octoothership	E.t.	40	050 050 000 000
75SettlementResidentialWarrimoo - North DivisionWarrimooSpringwoodLikelyCatastrophicExtreme1B261;262;263;35076SettlementResidentialDivisionBlaxland / Baxland / WarrimooBlaxland / WarrimooBlaxlandLikelyCatastrophicExtreme1B264;265;266;34977SettlementResidentialBlaxland / Mount RiverviewBlaxland / MountBlaxland / MountExtreme1B347;267;268;26978SettlementResidentialEastern EscarpmentBlaxland / Glenbrook /< Mount RiverviewBlaxland / Glenbrook / Mount RiverviewBlaxland / Glenbrook / Mount RiverviewBlaxland / Glenbrook / Mount RiverviewExtreme1B347;267;268;26978SettlementResidentialEastern EscarpmentBlaxland / Glenbrook / Mount RiverviewBlaxland / Glenbrook / Mount RiverviewBlaxlandLikelyCatastrophicExtreme1B346;273;274;275;34879SettlementResidentialBlaxland / Glenbrook - Southwest Outer DivisionWarrimoo / BlaxlandBlaxlandLikelyCatastrophicExtreme1B346;273;274;27580SettlementResidentialBlaxland / Glenbrook - Southwest Outer DivisionBlaxland / GlenbrookBlaxlandLikelyCatastrophicExtreme1B345;276;277;27881Human SettlementResidentialGlenbrook - West Inner DivisionBlaxland / GlenbrookBlaxlandLikelyCatastrophicExtreme1B345;276;277;278 <td>74</td> <td></td> <td>Residential</td> <td>Sun valley Division</td> <td>Sun Valley / Warrimoo</td> <td>Springwood</td> <td>LIKEIY</td> <td>Catastrophic</td> <td>Extreme</td> <td>18</td> <td>258;259;260;396</td>	74		Residential	Sun valley Division	Sun Valley / Warrimoo	Springwood	LIKEIY	Catastrophic	Extreme	18	258;259;260;396
Human 76BesidentialWarrimoo / Blaxland - East DivisionBlaxland / WarrimooBlaxland / WarrimooBlaxlandLikelyCatastrophicExtreme1B264;265;266;349Human 77SettlementResidential- Northwest DivisionBlaxland / Mount RiverviewBlaxland / Mount RiverviewBlaxlandLikelyCatastrophicExtreme1B347;267;268;269Human 78SettlementResidentialEastern EscarpmentBlaxland / Glenbrook / Mount RiverviewBlaxlandLikelyCatastrophicExtreme1B270;271;272;348Human 79SettlementResidentialEastern EscarpmentBlaxland - West Mount RiverviewBlaxlandLikelyCatastrophicExtreme1B270;271;272;348Human 80SettlementResidentialDivisionWarrimoo / BlaxlandBlaxlandBlaxlandLikelyCatastrophicExtreme1B346;273;274;27580Settlement ResidentialBlaxland / Glenbrook - Southwest Outer DivisionBlaxland / GlenbrookBlaxlandLikelyCatastrophicExtreme1B346;273;274;27581Settlement ResidentialGlenbrook - West Inner DivisionGlenbrookBlaxlandLikelyCatastrophicExtreme1B279;280;281;39781Settlement HumanResidentialDivisionGlenbrookBlaxlandLikelyCatastrophicExtreme1B279;280;281;39781Settlement HumanResidentialDivisionGlenbroo	75		Residential	Warrimoo - North Division	Warrimoo	Springwood	Likely	Catastrophic	Extreme	1B	261.262.263.350
Human Residential Blaxland / Mount Riverview Blaxland / Mount Blaxland / Mount Blaxland / Mount Blaxland Likely Catastrophic Extreme 1B 347;267;268;269 Human Human Residential Eastern Escarpment Blaxland / Glenbrook / Mount Riverview Blaxland Likely Catastrophic Extreme 1B 347;267;268;269 Human Residential Eastern Escarpment Mount Riverview Blaxland Likely Catastrophic Extreme 1B 270;271;272;348 79 Settlement Residential Division Warrimoo / Blaxland Blaxland Blaxland Likely Catastrophic Extreme 1B 346;273;274;275 80 Settlement Residential Southwest Outer Division Blaxland / Glenbrook Blaxland Likely Catastrophic Extreme 1B 345;276;277;278 80 Settlement Residential Southwest Outer Division Blaxland / Glenbrook Blaxland Likely Catastrophic Extreme 1B 345;276;277;278 81 Settlement Residential Division Glenbrook B								Calactiophilo			
77SettlementResidential- Northwest DivisionRiverviewBlaxland / Glenbrook / Mount RiverviewLikelyCatastrophicExtreme1B347;267;268;26978SettlementResidentialEastern EscarpmentBlaxland / Glenbrook / Mount RiverviewBlaxland / Glenbrook / BlaxlandLikelyCatastrophicExtreme1B270;271;272;34879SettlementResidentialDivisionWarrimoo / Blaxland - West 	76	Settlement	Residential	Division	Blaxland / Warrimoo	Blaxland	Likely	Catastrophic	Extreme	1B	264;265;266;349
77SettlementResidential- Northwest DivisionRiverviewBlaxland / Glenbrook / Mount RiverviewLikelyCatastrophicExtreme1B347;267;268;26978SettlementResidentialEastern EscarpmentBlaxland / Glenbrook / Mount RiverviewBlaxland / Glenbrook / BlaxlandLikelyCatastrophicExtreme1B270;271;272;34879SettlementResidentialDivisionWarrimoo / Blaxland - West DivisionWarrimoo / BlaxlandBlaxlandLikelyCatastrophicExtreme1B346;273;274;27580SettlementResidentialBlaxland / Glenbrook - Southwest Outer DivisionBlaxland / GlenbrookBlaxland / GlenbrookExtreme1B345;276;277;27880SettlementResidentialGlenbrook - Southwest Outer DivisionBlaxland / GlenbrookBlaxlandLikelyCatastrophicExtreme1B345;276;277;27881SettlementResidentialGlenbrook - West Inner DivisionGlenbrookBlaxlandLikelyCatastrophicExtreme1B279;280;281;39781SettlementResidentialDivisionGlenbrookBlaxlandLikelyCatastrophicExtreme1B279;280;281;39781SettlementResidentialDivisionGlenbrookBlaxlandLikelyCatastrophicExtreme1B279;280;281;39781SettlementResidentialDivisionGlenbrookBlaxlandLikelyCatastrophicExtreme1B279;280											
Human 78ResidentialEastern EscarpmentBlaxland / Glenbrook / Mount RiverviewBlaxlandLikelyCatastrophicExtreme1B270;271;272;34879SettlementResidentialWarrimoo / Blaxland - West DivisionWarrimoo / BlaxlandBlaxlandBlaxlandLikelyCatastrophicExtreme1B346;273;274;27580SettlementResidentialBlaxland / Glenbrook - Southwest Outer DivisionBlaxland / GlenbrookBlaxland / GlenbrookBlaxlandLikelyCatastrophicExtreme1B346;273;274;27580SettlementResidentialSouthwest Outer DivisionBlaxland / GlenbrookBlaxland / GlenbrookBlaxlandLikelyCatastrophicExtreme1B345;276;277;27881SettlementResidentialDivisionGlenbrookBlaxlandBlaxlandLikelyCatastrophicExtreme1B279;280;281;39781SettlementResidentialDivisionGlenbrookBlaxlandLikelyCatastrophicExtreme1B279;280;281;397HumanImage: Contract Contra					-						
78SettlementResidentialEastern EscarpmentMount RiverviewBlaxlandLikelyCatastrophicExtreme1B270;271;272;34879SettlementResidentialWarrimoo / Blaxland - WestWarrimoo / Blaxland - WestBlaxlandLikelyCatastrophicExtreme1B346;273;274;27580SettlementResidentialBlaxland / Glenbrook - Southwest Outer DivisionBlaxland / GlenbrookBlaxland / GlenbrookExtreme1B345;276;277;27881SettlementResidentialGlenbrook - West Inner DivisionBlaxland / GlenbrookBlaxlandLikelyCatastrophicExtreme1B345;276;277;27881SettlementResidentialDivisionGlenbrookBlaxlandElaxlandLikelyCatastrophicExtreme1B279;280;281;39781SettlementResidentialDivisionGlenbrookBlaxlandLikelyCatastrophicExtreme1B279;280;281;39781HumanFesidentialDivisionGlenbrookBlaxlandLikelyCatastrophicExtreme1B279;280;281;397	77		Residential	- Northwest Division		Blaxland	Likely	Catastrophic	Extreme	1B	347;267;268;269
Human 79SettlementResidentialWarrimoo / Blaxland - West DivisionWarrimoo / BlaxlandBlaxlandBlaxlandLikelyCatastrophicExtreme1B346;273;274;27580SettlementResidentialBlaxland / Glenbrook - Southwest Outer DivisionBlaxland / GlenbrookBlaxland / GlenbrookBlaxland / GlenbrookBlaxland / GlenbrookBlaxland / GlenbrookBlaxlandLikelyCatastrophicExtreme1B345;276;277;27881SettlementResidentialGlenbrook - West Inner DivisionGlenbrookBlaxlandBlaxlandLikelyCatastrophicExtreme1B279;280;281;397HumanHumanImage: Contract of the setting	78		Residential	Eastern Escarnment		Blayland	Likely	Catastrophic	Extreme	1B	270.271.272.348
79 Settlement Residential Division Warrimoo / Blaxland Blaxland Likely Catastrophic Extreme 1B 346;273;274;275 80 Human Blaxland / Glenbrook - Southwest Outer Division Blaxland / Glenbrook Blaxland / Glenbrook Blaxland / Glenbrook Extreme 1B 345;276;277;278 80 Settlement Residential Glenbrook - West Inner Blaxland / Glenbrook Blaxland Likely Catastrophic Extreme 1B 345;276;277;278 81 Settlement Residential Glenbrook - West Inner Blaxland Likely Catastrophic Extreme 1B 279;280;281;397 81 Settlement Residential Division Glenbrook Blaxland Likely Catastrophic Extreme 1B 279;280;281;397 81 Human Likely Catastrophic Extreme 1B 279;280;281;397	10		Residential		Would Have New	Diaxiand	LIKCIY	Oatastrophic	Extreme		210,211,212,040
80 Settlement Residential Southwest Outer Division Blaxland / Glenbrook Blaxland Likely Catastrophic Extreme 1B 345;276;277;278 81 Human Glenbrook - West Inner Glenbrook - West Inner Blaxland Likely Catastrophic Extreme 1B 345;276;277;278 81 Settlement Residential Division Glenbrook Blaxland Likely Catastrophic Extreme 1B 279;280;281;397 Human Human Feasibility Feasibility Feasibility Feasibility Feasibility Feasibility Feasibility	79		Residential		Warrimoo / Blaxland	Blaxland	Likely	Catastrophic	Extreme	1B	346;273;274;275
Human Glenbrook - West Inner Glenbrook Blaxland Likely Catastrophic Extreme 1B 279;280;281;397 Human Human Extreme IB 279;280;281;397 IB							-				
81 Settlement Residential Division Glenbrook Blaxland Likely Catastrophic Extreme 1B 279;280;281;397 Human Hum	80		Residential		Blaxland / Glenbrook	Blaxland	Likely	Catastrophic	Extreme	1B	345;276;277;278
Human I I I I I I I I I I I I I I I I I I I			Desidential	-	Olambarata	Disadamid	L H h .	Octostanti	Estav	40	070.000.004.007
	81		Residential	DIVISION	Gienbrook	Blaxiand	LIKEIY	Catastrophic	Extreme	пВ	279;280;281;397
	82	Settlement	Residential	Glenbrook - East Division	Glenbrook	Blaxland	Likely	Catastrophic	Extreme	1B	282;283;284;398

34 | Page

Map Ref	Accest Trues	Asset	Accest Nome	Accetlention	Diamlass Arros		C	Diale	Dui qui tu	Transferrent No.
No	Asset Type Human	Sub-type	Asset Name	Asset Location	Display Area	Likelihood	Consequence	Risk	Priority	Treatment No
83	Settlement	Residential	Lapstone	Lapstone	Blaxland	Likely	Catastrophic	Extreme	1B	285;286;399
00	Human	Special Fire	Lapstone	Lapsione	Diaxianu	LIKEIY	Catastrophic	LXIIeille	ТВ	203,200,399
84	Settlement	Protection	Lapstone Preschool	Lapstone	Blaxland	Likely	Catastrophic	Extreme	1B	292;293;402
	Human	Special Fire		Lapotono	Didxiding	Lintory	Guidoli opino	Extronito		202,200,102
85	Settlement	Protection	Lapstone Public School	Lapstone	Blaxland	Likely	Catastrophic	Extreme	1B	294;295;296;403
	Human	Special Fire								- , - , ,
86	Settlement	Protection	Glenbrook Pre School	Glenbrook	Blaxland	Likely	Catastrophic	Extreme	1B	297;298;299
	Human	Special Fire								
87	Settlement	Protection	Blaxland High School	Blaxland	Blaxland	Likely	Catastrophic	Extreme	1B	300;301;404
	Human	Special Fire	Blaxland East Primary							
88	Settlement	Protection	School	Blaxland	Blaxland	Likely	Catastrophic	Extreme	1B	302;303;405
00	Human	Special Fire	Disidenti Drimento Osharak	Disadamid	Disadamid	1.9	Ostastast	E. turner	4.5	004.005.000
89	Settlement Human	Protection Special Fire	Blaxland Primary School Mount Riverview Primary	Blaxland	Blaxland	Likely	Catastrophic	Extreme	1B	304;305;306
90	Settlement	Protection	School	Mount Riverview	Blaxland	Likely	Catastrophic	Extreme	1B	325:326:406
90	Human	Special Fire	John Wycliffe Christian		Diaxianu	LIKEIY	Catastrophic	LXIIeme	ID	323,320,400
91	Settlement	Protection	School	Warrimoo	Springwood	Likely	Catastrophic	Extreme	1B	327;328;329;330
	Human	Special Fire					Calability	2,4,0,1,0		011,010,010,000
92	Settlement	Protection	Greek Monastery	Yellow Rock	Springwood	Likely	Catastrophic	Extreme	1B	307;308;407
	Human	Special Fire								
93	Settlement	Protection	Endeavour Nursing Home	Springwood	Springwood	Likely	Catastrophic	Extreme	1B	309;310;408
	Human	Special Fire	Lyndhurst Retirement							
94	Settlement	Protection	Village	Springwood	Springwood	Likely	Catastrophic	Extreme	1B	331;332;409
05	Human	Special Fire	Buckland Village &	o ·					15	044.040.440
95	Settlement	Protection	Convalescent Hospital	Springwood	Springwood	Likely	Catastrophic	Extreme	1B	311;312;410
	1.1	On a sint Fire	Blue Mountains Grammar							
96	Human Settlement	Special Fire Protection	School-Preparatory Campus	Springwood	Springwood	Likely	Catastrophic	Extreme	1B	333;334;335
90	Human	Special Fire	Campus	Springwood	Springwood	LIKEIY	Catastrophic	Extreme	ID	333,334,335
97	Settlement	Protection	Blue Gum Lodge	Springwood	Springwood	Likely	Catastrophic	Extreme	1B	313;314;411
	Human	Special Fire	Wentworth Falls Public	opinigwood	opinigwood	Likery	Oddoliopilio	Extreme		010,014,411
98	Settlement	Protection	School	Wentworth Falls	Katoomba	Likely	Catastrophic	Extreme	1B	336;337;412
	Human	Special Fire	Blue Mountains District			,				,,
99	Settlement	Protection	Memorial Hospital	Katoomba	Katoomba	Likely	Catastrophic	Extreme	1B	338;339;413
	Human	Special Fire	Blue Mountains Christian							
100	Settlement	Protection	School	Blackheath	Blackheath	Likely	Catastrophic	Extreme	1B	317;318;319
	Human	Special Fire								
101	Settlement	Protection	Vipasana Meditation Centre	Blackheath	Blackheath	Likely	Catastrophic	Extreme	1B	320;321;322
100	Human	Special Fire	The Oregon Destroy Oall	Manuat Viata :: -	Dissides at h	Likeba	Ostasticult	E due in a	40	240-244-444
102	Settlement	Protection	The Grange Barker College	Mount Victoria	Blackheath	Likely	Catastrophic	Extreme	1B	340;341;414
103	Human Settlement	Special Fire Protection	Eltham Park Youth Camp	Mount Victoria	Blackheath	Likely	Catastrophic	Extreme	1B	342;343;344
103	Gettiement				Diachileatii		Calastrophic	LAUGING		042,040,044

35 | Page

Map Ref		Asset								
No	Asset Type	Sub-type	Asset Name	Asset Location	Display Area	Likelihood	Consequence	Risk	Priority	Treatment No
104	Human Settlement	Residential	Queen Victoria Hospital Site	Wentworth Falls	Katoomba	Likely	Catastrophic	Extreme	1B	287;288;289;359
104	Human	Special Fire	Katoomba Christian		Katoomba	LIKEIY	Catastrophic	Extreme	ID	201,200,209,309
105	Settlement	Protection	Convention Centre	Katoomba	Katoomba	Likely	Catastrophic	Extreme	1B	2;3;415
	Human	Special Fire	Random House - Guides			,				1-1 -
106	Settlement	Protection	NSW	Mount Victoria	Blackheath	Likely	Catastrophic	Extreme	1B	323;324;416
	Human									
107	Settlement	Residential	Katoomba - South Division	Katoomba	Katoomba	Almost certain	Major	Extreme	1C	422;423;424
108	Human Settlement	Residential	Linden Village & Dispersed	Lindon	Hazelbrook	Almost cortain	Major	Extromo	1C	419;420;421;445; 446
100	Human	Special Fire	Linden village & Dispersed	Linden	Hazeibrook	Almost certain	Major	Extreme		440
109	Settlement	Protection	Springwood Hospital	Springwood	Springwood	Almost certain	Major	Extreme	1C	425:426
	Human	Special Fire	opinigitood toopital	opinighteed						,
110	Settlement	Protection	Korowal School	Hazelbrook	Hazelbrook	Almost certain	Major	Extreme	1C	427;428;447
			Electricity Sub-Station -							
111	Economic	Infrastructure	Blackheath	Blackheath	Blackheath	Almost certain	Major	Extreme	1C	430;448
112	Economic	Infractructura	Katoomba Water Filtration Plant / SCA Office	Kataamba	Kataamba	Almost cortain	Major	Extreme	1C	431;449
112	Economic	Infrastructure	Electricity Sub-Station -	Katoomba	Katoomba	Almost certain	Major	Extreme		431,449
113	Economic	Infrastructure	Wentworth Falls	Wentworth Falls	Katoomba	Almost certain	Major	Extreme	1C	432;450
114	Economic	Infrastructure	Katoomba Airfield Electricity Substation -	Medlow Bath	Blackheath	Almost certain	Major	Extreme	1C	434;451;452
115	Economic	Infrastructure	Medlow Bath	Medlow Bath	Blackheath	Almost certain	Major	Extreme	1C	433;453;454
110	Leonomic	Innastructure	Communications Tower -	Mediow Bath	Diackricatri	Amost contain	1Viajoi	Extreme	10	+00,+00,+04
116	Economic	Infrastructure	Bodington Hill	Wentworth Falls	Katoomba	Almost certain	Major	Extreme	1C	435
							,			
			Electricity Sub-Station &							
117	Economic	Infrastructure	Railway Depot - Lawson	Lawson	Hazelbrook	Almost certain	Major	Extreme	1C	436;455
118	Cultural	Other	Norman Lindsay Gallery	Faulconbridge	Springwood	Almost certain	Major	Extreme	1C	442;456
		Drinking Water		Ŭ			Í			,
119	Economic	Catchment	Woodford Special Area	Linden	Hazelbrook	Almost certain	Major	Extreme	1C	439
		Drinking Water								
120	Economic	Catchment	Katoomba Special Area	Katoomba	Katoomba	Almost certain	Major	Extreme	1C	440
121	Economic	Drinking Water Catchment	Blackheath Special Area	Blackheath	Blackheath	Almost certain	Major	Extreme	1C	441
121	LCOHOITIIC	Tourist and	Govetts Leap Lookout &	Diackileatti	Diackrieatri	Almost certain	iviaj0i	LXIIeille	10	441
122	Economic	Recreational	Walking Tracks	Blackheath	Blackheath	Almost certain	Major	Extreme	1C	438
		Tourist and					· · · · · ·			
123	Economic	Recreational	Cathedral Reserve	Mount Wilson	The Mounts	Almost certain	Major	Extreme	1C	3;444
	Human									465;466;467;494;
124	Settlement	Residential	Mount Wilson - South	Mount Wilson	The Mounts	Likely	Major	Very High	2A	495

Map Ref No	Asset Type	Asset Sub-type	Asset Name	Asset Location	Display Area	Likelihood	Consequence	Risk	Priority	Treatment No
NO	Human	Sub-type	Katoomba - North Division	Asset Location	Display Area	Likeiinoou	Consequence	RISK	Phoney	
125	Settlement	Residential	Inner	Katoomba	Katoomba	Likelv	Major	Very High	2A	468;469;470;496
	Human	Special Fire	Our Lady of the Nativity			,	,	J		
126	Settlement	Protection	School	Lawson	Hazelbrook	Likely	Major	Very High	2A	471;497
127	Economic	Tourist and Recreational	Wentworth Falls Picnic Area/Lookout & Walking Tracks	Wentworth Falls	Katoomba	Likely	Major	Very High	2A	486
128	Economic	Infrastructure	CASA Tower - Mt Boyce	Blackheath	Blackheath	Likely	Major	Very High	2A	477
129	Economic	Infrastructure	Communications Tower - Explorers Tree Hill	Katoomba	Katoomba	Likely	Major	Very High	2A	478;502
130	Economic	Infrastructure	Katoomba Emergency Services Centre	Katoomba	Katoomba	Likely	Major	Very High	2A	479;503
131	Economic	Infrastructure	CASA Tower - Kings Tableland	Wentworth Falls	Katoomba	Likely	Major	Very High	2A	480;504
132	Economic	Infrastructure	Electricity Substation - Springwood	Springwood	Springwood	Likely	Major	Very High	2A	481;505
133	Economic	Infrastructure	Electricity Sub-Station - Blaxland	Blaxland	Blaxland	Likely	Major	Very High	2A	482;506
134	Economic	Infrastructure	RAAF Glenbrook	Glenbrook	Blaxland	Likely	Major	Very High	2A	483;484
135	Economic	Commercial	Logan Brae Orchard	Shipley	Blackheath	Likely	Major	Very High	2A	473;500
136	Economic	Commercial	Hydro Majestic Complex	Medlow Bath	Blackheath	Likely	Major	Very High	2A	474;501
137	Economic	Commercial	Scenic World Complex & Walking Tracks	Katoomba	Katoomba	Likely	Major	Very High	2A	475;476
138	Economic	Tourist and Recreational	Echo Point/Three Sisters & Walking Tracks	Katoomba	Katoomba	Likely	Major	Very High	2A	487;488
139	Economic	Commercial	Conservation Hut & Walking Tracks	Wentworth Falls	Katoomba	Likely	Major	Very High	2A	472;499
140	Cultural	Other	Wentworth Falls School of Arts	Wentworth Falls	Katoomba	Likely	Major	Very High	2A	491
141	Economic	Infrastructure	Electricity Sub-Station Faulconbridge	Faulconbridge	Springwood	Likely	Major	Very High	2A	485;507
142	Cultural	Non Indigenous	Kedumba Slab Hut	Kedumba Crossing	South	Likely	Major	Very High	2A	490
143	Economic	Drinking Water Catchment	Warragamba Special Area	Cedar Valley	Megalong Valley	Likely	Major	Very High	2A	489
144	Economic	Infrastructure	Cox River Monitoring Site (E083) & Camp	Kelpie Point / Coxes River	South	Likely	Major	Very High	2A	492
145	Economic	Infrastructure	Kedumba Crossing Monitoring Site (E157)	Kedumba Valley	South	Likely	Major	Very High	2A	493

No. Asset Type Sub-type Asset Type Sub-type Asset Type Sub-type Asset Type Priority Treatment No 146 Settement Protection School Maint Ukely Major Very High 2A 498 147 Settement Protection Facility Springwood Springwood Likely Major Very High 2A 508,509 148 Cultural Springwood Springwood Springwood Likely Major Very High 2A 511,515,519 148 Cultural Springinal Race-Three Katoomba Likely Major Very High 2A 512,515,520 149 Cultural Significance Aboriginal Place-Neg Katoomba Likely Major Very High 2A 513,517,521 151 Cultural Significance Tablefand Katoomba Likely Major Very High 2A 514,518,522 152 Cultural Significance Tablefand <td< th=""><th>Map Ref</th><th></th><th>Asset</th><th></th><th></th><th></th><th></th><th></th><th></th><th></th><th></th></td<>	Map Ref		Asset								
146 Settlement Protection School Mount Victoria Blackheath Likely Major Very High 2A 498 147 Settlement Protection Facility Springwood Springwood Likely Major Very High 2A 598:509 148 Cutural Significance Stranginal Robriginal Robriginal Katomba Likely Major Very High 2A 511:51:519 149 Cutural Significance Significance Significance Significance Significance Tracking Blue Katoomba Likely Major Very High 2A 512:516:520 150 Cutural Significance Tooliginal Robriginal Place-Kings Weinhownh Falls Katoomba Likely Major Very High 2A 513:517:521 151 Cutural Significance Tooliginal Robriginal Place-Kings South Likely Major Very High 2A 514:518:522 152 Settetement Protec	Ňo				Asset Location	Display Area	Likelihood	Consequence	Risk	Priority	Treatment No
Human Special Fire Spiringwood Aged Care Spiringwood Spiringwood Likely Major Very High 2A 508:09 144 Settlement Protection Aboriginal Place-Upper Katoomba Katoomba Likely Major Very High 2A 511:515:519 148 Cultural Signifeance Signifeance Katoomba River Valley The Gully Katoomba Katoomba Likely Major Very High 2A 511:515:519 149 Cultural Signifeance Katoomba Echo Point Katoomba Likely Major Very High 2A 512:516:520 150 Cultural Signifeance Raboriginal Place-Nye Krastomba Katoomba Likely Major Very High 2A 514:518:52 151 Cultural Signifeance Signifeance Bioxheath Bioxheath Aboriginal Place-Nye Katoomba Likely Major Very High 2C 523:554 152 Economic Recreational Rhododendron Garderes Bioxheath<									.,		(00
147SettlementProtectionFacilitySpringwoodSpringwoodLikelyMajorVery High2A508;509148CulturalSignificanceKedumba River VelleyThe Gully KatoombaKatoombaLikelyMajorVery High2A511;51:519149CulturalSignificanceStersKatoomba Echo PointKatoombaLikelyMajorVery High2A512;516;520150CulturalSignificanceTablelandKatoombaLikelyMajorVery High2A513;517;521151CulturalSignificanceTablelandKatoombaLikelyMajorVery High2A514;518;522151CulturalSignificanceFororagParkSouthLikelyMajorVery High2A514;518;522151CulturalSignificanceFororagParkSouthLikelyMajorVery High2A514;518;522151CulturalSignificanceFororagParkSouthLikelyMajorVery High2C523;554152SettementProtectionLeuraKatoombaAlmost certainModerateVery High2C545;568;569153EconomicRecreesionalNPWS BlackheathBlackheathBlackheathAlmost certainModerateVery High2C545;568;569155EconomicRecreesionalLeura Rifle RangeLeuraKatoombaAlmost certainModerateVery High2C </td <td>146</td> <td></td> <td></td> <td></td> <td>Mount Victoria</td> <td>Blackheath</td> <td>Likely</td> <td>Major</td> <td>Very High</td> <td>2A</td> <td>498</td>	146				Mount Victoria	Blackheath	Likely	Major	Very High	2A	498
148CulturalSkoriginal Aboriginal Place-Kings Aboriginal Aboriginal Place-KingsThe Gulty Katoomba Katoomba Echo Point Katoomba Echo Point Katoomba Echo Point Katoomba Attick Cultural BiginficanceAboriginal Place-Kings Cultural Significance Contrast and Recreational Recreational Recreational Recreational Recreational LikeyAboriginal Place-Kings Aboriginal ParkKatoomba KatoombaLikely KatoombaMajor Likely MajorVery High 2AS13;517;521155Cultural Significance Totist and Tecreational Recreational RecreationalAboriginal Place-Nye Aboriginal ParkKatoomba KatoombaLikely MajorMajor Very High Very High 2A513;517;521156Cultural Fecreational Recreational Tecreational Recreatio	147				Springwood	Springwood	l ikely	Maior	Very High	24	508.509
148CutluralSignificance AboriginalKedumba River Valley Aboriginal Place-KingsThe Gully Katoomba Katoomba Echo Point KatoombaLikelyMajorVery High2A511;51:519149CutluralSignificance SignificanceSistersKatoomba Echo Point KatoombaLikelyMajorVery High2A512;519150CutluralSignificance SignificanceSistersKatoomba Echo Point Wertworth FallsKatoombaLikelyMajorVery High2A512;519151CutluralSignificance GoroangFurkak Clearing Blue Muntains National ParkKatoombaLikelyMajorVery High2A513;517:521151CutluralSignificance GoroangFurkak Clearing Blue Muntains National ParkSouthLikelyMajorVery High2A514;518:522152Settlement ProtectionLeura Public SchoolLeuraKatoombaAmost certainModerateVery High2A546;570153Economic RecreationalRhododondron GardensBlackheathBlackheathAlmost certainModerateVery High2C546;570154Economic RecreationalLeura Rife RangeLeuraKatoombaAlmost certainModerateVery High2C546;568;569155Economic RecreationalLeura Rife RangeLeuraKatoombaAlmost certainModerateVery High2C546;570156Economic RecreationalTourist and Tourist a	147	oottionioni			opinigwood	opinigwood	Likery	Major	Very riigh	273	000,000
149 Cultural Significance Sisters Katoomba Echo Point Katoomba Likely Major Very High 2A 512:516:520 150 Cultural Significance Aboriginal Aboriginal Place-Kings Katoomba Likely Major Very High 2A 513:517:521 151 Cultural Significance Gonrang Euroka Clearing Blue Mountains National Park Katoomba Likely Major Very High 2A 513:517:521 151 Cultural Significance Gonrang Park South Likely Major Very High 2A 514:518:522 151 Cultural Significance Forecreational Rododendron Gardens Blackheath Almost certain Moderate Very High 2C 545:568:569 153 Economic Recreational Leura Katoomba Almost certain Moderate Very High 2C 545:568:569 155 Economic Recreational Leura Katoomba Almost certain Moderate	148	Cultural			The Gully Katoomba	Katoomba	Likely	Major	Very High	2A	511;515;519
Aboriginal Aborigi				Aboriginal Place-Three			-				
150CulturalSignificanceTablelandWentworth FailsKatoombaLikelyMajorVery High2A513;517;521151CulturalSignificanceGnorangParkSouthLikelyMajorVery High2A514;518;522152SettlementProtectionLeura Public SchoolLeuraKatoombaAlmost certainModerateVery High2C523;554153EconomicRecreationalRhododendron GardensBlackheathBlackheathAlmost certainModerateVery High2C546;570154EconomicRecreationalNPWS BlackheathBlackheathBlackheathAlmost certainModerateVery High2C546;568;669155EconomicRecreationalNPWS BlackheathBlackheathBlackheathAlmost certainModerateVery High2C545;568;569155EconomicRecreationalLeura Rife RangeLeuraKatoombaAlmost certainModerateVery High2C545;568;569155EconomicRecreationalLeura Rife RangeLeuraKatoombaAlmost certainModerateVery High2C547156EconomicRecreationalLeura Pistol ClubLeuraKatoombaAlmost certainModerateVery High2C543;568;569157EconomicRecreationalLeura Pistol ClubLeuraKatoombaAlmost certainModerateVery High2C544;158Econo	149	Cultural				Katoomba	Likely	Major	Very High	2A	512;516;520
Aboriginal 151Aboriginal CulturalAboriginal Significance GnorangAboriginal PlacePlace PlaceEuroka Clearing Blue 	450										540 547 504
151Cultural Significance Significance HumanAboriginal Significance AnnosityMountains National ParkSouthLikelyMajorVery High Very High2A514;518;522152Settlement ProtectionEura Public SchoolLeuraKatoombaAlmost certainModerateVery High2C523;554153Economic Recreational Recreational RecreationalRhodoendron GardensBlackheathBlackheathAlmost certainModerateVery High2C546;570154Economic RecreationalNPWS BlackheathBlackheathBlackheathAlmost certainModerateVery High2C545;568;569155Economic Recreational Recreational Tourist and Recreational Recreational Recreational CourseLeura Rifle RangeLeuraKatoombaAlmost certainModerateVery High2C545;568;569156Economic Recreational Recreational CourseLeura Verny HighKatoombaAlmost certainModerateVery High2C545;568;569157Economic Recreational CourseVentworth Fails Ventworth FailsKatoombaAlmost certainModerateVery High2C546;570158Economic Recreational CourseCurseWentworth Fails Ventworth FailsAlmost certainModerateVery High2C544158Economic Recreational Tourist and Recreational Tourist and Tourist and RecreationalLindenHazelbrookAlmost certain<	150	Cultural	Significance	lableland		Katoomba	Likely	Major	Very High	2A	513;517;521
151CulturalSignificanceGnorangParkSouthLikelyMajorVery High2A514;518;522152SettlementProtectionLeura Public SchoolLeuraKatoombaAlmost certainModerateVery High2C523;554153EconomicRecreationalRhododendron GardensBlackheathBlackheathAlmost certainModerateVery High2C546;570154EconomicRecreationalNPWS BlackheathBlackheathBlackheathAlmost certainModerateVery High2C546;569155EconomicRecreationalLeura Rifle RangeLeuraKatoombaAlmost certainModerateVery High2C545;569155EconomicRecreationalLeura Rifle RangeLeuraKatoombaAlmost certainModerateVery High2C545;569155EconomicRecreationalLeura Rifle RangeLeuraKatoombaAlmost certainModerateVery High2C547156EconomicRecreationalCurseWentworth FallsKatoombaAlmost certainModerateVery High2C544157EconomicRecreationalLawson PoolLawsonHazelbrookAlmost certainModerateVery High2C549158EconomicRecreationalLawson PoolLawsonHazelbrookAlmost certainModerateVery High2C540158EconomicRecreational <t< td=""><td></td><td></td><td>Aboriginal</td><td>Aboriginal Place-Nye</td><td></td><td></td><td></td><td></td><td></td><td></td><td></td></t<>			Aboriginal	Aboriginal Place-Nye							
HumanSpecial Fire SettlementLeura Public SchoolLeuraKatoombaAlmost certainModerateVery High2C523;554153EconomicTourist and RecreationalRhododendron GardensBlackheathBlackheathAlmost certainModerateVery High2C546;570154EconomicRecreationalNPWS BlackheathBlackheathBlackheathAlmost certainModerateVery High2C546;570155EconomicRecreationalNPWS BlackheathBlackheathBlackheathAlmost certainModerateVery High2C545;568;569155EconomicRecreationalLeura Rifle RangeLeuraKatoombaAlmost certainModerateVery High2C547156EconomicRecreationalLeura Pistol ClubLeuraKatoombaAlmost certainModerateVery High2C548157EconomicRecreationalCuura Pistol ClubLeuraKatoombaAlmost certainModerateVery High2C544156EconomicRecreationalCuura Pistol ClubLeuraKatoombaAlmost certainModerateVery High2C544157EconomicRecreationalCuura Pistol ClubLeuraKatoombaAlmost certainModerateVery High2C544158EconomicRecreationalLawson PoolLawsonHazelbrookAlmost certainModerateVery High2C539159 </td <td>151</td> <td>Cultural</td> <td></td> <td></td> <td></td> <td>South</td> <td>Likelv</td> <td>Maior</td> <td>Verv Hiah</td> <td>2A</td> <td>514:518:522</td>	151	Cultural				South	Likelv	Maior	Verv Hiah	2A	514:518:522
153EconomicTourist and RecreationalRhododendron GardensBlackheathBlackheathAlmost certainModerateVery High2C546;570154EconomicTourist and RecreationalNPWS BlackheathBlackheathBlackheathAlmost certainModerateVery High2C545;568;569155EconomicRecreationalLeura Rifle RangeLeuraKatoombaAlmost certainModerateVery High2C545;568;569156EconomicRecreationalLeura Pistol ClubLeuraKatoombaAlmost certainModerateVery High2C547156EconomicRecreationalLeura Pistol ClubLeuraKatoombaAlmost certainModerateVery High2C548157EconomicRecreationalCourseWentworth Falls GolfWentworth Falls GolfCourse546157EconomicRecreationalLawson PoolLawsonHazelbrookAlmost certainModerateVery High2C544158EconomicRecreationalLindenHazelbrookAlmost certainModerateVery High2C540159EconomicRecreationalLindenHazelbrookAlmost certainModerateVery High2C541160EconomicTourist and RecreationalTom Hunter ParkFaulconbridgeSpringwoodAlmost certainModerateVery High2C541161EconomicRecreationalLomati			0	- 5			,	,	, , ,		- ,,-
153EconomicRecreationalRhododendron GardensBlackheathBlackheathAlmost certainModerateVery High2C546;570154EconomicRecreationalNPWS BlackheathBlackheathBlackheathAlmost certainModerateVery High2C545;568;569155EconomicRecreationalLeura Rifle RangeLeuraKatoombaAlmost certainModerateVery High2C547;156EconomicRecreationalLeura Pistol ClubLeuraKatoombaAlmost certainModerateVery High2C547;157EconomicRecreationalCourseWentworth Falls GolfKatoombaAlmost certainModerateVery High2C544;158EconomicRecreationalLawson PoolLawsonHazelbrookAlmost certainModerateVery High2C549;159EconomicRecreationalLawson PoolLawsonHazelbrookAlmost certainModerateVery High2C540;160EconomicRecreationalLomatia ParkFaulconbridgeSpringwoodAlmost certainModerateVery High2C541;161EconomicRecreationalLomatia ParkSpringwoodSpringwoodAlmost certainModerateVery High2C542;162EconomicInfrastructureStationSpringwoodAlmost certainModerateVery High2C543;163EconomicInfrastruct	152	Settlement		Leura Public School	Leura	Katoomba	Almost certain	Moderate	Very High	2C	523;554
154EconomicTourist and RecreationalNPWS BlackheathBlackheathBlackheathAlmost certainModerateVery High2C545;568;569155EconomicRecreationalLeura Rifle RangeLeuraKatoombaAlmost certainModerateVery High2C547156EconomicRecreationalLeura Pistol ClubLeuraKatoombaAlmost certainModerateVery High2C547156EconomicRecreationalLeura Pistol ClubLeuraKatoombaAlmost certainModerateVery High2C548157EconomicRecreationalCourseWentworth FallsKatoombaAlmost certainModerateVery High2C544158EconomicRecreationalLawson PoolLawsonHazelbrookAlmost certainModerateVery High2C549159EconomicRecreationalBulls CampLindenHazelbrookAlmost certainModerateVery High2C540159EconomicRecreationalLumataFaulconbridgeSpringwoodAlmost certainModerateVery High2C540159EconomicRecreationalLindenHazelbrookAlmost certainModerateVery High2C540159EconomicRecreationalLindenHazelbrookAlmost certainModerateVery High2C540160EconomicRecreationalLomataParkSpringwo											
154EconomicRecreationalNPWS BlackheathBlackheathBlackheathAlmost certainModerateVery High2C545;568;569155EconomicRecreationalLeura Rifle RangeLeuraKatoombaAlmost certainModerateVery High2C547156EconomicRecreationalLeura Pistol ClubLeuraKatoombaAlmost certainModerateVery High2C547156EconomicRecreationalCourseWentworth Falls GolfAlmost certainModerateVery High2C548157EconomicRecreationalCourseWentworth FallsKatoombaAlmost certainModerateVery High2C544158EconomicRecreationalLawson PoolLawsonHazelbrookAlmost certainModerateVery High2C540159EconomicRecreationalBulls CampLindenHazelbrookAlmost certainModerateVery High2C540160EconomicRecreationalLomatia ParkSpringwoodAlmost certainModerateVery High2C541162EconomicRecreationalLomatia ParkSpringwoodSpringwoodAlmost certainModerateVery High2C543163EconomicInfrastructureStationBlackheathBlackheathAlmost certainModerateVery High2C544164EconomicInfrastructureStationBlackheath<	153	Economic		Rhododendron Gardens	Blackheath	Blackheath	Almost certain	Moderate	Very High	2C	546;570
155EconomicTourist and RecreationalLeura Rifle RangeLeuraKatoombaAlmost certainModerateVery High2C547156EconomicRecreationalLeura Pistol ClubLeuraKatoombaAlmost certainModerateVery High2C548157EconomicRecreationalCourseWentworth Falls GolfKatoombaAlmost certainModerateVery High2C544157EconomicRecreationalCourseWentworth FallsKatoombaAlmost certainModerateVery High2C544158EconomicRecreationalLawson PoolLawsonHazelbrookAlmost certainModerateVery High2C539159EconomicRecreationalBulls CampLindenHazelbrookAlmost certainModerateVery High2C540160EconomicRecreationalTom Hunter ParkFaulconbridgeSpringwoodAlmost certainModerateVery High2C542161EconomicRecreationalSummerhayes ParkWinmaleeSpringwoodAlmost certainModerateVery High2C544162EconomicInfrastructureStationBlackheathBlackheathAlmost certainModerateVery High2C534;563163EconomicInfrastructureStationBlackheathBlackheathAlmost certainModerateVery High2C534;563164EconomicI	154	Economia		NDWS Pleakhaath	Plackbooth	Plaakhaath	Almost cortain	Modorato	Von High	20	E45.569.560
155EconomicRecreationalLeura Rifle RangeLeuraKatoombaAlmost certainModerateVery High2C547156EconomicRecreationalLeura Pistol ClubLeuraKatoombaAlmost certainModerateVery High2C548157EconomicRecreationalCourseWentworth Falls GolfKatoombaAlmost certainModerateVery High2C548157EconomicRecreationalCourseWentworth FallsKatoombaAlmost certainModerateVery High2C548158EconomicRecreationalLawson PoolLawsonHazelbrookAlmost certainModerateVery High2C539159EconomicRecreationalBulls CampLindenHazelbrookAlmost certainModerateVery High2C540160EconomicRecreationalLomata ParkSpringwoodSpringwoodAlmost certainModerateVery High2C541161EconomicRecreationalLomatia ParkSpringwoodSpringwoodAlmost certainModerateVery High2C542162EconomicRecreationalLomatia ParkSpringwoodSpringwoodAlmost certainModerateVery High2C534;563163EconomicInfrastructureSummerhayes ParkWinmaleeSpringwoodAlmost certainModerateVery High2C534;563164EconomicInfrastructure </td <td>154</td> <td>Economic</td> <td></td> <td>INFWS Blackfieatin</td> <td>DIACKITEALIT</td> <td>Diackileatii</td> <td>Almost certain</td> <td>Moderale</td> <td></td> <td>20</td> <td>545,506,509</td>	154	Economic		INFWS Blackfieatin	DIACKITEALIT	Diackileatii	Almost certain	Moderale		20	545,506,509
156EconomicTourist and RecreationalLeuraKatoombaAlmost certainModerateVery High2C548157EconomicRecreationalCourseWentworth Falls Golf CourseWentworth FallsKatoombaAlmost certainModerateVery High2C544158EconomicTourist and RecreationalLawson PoolLawsonHazelbrookAlmost certainModerateVery High2C539159EconomicRecreational RecreationalBulls CampLindenHazelbrookAlmost certainModerateVery High2C540160EconomicRecreational RecreationalTom Hunter Park RecreationalFaulconbridgeSpringwoodAlmost certainModerateVery High2C541161EconomicRecreational RecreationalLomatia ParkSpringwoodSpringwoodAlmost certainModerateVery High2C542162EconomicRecreational RecreationalSummerhayes ParkWinmaleeSpringwoodAlmost certainModerateVery High2C542163EconomicInfrastructureStationBlackheathBlackheathAlmost certainModerateVery High2C534;563164EconomicInfrastructureStationBlackheathBlackheathAlmost certainModerateVery High2C534;563163EconomicInfrastructureStationBlackheathBlackheathAlmost c	155	Economic		Leura Rifle Range	Leura	Katoomba	Almost certain	Moderate	Verv Hiah	2C	547
157EconomicTourist and RecreationalWentworth Falls Golf CourseWentworth FallsKatoombaAlmost certainModerateVery High2C544158EconomicRecreationalLawson PoolLawsonHazelbrookAlmost certainModerateVery High2C539159EconomicRecreationalBulls CampLindenHazelbrookAlmost certainModerateVery High2C540160EconomicRecreationalTourist and RecreationalTourist and RecreationalTourist and RecreationalTourist and RecreationalTourist and RecreationalC540160EconomicTourist and RecreationalTourist and RecreationalTourist and RecreationalFaulconbridgeSpringwoodAlmost certainModerateVery High2C540161EconomicRecreationalLomatia ParkSpringwoodSpringwoodAlmost certainModerateVery High2C542162EconomicRecreationalSummerhayes ParkWinmaleeSpringwoodAlmost certainModerateVery High2C534;363163EconomicInfrastructureStationBlackheathBlackheathAlmost certainModerateVery High2C534;563164EconomicInfrastructureStationBlackheathBlackheathAlmost certainModerateVery High2C534;563163EconomicInfrastructureBlackheath <td></td> <td></td> <td>Tourist and</td> <td></td> <td></td> <td></td> <td></td> <td></td> <td>, , ,</td> <td></td> <td></td>			Tourist and						, , ,		
157EconomicRecreationalCourseWentworth FallsKatoombaAlmost certainModerateVery High2C544158EconomicRecreationalLawson PoolLawsonHazelbrookAlmost certainModerateVery High2C539159EconomicRecreationalBulls CampLindenHazelbrookAlmost certainModerateVery High2C540160EconomicRecreationalTourist and Tourist and RecreationalTom Hunter ParkFaulconbridgeSpringwoodAlmost certainModerateVery High2C541161EconomicRecreationalLomatia ParkSpringwoodSpringwoodAlmost certainModerateVery High2C541162EconomicRecreationalLomatia ParkSpringwoodSpringwoodAlmost certainModerateVery High2C542162EconomicRecreationalSummerhayes ParkWinmaleeSpringwoodAlmost certainModerateVery High2C533163EconomicInfrastructureMt Boyce Vehicle Checking StationBlackheathBlackheathAlmost certainModerateVery High2C534;563163EconomicInfrastructureKatoomba Waste Management Facility / BMCC DepotKatoombaKatoombaAlmost certainModerateVery High2C534;563164EconomicInfrastructureBMCC DepotKatoombaKatoombaAlmost cert	156	Economic			Leura	Katoomba	Almost certain	Moderate	Very High	2C	548
158EconomicTourist and RecreationalLawson PoolLawsonHazelbrookAlmost certainModerateVery High2C539159EconomicTourist and RecreationalBulls CampLindenHazelbrookAlmost certainModerateVery High2C540160EconomicTourist and RecreationalTom Hunter ParkFaulconbridgeSpringwoodAlmost certainModerateVery High2C541161EconomicRecreationalLomatia ParkSpringwoodSpringwoodAlmost certainModerateVery High2C542161EconomicRecreationalLomatia ParkSpringwoodSpringwoodAlmost certainModerateVery High2C542162EconomicRecreationalSummerhayes ParkWinmaleeSpringwoodAlmost certainModerateVery High2C534;563163EconomicInfrastructureMt Boyce Vehicle Checking StationBlackheathBlackheathAlmost certainModerateVery High2C534;563164EconomicInfrastructureKatoomba Waste Management Facility / BMCC DepotKatoombaKatoombaAlmost certainModerateVery High2C535;564				_							
158EconomicRecreationalLawson PoolLawsonHazelbrookAlmost certainModerateVery High2C539159EconomicRecreationalBulls CampLindenHazelbrookAlmost certainModerateVery High2C540160EconomicTourist and RecreationalTom Hunter ParkFaulconbridgeSpringwoodAlmost certainModerateVery High2C541161EconomicRecreationalLomatia ParkSpringwoodSpringwoodAlmost certainModerateVery High2C542161EconomicRecreationalLomatia ParkSpringwoodSpringwoodAlmost certainModerateVery High2C542162EconomicRecreationalSummerhayes ParkWinmaleeSpringwoodAlmost certainModerateVery High2C543162EconomicInfrastructureMt Boyce Vehicle Checking StationBlackheathBlackheathAlmost certainModerateVery High2C534;563163EconomicInfrastructureStationBlackheathBlackheathAlmost certainModerateVery High2C534;563164EconomicInfrastructureBMCC DepotKatoombaKatoombaAlmost certainModerateVery High2C534;563164EconomicInfrastructureBMCC DepotKatoombaKatoombaAlmost certainModerateVery High2C535;564 <td>157</td> <td>Economic</td> <td></td> <td>Course</td> <td>Wentworth Falls</td> <td>Katoomba</td> <td>Almost certain</td> <td>Moderate</td> <td>Very High</td> <td>2C</td> <td>544</td>	157	Economic		Course	Wentworth Falls	Katoomba	Almost certain	Moderate	Very High	2C	544
159EconomicTourist and RecreationalBulls CampLindenHazelbrookAlmost certainModerateVery High2C540160EconomicTourist and RecreationalTom Hunter ParkFaulconbridgeSpringwoodAlmost certainModerateVery High2C541161EconomicRecreationalLomatia ParkSpringwoodSpringwoodAlmost certainModerateVery High2C542161EconomicRecreationalLomatia ParkSpringwoodSpringwoodAlmost certainModerateVery High2C542162EconomicRecreationalSummerhayes ParkWinmaleeSpringwoodAlmost certainModerateVery High2C543163EconomicInfrastructureStationBlackheathBlackheathAlmost certainModerateVery High2C534;563164EconomicInfrastructureBMCC DepotKatoombaKatoombaKatoombaAlmost certainModerateVery High2C535;564	159	Economic		Lawson Rool	Lawson	Hazalbrook	Almost cortain	Modorato	Vory High	20	530
159EconomicRecreationalBulls CampLindenHazelbrookAlmost certainModerateVery High2C540160EconomicRecreationalTom Hunter ParkFaulconbridgeSpringwoodAlmost certainModerateVery High2C541161EconomicRecreationalLomatia ParkSpringwoodSpringwoodAlmost certainModerateVery High2C542162EconomicRecreationalSummerhayes ParkWinmaleeSpringwoodAlmost certainModerateVery High2C543163EconomicInfrastructureMt Boyce Vehicle Checking StationBlackheathBlackheathAlmost certainModerateVery High2C534;563164EconomicInfrastructureKatoomba Waste Management Facility / BMCC DepotKatoombaKatoombaAlmost certainModerateVery High2C535;564	150	LCOHOITIIC		Lawson Fool	Lawson	TIAZEIDIOOK	Aimost certain	Moderale	very riigi	20	559
160EconomicTourist and RecreationalTom Hunter ParkFaulconbridgeSpringwoodAlmost certainModerateVery High2C541161EconomicTourist and RecreationalLomatia ParkSpringwoodSpringwoodAlmost certainModerateVery High2C542162EconomicRecreationalLomatia ParkSpringwoodSpringwoodAlmost certainModerateVery High2C542162EconomicRecreationalSummerhayes ParkWinmaleeSpringwoodAlmost certainModerateVery High2C543163EconomicInfrastructureStationBlackheathBlackheathAlmost certainModerateVery High2C534;563164EconomicInfrastructureBMCC DepotKatoombaKatoombaKatoombaAlmost certainModerateVery High2C535;564	159	Economic		Bulls Camp	Linden	Hazelbrook	Almost certain	Moderate	Verv Hiah	2C	540
161EconomicTourist and RecreationalLomatia ParkSpringwoodSpringwoodAlmost certainModerateVery High2C542162EconomicTourist and RecreationalSummerhayes ParkWinmaleeSpringwoodAlmost certainModerateVery High2C543163EconomicInfrastructureMt Boyce Vehicle Checking StationBlackheathBlackheathAlmost certainModerateVery High2C534;563164EconomicInfrastructureKatoomba Waste Management Facility / BMCC DepotKatoombaKatoombaAlmost certainModerateVery High2C534;563			Tourist and	•					, , ,		
161EconomicRecreationalLomatia ParkSpringwoodSpringwoodAlmost certainModerateVery High2C542162EconomicTourist and RecreationalSummerhayes ParkWinmaleeSpringwoodAlmost certainModerateVery High2C543163EconomicInfrastructureMt Boyce Vehicle Checking StationBlackheathBlackheathAlmost certainModerateVery High2C534;563164EconomicInfrastructureBMCC DepotKatoombaKatoombaKatoombaAlmost certainModerateVery High2C535;564	160	Economic		Tom Hunter Park	Faulconbridge	Springwood	Almost certain	Moderate	Very High	2C	541
162 Economic Tourist and Recreational Summerhayes Park Winmalee Springwood Almost certain Moderate Very High 2C 543 163 Economic Infrastructure Mt Boyce Vehicle Checking Station Blackheath Blackheath Almost certain Moderate Very High 2C 534;563 164 Economic Infrastructure Katoomba Waste Management Facility / BMCC Depot Katoomba Katoomba Almost certain Moderate Very High 2C 535;564											
162 Economic Recreational Summerhayes Park Winmalee Springwood Almost certain Moderate Very High 2C 543 163 Economic Infrastructure Mt Boyce Vehicle Checking Station Blackheath Blackheath Almost certain Moderate Very High 2C 534;563 164 Economic Infrastructure BMCC Depot Katoomba Katoomba Katoomba Almost certain Moderate Very High 2C 535;564	161	Economic		Lomatia Park	Springwood	Springwood	Almost certain	Moderate	Very High	2C	542
163 Economic Infrastructure Mt Boyce Vehicle Checking Station Blackheath Blackheath Almost certain Moderate Very High 2C 534;563 164 Economic Infrastructure Katoomba Waste Management Facility / BMCC Depot Katoomba Katoomba Katoomba Almost certain Moderate Very High 2C 534;563	160	Economia		Summarhavaa Dark	Winmoloo	Springwood	Almost cortain	Modorato	Von High	20	542
163 Economic Infrastructure Station Blackheath Blackheath Almost certain Moderate Very High 2C 534;563 164 Economic Infrastructure Katoomba Waste Management Facility / BMCC Depot Katoomba Katoomba Almost certain Moderate Very High 2C 535;564	102	Economic	Recreational		wininalee	Springwood	Almost certain	Moderale		20	040
164 Economic Infrastructure Katoomba Waste Management Facility / BMCC Depot Katoomba Katoomba Almost certain Moderate Very High 2C 535;564	163	Economic	Infrastructure		Blackheath	Blackheath	Almost certain	Moderate	Verv Hiah	2C	534:563
164 Economic Infrastructure Management Facility / BMCC Depot Katoomba Katoomba Almost certain Moderate Very High 2C 535;564											,
	1										
165 Economic Infrastructure Water Tower - Leura Leura Katoomba Almost certain Moderate Very High 20 536:565	164	Economic	Infrastructure	BMCC Depot	Katoomba	Katoomba	Almost certain	Moderate	Very High	2C	535;564
	165	Economic	Infrastructure	Water Tower - Leura	Leura	Katoomba	Almost certain	Moderate	Very High	2C	536;565

Map Ref		Asset						D : 1		
No	Asset Type	Sub-type	Asset Name Water Tower - Wentworth	Asset Location	Display Area	Likelihood	Consequence	Risk	Priority	Treatment No
166	Economic	Infrastructure	Falls	Wentworth Falls	Katoomba	Almost certain	Moderate	Very High	2C	537;566
100	Leonomie	IIIIIasti ucture	Bell Vehicle Checking		Natoomba	Aimost certain	Moderate	very riigh	20	337,300
167	Economic	Infrastructure	Station	Bell	The Mounts	Almost certain	Moderate	Very High	2C	538;567
168	Economic	Commercial	Mt Boyce Nursery	Blackheath	Blackheath	Almost certain	Moderate	Very High	2C	525;526;556;557
			Industrial Area - Katoomba							
169	Economic	Commercial	North	Katoomba	Katoomba	Almost certain	Moderate	Very High	2C	527;558
170	Economic	Commercial	Planet Ark Park	Wentworth Falls	Katoomba	Almost certain	Moderate	Very High	2C	528;559
			Conference Centre -							
171	Economic	Commercial	Wentworth Falls	Wentworth Falls	Katoomba	Almost certain	Moderate	Very High	2C	524;555
172	Economic	Commercial	Bunjaree Earth Cottages	Wentworth Falls	Katoomba	Almost certain	Moderate	Very High	2C	529;530;531
173	Economic	Commercial	The Fruit House	Faulconbridge	Springwood	Almost certain	Moderate	Very High	2C	532;560
174	Economic	Commercial	Potted Colour Nursery	Hawkesbury Heights	Springwood	Almost certain	Moderate	Very High	2C	533;561;562
		Non						, , ,		
175	Cultural	Indigenous	Cemetery - Mount Victoria	Mount Victoria	Blackheath	Almost certain	Moderate	Very High	2C	549
176	Cultural	Non Indigenous	Cemetery - Blackheath	Blackheath	Blackheath	Almost cortain	Moderate	Very High	2C	550
170	Cultural	Non	Cemetery - Blackneath	Diackneath	Diackneath	Almost certain	Moderale		20	550
177	Cultural	Indigenous	Cemetery - Katoomba	Katoomba	Katoomba	Almost certain	Moderate	Very High	2C	551
		Non								
178	Cultural	Indigenous Non	Cemetery - Springwood	Springwood	Springwood	Almost certain	Moderate	Very High	2C	552
179	Cultural	Indigenous	Blue Gum Forest	Blackheath	Grose Valley	Almost certain	Moderate	Very High	2C	553
		Tourist and								
180	Economic	Recreational	Jemby Rinjah Eco Lodges	Blackheath	Blackheath	Almost certain	Moderate	Very High	2C	3;571
181	Economic	Tourist and Recreational	Camp Fletcher	Hazelbrook	Hazelbrook	Almost certain	Moderate	Very High	2C	3;572
101	Human	Recreational	Megalong Valley - Rural	TIAZEIDIOOK	TIAZEIDIOOK	Aimost certain	Moderate	veryrligi	20	3,372
182	Settlement	Residential	Residential Cleared	Megalong Valley	Megalong Valley	Likely	Moderate	High	3A	576;577
		Tourist and								
183	Economic	Recreational Tourist and	Browntown Oval Blackheath Memorial Park	Mount Victoria	Blackheath	Likely	Moderate	High	3A	
184	Economic	Recreational	& Swimming Pools	Blackheath	Blackheath	Likely	Moderate	High	3A	
101	Loononno	Tourist and		Blackhouth	Bidokilodali	Lintoly	modorato	i ngri	0,1	
185	Economic	Recreational	Katoomba Falls Reserve	Katoomba	Katoomba	Likely	Moderate	High	3A	
		Tourist and								
186	Economic	Recreational	Katoomba Aquatic Centre	Katoomba	Katoomba	Likely	Moderate	High	3A	
187	Economic	Tourist and Recreational	Lilianfels Park	Katoomba	Katoomba	Likely	Moderate	High	3A	
	23011011110	soroutorial				Likely			0/1	1]

Map Ref		Asset								
No	Asset Type	Sub-type	Asset Name	Asset Location	Display Area	Likelihood	Consequence	Risk	Priority	Treatment No
400	F	Tourist and		Kata and a	Kata angles	1.9	Madauta	L Barla		
188	Economic	Recreational Tourist and	Leura Cascades	Katoomba	Katoomba	Likely	Moderate	High	3A	
189	Economic	Recreational	Leura Sports Ground	Leura	Katoomba	Likely	Moderate	High	3A	
105	Leonomic	Tourist and		Louia	Katoomba	Likely	Woderate	riigii	54	
190	Economic	Recreational	Gordon Falls Reserve	Leura	Katoomba	Likely	Moderate	High	3A	
		Tourist and						0		
191	Economic	Recreational	Wilson Park	Wentworth Falls	Katoomba	Likely	Moderate	High	3A	
		Tourist and								
192	Economic	Recreational	Murray Park	Wentworth Falls	Katoomba	Likely	Moderate	High	3A	
100	F	Tourist and	Quarthe Lawrence Davids	1		1.9	Madauta	L Barla		
193	Economic	Recreational Tourist and	South Lawson Park	Lawson	Hazelbrook	Likely	Moderate	High	3A	
194	Economic	Recreational	Lawson Golf Course Site	Lawson	Hazelbrook	Likely	Moderate	High	3A	
104	Leonomic	Tourist and		Lawson		Likely	Woderate	riigii	54	
195	Economic	Recreational	Gloria Park	Hazelbrook	Hazelbrook	Likely	Moderate	High	3A	
		Tourist and				í í				
196	Economic	Recreational	Springwood Aquatic Centre	Springwood	Springwood	Likely	Moderate	High	3A	
		Tourist and								
197	Economic	Recreational	The Corridor of Oaks	Faulconbridge	Springwood	Likely	Moderate	High	3A	
100	F	Tourist and		F anda an Indalan	On river and	1.9	Madauta	L Barla		
198	Economic	Recreational Tourist and	Springwood Scout Hall	Faulconbridge	Springwood	Likely	Moderate	High	3A	
199	Economic	Recreational	Warrimoo Oval	Warrimoo	Springwood	Likely	Moderate	High	3A	
100	Loononno	Tourist and		Wammoo	opinigwood	Likery	Moderate	riigit	0/1	
200	Economic	Recreational	St Johns Oval	Blaxland	Blaxland	Likely	Moderate	High	3A	
		Tourist and						0		
201	Economic	Recreational	Glenbrook Pool	Glenbrook	Blaxland	Likely	Moderate	High	3A	
		Tourist and								
202	Economic	Recreational	NPWS Glenbrook	Glenbrook	Blaxland	Likely	Moderate	High	3A	
202		Tourist and	Lanatana Oval	Lanatana	Disuland	Lilenter	Madauata	Llinda	24	
203	Economic	Recreational Tourist and	Lapstone Oval	Lapstone	Blaxland	Likely	Moderate	High	3A	
204	Economic	Recreational	Lapstone Scout Hall	Lapstone	Blaxland	Likely	Moderate	High	3A	
204	Loononno	Tourist and	Glenbrook Native Plant	Lapotone	Blaxiand	Lintery	Moderate	riigit	0/1	
205	Economic	Recreational	Reserve	Glenbrook	Blaxland	Likely	Moderate	High	3A	
		Tourist and						Ť		
206	Economic	Recreational	Knapsack Park	Glenbrook	Blaxland	Likely	Moderate	High	3A	
			State Emergency Service							
207	Economic	Infrastructure	Base / Alt EOC	Faulconbridge	Springwood	Likely	Moderate	High	3A	
208	Economic	Infrastructure	Council Depot - Springwood	Springwood	Springwood	Likely	Moderate	High	3A	

Map Ref No	Asset Type	Asset Sub-type	Asset Name	Asset Location	Display Area	Likelihood	Consequence	Risk	Priority	Treatment No
	Asset Type	Oup-type	Winmalee Sewage	Asset Education	Display Alea	Likelinood	Consequence	Nisk	Thomy	Treatment No
209	Economic	Infrastructure	Treatment Plant	Winmalee	Springwood	Likely	Moderate	High	3A	
210	Economic	Commercial	Katoomba Caravan Park	Katoomba	Katoomba	Likely	Moderate	High	3A	
211	Economic	Commercial	Katoomba Falls Kiosk	Katoomba	Katoomba	Likely	Moderate	High	3A	
212	Economic	Commercial	The Pavilion	Katoomba	Katoomba	Likely	Moderate	High	3A	
213	Economic	Commercial	Solitary Restaurant	Katoomba	Katoomba	Likely	Moderate	High	3A	
214	Economic	Commercial	Shopping Centre - Katoomba	Katoomba	Katoomba	Likely	Moderate	High	3A	
215	Economic	Commercial	Industrial Area - Katoomba South	Katoomba	Katoomba	Likely	Moderate	High	3A	
216	Economic	Commercial	Ex Korowal School Site Fairmont Resort and Golf	Leura	Katoomba	Likely	Moderate	High	3A	
217	Economic	Commercial	Course	Leura	Katoomba	Likely	Moderate	High	3A	
218	Economic	Commercial	Service Station - Wentworth Falls	Wentworth Falls	Katoomba	Likely	Moderate	High	ЗA	
219	Economic	Commercial	Shopping Centre - Wentworth Falls	Wentworth Falls	Katoomba	Likely	Moderate	High	3A	
220	Economic	Commercial	Rest Easy Motel	Wentworth Falls	Katoomba	Likely	Moderate	High	3A	
221	Economic	Commercial	Longview Nursery	Wentworth Falls	Katoomba	Likely	Moderate	High	3A	
222	Economic	Commercial	Industrial Area - Lawson West	Lawson	Hazelbrook	Likely	Moderate	High	3A	
223	Economic	Commercial	Industrial Area - Lawson	Lawson	Hazelbrook	Likely	Moderate	High	3A	
224	Economic	Commercial	Shopping Centre - Coomassie (Faulconbridge)	Faulconbridge	Springwood	Likely	Moderate	High	3A	
225	Economic	Commercial	Shopping Centre - Springwood	Springwood	Springwood	Likely	Moderate	High	3A	
226	Economic	Commercial	Industrial Area - Springwood	Springwood	Springwood	Likely	Moderate	High	3A	
227	Economic	Commercial	Industrial Area - Valley Heights	Valley Heights	Springwood	Likely	Moderate	High	3A	
228	Economic	Commercial	Sonters Nursery	Yellow Rock	Springwood	Likely	Moderate	High	3A	
229	Economic	Commercial	Mushroom Farm - Yellow Rock	Yellow Rock	Springwood	Likely	Moderate	High	ЗA	
230	Economic	Commercial	Industrial Area - Blaxland	Blaxland	Blaxland	Likely	Moderate	High	3A	
231	Economic	Commercial	Mushroom Farm - Glenbrook	Glenbrook	Blaxland	Likely	Moderate	High	3A	

Map Ref	Accest Tume	Asset	Accest Nome	Accettocotion	Diamlas, Anag	Likeliheed	C omo o muo mo o	Diele	Dui a uitu	Treatment No.
No	Asset Type	Sub-type	Asset Name	Asset Location	Display Area	Likelihood	Consequence	Risk	Priority	Treatment No
232	Cultural	Indigenous	Cemetery - Wentworth Falls	Wentworth Falls	Katoomba	Likely	Moderate	High	3A	
		Non								
233	Cultural	Indigenous Tourist and	Cemetery - Lawson	Lawson	Hazelbrook	Likely	Moderate	High	3A	
234	Economic	Recreational	Megalong Reserve	Megalong Valley	Megalong Valley	Likely	Moderate	High	3A	
235	Economic	Tourist and Recreational	Springwood Tennis Courts	Springwood	Springwood	Likely	Moderate	High	3A	
		Aboriginal	Aboriginal Place-Red	Red Hands Gully Blue Mountains National						
236	Cultural	Significance	Hands Cave	Park	South	Likely	Moderate	High	3A	578;579;580
237	Economic	Commercial	Faulconbridge Quarry	Faulconbridge	Springwood	Almost certain	Minor	High	3D	
238	Economic	Commercial	Yellow Rock Quarry	Springwood	Springwood	Almost certain	Minor	High	3D	
239	Economic	Tourist and Recreational	Blackheath Golf Course	Blackheath	Blackheath	Possible	Moderate	Medium	4	
240	Economic	Tourist and Recreational	Springwood Golf Course	Springwood	Springwood	Possible	Moderate	Medium	4	
241	Economic	Commercial	Blackheath Caravan Park	Blackheath	Blackheath	Possible	Moderate	Medium	4	
242	Economic	Commercial	Leura Crematorium	Wentworth Falls	Katoomba	Possible	Moderate	Medium	4	
243	Economic	Commercial	Lawson Bowling Club	Lawson	Hazelbrook	Possible	Moderate	Medium	4	
244	Economic	Commercial	Shopping Centre - Faulconbridge	Faulconbridge	Springwood	Possible	Moderate	Medium	4	
245	Economic	Commercial	Mountain Blue Cafe	Valley Heights	Springwood	Possible	Moderate	Medium	4	
246	Economic	Commercial	Shopping Centre - Winmalee	Winmalee	Springwood	Possible	Moderate	Medium	4	
247	Human Settlement	Other	NSP-Imperial Hotel	Corner of Darling Causeway and Great Western Highway Mount Victoria	Blackheath	Possible	Moderate	Medium	4	581
		Calor	NSP-Christ Church Anglican Hall (Adjacent	345 Great Western						
248	Human Settlement	Other	Springwood Anglican Church)	345 Great Western Highway Springwood	Springwood	Possible	Moderate	Medium	4	582
2.0	Human		NSP-Springwood Country	Hawkesbury Road						
249	Settlement	Other	Club	Springwood	Springwood	Possible	Moderate	Medium	4	583
250	Human Settlement	Other	NSP-Oasis Nursery Canteen Building	244 Singles Ridge Road Yellow Rock	Springwood	Possible	Moderate	Medium	4	584

Map Ref		Asset					_			
No	Asset Type	Sub-type	Asset Name	Asset Location	Display Area	Likelihood	Consequence	Risk	Priority	Treatment No
				Corner of Elizabeth						
054	Human	Other	NSP-Blue Mountains City	Road and Rusden	Disuland	Dessible	Madanata	Maaliuma	4	505
251	Settlement Human	Other	Church NSP-Blaxland Uniting	Road Mount Riverview Old Bathurst Road	Blaxland	Possible	Moderate	Medium	4	585
252	Settlement	Other	Church	Blaxland	Blaxland	Possible	Moderate	Medium	4	586
202	Octionent	Tourist and	Ondron	Diaxiana	Diaxiand	1 0331510	Moderate	Wediam		500
253	Economic	Recreational	Peter Carroll Field	Katoomba	Katoomba	Unlikely	Moderate	Low	NA	
		Tourist and								
254	Economic	Recreational	Sun Valley Reserve	Sun Valley	Springwood	Unlikely	Moderate	Low	NA	
255	Economic	Infrastructure	Water Tower - Katoomba	Katoomba	Katoomba	Unlikely	Moderate	Low	NA	
			Blaxland Waste							
256	Economic	Infrastructure	Management Facility	Blaxland	Blaxland	Possible	Minor	Low	NA	
			Alpine Motor Inn & Burmah							
257	Economic	Commercial	Service Station	Katoomba	Katoomba	Unlikely	Moderate	Low	NA	
258	Economic	Commercial	Shopping Centre - Leura	Leura	Katoomba	Unlikely	Moderate	Low	NA	
			Shopping Centre -							
259	Economic	Commercial	Hazelbrook	Hazelbrook	Hazelbrook	Unlikely	Moderate	Low	NA	
260	Economic	Commercial	Shopping Centre - Blaxland	Blaxland	Blaxland	Unlikely	Moderate	Low	NA	
			Shopping Centre - East							
261	Economic	Commercial	Blaxland	East Blaxland	Blaxland	Unlikely	Moderate	Low	NA	
262	Human Settlement	Other	NSP-Blackheath Oval	Leichhardt Street Blackheath	Blackheath	Possible	Minor	Low	NA	587
202	Human	Other	NSP-Megalong Tea Rooms	Megalong Road	Diackneath	Possible	IVIITIOI	Low	INA	100
263	Settlement	Other	Car Park	Megalong Valley	Megalong Valley	Unlikely	Moderate	Low	NA	588
				Corner of Camp and		Í				
	Human			Albion Streets						
264	Settlement	Other	NSP-Melrose Park	Katoomba	Katoomba	Possible	Minor	Low	NA	589
0.05	Human		NSP-Council Chambers	Station Street						
265	Settlement	Other	and Car Park NSP-Pioneer Place Car	Katoomba Waratah Street	Katoomba	Unlikely	Moderate	Low	NA	590
266	Human Settlement	Other	Park	Katoomba	Katoomba	Unlikely	Moderate	Low	NA	591
200	Human	Other	NSP-Katoomba Public	Waratah Street	Natoomba	Uninkery	WOUCHALE	LOW	INA .	591
267	Settlement	Other	School	Katoomba	Katoomba	Unlikely	Moderate	Low	NA	592
	Human					, ,				
268	Settlement	Other	NSP-Leura Mall Car Park	Megalong Road Leura	Katoomba	Unlikely	Moderate	Low	NA	593
				Intersection of Fitzroy						
	Human		NSP-Portion of Leura Golf	Street and Chambers						
269	Settlement	Other	Course	Road Leura	Katoomba	Unlikely	Moderate	Low	NA	594
270	Human Settlement	Other	NSP-Pitt Park	Matcham Avenue Wentworth Falls	Katoomba	Unlikely	Minor	Low	NA	595
270	Settiement	Utilei			Natuumba	Uninkely		LOW	NA	595

Map Ref		Asset								
No	Asset Type	Sub-type	Asset Name	Asset Location	Display Area	Likelihood	Consequence	Risk	Priority	Treatment No
				Corner of Falls Road						
				and Great Western						
074	Human	O //	NSP-Wentworth Falls	Highway Wentworth						
271	Settlement	Other	Bowling Club	Falls	Katoomba	Unlikely	Minor	Low	NA	596
070	Human		NSP-Mid Mountains	7 Nove Office of Learning	L La ma Universita	Describite	N dia su	1	N1.0	507
272	Settlement	Other	Community Centre NSP-Lawson Community	7 New Street Lawson Great Western	Hazelbrook	Possible	Minor	Low	NA	597
273	Human	Other	- ,	_	Llozolbrook	Linikaly	Madarata	Low	NA	509
213	Settlement Human	Other	Centre	Highway Lawson 1 Rosedale Avenue	Hazelbrook	Unlikely	Moderate	Low	NA	598
274	Settlement	Other	NSP-Hazelbrook Uniting Church	Hazelbrook	Hazelbrook	Unlikely	Moderate	Low	NA	599
274	Human	Other	NSP-Woodford	88-89 Great Western	Hazeibiook	UTIIKEIY	Woderate	LOW	NA	099
275	Settlement	Other	Presbyterian Church	Highway Woodford	Hazelbrook	Unlikely	Moderate	Low	NA	600
215	Settlement	Other		Corner of Grose Road	TIAZEIDIOOK	OTTIKETY	Woderate	LOW	IN/A	000
	Human		NSP-Faulconbridge Public	and Great Western						
276	Settlement	Other	School Hall	Highway Faulconbridge	Springwood	Unlikely	Moderate	Low	NA	601
270	Settlement	Other	School Flair		Springwood	OTTIKETY	Woderate	LOW	IN/A	001
	Human		NSP-Springwood Sports	Corner of Hawkesbury Road and Macquarie						
277	Settlement	Other	Club	Road Springwood	Springwood	Unlikely	Moderate	Low	NA	602
211	Human	Oulei	Club	Matthew Parade	Springwood	OTTIKETY	Woderate	LOW	IN/A	002
278	Settlement	Other	NSP-Lennox Park	Blaxland	Blaxland	Unlikely	Minor	Low	NA	603
210	Human	Other		Moore Street	Diaxiana	Offinitory	WIIIIOI	2011	101	000
279	Settlement	Other	NSP-Whitton Park	Glenbrook	Blaxland	Unlikely	Moderate	Low	NA	604
210	Human			140 Great Western			lineuerute			
280	Settlement	Other	NSP-C3 Church Blaxland	Highway Blaxland	Blaxland	Unlikely	Moderate	Low	NA	605
	Human	-	NSP-Glenbrook School of	2 Ross Street						
281	Settlement	Other	Arts	Glenbrook	Blaxland	Unlikely	Minor	Low	NA	606
			NSP-Blue Mountains							
	Human		Theatre and Community	106-108 Macquarie						
282	Settlement	Other	Hub	Road Springwood	Springwood	Unlikely	Moderate	Low	NA	607
	Human			267 Great Western						
283	Settlement	Other	NSP-The Garden	Highway Blackheath	Blackheath	Unlikely	Minor	Low	NA	608
			Blackheath/Katoomba CA	Blackheath &						
0	Economic	Infrastructure	Office & Pump Stations	Katoomba	Blackheath	Almost certain	Major	Extreme	1C	443
			Faulconbridge							
0	Economic	Infrastructure	Communications Tower	Faulconbridge	Springwood	Possible	Moderate	Medium	4	
			Narrow Neck							
0	Economic	Infrastructure	Communications Tower	Narrow Neck Plateau	South	Almost certain	Major	Extreme	1C	3;4
			Mount Tomah							
0	Economic	Infrastructure	Communications Tower	Mount Tomah	The Mounts	Almost certain	Major	Extreme	1C	3

Map Ref		Asset								
Ňo	Asset Type	Sub-type	Asset Name	Asset Location	Display Area	Likelihood	Consequence	Risk	Priority	Treatment No
0	Economic	Infrastructure	Electricity Lines-High Voltage 132kV	Blue Mountains LGA	Blackheath;Blaxland; Grose Valley;Hazelbrook; Katoomba;Springwood; The Mounts	Almost certain	Major	Extreme	1C	429
0					Blackheath;Blaxland; Hazelbrook;Katoomba;				1C	
0	Economic	Infrastructure	Railway Line Corridors Electricity Lines-High	Blue Mountains LGA	Springwood;The Mounts Blaxland;Megalong	Almost certain	Major	Extreme	10	437
0	Economic	Infrastructure	Voltage 330kV	Blue Mountains LGA	Valley;South;Springwood	Almost certain	Catastrophic	Extreme	1A	86
0	Environment	Endangered	Frog	Grose Valley	Grose Valley	Almost certain	Major	Extreme	1C	457
0	Environment	Endangered	Skink	Various	Blackheath;Grose Valley; Hazelbrook;Katoomba; South;The Mounts	Almost certain	Major	Extreme	1C	458
0	Environment	Endangered	Dragonfly	Various	Blackheath;Grose Valley; Hazelbrook;Katoomba; South; Springwood;The Mounts	Almost certain	Major	Extreme	1C	459
0	Environment	Endangered	Sedge	Blackheath	Blackheath	Almost certain	Major	Extreme	1C	460
0	Environment	Endangered	H-Scrub	Various	Blackheath;Katoomba; South	Almost certain	Major	Extreme	1C	461
0	Environment	Endangered	V-Scrub	Various	Blaxland;Springwood	Almost certain	Catastrophic	Extreme	1A	124
0	Environment	Endangered	Tree	Various	Katoomba	Almost certain	Catastrophic	Extreme	1A	125
0	Environment	Vulnerable	Orchid	Various	Grose Valley	Almost certain	Major	Extreme	1C	462
0	Environment	Endangered	Pine	Various	Katoomba	Likely	Catastrophic	Extreme	1B	417
0	Environment	Endangered	L-Scrub	Various	Blackheath;Katoomba; Megalong Valley	Likely	Major	Very High	2A	510
0	Environment	Endangered	Z-Scrub	Various	South	Likely	Catastrophic	Extreme	1B	418
0	Environment	Endangered	Endangered Ecological Communities	Various	Blackheath;Blaxland;Gros e Valley;Hazelbrook; Katoomba;Megalong Valley;South;Springwood; The Mounts	Almost certain	Major	Extreme	1C	463
		Aboriginal								
0	Cultural	Significance	Structure	LGA	Blaxland;Springwood	Almost certain	Catastrophic	Extreme	1A	127
0	Cultural	Aboriginal Significance	Artefact	LGA	Springwood	Almost certain	Moderate	Very High	2C	575
0	Cultural	Aboriginal Significance	Quarry	LGA	Blaxland	Almost certain	Moderate	Very High	2C	574

Map Ref		Asset								
No	Asset Type	Sub-type	Asset Name	Asset Location	Display Area	Likelihood	Consequence	Risk	Priority	Treatment No
		Aboriginal								
0	Cultural	Significance	Deposit	LGA	Blaxland	Almost certain	Moderate	Very High	2C	573
		Aboriginal			Blackheath;Grose Valley;					
0	Cultural	Significance	Tree	LGA	Hazelbrook;South	Almost certain	Catastrophic	Extreme	1A	126
		Aboriginal								
0	Cultural	Significance	Art	LGA	Springwood	Almost certain	Major	Extreme	1C	464

Appendix 4 Treatment Register

Priority (Risk Rating)	Asset ID	Asset Name	Class	Subclass	Strategy	Treatment ID	Action Description	Responsible Agencies	Other RA	Support Agencies	Other SA	1516	1617	1718	1819	1920
	0	Electricity Lines-High Voltage 330kV	Economic	Infrastructure	Hazard Reduction	86	Inspect/maintain powerline easements	Other	Transgrid			[1516]	[1617]	[1718]	[1819]	[1920]
	0	Structure	Cultural Heritage	Aboriginal Significance	Hazard Reduction	127	Undertake burning in LMZ/SFAZ	CA;LGA;OEH;RFS; DPI				[1516]	[1617]	[1718]	[1819]	[1920]
	0	Tree	Cultural Heritage	Aboriginal Significance	Hazard Reduction	126	Undertake burning in LMZ/SFAZ	CA;LGA;OEH;RFS; DPI				[1516]	[1617]	[1718]	[1819]	[1920]
	0	Tree	Environmental	Endangered	Hazard Reduction	125	Undertake burning in LMZ/SFAZ	CA;LGA;OEH;RFS; DPI				[1516]	[1617]	[1718]	[1819]	[1920]
	0	V-Scrub	Environmental	Endangered	Hazard Reduction	124	Undertake burning in LMZ/SFAZ	CA;LGA;OEH;RFS; DPI				[1516]	[1617]	[1718]	[1819]	[1920]
					Community Education	5	Implement community engagement strategy or plan	RFS		LGA;OEH		[1516]	[1617]	[1718]	[1819]	[1920]
	1	Mount Tomah - South Division	Human Settlement	Residential	Hazard Reduction	20	Inspect /maintain APZs as required.	RFS		LGA;OEH;Private		[1516]	[1617]	[1718]	[1819]	[1920]
					Preparedness	6	Inspect/maintain/construct fire trail as required.	OEH		Private;RFS		[1516]	[1617]	[1718]	[1819]	[1920]
					Community Education	8	Implement community engagement strategy or plan	RFS		LGA;OEH		[1516]	[1617]	[1718]	[1819]	[1920]
					Hazard	7	Conduct mosaic pattern fuel management in LMZ/SFAZ	OEH		LGA;RFS;DPI		[1516]	[1617]	[1718]	[1819]	[1920]
	2	Bell - Village	Human Settlement	Residential	Reduction	9	Inspect /maintain APZs as required.	Private		LGA;RFS		[1516]	[1617]	[1718]	[1819]	[1920]
					Preparedness	10	Inspect/maintain/construct fire trail as required.	OEH		LGA;Private;RFS; DPI		[1516]	[1617]	[1718]	[1819]	[1920]
1A (Extreme)					Property Planning	90	Conduct Community Protection Planning	RFS		LGA;OEH;Private		[1516]	[1617]	[1718]	[1819]	[1920]
(Extreme)					Community Education	11	Implement community engagement strategy or plan	RFS		LGA;OEH		[1516]	[1617]	[1718]	[1819]	[1920]
					Hazard	12	Inspect /maintain APZs as required.	Private		RFS		[1516]	[1617]	[1718]	[1819]	[1920]
	3	Bell - Dispersed	Human Settlement	Residential	Reduction	123	Conduct mosaic pattern fuel management in LMZ/SFAZ	Private		RFS;DPI		[1516]	[1617]	[1718]	[1819]	[1920]
					Preparedness	13	Inspect/maintain/construct fire trail as required.	Private		RFS;DPI		[1516]	[1617]	[1718]	[1819]	[1920]
					Property Planning	90	Conduct Community Protection Planning	RFS		LGA;OEH;Private		[1516]	[1617]	[1718]	[1819]	[1920]
					Community Education	14	Implement community engagement strategy or plan	RFS		LGA;OEH;FRNSW		[1516]	[1617]	[1718]	[1819]	[1920]
		Mount Victoria -	Human		Hazard	15	Inspect /maintain APZs as required.	Private		RFS		[1516]	[1617]	[1718]	[1819]	[1920]
	4	Dispersed	Settlement	Residential	Reduction	89	Conduct mosaic pattern fuel management in LMZ/SFAZ	DPI		FRNSW;RFS		[1516]	[1617]	[1718]	[1819]	[1920]
					Preparedness	16	Inspect/maintain/construct fire trail as required.	RailCorp		TI CL;LGA; OEH;RailCorp; RFS		[1516]	[1617]	[1718]	[1819]	[1920]
					Community Education	17	Implement community engagement strategy or plan	RFS		LGA;OEH;FRNSW		[1516]	[1617]	[1718]	[1819]	[1920]
					Hazard	18	Inspect /maintain APZs as required.	Private		LGA;OEH;RFS; DPI		[1516]	[1617]	[1718]	[1819]	[1920]
	5	Blackheath - North Division & Dispersed	Human Settlement	Residential	Reduction	91	Conduct mosaic pattern fuel management in LMZ/SFAZ	OEH		LGA;Private;RFS		[1516]	[1617]	[1718]	[1819]	[1920]
					Other	100	Implement NSL per 2011 report findings	LGA		OEH;RFS		[1516]	[1617]	[1718]	[1819]	[1920]
					Preparedness	19	Inspect/maintain/construct fire trail as required.	LGA		OEH;RFS;DPI		[1516]	[1617]	[1718]	[1819]	[1920]
					Community Education	21	Implement community engagement strategy or plan	RFS		LGA;OEH;FRNSW		[1516]	[1617]	[1718]	[1819]	[1920]
		Plaakbaath 5t	Llumor		Hazard	22	Inspect /maintain APZs as required.	Private		LGA;OEH;RFS ;DPI		[1516]	[1617]	[1718]	[1819]	[1920]
	6	Blackheath - East Division	Human Settlement	Residential	Reduction	92	Conduct mosaic pattern fuel management in LMZ/SFAZ	OEH		LGA;RFS		[1516]	[1617]	[1718]	[1819]	[1920]
					Other	101	Implement NSL per 2011 report findings	OEH		LGA;RFS		[1516]	[1617]	[1718]	[1819]	[1920]
					Preparedness	23	Inspect/maintain/construct fire trail as required.	OEH		LGA;Private;RFS		[1516]	[1617]	[1718]	[1819]	[1920]
					Community Education	24	Implement community engagement strategy or plan	RFS		CA;LGA;OEH;FR NSW		[1516]	[1617]	[1718]	[1819]	[1920]
	7	Blackheath - South Division	Human Settlement	Residential	Hazard	25	Inspect /maintain APZs as required.	Private		CA;LGA;OEH;RFS		[1516]	[1617]	[1718]	[1819]	[1920]
					Reduction	93	Conduct mosaic pattern fuel management in LMZ/SFAZ	OEH		CA;LGA;RFS		[1516]	[1617]	[1718]	[1819]	[1920]

Priority (Risk Rating)	Asset ID	Asset Name	Class	Subclass	Strategy	Treatment ID	Action Description	Responsible Agencies	Other RA	Support Agencies	Other SA	1516	1617	1718	1819	1920
					Other	102	Implement NSL per 2011 report findings	OEH		LGA;RFS		[1516]	[1617]	[1718]	[1819]	[1920]
					Preparedness	26	Inspect/maintain/construct fire trail as required.	OEH		CA;LGA;RFS		[1516]	[1617]	[1718]	[1819]	[1920]
					Community Education	27	Implement community engagement strategy or plan	RFS		LGA;OEH;FRNSW		[1516]	[1617]	[1718]	[1819]	[1920]
					Hazard	28	Inspect /maintain APZs as required.	Private		LGA;OEH;RFS		[1516]	[1617]	[1718]	[1819]	[1920]
	8	Medlow Bath Village & Dispersed	Human Settlement	Residential	Reduction	94	Conduct mosaic pattern fuel management in LMZ/SFAZ	OEH		LGA;Private;RFS		[1516]	[1617]	[1718]	[1819]	[1920]
					Other	103	Implement NSL per 2011 report findings	OEH		LGA;RFS		[1516]	[1617]	[1718]	[1819]	[1920]
					Preparedness	29	Inspect/maintain/construct fire trail as required.	OEH		LGA;Private;RFS		[1516]	[1617]	[1718]	[1819]	[1920]
					Community Education	31	Implement community engagement strategy or plan	RFS		LGA;OEH;FRNSW		[1516]	[1617]	[1718]	[1819]	[1920]
		Katoomba - West	Human	Desidential	Hazard	30	Conduct mosaic pattern fuel management in LMZ/SFAZ	LGA		OEH;FRNSW; Private;RFS		[1516]	[1617]	[1718]	[1819]	[1920]
	9	Escarpment Division	Settlement	Residential	Reduction	32	Inspect /maintain APZs as required.	Private		LGA;OEH;RFS; DPI		[1516]	[1617]	[1718]	[1819]	[1920]
					Preparedness	33	Inspect/maintain/construct fire trail as required.	OEH		LGA;Private;RFS; DPI		[1516]	[1617]	[1718]	[1819]	[1920]
					Community Education	34	Implement community engagement strategy or plan	RFS		LGA;OEH;FRNSW		[1516]	[1617]	[1718]	[1819]	[1920]
					Hazard	35	Inspect /maintain APZs as required.	Private		LGA;RFS		[1516]	[1617]	[1718]	[1819]	[1920]
	10	Katoomba - North Division Outer	Human Settlement	Residential	Reduction	95	Conduct mosaic pattern fuel management in LMZ/SFAZ	LGA		OEH;RFS		[1516]	[1617]	[1718]	[1819]	[1920]
					Other	104	Implement NSL per 2011 report findings	OEH		LGA;RFS		[1516]	[1617]	[1718]	[1819]	[1920]
1A					Preparedness	36	Inspect/maintain/construct fire trail as required.	LGA		OEH;RFS		[1516]	[1617]	[1718]	[1819]	[1920]
(Extreme)					Community Education	37	Implement community engagement strategy or plan	RFS		LGA;OEH;FRNSW		[1516]	[1617]	[1718]	[1819]	[1920]
		Katoomba - NorthWest Division Outer			Hazard	38	Inspect /maintain APZs as required.	Private		CA;LGA;RFS;DPI		[1516]	[1617]	[1718]	[1819]	[1920]
	11		Human Settlement	Residential	Reduction	96	Conduct mosaic pattern fuel management in LMZ/SFAZ	OEH;Other	DLALC	CA;RFS		[1516]	[1617]	[1718]	[1819]	[1920]
					Other	105	Implement NSL per 2011 report findings	OEH		LGA;RFS		[1516]	[1617]	[1718]	[1819]	[1920]
					Preparedness	39	Inspect/maintain/construct fire trail as required.	OEH		CA;RFS		[1516]	[1617]	[1718]	[1819]	[1920]
					Community Education	40	Implement community engagement strategy or plan	RFS		LGA;OEH;FRNSW		[1516]	[1617]	[1718]	[1819]	[1920]
					Hazard	41	Inspect /maintain APZs as required.	Private		LGA;RFS;DPI		[1516]	[1617]	[1718]	[1819]	[1920]
	12	Leura - North Division	Human Settlement	Residential	Reduction	97	Conduct mosaic pattern fuel management in LMZ/SFAZ	OEH		LGA;RFS		[1516]	[1617]	[1718]	[1819]	[1920]
					Other	106	Implement NSL per 2011 report findings	OEH		LGA;RFS		[1516]	[1617]	[1718]	[1819]	[1920]
					Preparedness	42	Inspect/maintain/construct fire trail as required.	LGA		OEH;RFS;DPI		[1516]	[1617]	[1718]	[1819]	[1920]
					Community Education	43	Implement community engagement strategy or plan	RFS		TI CL;LGA; OEH;FRNSW		[1516]	[1617]	[1718]	[1819]	[1920]
			1.1		Hazard	44	Inspect /maintain APZs as required.	Private		LGA;OEH;RFS; DPI		[1516]	[1617]	[1718]	[1819]	[1920]
	13	Wentworth Falls - North Division Outer	Human Settlement	Residential	Reduction	98	Conduct mosaic pattern fuel management in LMZ/SFAZ	OEH		LGA;RFS		[1516]	[1617]	[1718]	[1819]	[1920]
					Other	107	Implement NSL per 2011 report findings	OEH		LGA;RFS		[1516]	[1617]	[1718]	[1819]	[1920]
					Preparedness	45	Inspect/maintain/construct fire trail as required.	OEH		RFS;DPI		[1516]	[1617]	[1718]	[1819]	[1920]
					Community Education	47	Implement community engagement strategy or plan	RFS		LGA;OEH;FRNSW		[1516]	[1617]	[1718]	[1819]	[1920]
		Wentworth Falls -	Human		Hazard	46	Conduct mosaic pattern fuel management in LMZ/SFAZ	OEH		LGA;FRNSW; Private;RFS		[1516]	[1617]	[1718]	[1819]	[1920]
	14	East Division Dispersed	Settlement	Residential	Reduction	48	Inspect /maintain APZs as required.	Private		OEH;RFS		[1516]	[1617]	[1718]	[1819]	[1920]
					Other	108	Implement NSL per 2011 report findings	OEH		LGA;RFS		[1516]	[1617]	[1718]	[1819]	[1920]
					Preparedness	49	Inspect/maintain/construct fire trail as required.	DPI		LGA;OEH;RFS		[1516]	[1617]	[1718]	[1819]	[1920]
					Community Education	50	Implement community engagement strategy or plan	RFS		LGA;OEH;FRNSW ;RMS		[1516]	[1617]	[1718]	[1819]	[1920]
	15	Bullaburra / Lawson - North Division	Human Settlement	Residential	Hazard	51	Inspect /maintain APZs as required.	Private		LGA;RFS		[1516]	[1617]	[1718]	[1819]	[1920]
					Reduction	99	Conduct mosaic pattern fuel management in LMZ/SFAZ	OEH;Other	DLALC	LGA;RFS;DPI		[1516]	[1617]	[1718]	[1819]	[1920]

Priority (Risk Rating)	Asset ID	Asset Name	Class	Subclass	Strategy	Treatment ID	Action Description	Responsible Agencies	Other RA	Support Agencies	Other SA	1516	1617	1718	1819	1920
					Other	109	Implement NSL per 2011 report findings	LGA		OEH;RFS;DPI		[1516]	[1617]	[1718]	[1819]	[1920]
					Preparedness	52	Inspect/maintain/construct fire trail as required.	LGA		OEH;RFS;DPI		[1516]	[1617]	[1718]	[1819]	[1920]
					Community Education	54	Implement community engagement strategy or plan	RFS		LGA;OEH;FRNSW		[1516]	[1617]	[1718]	[1819]	[1920]
					Hazard	53	Conduct mosaic pattern fuel management in LMZ/SFAZ	OEH		LGA;RFS		[1516]	[1617]	[1718]	[1819]	[1920]
	16	Hazelbrook - North Division	Human Settlement	Residential	Reduction	55	Inspect /maintain APZs as required.	Private		LGA;OEH;RFS; DPI		[1516]	[1617]	[1718]	[1819]	[1920]
					Other	110	Implement NSL per 2011 report findings	LGA		OEH;RFS		[1516]	[1617]	[1718]	[1819]	[1920]
					Preparedness	56	Inspect/maintain/construct fire trail as required.	LGA		OEH;RFS;DPI		[1516]	[1617]	[1718]	[1819]	[1920]
					Community Education	58	Implement community engagement strategy or plan	RFS		LGA;OEH;FRNSW		[1516]	[1617]	[1718]	[1819]	[1920]
			1.1		Hazard	57	Conduct mosaic pattern fuel management in LMZ/SFAZ	OEH		LGA;FRNSW;RFS		[1516]	[1617]	[1718]	[1819]	[1920]
	17	Hazelbrook - East Division	Human Settlement	Residential	Reduction	59	Inspect /maintain APZs as required.	Private		LGA;OEH;RFS		[1516]	[1617]	[1718]	[1819]	[1920]
					Other	111	Implement NSL per 2011 report findings	OEH		LGA;RFS		[1516]	[1617]	[1718]	[1819]	[1920]
1A (Extromo)					Preparedness	60	Inspect/maintain/construct fire trail as required.	OEH		LGA;RFS		[1516]	[1617]	[1718]	[1819]	[1920]
(Extreme)					Community Education	62	Implement community engagement strategy or plan	RFS		LGA;OEH;FRNSW		[1516]	[1617]	[1718]	[1819]	[1920]
		Mander al North	Liveran		Hazard	61	Conduct mosaic pattern fuel management in LMZ/SFAZ	OEH		LGA;RFS		[1516]	[1617]	[1718]	[1819]	[1920]
	18	Woodford - North Division	Human Settlement	Residential	Reduction	63	Inspect /maintain APZs as required.	Private		LGA;OEH;RFS		[1516]	[1617]	[1718]	[1819]	[1920]
					Other	112	Implement NSL per 2011 report findings	OEH		LGA;RFS		[1516]	[1617]	[1718]	[1819]	[1920]
					Preparedness	64	Inspect/maintain/construct fire trail as required.	OEH		LGA;RFS		[1516]	[1617]	[1718]	[1819]	[1920]
					Community Education	2	Implement community engagement strategy or plan	RFS		TI CL;LGA; OEH;FRNSW		[1516]	[1617]	[1718]	[1819]	[1920]
					Hazard	3	Inspect /maintain APZs as required.	OEH		LGA;RFS;Other	Endeavour Energy	[1516]	[1617]	[1718]	[1819]	[1920]
	19	Faulconbridge - Southwest	Human Settlement	Residential	Reduction	114	Conduct mosaic pattern fuel management in LMZ/SFAZ	OEH		LGA;RFS		[1516]	[1617]	[1718]	[1819]	[1920]
					Other	113	Implement NSL per 2011 report findings	OEH		LGA;RFS		[1516]	[1617]	[1718]	[1819]	[1920]
					Preparedness	4	Inspect/maintain/construct fire trail as required.	OEH		Private;RFS		[1516]	[1617]	[1718]	[1819]	[1920]
					Community Education	65	Implement community engagement strategy or plan	RFS		LGA;OEH;FRNSW		[1516]	[1617]	[1718]	[1819]	[1920]
					Hazard	66	Inspect /maintain APZs as required.	Private		LGA;OEH;RFS		[1516]	[1617]	[1718]	[1819]	[1920]
	20	Hawkesbury Heights	Human Settlement	Residential	Reduction	115	Conduct mosaic pattern fuel management in LMZ/SFAZ	Private;Other	DLALC	LGA;OEH;RFS		[1516]	[1617]	[1718]	[1819]	[1920]
					Other	116	Implement NSL per 2011 report findings	RFS				[1516]	[1617]	[1718]	[1819]	[1920]
					Preparedness	67	Inspect/maintain/construct fire trail as required.	OEH		RFS		[1516]	[1617]	[1718]	[1819]	[1920]
					Community Education	73	Implement community engagement strategy or plan.	RFS		LGA;OEH;FRNSW		[1516]	[1617]	[1718]	[1819]	[1920]
	21	Hawkesbury Heights- Child Care Facility	Human Settlement	Special Fire Protection	Hazard	74	Inspect /maintain APZs as required.	Private;Other	DLALC	LGA;OEH;RFS		[1516]	[1617]	[1718]	[1819]	[1920]
		,			Reduction	117	Conduct mosaic pattern fuel management in LMZ/SFAZ	OEH		LGA;FRNSW; Private;RFS		[1516]	[1617]	[1718]	[1819]	[1920]
					Community Education	76	Implement community engagement strategy or plan	RFS		LGA;OEH;FRNSW		[1516]	[1617]	[1718]	[1819]	[1920]
	22	Winmalee Christian Conference Centre	Human Settlement	Special Fire Protection	Hazard	75	Conduct mosaic pattern fuel management in LMZ/SFAZ	OEH		FRNSW;RFS		[1516]	[1617]	[1718]	[1819]	[1920]
					Reduction	77	Inspect /maintain APZs as required.	Private		RFS		[1516]	[1617]	[1718]	[1819]	[1920]
					Community Education	79	Implement community engagement strategy or plan	RFS		LGA;FRNSW		[1516]	[1617]	[1718]	[1819]	[1920]
		St Columbas High	Human	Special Fire	Hazard	78	Conduct mosaic pattern fuel management in LMZ/SFAZ	RFS		FRNSW		[1516]	[1617]	[1718]	[1819]	[1920]
	23	St Columbas High School	Human Settlement	Protection	Reduction	81	Inspect /maintain APZs as required.	Private		RFS		[1516]	[1617]	[1718]	[1819]	[1920]
					Other	118	Implement NSL per 2011 report findings	OEH		LGA;Private;RFS		[1516]	[1617]	[1718]	[1819]	[1920]
					Preparedness	80	Inspect/maintain/construct fire trail as required.	OEH		LGA;RFS		[1516]	[1617]	[1718]	[1819]	[1920]
	24	St Thomas Aquinas Primary School	Human Settlement	Special Fire Protection	Community Education	82	Implement community engagement strategy or plan	RFS		FRNSW;Private		[1516]	[1617]	[1718]	[1819]	[1920]

Priority (Risk Rating)	Asset ID	Asset Name	Class	Subclass	Strategy	Treatment ID	Action Description	Responsible Agencies	Other RA Support Agencies	Other SA 1	516	1617	1718	1819	1920
					Hazard	83	Inspect /maintain APZs as required.	Private	RFS	[1	516]	[1617]	[1718]	[1819]	[1920]
					Reduction	119	Conduct mosaic pattern fuel management in LMZ/SFAZ	RFS	FRNSW	[1	516]	[1617]	[1718]	[1819]	[1920]
					Community Education	68	Implement community engagement strategy or plan	RFS	FRNSW;Other	Department of Education [1	516]	[1617]	[1718]	[1819]	[1920]
	25	Springwood High School	Human Settlement	Special Fire Protection	Hazard	69	Inspect /maintain APZs as required.	Private	RFS		516]	[1617]	[1718]	[1819]	[1920]
1A (Extreme)					Reduction	120	Conduct mosaic pattern fuel management in LMZ/SFAZ	OEH	FRNSW;Private; RFS	[1	516]	[1617]	[1718]	[1819]	[1920]
					Community Education	70	Implement community engagement strategy or plan	RFS	FRNSW;Other	Department of Education [1	516]	[1617]	[1718]	[1819]	[1920]
	26	Faulconbridge Public School	Human Settlement	Special Fire Protection	Hazard	71	Conduct mosaic pattern fuel management in LMZ/SFAZ	LGA	FRNSW;RFS		516]	[1617]	[1718]	[1819]	[1920]
					Reduction	72	Inspect /maintain APZs as required.	Private	RFS	[1	516]	[1617]	[1718]	[1819]	[1920]
					Community Education	84	Implement community engagement strategy or plan	RFS	FRNSW;Private	[1	516]	[1617]	[1718]	[1819]	[1920]
	27	Steiner Private School	Human Settlement	Special Fire Protection	Hazard	85	Inspect /maintain APZs as required.	Private	RFS	[1	516]	[1617]	[1718]	[1819]	[1920]
			Cottionnoint	1 Totoolion	Reduction	121	Conduct mosaic pattern fuel management in LMZ/SFAZ	OEH	FRNSW;Private; RFS	[1	516]	[1617]	[1718]	[1819]	[1920]
					Community Education	88	Implement community engagement strategy or plan	RFS		[1	516]	[1617]	[1718]	[1819]	[1920]
	28	Mount Tomah Botanic Gardens	Economic	Tourist and Recreation	Hazard Reduction	87	Conduct mosaic pattern fuel management in LMZ/SFAZ	RFS	FRNSW	[1	516]	[1617]	[1718]	[1819]	[1920]
		Cardono		ricoroution	Property Planning	122	Conduct Community Protection Planning	RFS	Private	[1	516]	[1617]	[1718]	[1819]	[1920]
	0	Pine	Environmental	Endangered	Hazard Reduction	417	Undertake burning in LMZ/SFAZ	CA;LGA;OEH;RFS; DPI		[1	516]	[1617]	[1718]	[1819]	[1920]
	0	Z-Scrub	Environmental	Endangered	Hazard	418	Undertake burning in LMZ/SFAZ	CA;LGA;OEH;RFS; DPI		[1	516]	[1617]	[1718]	[1819]	[1920]
					Reduction Community	290	Implement community engagement strategy or	RFS	FRNSW		-	[1617]	[1718]	[1819]	[1920]
	29	Winmalee High	Human	Special Fire	Education	291	plan Inspect /maintain APZs as required.	Private	RFS		-	[1617]	[1718]	[1819]	[1920]
		School	Settlement	Protection	Hazard Reduction	400	Conduct mosaic pattern fuel management in LMZ/SFAZ	LGA	FRNSW;Private; RFS	[1	-	[1617]	[1718]	[1819]	[1920]
					Community Education	315	Implement community engagement strategy or plan	RFS	FRNSW	[1	516]	[1617]	[1718]	[1819]	[1920]
	30	Katoomba High School	Human Settlement	Special Fire Protection	Hazard	316	Inspect /maintain APZs as required.	Private	RFS	[1	516]	[1617]	[1718]	[1819]	[1920]
		001001	octaomont	Trotoolion	Reduction	401	Conduct mosaic pattern fuel management in LMZ/SFAZ	LGA;OEH	FRNSW;Private; RFS	[1	516]	[1617]	[1718]	[1819]	[1920]
1B					Community Education	129	Implement community engagement strategy or plan	RFS	LGA;OEH	[1	516]	[1617]	[1718]	[1819]	[1920]
(Extreme)					Hazard	128	Conduct mosaic pattern fuel management in LMZ/SFAZ	OEH	LGA;RFS	[1	516]	[1617]	[1718]	[1819]	[1920]
	31	Mount Irvine / Touri	Human Settlement	Residential	Reduction	130	Inspect /maintain APZs as required.	Private	LGA;OEH;RFS	[1	516]	[1617]	[1718]	[1819]	[1920]
					Preparedness	131	Inspect/maintain/construct fire trail as required.	OEH	LGA;RFS;DPI	[1	516]	[1617]	[1718]	[1819]	[1920]
					Property Planning	352	Conduct Community Protection Planning	RFS	LGA;OEH;Private	[1	516]	[1617]	[1718]	[1819]	[1920]
					Community Education	132	Implement community engagement strategy or plan	RFS	LGA;OEH	[1	516]	[1617]	[1718]	[1819]	[1920]
					Hazard	133	Inspect /maintain APZs as required.	Private	RFS	[1	516]	[1617]	[1718]	[1819]	[1920]
	32	Mount Wilson / Mount Irvine - Dispersed	Human Settlement	Residential	Reduction	353	Conduct mosaic pattern fuel management in LMZ/SFAZ	OEH	LGA;RFS	[1	516]	[1617]	[1718]	[1819]	[1920]
					Preparedness	134	Inspect/maintain/construct fire trail as required.	OEH	LGA;RFS;DPI	[1	516]	[1617]	[1718]	[1819]	[1920]
					Property Planning	354	Conduct Community Protection Planning	RFS	LGA;OEH;Private	[1	516]	[1617]	[1718]	[1819]	[1920]
					Community Education	136	Implement community engagement strategy or plan	RFS	LGA;OEH	[1	516]	[1617]	[1718]	[1819]	[1920]
					Hazard	135	Conduct mosaic pattern fuel management in LMZ/SFAZ	OEH	LGA;Private;RFS	[1	516]	[1617]	[1718]	[1819]	[1920]
	33	Mount Wilson - North	Human Settlement	Residential	Reduction	137	Inspect /maintain APZs as required.	Private	LGA;RFS;DPI	[1	516]	[1617]	[1718]	[1819]	[1920]
					Preparedness	138	Inspect/maintain/construct fire trail as required.	OEH	LGA;RFS;DPI			[1617]	[1718]	[1819]	[1920]
					Property Planning	355	Conduct Community Protection Planning	RFS	LGA;OEH;Private	[1	516]	[1617]	[1718]	[1819]	[1920]

Priority (Risk Rating)	Asset ID	Asset Name	Class	Subclass	Strategy	Treatment ID	Action Description	Responsible Agencies	Other RA Support Agencies	Other SA	1516	1617	1718	1819	1920
0/					Community Education	140	Implement community engagement strategy or plan	RFS	OEH		[1516]	[1617]	[1718]	[1819]	[1920]
	34	Berambing - West of	Human	Residential	Hazard	139	Conduct mosaic pattern fuel management in LMZ/SFAZ	OEH	RFS		[1516]	[1617]	[1718]	[1819]	[1920]
	•	Berambing Cres	Settlement		Reduction	141	Inspect /maintain APZs as required.	Private	RFS		[1516]	[1617]	[1718]	[1819]	[1920]
					Property Planning	356	Conduct Community Protection Planning	RFS	LGA;OEH;Private		[1516]	[1617]	[1718]	[1819]	[1920]
					Community Education	143	Implement community engagement strategy or plan	RFS	LGA;OEH		[1516]	[1617]	[1718]	[1819]	[1920]
					Hazard	142	Conduct mosaic pattern fuel management in LMZ/SFAZ	Private	RFS		[1516]	[1617]	[1718]	[1819]	[1920]
	35	Mount Tomah - North Division	Human Settlement	Residential	Reduction	144	Inspect /maintain APZs as required.	Private	RFS		[1516]	[1617]	[1718]	[1819]	[1920]
					Preparedness	145	Inspect/maintain/construct fire trail as required.	LGA	RFS		[1516]	[1617]	[1718]	[1819]	[1920]
					Property Planning	357	Conduct Community Protection Planning	RFS	LGA;OEH;Private		[1516]	[1617]	[1718]	[1819]	[1920]
					Community Education	146	Implement community engagement strategy or plan	RFS	FRNSW		[1516]	[1617]	[1718]	[1819]	[1920]
	36	Mount Victoria - North	Human	Residential	Hazard	147	Inspect /maintain APZs as required.	Private	LGA;RFS		[1516]	[1617]	[1718]	[1819]	[1920]
1B	50	Division	Settlement	Residential	Reduction	358	Conduct mosaic pattern fuel management in LMZ/SFAZ	DPI	LGA;Private;RFS		[1516]	[1617]	[1718]	[1819]	[1920]
(Extreme)					Preparedness	151	Inspect/maintain/construct fire trail as required.	OEH	RailCorp;RFS;DPI		[1516]	[1617]	[1718]	[1819]	[1920]
					Community Education	149	Implement community engagement strategy or plan	RFS	LGA;FRNSW		[1516]	[1617]	[1718]	[1819]	[1920]
	37	Mount Victoria -	Human	Residential	Hazard	148	Conduct mosaic pattern fuel management in LMZ/SFAZ	LGA	FRNSW;RFS		[1516]	[1617]	[1718]	[1819]	[1920]
	01	South Division	Settlement	rtosidontidi	Reduction	150	Inspect /maintain APZs as required.	Private	LGA;RFS		[1516]	[1617]	[1718]	[1819]	[1920]
					Preparedness	152	Inspect/maintain/construct fire trail as required.	LGA	RailCorp;RFS;DPI		[1516]	[1617]	[1718]	[1819]	[1920]
					Community Education	154	Implement community engagement strategy or plan	RFS	LGA;FRNSW		[1516]	[1617]	[1718]	[1819]	[1920]
	38	Blackheath - West	Human	Residential	Hazard	153	Conduct mosaic pattern fuel management in LMZ/SFAZ	LGA	FRNSW;RFS		[1516]	[1617]	[1718]	[1819]	[1920]
		Division & Dispersed	Settlement		Reduction	351	Inspect /maintain APZs as required.	Private	RFS		[1516]	[1617]	[1718]	[1819]	[1920]
					Preparedness	155	Inspect/maintain/construct fire trail as required.	LGA	RFS		[1516]	[1617]	[1718]	[1819]	[1920]
					Community Education	157	Implement community engagement strategy or plan	RFS	LGA;FRNSW		[1516]	[1617]	[1718]	[1819]	[1920]
					Hazard	156	Conduct mosaic pattern fuel management in LMZ/SFAZ	LGA	FRNSW;RFS		[1516]	[1617]	[1718]	[1819]	[1920]
	39	Shipley Plateau & Dispersed	Human Settlement	Residential	Reduction	158	Inspect /maintain APZs as required.	Private	LGA;RFS		[1516]	[1617]	[1718]	[1819]	[1920]
					Preparedness	159	Inspect/maintain/construct fire trail as required.	LGA	RFS;DPI		[1516]	[1617]	[1718]	[1819]	[1920]
					Property Planning	360	Conduct Community Protection Planning	RFS	LGA;Private		[1516]	[1617]	[1718]	[1819]	[1920]
					Community Education	160	Implement community engagement strategy or plan	RFS	OEH		[1516]	[1617]	[1718]	[1819]	[1920]
					Hazard	161	Inspect /maintain APZs as required.	Private	RFS		[1516]	[1617]	[1718]	[1819]	[1920]
	40	Megalong Valley - Rural Residential	Human Settlement	Residential	Reduction	361	Conduct mosaic pattern fuel management in LMZ/SFAZ	Private	LGA;OEH;RFS		[1516]	[1617]	[1718]	[1819]	[1920]
		Dispersed Bushland	Gettiement		Preparedness	162	Inspect/maintain/construct fire trail as required.	DPI	LGA;OEH;Private; RFS		[1516]	[1617]	[1718]	[1819]	[1920]
					Property Planning	362	Conduct Community Protection Planning	RFS	LGA;OEH;Private		[1516]	[1617]	[1718]	[1819]	[1920]
					Community Education	163	Implement community engagement strategy or plan	RFS	LGA;FRNSW		[1516]	[1617]	[1718]	[1819]	[1920]
		Katoomba - Pulpit Hill	Human		Hazard	164	Inspect /maintain APZs as required.	Private	LGA;RFS		[1516]	[1617]	[1718]	[1819]	[1920]
	41	& Dispersed	Settlement	Residential	Reduction	363	Conduct mosaic pattern fuel management in LMZ/SFAZ	LGA	Private;RFS		[1516]	[1617]	[1718]	[1819]	[1920]
					Preparedness	165	Inspect/maintain/construct fire trail as required.	LGA	RFS	1	[1516]	[1617]	[1718]	[1819]	[1920]
					Community Education	166	Implement community engagement strategy or plan	RFS	LGA;OEH;FRNSW		[1516]	[1617]	[1718]	[1819]	[1920]
	42	Katoomba - East Division Outer	Human Settlement	Residential	Hazard	167	Inspect /maintain APZs as required.	Private	LGA;OEH;RFS		[1516]	[1617]	[1718]	[1819]	[1920]
			Settlement		Reduction	364	Conduct mosaic pattern fuel management in LMZ/SFAZ	OEH	LGA;Private;RFS		[1516]	[1617]	[1718]	[1819]	

Priority (Risk Rating)	Asset ID	Asset Name	Class	Subclass	Strategy	Treatment ID	Action Description	Responsible Agencies	Other RA	Support Agencies	Other SA	1516	1617	1718	1819	1920
					Preparedness	168	Inspect/maintain/construct fire trail as required.	OEH		LGA;RFS		[1516]	[1617]	[1718]	[1819]	[1920]
					Community Education	169	Implement community engagement strategy or plan	RFS		LGA;FRNSW		[1516]	[1617]	[1718]	[1819]	[1920]
	43	Katoomba - East Division Inner	Human Settlement	Residential	Hazard	170	Inspect /maintain APZs as required.	Private		LGA;RFS;DPI		[1516]	[1617]	[1718]	[1819]	[1920]
		Division miler	Settlement		Reduction	365	Conduct mosaic pattern fuel management in LMZ/SFAZ	LGA		Private;RFS		[1516]	[1617]	[1718]	[1819]	[1920]
					Community Education	172	Implement community engagement strategy or plan	FRNSW;RFS		LGA;OEH		[1516]	[1617]	[1718]	[1819]	[1920]
	44	Leura - Southwest	Human	Residential	Hazard	171	Conduct mosaic pattern fuel management in LMZ/SFAZ	LGA;OEH		FRNSW;RFS		[1516]	[1617]	[1718]	[1819]	[1920]
		Division	Settlement	Residential	Reduction	173	Inspect /maintain APZs as required.	LGA;OEH;Private		RFS		[1516]	[1617]	[1718]	[1819]	[1920]
					Preparedness	174	Inspect/maintain/construct fire trail as required.	CA;LGA;OEH		RFS		[1516]	[1617]	[1718]	[1819]	[1920]
					Community Education	175	Implement community engagement strategy or plan	RFS		LGA;OEH;FRNSW		[1516]	[1617]	[1718]	[1819]	[1920]
	45	Leura - South Division &	Human	Residential	Hazard	176	Inspect /maintain APZs as required.	Private		LGA;OEH;RFS		[1516]	[1617]	[1718]	[1819]	[1920]
	40	Escarpment	Settlement	Residential	Reduction	366	Conduct mosaic pattern fuel management in LMZ/SFAZ	OEH		LGA;Private;RFS		[1516]	[1617]	[1718]	[1819]	[1920]
					Preparedness	177	Inspect/maintain/construct fire trail as required.	OEH		CA;LGA;RFS		[1516]	[1617]	[1718]	[1819]	[1920]
					Community Education	178	Implement community engagement strategy or plan	RFS		LGA;OEH;FRNSW		[1516]	[1617]	[1718]	[1819]	[1920]
1B	46	Leura - East Division	Human	Residential	Hazard	179	Inspect /maintain APZs as required.	Private		LGA;OEH;RFS		[1516]	[1617]	[1718]	[1819]	[1920]
(Extreme)	40	& Escarpment	Settlement	Residential	Reduction	367	Conduct mosaic pattern fuel management in LMZ/SFAZ	OEH		LGA;Private;RFS		[1516]	[1617]	[1718]	[1819]	[1920]
					Preparedness	180	Inspect/maintain/construct fire trail as required.	OEH		LGA;Private;RFS		[1516]	[1617]	[1718]	[1819]	[1920]
					Community Education	181	Implement community engagement strategy or plan	RFS		LGA;FRNSW		[1516]	[1617]	[1718]	[1819]	[1920]
	47	Wentworth Falls - North Division Inner	Human Settlement	Residential	Hazard	182	Inspect /maintain APZs as required.	Private		LGA;RFS		[1516]	[1617]	[1718]	[1819]	[1920]
			oottiomont		Reduction	368	Conduct mosaic pattern fuel management in LMZ/SFAZ	LGA		FRNSW;Private; RFS		[1516]	[1617]	[1718]	[1819]	[1920]
					Community Education	183	Implement community engagement strategy or plan	RFS		LGA;OEH;FRNSW		[1516]	[1617]	[1718]	[1819]	[1920]
	10	Wentworth Falls -	Human		Hazard	184	Inspect /maintain APZs as required.	Private		LGA;OEH;RFS		[1516]	[1617]	[1718]	[1819]	[1920]
	48	SouthWest Division	Settlement	Residential	Reduction	369	Conduct mosaic pattern fuel management in LMZ/SFAZ	OEH;Other	DLALC	LGA;FRNSW; Private;RFS		[1516]	[1617]	[1718]	[1819]	[1920]
					Preparedness	185	Inspect/maintain/construct fire trail as required.	OEH		LGA;RFS		[1516]	[1617]	[1718]	[1819]	[1920]
					Community Education	186	Implement community engagement strategy or plan	RFS		LGA;OEH;FRNSW		[1516]	[1617]	[1718]	[1819]	[1920]
	49	Wentworth Falls - SouthEast Division	Human Settlement	Residential	Hazard	187	Inspect /maintain APZs as required.	Private		LGA;OEH;RFS		[1516]	[1617]	[1718]	[1819]	[1920]
					Reduction	370	Conduct mosaic pattern fuel management in LMZ/SFAZ	LGA		OEH;FRNSW; Private;RFS		[1516]	[1617]	[1718]	[1819]	[1920]
					Community Education	189	Implement community engagement strategy or plan	RFS		LGA;OEH;FRNSW		[1516]	[1617]	[1718]	[1819]	[1920]
	50	Wentworth Falls -	Human	Residential	Hazard	188	Conduct mosaic pattern fuel management in LMZ/SFAZ	OEH		LGA;FRNSW;RFS		[1516]	[1617]	[1718]	[1819]	[1920]
		South Division	Settlement		Reduction	190	Inspect /maintain APZs as required.	Private		LGA;OEH;RFS		[1516]	[1617]	[1718]	[1819]	[1920]
					Preparedness	191	Inspect/maintain/construct fire trail as required.	OEH		LGA;RFS		[1516]	[1617]	[1718]	[1819]	[1920]
					Community Education	192	Implement community engagement strategy or plan	RFS		LGA;OEH;FRNSW		[1516]	[1617]	[1718]	[1819]	[1920]
	51	Bullaburra - South	Human	Residential	Hazard	193	Inspect /maintain APZs as required.	Private		LGA;OEH;RFS		[1516]	[1617]	[1718]	[1819]	[1920]
	51	Division	Settlement	Residential	Reduction	371	Conduct mosaic pattern fuel management in LMZ/SFAZ	OEH		LGA;FRNSW; Private;RFS		[1516]	[1617]	[1718]	[1819]	[1920]
					Preparedness	194	Inspect/maintain/construct fire trail as required.	OEH		LGA;RFS;DPI		[1516]	[1617]	[1718]	[1819]	[1920]
					Community Education	195	Implement community engagement strategy or plan	RFS		LGA;OEH;FRNSW		[1516]	[1617]	[1718]	[1819]	[1920]
	52	Bullaburra - South	Human	Residential	Hazard	196	Inspect /maintain APZs as required.	Private		RFS		[1516]	[1617]	[1718]	[1819]	[1920]
	52	Division Dispersed	Settlement	Residential	Reduction	372	Conduct mosaic pattern fuel management in LMZ/SFAZ	OEH		LGA;FRNSW; Private;RFS		[1516]	[1617]	[1718]	[1819]	[1920]
					Preparedness	197	Inspect/maintain/construct fire trail as required.	LGA		RFS;DPI		[1516]	[1617]	[1718]	[1819]	[1920]

Priority (Risk Rating)	Asset ID	Asset Name	Class	Subclass	Strategy	Treatment ID	Action Description	Responsible Agencies	Other RA	Support Agencies	Other SA	1516	1617	1718	1819	1920
					Community Education	198	Implement community engagement strategy or plan	RFS		TI CL;LGA; FRNSW		[1516]	[1617]	[1718]	[1819]	[1920]
	50	Lawson / Hazelbrook	Human	Desidential	Hazard	199	Inspect /maintain APZs as required.	Private		LGA;RFS;DPI		[1516]	[1617]	[1718]	[1819]	[1920]
	53	- South Division & Dispersed	Settlement	Residential	Reduction	373	Conduct mosaic pattern fuel management in LMZ/SFAZ	LGA		FRNSW;Private; RFS;Other	DLALC	[1516]	[1617]	[1718]	[1819]	[1920]
					Preparedness	200	Inspect/maintain/construct fire trail as required.	LGA		RFS;DPI		[1516]	[1617]	[1718]	[1819]	[1920]
					Community Education	201	Implement community engagement strategy or plan	RFS		LGA;OEH;FRNSW		[1516]	[1617]	[1718]	[1819]	[1920]
	54	Hazelbrook / Woodford - South	Human	Residential	Hazard	202	Inspect /maintain APZs as required.	Private		LGA;RFS		[1516]	[1617]	[1718]	[1819]	[1920]
	54	Division & Dispersed	Settlement	Residential	Reduction	374	Conduct mosaic pattern fuel management in LMZ/SFAZ	OEH;Other	DLALC	LGA;FRNSW; Private;RFS		[1516]	[1617]	[1718]	[1819]	[1920]
					Preparedness	203	Inspect/maintain/construct fire trail as required.	LGA		OEH;RFS;DPI		[1516]	[1617]	[1718]	[1819]	[1920]
					Community Education	204	Implement community engagement strategy or plan	RFS		LGA;OEH;FRNSW		[1516]	[1617]	[1718]	[1819]	[1920]
	55	Linden / Woodford - South Division	Human	Residential	Hazard	205	Inspect /maintain APZs as required.	Private		RFS		[1516]	[1617]	[1718]	[1819]	[1920]
	55	Dispersed	Settlement	Residential	Reduction	375	Conduct mosaic pattern fuel management in LMZ/SFAZ	OEH		LGA;FRNSW; Private;RFS		[1516]	[1617]	[1718]	[1819]	[1920]
					Preparedness	206	Inspect/maintain/construct fire trail as required.	Private		LGA;OEH;RFS		[1516]	[1617]	[1718]	[1819]	[1920]
					Community Education	208	Implement community engagement strategy or plan	RFS		LGA;OEH;FRNSW		[1516]	[1617]	[1718]	[1819]	[1920]
		Faulconbridge -	Human		Hazard	207	Conduct mosaic pattern fuel management in LMZ/SFAZ	OEH		LGA;FRNSW;RFS		[1516]	[1617]	[1718]	[1819]	[1920]
1B	56	Northwest Division	Settlement	Residential	Reduction	209	Inspect /maintain APZs as required.	Private		LGA;RFS		[1516]	[1617]	[1718]	[1819]	[1920]
(Extreme)					Other	376	Implement NSL per 2011 report findings	OEH		RFS		[1516]	[1617]	[1718]	[1819]	[1920]
					Preparedness	210	Inspect/maintain/construct fire trail as required.	DPI		LGA;OEH;RFS		[1516]	[1617]	[1718]	[1819]	[1920]
		F auda an baidea	L have a m		Community Education	211	Implement community engagement strategy or plan	RFS		LGA;FRNSW		[1516]	[1617]	[1718]	[1819]	[1920]
	57	Faulconbridge - Southeast Division	Human Settlement	Residential	Hazard	212	Inspect /maintain APZs as required.	Private		LGA;RFS		[1516]	[1617]	[1718]	[1819]	[1920]
					Reduction	377	Conduct mosaic pattern fuel management in LMZ/SFAZ	Private		LGA;OEH;FRNSW ;RFS		[1516]	[1617]	[1718]	[1819]	[1920]
					Community Education	213	Implement community engagement strategy or plan	RFS		LGA;FRNSW		[1516]	[1617]	[1718]	[1819]	[1920]
	58	Faulconbridge - North	Human	Residential	Hazard	214	Inspect /maintain APZs as required.	Private		LGA;RFS		[1516]	[1617]	[1718]	[1819]	[1920]
	00	Division	Settlement	rtoordonniar	Reduction	378	Conduct mosaic pattern fuel management in LMZ/SFAZ	OEH		LGA;FRNSW; Private;RFS		[1516]	[1617]	[1718]	[1819]	[1920]
					Other	379	Implement NSL per 2011 report findings	OEH		RFS		[1516]	[1617]	[1718]	[1819]	[1920]
					Community Education	216	Implement community engagement strategy or plan	RFS		LGA;OEH;FRNSW		[1516]	[1617]	[1718]	[1819]	[1920]
		Faulconbridge - North	Human		Hazard	215	Conduct mosaic pattern fuel management in LMZ/SFAZ	OEH		LGA;FRNSW;RFS		[1516]	[1617]	[1718]	[1819]	[1920]
	59	Division Dispersed	Settlement	Residential	Reduction	217	Inspect /maintain APZs as required.	Private		RFS		[1516]	[1617]	[1718]	[1819]	[1920]
					Other	380	Implement NSL per 2011 report findings	OEH		LGA;RFS		[1516]	[1617]	[1718]	[1819]	[1920]
					Preparedness	218	Inspect/maintain/construct fire trail as required.	OEH		LGA;RFS		[1516]	[1617]	[1718]	[1819]	[1920]
		Forderscheiden Ford	L have a m		Community Education	220	Implement community engagement strategy or plan	RFS		LGA;FRNSW		[1516]	[1617]	[1718]	[1819]	[1920]
	60	Faulconbridge - East Division	Human Settlement	Residential	Hazard	219	Conduct mosaic pattern fuel management in LMZ/SFAZ	LGA		FRNSW;RFS		[1516]	[1617]	[1718]	[1819]	[1920]
					Reduction	221	Inspect /maintain APZs as required.	Private		LGA;RFS		[1516]	[1617]	[1718]	[1819]	[1920]
					Community Education	223	Implement community engagement strategy or plan	RFS		LGA;OEH;FRNSW		[1516]	[1617]	[1718]	[1819]	[1920]
		Springwood - South	Human		Hazard	222	Conduct mosaic pattern fuel management in LMZ/SFAZ	OEH;Other	DLALC	LGA;FRNSW;RFS		[1516]	[1617]	[1718]	[1819]	[1920]
	61	Division	Settlement	Residential	Reduction	224	Inspect /maintain APZs as required.	Private		LGA;RFS		[1516]	[1617]	[1718]	[1819]	[1920]
					Preparedness	225	Inspect/maintain/construct fire trail as required.	OEH;Other	Integral & DLALC	LGA;RFS;DPI		[1516]	[1617]	[1718]	[1819]	[1920]
	62	Valley Heights - North	Human	Residential	Community Education	226	Implement community engagement strategy or plan	RFS		LGA;FRNSW		[1516]	[1617]	[1718]	[1819]	[1920]
	52	Division	Settlement	Residential	Hazard	227	Inspect /maintain APZs as required.	Private		LGA;RFS		[1516]	[1617]	[1718]	[1819]	[1920]

Priority (Risk Rating)	Asset ID	Asset Name	Class	Subclass	Strategy	Treatment ID	Action Description	Responsible Agencies	Other RA	Support Agencies	Other SA	1516	1617	1718	1819	1920
					Reduction	381	Conduct mosaic pattern fuel management in LMZ/SFAZ	Private		LGA;FRNSW; Private;RFS		[1516]	[1617]	[1718]	[1819]	[1920]
					Community Education	228	Implement community engagement strategy or plan	RFS		LGA;FRNSW		[1516]	[1617]	[1718]	[1819]	[1920]
	<u></u>	Valley Heights -	Human	Desidential	Hazard	229	Inspect /maintain APZs as required.	Private		LGA;RFS		[1516]	[1617]	[1718]	[1819]	[1920]
	63	South Division	Settlement	Residential	Reduction	382	Conduct mosaic pattern fuel management in LMZ/SFAZ	LGA		OEH;FRNSW; Private;RFS		[1516]	[1617]	[1718]	[1819]	[1920]
					Preparedness	230	Inspect/maintain/construct fire trail as required.	LGA		RFS		[1516]	[1617]	[1718]	[1819]	[1920]
					Community Education	231	Implement community engagement strategy or plan	RFS		LGA;FRNSW		[1516]	[1617]	[1718]	[1819]	[1920]
	64	Springwood - North Division	Human Settlement	Residential	Hazard	232	Inspect /maintain APZs as required.	Private		LGA;RFS		[1516]	[1617]	[1718]	[1819]	[1920]
					Reduction	383	Conduct mosaic pattern fuel management in LMZ/SFAZ	LGA		FRNSW;Private; RFS		[1516]	[1617]	[1718]	[1819]	[1920]
					Community Education	233	Implement community engagement strategy or plan	RFS		LGA;FRNSW		[1516]	[1617]	[1718]	[1819]	[1920]
	65	Winmalee - Southwest Division	Human Settlement	Residential	Hazard	234	Inspect /maintain APZs as required.	Private		LGA;RFS;DPI		[1516]	[1617]	[1718]	[1819]	[1920]
		Couline of Division	Cothonion		Reduction	384	Conduct mosaic pattern fuel management in LMZ/SFAZ	LGA;Other	DLALC	FRNSW;Private; RFS		[1516]	[1617]	[1718]	[1819]	[1920]
					Community Education	235	Implement community engagement strategy or plan	RFS		LGA;FRNSW		[1516]	[1617]	[1718]	[1819]	[1920]
		Springwood /	Human		Hazard	236	Inspect /maintain APZs as required.	Private		LGA;RFS		[1516]	[1617]	[1718]	[1819]	[1920]
	66	Winmalee - Northwest Division	Settlement	Residential	Reduction	385	Conduct mosaic pattern fuel management in LMZ/SFAZ	LGA		FRNSW;Private; RFS		[1516]	[1617]	[1718]	[1819]	[1920]
1B (Extreme)					Other	386	Implement NSL per 2011 report findings	RFS		LGA		[1516]	[1617]	[1718]	[1819]	[1920]
					Community Education	238	Implement community engagement strategy or plan	RFS		OEH;FRNSW		[1516]	[1617]	[1718]	[1819]	[1920]
					Hazard	237	Conduct mosaic pattern fuel management in LMZ/SFAZ	OEH		LGA;OEH;FRNSW :RFS		[1516]	[1617]	[1718]	[1819]	[1920]
	67	Winmalee - North Division	Human Settlement	Residential	Reduction	239	Inspect /maintain APZs as required.	Private		LGA;OEH;RFS		[1516]	[1617]	[1718]	[1819]	[1920]
					Other	387	Implement NSL per 2011 report findings	OEH;RFS		LGA		[1516]	[1617]	[1718]	[1819]	[1920]
					Preparedness	240	Inspect/maintain/construct fire trail as required.	OEH		LGA;RFS		[1516]	[1617]	[1718]	[1819]	[1920]
					Community Education	241	Implement community engagement strategy or plan	RFS		LGA;OEH;FRNSW		[1516]	[1617]	[1718]	[1819]	[1920]
		Winmalee - East	Liveran		Hazard	243	Inspect /maintain APZs as required.	Private		RFS		[1516]	[1617]	[1718]	[1819]	[1920]
	68	Dispersed (Hawkesbury Rd)	Human Settlement	Residential	Reduction	388	Conduct mosaic pattern fuel management in LMZ/SFAZ	OEH		LGA;FRNSW; Private;RFS		[1516]	[1617]	[1718]	[1819]	[1920]
		(,			Other	389	Implement NSL per 2011 report findings	OEH		LGA;Private;RFS		[1516]	[1617]	[1718]	[1819]	[1920]
					Preparedness	242	Inspect/maintain/construct fire trail as required.	OEH		LGA;RFS		[1516]	[1617]	[1718]	[1819]	[1920]
					Community Education	244	Implement community engagement strategy or plan	RFS		LGA;FRNSW		[1516]	[1617]	[1718]	[1819]	[1920]
	69	Winmalee -	Human	Residential	Hazard	246	Inspect /maintain APZs as required.	Private		LGA;RFS;DPI		[1516]	[1617]	[1718]	[1819]	[1920]
		Southeast Division	Settlement		Reduction	390	Conduct mosaic pattern fuel management in LMZ/SFAZ	LGA;Other	DLALC	FRNSW;Private; RFS		[1516]	[1617]	[1718]	[1819]	[1920]
					Preparedness	245	Inspect/maintain/construct fire trail as required.	LGA;Other	DLALC	RFS		[1516]	[1617]	[1718]	[1819]	[1920]
					Community Education	247	Implement community engagement strategy or plan	RFS		LGA;FRNSW		[1516]	[1617]	[1718]	[1819]	[1920]
	70	Yellow Rock - West	Human	Residential	Hazard	249	Inspect /maintain APZs as required.	Private		LGA;RFS;DPI		[1516]	[1617]	[1718]	[1819]	[1920]
		Division Dispersed	Settlement		Reduction	391	Conduct mosaic pattern fuel management in LMZ/SFAZ	LGA;Other	DLALC	FRNSW;Private ;RFS		[1516]	[1617]	[1718]	[1819]	[1920]
					Preparedness	248	Inspect/maintain/construct fire trail as required.	LGA;Other	DLALC	RFS		[1516]	[1617]	[1718]	[1819]	[1920]
					Community Education	250	Implement community engagement strategy or plan	RFS		LGA;OEH;FRNSW		[1516]	[1617]	[1718]	[1819]	[1920]
			Human		Hazard	252	Inspect /maintain APZs as required.	Private		LGA;RFS		[1516]	[1617]	[1718]	[1819]	[1920]
	71	Yellow Rock	Settlement	Residential	Reduction	392	Conduct mosaic pattern fuel management in LMZ/SFAZ	LGA		OEH;FRNSW; Private; RFS;Other	DLALC	[1516]	[1617]	[1718]	[1819]	[1920]
					Preparedness	251	Inspect/maintain/construct fire trail as required.	LGA		OEH;Private;RFS; DPI		[1516]	[1617]	[1718]	[1819]	[1920]
	72	Yellow Rock - North Division Dispersed	Human Settlement	Residential	Community Education	253	Implement community engagement strategy or plan	RFS		OEH		[1516]	[1617]	[1718]	[1819]	[1920]

Priority (Risk Rating)	Asset ID	Asset Name	Class	Subclass	Strategy	Treatment ID	Action Description	Responsible Agencies	Other RA	Support Agencies	Other SA	1516	1617	1718	1819	1920
					Hazard	254	Inspect /maintain APZs as required.	Private		RFS		[1516]	[1617]	[1718]	[1819]	[1920]
					Reduction	394	Conduct mosaic pattern fuel management in LMZ/SFAZ	OEH;Other	DLALC	LGA;FRNSW; Private;RFS		[1516]	[1617]	[1718]	[1819]	[1920]
					Preparedness	393	Inspect/maintain/construct fire trail as required.	OEH		LGA;Private;RFS		[1516]	[1617]	[1718]	[1819]	[1920]
					Community Education	255	Implement community engagement strategy or plan	RFS		FRNSW		[1516]	[1617]	[1718]	[1819]	[1920]
	73	Yellow Rock - South	Human	Residential	Hazard	256	Inspect /maintain APZs as required.	Private		RFS		[1516]	[1617]	[1718]	[1819]	[1920]
	13	Division	Settlement	Residential	Reduction	395	Conduct mosaic pattern fuel management in LMZ/SFAZ	LGA;Other	DLALC	OEH;FRNSW; Private; RFS		[1516]	[1617]	[1718]	[1819]	[1920]
					Preparedness	257	Inspect/maintain/construct fire trail as required.	DPI		RFS		[1516]	[1617]	[1718]	[1819]	[1920]
					Community Education	258	Implement community engagement strategy or plan	RFS		LGA;FRNSW		[1516]	[1617]	[1718]	[1819]	[1920]
	74	Sun Valley Division	Human	Residential	Hazard	260	Inspect /maintain APZs as required.	Private		LGA		[1516]	[1617]	[1718]	[1819]	[1920]
40	74	Sull valley Division	Settlement	Residential	Reduction	396	Conduct mosaic pattern fuel management in LMZ/SFAZ	LGA		FRNSW; Private;RFS		[1516]	[1617]	[1718]	[1819]	[1920]
1B (Extreme)					Preparedness	259	Inspect/maintain/construct fire trail as required.	DPI		LGA;RFS		[1516]	[1617]	[1718]	[1819]	[1920]
. ,					Community Education	261	Implement community engagement strategy or plan	RFS		LGA;FRNSW		[1516]	[1617]	[1718]	[1819]	[1920]
	75	Warrimoo - North	Human	Residential	Hazard	263	Inspect /maintain APZs as required.	Private		LGA;RFS;DPI		[1516]	[1617]	[1718]	[1819]	[1920]
	75	Division	Settlement	Residential	Reduction	350	Conduct mosaic pattern fuel management in LMZ/SFAZ	DPI		LGA;FRNSW;RFS		[1516]	[1617]	[1718]	[1819]	[1920]
					Preparedness	262	Inspect/maintain/construct fire trail as required.	DPI		LGA;RFS		[1516]	[1617]	[1718]	[1819]	[1920]
					Community Education	264	Implement community engagement strategy or plan	RFS		TI CL;FRNSW		[1516]	[1617]	[1718]	[1819]	[1920]
	76	Warrimoo / Blaxland -	Human	Residential	Hazard	266	Inspect /maintain APZs as required.	Private		RFS;DPI		[1516]	[1617]	[1718]	[1819]	[1920]
	10	East Division	Settlement	residentia	Reduction	349	Conduct mosaic pattern fuel management in LMZ/SFAZ	LGA		FRNSW;RFS; DPI;Other	DLALC	[1516]	[1617]	[1718]	[1819]	[1920]
					Preparedness	265	Inspect/maintain/construct fire trail as required.	DPI		RFS;Other	DLALC	[1516]	[1617]	[1718]	[1819]	[1920]
					Community Education	267	Implement community engagement strategy or plan	RFS		LGA;OEH;FRNSW		[1516]	[1617]	[1718]	[1819]	[1920]
	77	Blaxland / Mount Riverview - Northwest	Human	Residential	Hazard	269	Inspect /maintain APZs as required.	Private		LGA;OEH;RFS		[1516]	[1617]	[1718]	[1819]	[1920]
	11	Division	Settlement	Residential	Reduction	347	Conduct mosaic pattern fuel management in LMZ/SFAZ	LGA		OEH;FRNSW;RFS ;DPI;Other	DLALC	[1516]	[1617]	[1718]	[1819]	[1920]
					Preparedness	268	Inspect/maintain/construct fire trail as required.	DPI		LGA;OEH;Private; RFS;Other	DLALC	[1516]	[1617]	[1718]	[1819]	[1920]
					Community Education	270	Implement community engagement strategy or plan	RFS		TI CL;LGA; FRNSW		[1516]	[1617]	[1718]	[1819]	[1920]
	78	Eastern Escarpment	Human	Residential	Hazard	272	Inspect /maintain APZs as required.	Private		LGA;RFS;DPI		[1516]	[1617]	[1718]	[1819]	[1920]
	10	Lastern Lacarpment	Settlement	residentia	Reduction	348	Conduct mosaic pattern fuel management in LMZ/SFAZ	LGA;Other	DLALC	FRNSW;RFS;DPI		[1516]	[1617]	[1718]	[1819]	[1920]
					Preparedness	271	Inspect/maintain/construct fire trail as required.	DPI		RFS;Other	DLALC	[1516]	[1617]	[1718]	[1819]	[1920]
					Community Education	273	Implement community engagement strategy or plan	RFS		LGA;OEH;FRNSW		[1516]	[1617]	[1718]	[1819]	[1920]
	79	Warrimoo / Blaxland -	Human	Residential	Hazard	275	Inspect /maintain APZs as required.	Private		LGA;RFS		[1516]	[1617]	[1718]	[1819]	[1920]
	79	West Division	Settlement	Residential	Reduction	346	Conduct mosaic pattern fuel management in LMZ/SFAZ	OEH		OEH;FRNSW;RFS		[1516]	[1617]	[1718]	[1819]	[1920]
					Preparedness	274	Inspect/maintain/construct fire trail as required.	OEH		LGA;RFS;Other	Endeavour Energy	[1516]	[1617]	[1718]	[1819]	[1920]
					Community Education	276	Implement community engagement strategy or plan	RFS		TI CL;LGA; OEH;FRNSW		[1516]	[1617]	[1718]	[1819]	[1920]
	80	Blaxland / Glenbrook - Southwest Outer	Human	Residential	Hazard	278	Inspect /maintain APZs as required.	Private		LGA;OEH;RFS; DPI		[1516]	[1617]	[1718]	[1819]	[1920]
		Division	Settlement	Residential	Reduction	345	Conduct mosaic pattern fuel management in LMZ/SFAZ	OEH		FRNSW;RFS;DPI; Other	DLALC	[1516]	[1617]	[1718]	[1819]	[1920]
					Preparedness	277	Inspect/maintain/construct fire trail as required.	OEH		RFS;DPI;Other	DLALC	[1516]	[1617]	[1718]	[1819]	[1920]
					Community Education	279	Implement community engagement strategy or plan	RFS		TI CL;LGA;OEH; FRNSW		[1516]	[1617]	[1718]	[1819]	[1920]
	81	Glenbrook - West Inner Division	Human Settlement	Residential	Hazard	281	Inspect /maintain APZs as required.	Private		LGA;RFS;DPI		[1516]	[1617]	[1718]	[1819]	[1920]
			Cottomont		Reduction	397	Conduct mosaic pattern fuel management in LMZ/SFAZ	OEH		LGA;FRNSW; Private; RFS		[1516]	[1617]	[1718]	[1819]	[1920]

Priority (Risk Rating)	Asset ID	Asset Name	Class	Subclass	Strategy	Treatment ID	Action Description	Responsible Agencies	Other RA Support Agencies	Other SA	1516	1617	1718	1819	1920
					Preparedness	280	Inspect/maintain/construct fire trail as required.	OEH	RFS		[1516]	[1617]	[1718]	[1819]	[1920]
					Community Education	282	Implement community engagement strategy or plan	RFS	LGA;FRNSW;DF	1	[1516]	[1617]	[1718]	[1819]	[1920]
		Glenbrook - East	Human	Desidential	Hazard	284	Inspect /maintain APZs as required.	Private	LGA;RFS;DPI		[1516]	[1617]	[1718]	[1819]	[1920]
	82	Division	Settlement	Residential	Reduction	398	Conduct mosaic pattern fuel management in LMZ/SFAZ	LGA	FRNSW; Private;RFS		[1516]	[1617]	[1718]	[1819]	[1920]
					Preparedness	283	Inspect/maintain/construct fire trail as required.	DPI	OEH;RFS		[1516]	[1617]	[1718]	[1819]	[1920]
					Community Education	285	Implement community engagement strategy or plan	RFS	TI CL;LGA; FRNSW		[1516]	[1617]	[1718]	[1819]	[1920]
	83	Lapstone	Human Settlement	Residential	Hazard	286	Inspect /maintain APZs as required.	Private	LGA;RFS;DPI		[1516]	[1617]	[1718]	[1819]	[1920]
					Reduction	399	Conduct mosaic pattern fuel management in LMZ/SFAZ	LGA	FRNSW; Private;RFS		[1516]	[1617]	[1718]	[1819]	[1920]
					Community Education	292	Implement community engagement strategy or plan	RFS	FRNSW		[1516]	[1617]	[1718]	[1819]	[1920]
	84	Lapstone Preschool	Human	Special Fire		293	Inspect /maintain APZs as required.	Private	RFS		[1516]	[1617]	[1718]	[1819]	[1920]
			Settlement	Protection	Hazard Reduction	402	Conduct mosaic pattern fuel management in LMZ/SFAZ	DPI	LGA;FRNSW;		[1516]	[1617]	[1718]	[1819]	[1920]
					Community	294	Implement community engagement strategy or	RFS	Private;RFS FRNSW		[1516]	[1617]	[1718]	[1819]	[1920]
1B		Lanatana Dahila	11	On a sint Fire	Education	296	plan Inspect /maintain APZs as required.	Private	LGA;RFS		[1516]	[1617]	[1718]	[1819]	[1920]
(Extreme)	85	Lapstone Public School	Human Settlement	Special Fire Protection	Hazard Reduction	403	Conduct mosaic pattern fuel management in	DPI	LGA;FRNSW;		[1516]	[1617]	[1718]	[1819]	[1920]
					Preparedness	295	LMZ/SFAZ Inspect/maintain/construct fire trail as required.	DPI	Private; RFS RFS		[1516]	[1617]	[1718]	[1819]	[1920]
					Community	298	Implement community engagement strategy or	RFS	OEH:FRNSW:DF	1	[1516]	[1617]	[1718]	[1819]	[1920]
	86	Glenbrook Pre School	Human	Special Fire	Education		plan Conduct mosaic pattern fuel management in								
	00	Clenbrook i te School	Settlement	Protection	Hazard Reduction	297	LMZ/SFAZ	DPI	OEH;FRNSW;RF	5	[1516]	[1617]	[1718]	[1819]	[1920]
					Community	299	Inspect /maintain APZs as required. Implement community engagement strategy or	Private	RFS		[1516]	[1617]	[1718]	[1819]	[1920]
			Human	Special Fire	Education	300	plan	RFS	FRNSW		[1516]	[1617]	[1718]	[1819]	[1920]
	87	Blaxland High School	Settlement	Protection	Hazard Reduction	301	Inspect /maintain APZs as required. Conduct mosaic pattern fuel management in	Private	RFS LGA;FRNSW;		[1516]	[1617]	[1718]	[1819]	[1920]
						404	LMZ/SFAZ	DPI	Private;RFS		[1516]	[1617]	[1718]	[1819]	[1920]
		Blaxland East	Human	Special Fire	Community Education	302	Implement community engagement strategy or plan	RFS	FRNSW		[1516]	[1617]	[1718]	[1819]	[1920]
	88	Primary School	Settlement	Protection	Hazard	303	Inspect /maintain APZs as required.	Private	RFS		[1516]	[1617]	[1718]	[1819]	[1920]
					Reduction	405	Conduct mosaic pattern fuel management in LMZ/SFAZ	LGA	FRNSW; Private;RFS		[1516]	[1617]	[1718]	[1819]	[1920]
					Community Education	305	Implement community engagement strategy or plan	RFS	LGA;FRNSW		[1516]	[1617]	[1718]	[1819]	[1920]
	89	Blaxland Primary School	Human Settlement	Special Fire Protection	Hazard	304	Conduct mosaic pattern fuel management in LMZ/SFAZ	RFS	LGA		[1516]	[1617]	[1718]	[1819]	[1920]
					Reduction	306	Inspect /maintain APZs as required.	Private	RFS		[1516]	[1617]	[1718]	[1819]	[1920]
					Community Education	325	Implement community engagement strategy or plan	RFS	FRNSW		[1516]	[1617]	[1718]	[1819]	[1920]
	90	Mount Riverview Primary School	Human Settlement	Special Fire Protection	Hazard	326	Inspect /maintain APZs as required.	Private	RFS		[1516]	[1617]	[1718]	[1819]	[1920]
		I finally concer	Cottionion	Trocodon	Reduction	406	Conduct mosaic pattern fuel management in LMZ/SFAZ	DPI	LGA;FRNSW; Private;RFS;Othe	r DLALC	[1516]	[1617]	[1718]	[1819]	[1920]
					Community	328	Implement community engagement strategy or	RFS	FRNSW		[1516]	[1617]	[1718]	[1819]	[1920]
		John W/veliffo	Human	Special Fire	Education	327	plan Conduct mosaic pattern fuel management in	DPI	LGA;FRNSW;RF	3	[1516]	[1617]	[1718]	[1819]	[1920]
	91	John Wycliffe Christian School	Settlement	Protection	Hazard Reduction	330	LMZ/SFAZ Inspect /maintain APZs as required.	Private	RFS		[1516]	[1617]	[1718]	[1819]	[1920]
					Preparedness	329	Inspect/maintain/construct fire trail as required.	DPI	LGA;RFS		[1516]	[1617]	[1718]	[1819]	[1920]
					Community	307	Implement community engagement strategy or	RFS	FRNSW		[1516]	[1617]	[1718]	[1819]	[1920]
	92	Greek Monastery	Human	Special Fire	Education	308	plan Inspect /maintain APZs as required.	Private	RFS		[1516]	[1617]	[1718]	[1819]	[1920]
			Settlement	Protection	Hazard Reduction	407	Conduct mosaic pattern fuel management in	Other	FRNSW;		[1516]	[1617]	[1718]	[1819]	[1920]
	00	Endeavour Nursing	Human	Special Fire	Community		LMZ/SFAZ Implement community engagement strategy or		Private;RFS						
	93	Home	Settlement	Protection	Education	309	plan	RFS	LGA;FRNSW		[1516]	[1617]	[1718]	[1819]	[1920]

Priority (Risk Rating)	Asset ID	Asset Name	Class	Subclass	Strategy	Treatment ID	Action Description	Responsible Agencies	Other RA	Support Agencies	Other SA	1516	1617	1718	1819	1920
					Hazard Reduction	310	Inspect /maintain APZs as required.	Private		RFS;Other	Principal Heathcare Finance Pty Limited	[1516]	[1617]	[1718]	[1819]	[1920]
						408	Conduct mosaic pattern fuel management in LMZ/SFAZ	LGA		FRNSW; Private;RFS		[1516]	[1617]	[1718]	[1819]	[1920]
					Community Education	331	Implement community engagement strategy or plan	RFS		FRNSW		[1516]	[1617]	[1718]	[1819]	[1920]
	94	Lyndhurst Retirement Village	Human Settlement	Special Fire Protection	Hazard	332	Inspect /maintain APZs as required.	Private		RFS		[1516]	[1617]	[1718]	[1819]	[1920]
					Reduction	409	Conduct mosaic pattern fuel management in LMZ/SFAZ	LGA		FRNSW; Private;RFS		[1516]	[1617]	[1718]	[1819]	[1920]
					Community Education	311	Implement community engagement strategy or plan	RFS		FRNSW		[1516]	[1617]	[1718]	[1819]	[1920]
	95	Buckland Village & Convalescent	Human Settlement	Special Fire Protection	Hazard	312	Inspect /maintain APZs as required.	Private		RFS		[1516]	[1617]	[1718]	[1819]	[1920]
		Hospital			Reduction	410	Conduct mosaic pattern fuel management in LMZ/SFAZ	LGA		FRNSW; Private:RFS		[1516]	[1617]	[1718]	[1819]	[1920]
					Community Education	334	Implement community engagement strategy or plan	RFS		FRNSW		[1516]	[1617]	[1718]	[1819]	[1920]
	96	Blue Mountains Grammar School-	Human Settlement	Special Fire Protection	Hazard	333	Conduct mosaic pattern fuel management in LMZ/SFAZ	LGA		RFS		[1516]	[1617]	[1718]	[1819]	[1920]
1B		Preparatory Campus	Cottionion	1 TOTOOLION	Reduction	335	Inspect /maintain APZs as required.	Private		RFS		[1516]	[1617]	[1718]	[1819]	[1920]
(Extreme)					Community Education	313	Implement community engagement strategy or plan	RFS		FRNSW		[1516]	[1617]	[1718]	[1819]	[1920]
	97	Blue Gum Lodge	Human Settlement	Special Fire Protection	Hazard	314	Inspect /maintain APZs as required.	Private		RFS		[1516]	[1617]	[1718]	[1819]	[1920]
			Contonic	Trotootion	Reduction	411	Conduct mosaic pattern fuel management in LMZ/SFAZ	LGA		FRNSW; Private:RFS		[1516]	[1617]	[1718]	[1819]	[1920]
					Community Education	336	Implement community engagement strategy or plan	RFS		FRNSW		[1516]	[1617]	[1718]	[1819]	[1920]
	98	Wentworth Falls Public School	Human Settlement	Special Fire Protection	Hazard	337	Inspect /maintain APZs as required.	Private		LGA;RFS		[1516]	[1617]	[1718]	[1819]	[1920]
			Octionent	Trotection	Reduction	412	Conduct mosaic pattern fuel management in LMZ/SFAZ	LGA		FRNSW; Private;RFS		[1516]	[1617]	[1718]	[1819]	[1920]
					Community Education	338	Implement community engagement strategy or plan	RFS		FRNSW		[1516]	[1617]	[1718]	[1819]	[1920]
	99	Blue Mountains District Memorial	Human Settlement	Special Fire Protection	Hazard	339	Inspect /maintain APZs as required.	Private		RFS		[1516]	[1617]	[1718]	[1819]	[1920]
		Hospital	Gettiement	TOLECION	Reduction	413	Conduct mosaic pattern fuel management in LMZ/SFAZ	RFS		FRNSW;Private		[1516]	[1617]	[1718]	[1819]	[1920]
					Community Education	318	Implement community engagement strategy or plan.	RFS		LGA;FRNSW		[1516]	[1617]	[1718]	[1819]	[1920]
	100	Blue Mountains Christian School	Human Settlement	Special Fire Protection	Hazard	317	Conduct mosaic pattern fuel management in LMZ/SFAZ	LGA		FRNSW;RFS		[1516]	[1617]	[1718]	[1819]	[1920]
		official concor	Contonic	Trotootion	Reduction	319	Inspect /maintain APZs as required.	Private		RFS		[1516]	[1617]	[1718]	[1819]	[1920]
					Community Education	321	Implement community engagement strategy or plan	RFS		LGA;FRNSW		[1516]	[1617]	[1718]	[1819]	[1920]
	101	Vipasana Meditation Centre	Human Settlement	Special Fire Protection	Hazard	320	Conduct mosaic pattern fuel management in LMZ/SFAZ	LGA		FRNSW;RFS		[1516]	[1617]	[1718]	[1819]	[1920]
		Contro	Contonic	1 TOLOGION	Reduction	322	Inspect /maintain APZs as required.	Private		RFS		[1516]	[1617]	[1718]	[1819]	
					Community Education	340	Implement community engagement strategy or plan	RFS		FRNSW		[1516]	[1617]	[1718]	[1819]	
	102	The Grange Barker College	Human Settlement	Special Fire Protection	Hazard	341	Inspect /maintain APZs as required.	Private		RFS		[1516]	[1617]	[1718]	[1819]	[1920]
		Conege	Octionent	Trotection	Reduction	414	Conduct mosaic pattern fuel management in LMZ/SFAZ	LGA		FRNSW; Private;RFS		[1516]	[1617]	[1718]	[1819]	[1920]
					Community Education	343	Implement community engagement strategy or	RFS		FRNSW		[1516]	[1617]	[1718]	[1819]	[1920]
	103	Eltham Park Youth Camp	Human Settlement	Special Fire Protection	Hazard	342	plan Conduct mosaic pattern fuel management in LMZ/SFAZ	LGA		FRNSW;RFS		[1516]	[1617]	[1718]	[1819]	
		Gamp	Comonioni		Reduction	344	LMZ/SFAZ Inspect /maintain APZs as required.	Private		RFS		[1516]	[1617]	[1718]	[1819]	
					Community Education	287	Implement community engagement strategy or plan	RFS		CA;OEH;FRNSW		[1516]	[1617]	[1718]	[1819]	
		Queen Victoria	Human		Hazard	289	Inspect /maintain APZs as required.	Private		RFS		[1516]	[1617]	[1718]	[1819]	
	104	Hospital Site	Settlement	Residential	Reduction	359	Conduct mosaic pattern fuel management in LMZ/SFAZ	OEH		Private;RFS		[1516]	[1617]	[1718]	[1819]	[1920]
					Preparedness	288	Inspect/maintain/construct fire trail as required.	OEH		CA;RFS		[1516]	[1617]	[1718]	[1819]	[1920]

Priority (Risk Rating)	Asset ID	Asset Name	Class	Subclass	Strategy	Treatment ID	Action Description	Responsible Agencies	Other RA	Support Agencies	Other SA	1516	1617	1718	1819	1920
					Community Education	2	Implement community engagement strategy or plan	RFS		TI CL;LGA; OEH;FRNSW		[1516]	[1617]	[1718]	[1819]	[1920]
	105	Katoomba Christian Convention Centre	Human Settlement	Special Fire Protection	Hazard	3	Inspect /maintain APZs as required.	OEH		LGA;RFS;Other	Endeavour Energy	[1516]	[1617]	[1718]	[1819]	[1920]
1B					Reduction	415	Conduct mosaic pattern fuel management in LMZ/SFAZ	LGA;OEH;FRNSW		Private;RFS		[1516]	[1617]	[1718]	[1819]	[1920]
(Extreme)					Community Education	323	Implement community engagement strategy or plan	RFS		FRNSW		[1516]	[1617]	[1718]	[1819]	[1920]
	106	Random House - Guides NSW	Human Settlement	Special Fire Protection	Hazard	324	Inspect /maintain APZs as required.	Private		RFS		[1516]	[1617]	[1718]	[1819]	[1920]
		Caldoo How	Collonion	1 Totobion	Reduction	416	Conduct mosaic pattern fuel management in LMZ/SFAZ	LGA		FRNSW; Private;RFS		[1516]	[1617]	[1718]	[1819]	[1920]
	0	Art	Cultural Heritage	Aboriginal Significance	Hazard Reduction	464	Undertake burning in LMZ/SFAZ	CA;LGA;OEH;RFS; DPI				[1516]	[1617]	[1718]	[1819]	[1920]
	0	Blackheath/Katoomba CA Office & Pump Stations	Economic	Infrastructure	Hazard Reduction	443	Inspect/maintain APZ's as required.	СА				[1516]	[1617]	[1718]	[1819]	[1920]
	0	Dragonfly	Environmental	Endangered	Hazard Reduction	459	Undertake burning in LMZ/SFAZ	CA;LGA;OEH;RFS; DPI				[1516]	[1617]	[1718]	[1819]	[1920]
	0	Electricity Lines-High Voltage 132kV	Economic	Infrastructure	Hazard Reduction	429	Inspect/maintain powerline easements	Other	Integral Energy			[1516]	[1617]	[1718]	[1819]	[1920]
	0	Endangered Ecological Communities	Environmental	Endangered	Hazard Reduction	463	Undertake burning in LMZ/SFAZ	CA;LGA;OEH;RFS; DPI				[1516]	[1617]	[1718]	[1819]	[1920]
	0	Frog	Environmental	Endangered	Hazard Reduction	457	Undertake burning in LMZ/SFAZ	CA;LGA;OEH;RFS; DPI				[1516]	[1617]	[1718]	[1819]	[1920]
	0	H-Scrub	Environmental	Endangered	Hazard Reduction	461	Undertake burning in LMZ/SFAZ	CA;LGA;OEH;RFS; DPI				[1516]	[1617]	[1718]	[1819]	[1920]
1C (Extreme)	0	Mount Tomah Communications Tower	Economic	Infrastructure	Hazard Reduction	3	Inspect /maintain APZs as required.	OEH		LGA;RFS;Other	Endeavour Energy	[1516]	[1617]	[1718]	[1819]	[1920]
	0	Narrow Neck Communications	Economic	Infrastructure	Hazard Reduction	3	Inspect /maintain APZs as required.	OEH		LGA;RFS;Other	Endeavour Energy	[1516]	[1617]	[1718]	[1819]	[1920]
		Tower	Economic	Initastructure	Preparedness	4	Inspect/maintain/construct fire trail as required.	OEH		Private;RFS		[1516]	[1617]	[1718]	[1819]	[1920]
	0	Orchid	Environmental	Vulnerable	Hazard Reduction	462	Undertake burning in LMZ/SFAZ	CA;LGA;OEH;RFS; DPI				[1516]	[1617]	[1718]	[1819]	[1920]
	0	Railway Line Corridors	Economic	Infrastructure	Hazard Reduction	437	Inspect/maintain railway corridors	RailCorp				[1516]	[1617]	[1718]	[1819]	[1920]
	0	Sedge	Environmental	Endangered	Hazard Reduction	460	Undertake burning in LMZ/SFAZ	CA;LGA;OEH;RFS; DPI				[1516]	[1617]	[1718]	[1819]	[1920]
	0	Skink	Environmental	Endangered	Hazard Reduction	458	Undertake burning in LMZ/SFAZ	CA;LGA;OEH;RFS; DPI				[1516]	[1617]	[1718]	[1819]	[1920]
					Community Education	423	Implement community engagement strategy or plan	RFS		LGA;OEH;FRNSW		[1516]	[1617]	[1718]	[1819]	[1920]
	107	Katoomba - South Division	Human Settlement	Residential	Hazard	422	Conduct mosaic pattern fuel management in LMZ/SFAZ	OEH		LGA;FRNSW;RFS		[1516]	[1617]	[1718]	[1819]	[1920]
					Reduction	424	Inspect /maintain APZs as required.	Private		LGA;RFS		[1516]	[1617]	[1718]	[1819]	[1920]
					Community Education	421	Implement community engagement strategy or plan	RFS		TI CL;LGA;OEH; FRNSW		[1516]	[1617]	[1718]	[1819]	[1920]
		linden) (illen e. O	Linear an		Hazard	420	Inspect /maintain APZs as required.	Private		LGA;OEH;RFS		[1516]	[1617]	[1718]	[1819]	[1920]
	108	Linden Village & Dispersed	Human Settlement	Residential	Reduction	445	Conduct mosaic pattern fuel management in LMZ/SFAZ	OEH		LGA;FRNSW; Private;RFS		[1516]	[1617]	[1718]	[1819]	[1920]
					Other	446	Implement NSL per 2011 report findings	OEH		CA;LGA;RFS		[1516]	[1617]	[1718]	[1819]	[1920]
					Preparedness Community	419	Inspect/maintain/construct fire trail as required. Implement community engagement strategy or	OEH		LGA;Private;RFS		[1516]	[1617]	[1718]	[1819]	[1920]
	109	Springwood Hospital	Human Settlement	Special Fire Protection	Education Hazard	425	plan	RFS		FRNSW		[1516]	[1617]	[1718]	[1819]	[1920]
			Gettientent		Reduction	426	Inspect /maintain APZs as required.	Private		RFS		[1516]	[1617]	[1718]	[1819]	[1920]
			Human	Special Fire	Community Education	427	Implement community engagement strategy or plan	RFS		FRNSW		[1516]	[1617]	[1718]	[1819]	[1920]
	110	Korowal School	Settlement	Protection	Hazard	428	Inspect /maintain APZs as required. Conduct mosaic pattern fuel management in	Private		RFS FRNSW;		[1516]	[1617]	[1718]	[1819]	[1920]
					Reduction	447	LMZ/SFAZ	LGA		Private;RFS		[1516]	[1617]	[1718]	[1819]	[1920]
	111	Electricity Sub-Station	Economic	Infrastructure	Hazard	430	Inspect /maintain APZs as required.	Other	Integral Energy	RFS		[1516]	[1617]	[1718]	[1819]	[1920]
		- Blackheath			Reduction	448	Conduct mosaic pattern fuel management in LMZ/SFAZ	LGA		FRNSW; Private;RFS		[1516]	[1617]	[1718]	[1819]	[1920]

112 Filtra 113 Electory 113 Electory 114 Ka 115 Electory 116 To 117 Electory 118 Nu 119 Wu 120 Ka 121 Bla	Katoomba Water iltration Plant / SCA Office ectricity Sub-Station - Wentworth Falls Katoomba Airfield lectricity Substation - Medlow Bath	Economic Economic Economic	Infrastructure Infrastructure Infrastructure	Hazard Reduction Hazard Reduction Hazard Reduction	431 449 432 450 434	Inspect /maintain APZs as required. Conduct mosaic pattern fuel management in LMZ/SFAZ Inspect /maintain APZs as required. Conduct mosaic pattern fuel management in LMZ/SFAZ	CA CA Other LGA	Integral Energy	FRNSW; Private;RFS		[1516] [1516]	[1617] [1617]	[1718]	[1819]	[1920]
1C 113 Electory 113 Electory 1 Ka 113 Electory 1 Ka 115 Electory 1 Ka 115 Electory 1 Ka 116 To 1 Ka 117 Electory 1 Ka 118 Nu 1 1 119 Wa 1 1 120 Ka 1 1	Office ectricity Sub-Station - Wentworth Falls Katoomba Airfield lectricity Substation	Economic	Infrastructure	Reduction Hazard Reduction Hazard	432 450	LMZ/SFAZ Inspect /maintain APZs as required. Conduct mosaic pattern fuel management in LMZ/SFAZ	Other		Private;RFS		[1516]	[1617]			
1C (Extreme) 113 - V 116 114 Ka 115 Electric 116 116 116 To 117 Electric 8 118 No 119 Wa 120 Ka 121 Bla	- Wentworth Falls Katoomba Airfield lectricity Substation			Reduction Hazard	450	Conduct mosaic pattern fuel management in LMZ/SFAZ							[1718]	[1819]	[1920]
1C (Extreme) 113 - V 116 114 Ka 115 Electric 116 116 116 To 117 Electric 8 118 No 119 Wa 120 Ka 121 Bla	- Wentworth Falls Katoomba Airfield lectricity Substation			Reduction Hazard		LMZ/SFAZ	LGA	57	RFS		[1516]	[1617]	[1718]	[1819]	[1920]
(Extreme) 114 Ka 115 Electric 116 To 117 Electric 118 Nu 119 Wu 120 Ka 121 Bla	lectricity Substation	Economic	Infrastructure		434				FRNSW; Private;RFS		[1516]	[1617]	[1718]	[1819]	[1920]
114 Ka 115 Electric 115 Control 116 To 117 Electric 117 Electric 118 Nu 119 Wu 120 Ka 121 Bla 122 Gove	lectricity Substation	Economic	Infrastructure	Reduction		Inspect /maintain APZs as required.	DPI		LGA;RFS;Other	Katoomba Airfield Pty Ltd.	[1516]	[1617]	[1718]	[1819]	[1920]
115 - 116 To 117 Elect 117 & I 118 N 119 W 120 Ka 121 Bla 122 Gove					451	Conduct mosaic pattern fuel management in LMZ/SFAZ	OEH		LGA;FRNSW; Private;RFS		[1516]	[1617]	[1718]	[1819]	[1920]
115 - 116 To 117 Elect 117 & I 118 N 119 W 120 Ka 121 Bla 122 Gove				Other	452	Implement NSL per 2011 report findings	OEH		LGA;RFS		[1516]	[1617]	[1718]	[1819]	[1920]
115 - 116 To 117 Elect 117 & I 118 N 119 W 120 Ka 121 Bla 122 Gove				Hazard	433	Inspect /maintain APZs as required.	Other	Integral Energy	RFS		[1516]	[1617]	[1718]	[1819]	[1920]
116 To 117 Election 117 & I 118 No 119 Wo 120 Ka 121 Bla 122 Gove		Economic	Infrastructure	Reduction	453	Conduct mosaic pattern fuel management in LMZ/SFAZ	OEH	Energy	LGA;FRNSW; Private;RFS		[1516]	[1617]	[1718]	[1819]	[1920]
116 To 117 Election 117 & I 118 N 119 W 120 Ka 121 Bla 122 Gove				Other	454	Implement NSL per 2011 report findings	OEH		LGA;RFS		[1516]	[1617]	[1718]	[1819]	[1920]
117 & I 117 & I 118 N 119 W 120 Ka 121 Bla 122 Gove	Communications Tower - Bodington Hill	Economic	Infrastructure	Hazard Reduction	435	Inspect /maintain APZs as required.	Other	Blue Mountains Broadcasters	RFS		[1516]	[1617]	[1718]	[1819]	[1920]
118 N 119 W 120 Ka 121 Bla 122 Gove	ectricity Sub-Station			Hazard	436	Inspect /maintain APZs as required.	RailCorp				[1516]	[1617]	[1718]	[1819]	[1920]
119 Wo 120 Ka 121 Bla 122 Gove	& Railway Depot - Lawson	Economic	Infrastructure	Reduction	455	Conduct mosaic pattern fuel management in LMZ/SFAZ	LGA		FRNSW;Private; RFS;Other	DLALC	[1516]	[1617]	[1718]	[1819]	[1920]
119 We 120 Ka 121 Bla 122 Gove	Norman Lindsay	Cultural	Other	Hazard	442	Inspect /maintain APZs as required.	Private		RFS		[1516]	[1617]	[1718]	[1819]	[1920]
119 120 Ka 121 Bla 122 Gove	Gallery	Heritage	_	Reduction	456	Conduct mosaic pattern fuel management in LMZ/SFAZ	OEH		FRNSW;Private; RFS		[1516]	[1617]	[1718]	[1819]	[1920]
120 121 Bla	Woodford Special Area	Economic	Drinking Water	Preparedness	439	Inspect/maintain/construct fire trail as required.	OEH		CA;RFS		[1516]	[1617]	[1718]	[1819]	[1920]
121 122 Gove	Katoomba Special Area	Economic	Drinking Water	Preparedness	440	Inspect/maintain/construct fire trail as required.	OEH		CA;RFS		[1516]	[1617]	[1718]	[1819]	[1920]
	Blackheath Special Area	Economic	Drinking Water	Preparedness	441	Inspect/maintain/construct fire trail as required.	OEH		CA;RFS		[1516]	[1617]	[1718]	[1819]	[1920]
ũ	ovetts Leap Lookout & Walking Tracks	Economic	Tourist and Recreation	Hazard Reduction	438	Inspect /maintain APZs as required.	OEH				[1516]	[1617]	[1718]	[1819]	[1920]
123 Ca	Cathedral Reserve	Economic	Tourist and	Hazard Reduction	3	Inspect /maintain APZs as required.	OEH		LGA;RFS;Other	Endeavour Energy	[1516]	[1617]	[1718]	[1819]	[1920]
120 04		Leonomic	Recreation	Ignition Management	444	Patrol reserve on extreme/catastrophic FDR days	LGA		RFS		[1516]	[1617]	[1718]	[1819]	[1920]
0	L-Scrub	Environmental	Endangered	Hazard Reduction	510	Undertake burning in LMZ/SFAZ	CA;LGA;OEH;RFS; DPI				[1516]	[1617]	[1718]	[1819]	[1920]
				Community Education	465	Implement community engagement strategy or plan	RFS		LGA;OEH		[1516]	[1617]	[1718]	[1819]	[1920]
				Hazard	467	Inspect /maintain APZs as required.	Private		RFS		[1516]	[1617]	[1718]	[1819]	[1920]
124 Mou	ount Wilson - South	Human Settlement	Residential	Reduction	494	Conduct mosaic pattern fuel management in LMZ/SFAZ	OEH		LGA;FRNSW; Private;RFS		[1516]	[1617]	[1718]	[1819]	[1920]
				Preparedness	466	Inspect/maintain/construct fire trail as required.	LGA		OEH;RFS		[1516]	[1617]	[1718]	[1819]	[1920]
				Property Planning	495	Conduct Community Protection Planning	RFS		LGA;OEH;Private		[1516]	[1617]	[1718]	[1819]	[1920]
2A (Very High)				Community Education	468	Implement community engagement strategy or plan	RFS		CA;LGA;OEH;FR NSW		[1516]	[1617]	[1718]	[1819]	[1920]
Ka	Katoomba - North	Human	Desidential	Hazard	470	Inspect /maintain APZs as required.	Private		LGA;RFS		[1516]	[1617]	[1718]	[1819]	[1920]
	Division Inner	Settlement	Residential	Reduction	496	Conduct mosaic pattern fuel management in LMZ/SFAZ	OEH		CA;LGA;FRNSW; Private;RFS		[1516]	[1617]	[1718]	[1819]	[1920]
				Preparedness	469	Inspect/maintain/construct fire trail as required.	OEH		CA,RFS		[1516]	[1617]	[1718]	[1819]	[1920]
100 C	Our Lady of the	Human	Special Fire	Hazard	471	Inspect /maintain APZs as required.	Private		RFS		[1516]	[1617]	[1718]	[1819]	[1920]
126 N	Nativity School	Settlement	Protection	Reduction	497	Conduct mosaic pattern fuel management in LMZ/SFAZ	LGA		FRNSW; Private;RFS		[1516]	[1617]	[1718]	[1819]	[1920]
127 Picr	Wentworth Falls	Economic	Tourist and Recreation	Hazard Reduction	486	Inspect /maintain APZs as required.	OEH				[1516]	[1617]	[1718]	[1819]	[1920]
128 CA	Vicnic Area/Lookout & Walking Tracks	Economic	Infrastructure	Hazard Reduction	477	Inspect /maintain APZs as required.	DPI				[1516]	[1617]	[1718]	[1819]	[1920]

Priority (Risk Rating)	Asset ID	Asset Name	Class	Subclass	Strategy	Treatment ID	Action Description	Responsible Agencies	Other RA	Support Agencies	Other SA	1516	1617	1718	1819	1920
		Communications			Hazard	478	Inspect /maintain APZs as required.	RailCorp				[1516]	[1617]	[1718]	[1819]	[1920]
	129	Tower - Explorers Tree Hill	Economic	Infrastructure	Reduction	502	Conduct mosaic pattern fuel management in LMZ/SFAZ	LGA		FRNSW;Private; RFS		[1516]	[1617]	[1718]	[1819]	[1920]
	100	Katoomba			Hazard	479	Inspect /maintain APZs as required.	LGA		RFS		[1516]	[1617]	[1718]	[1819]	[1920]
	130	Emergency Services Centre	Economic	Infrastructure	Reduction	503	Conduct mosaic pattern fuel management in LMZ/SFAZ	LGA		FRNSW;Private; RFS		[1516]	[1617]	[1718]	[1819]	[1920]
	131	CASA Tower - Kings Tableland	Economic	Infrastructure	Hazard Reduction	480	Inspect /maintain APZs as required.	Other	CASA / Wentworth Area Health Service	RFS		[1516]	[1617]	[1718]	[1819]	[1920]
						504	Conduct mosaic pattern fuel management in LMZ/SFAZ	OEH		FRNSW;Private; RFS		[1516]	[1617]	[1718]	[1819]	[1920]
	132	Electricity Substation	Economic	Infrastructure	Hazard	481	Inspect /maintain APZs as required.	Other	Integral Energy	RFS		[1516]	[1617]	[1718]	[1819]	[1920]
	132	- Springwood	Economic	milastructure	Reduction	505	Conduct mosaic pattern fuel management in LMZ/SFAZ	LGA		FRNSW;Private; RFS		[1516]	[1617]	[1718]	[1819]	[1920]
	133	Electricity Sub-Station	Economic	Infrastructure	Hazard	482	Inspect /maintain APZs as required.	Other	Integral Energy	RFS		[1516]	[1617]	[1718]	[1819]	[1920]
	155	- Blaxland	Economic	Initastructure	Reduction	506	Conduct mosaic pattern fuel management in LMZ/SFAZ	LGA		FRNSW;Private; RFS		[1516]	[1617]	[1718]	[1819]	[1920]
2A	134	RAAF Glenbrook	Economic	Infrastructure	Hazard	483	Conduct mosaic pattern fuel management in LMZ/SFAZ	Defence		LGA;RFS		[1516]	[1617]	[1718]	[1819]	[1920]
(Very High)		-			Reduction	484	Inspect /maintain APZs as required.	Defence		RFS		[1516]	[1617]	[1718]	[1819]	[1920]
	105				Hazard	473	Inspect /maintain APZs as required.	Private		RFS		[1516]	[1617]	[1718]	[1819]	[1920]
	135	Logan Brae Orchard	Economic	Commercial	Reduction	500	Conduct mosaic pattern fuel management in LMZ/SFAZ	LGA		FRNSW;Private; RFS		[1516]	[1617]	[1718]	[1819]	[1920]
	100	Hydro Majestic			Hazard	474	Inspect /maintain APZs as required.	Private		RFS		[1516]	[1617]	[1718]	[1819]	[1920]
	136	Complex	Economic	Commercial	Reduction	501	Conduct mosaic pattern fuel management in LMZ/SFAZ	LGA		FRNSW;Private; RFS		[1516]	[1617]	[1718]	[1819]	[1920]
	137	Scenic World Complex & Walking	Economic	Commercial	Hazard	475	Conduct mosaic pattern fuel management in LMZ/SFAZ	OEH		FRNSW;RFS		[1516]	[1617]	[1718]	[1819]	[1920]
		Tracks			Reduction	476	Inspect /maintain APZs as required.	Private		LGA;RFS		[1516]	[1617]	[1718]	[1819]	[1920]
	138	Echo Point/Three Sisters & Walking	Economic	Tourist and	Hazard	487	Conduct fuel management works in LMZ/SFAZ	OEH		FRNSW;RFS		[1516]	[1617]	[1718]	[1819]	[1920]
	100	Tracks	Loononillo	Recreation	Reduction	488	Inspect /maintain APZs as required.	OEH		LGA		[1516]	[1617]	[1718]	[1819]	[1920]
	100	Conservation Hut &	Francis	Commencial	Hazard	472	Inspect /maintain APZs as required.	OEH		RFS		[1516]	[1617]	[1718]	[1819]	[1920]
	139	Walking Tracks	Economic	Commercial	Reduction	499	Conduct mosaic pattern fuel management in LMZ/SFAZ	OEH		FRNSW;Private; RFS		[1516]	[1617]	[1718]	[1819]	[1920]
	140	Wentworth Falls School of Arts	Cultural Heritage	Other	Hazard Reduction	491	Inspect /maintain APZs as required.	LGA				[1516]	[1617]	[1718]	[1819]	[1920]
		Electricity Sub-Station			Hazard	485	Inspect /maintain APZs as required.	Other	Integral Energy	RFS		[1516]	[1617]	[1718]	[1819]	[1920]
	141	Faulconbridge	Economic	Infrastructure	Reduction	507	Conduct mosaic pattern fuel management in LMZ/SFAZ	Other	Origin Energy	FRNSW;Private; RFS		[1516]	[1617]	[1718]	[1819]	[1920]
	142	Kedumba Slab Hut	Cultural Heritage	Non Indigenous	Hazard Reduction	490	Inspect /maintain APZs as required.	OEH				[1516]	[1617]	[1718]	[1819]	[1920]
	143	Warragamba Special Area	Economic	Drinking Water	Preparedness	489	Inspect/maintain/construct fire trail as required.	OEH		CA;RFS		[1516]	[1617]	[1718]	[1819]	[1920]
	144	Cox River Monitoring Site (E083) & Camp	Economic	Infrastructure	Hazard Reduction	492	Inspect/maintain APZ's as required	CA				[1516]	[1617]	[1718]	[1819]	[1920]
	145	Kedumba Crossing Monitoring Site (E157)	Economic	Infrastructure	Hazard Reduction	493	Inspect/maintain APZ's as required.	CA				[1516]	[1617]	[1718]	[1819]	[1920]
	146	Mount Victoria Public School	Human Settlement	Special Fire Protection	Hazard Reduction	498	Inspect /maintain APZs as required.	Private		RFS		[1516]	[1617]	[1718]	[1819]	[1920]
	147	Springwood Aged	Human	Special Fire	Community Education	509	Implement community engagement strategy or plan	RFS		FRNSW		[1516]	[1617]	[1718]	[1819]	[1920]
	1-11	Care Facility	Settlement	Protection	Hazard Reduction	508	Inspect /maintain APZs as required.	Private		RFS		[1516]	[1617]	[1718]	[1819]	[1920]
		Aboriginal Place-			Community Education	519	Undertake targeted community engagement activities	LGA		OEH;RFS;DPI		[1516]	[1617]	[1718]	[1819]	[1920]
	148	Upper Kedumba	Cultural Heritage	Aboriginal Significance	Hazard	511	Undertake burning in LMZ/SFAZ	LGA		OEH;RFS;DPI		[1516]	[1617]	[1718]	[1819]	[1920]
		River Valley			Reduction	515	Inspect and maintain fire breaks as required.	LGA		OEH;RFS;DPI		[1516]	[1617]	[1718]	[1819]	[1920]

Priority (Risk Rating)	Asset ID	Asset Name	Class	Subclass	Strategy	Treatment ID	Action Description	Responsible Agencies	Other RA	Support Agencies	Other SA 1516	1617	1718	1819	1920
					Community Education	520	Undertake targeted community engagement activities	OEH		LGA;RFS;DPI	[1516	[1617]	[1718]	[1819]	[1920]
2A	149	Aboriginal Place- Three Sisters	Cultural Heritage	Aboriginal Significance	Hazard	512	Undertake burning in LMZ/SFAZ	OEH		LGA;RFS;DPI	[1516	[1617]	[1718]	[1819]	[1920]
(Very High)			0	0	Reduction	516	Inspect and maintain fire breaks as required.	OEH		LGA;RFS;DPI	[1516	[1617]	[1718]	[1819]	[1920]
					Community Education	521	Undertake targeted community engagement activities	OEH		LGA;RFS;DPI	[1516	[1617]	[1718]	[1819]	[1920]
	150	Aboriginal Place- Kings Tableland	Cultural Heritage	Aboriginal Significance	Hazard	513	Undertake burning in LMZ/SFAZ	OEH		LGA;RFS;DPI	[1516	[1617]	[1718]	[1819]	[1920]
					Reduction	517	Inspect and maintain fire breaks as required.	OEH		LGA;RFS;DPI	[1516	[1617]	[1718]	[1819]	[1920]
					Community Education	522	Undertake targeted community engagement activities	OEH		LGA;RFS;DPI	[1516	[1617]	[1718]	[1819]	[1920]
	151	Aboriginal Place-Nye Gnorang	Cultural Heritage	Aboriginal Significance	Hazard	514	Undertake burning in LMZ/SFAZ	OEH		LGA;RFS;DPI	[1516	[1617]	[1718]	[1819]	[1920]
					Reduction	518	Inspect and maintain fire breaks as required.	OEH		LGA;RFS;DPI	[1516	[1617]	[1718]	[1819]	[1920]
	0	Artefact	Cultural Heritage	Aboriginal Significance	Hazard Reduction	575	Undertake burning in LMZ/SFAZ	CA;LGA;OEH;RFS; DPI			[1516	[1617]	[1718]	[1819]	[1920]
	0	Deposit	Cultural Heritage	Aboriginal Significance	Hazard Reduction	573	Undertake burning in LMZ/SFAZ	CA;LGA;OEH;RFS; DPI			[1516	[1617]	[1718]	[1819]	[1920]
	0	Quarry	Cultural Heritage	Aboriginal Significance	Hazard Reduction	574	Undertake burning in LMZ/SFAZ	CA;LGA;OEH;RFS; DPI			[1516	[1617]	[1718]	[1819]	[1920]
			Human	Special Fire	Hazard	523	Inspect /maintain APZs as required.	Private		RFS	[1516	[1617]	[1718]	[1819]	[1920]
	152	Leura Public School	Settlement	Protection	Reduction	554	Conduct mosaic pattern fuel management in LMZ/SFAZ	LGA		FRNSW;Private; RFS	[1516	[1617]	[1718]	[1819]	[1920]
		Rhododendron		Tourist and	Hazard	546	Inspect /maintain APZs as required.	LGA		14.0	[1516	[1617]	[1718]	[1819]	[1920]
	153	Gardens	Economic	Recreation	Reduction	570	Conduct mosaic pattern fuel management in LMZ/SFAZ	LGA		FRNSW;Private; RFS	[1516	[1617]	[1718]	[1819]	[1920]
					Hazard	545	Inspect /maintain APZs as required.	OEH		14.0	[1516	[1617]	[1718]	[1819]	[1920]
	154	NPWS Blackheath	Economic	Tourist and Recreation	Reduction	568	Conduct mosaic pattern fuel management in LMZ/SFAZ	OEH		LGA;FRNSW; Private;RFS	[1516	[1617]	[1718]	[1819]	[1920]
				Recreation	Other	569	Implement NSL per 2011 report findings	OEH		RFS	[1516	[1617]	[1718]	[1819]	[1920]
2C (Very High)	155	Leura Rifle Range	Economic	Tourist and Recreation	Hazard Reduction	547	Inspect /maintain APZs as required.	LGA			[1516	[1617]	[1718]	[1819]	[1920]
	156	Leura Pistol Club	Economic	Tourist and Recreation	Hazard Reduction	548	Inspect /maintain APZs as required.	LGA			[1516	[1617]	[1718]	[1819]	[1920]
	157	Wentworth Falls Golf Course	Economic	Tourist and Recreation	Hazard Reduction	544	Inspect /maintain APZs as required.	Other	Wentworth Falls Country Club Limited	RFS	[1516	[1617]	[1718]	[1819]	[1920]
	158	Lawson Pool	Economic	Tourist and Recreation	Hazard Reduction	539	Inspect /maintain APZs as required.	LGA			[1516	[1617]	[1718]	[1819]	[1920]
	159	Bulls Camp	Economic	Tourist and Recreation	Hazard Reduction	540	Inspect /maintain APZs as required.	LGA			[1516	[1617]	[1718]	[1819]	[1920]
	160	Tom Hunter Park	Economic	Tourist and Recreation	Hazard Reduction	541	Conduct mosaic pattern fuel management in LMZ/SFAZ	LGA		FRNSW;RFS	[1516	[1617]	[1718]	[1819]	[1920]
	161	Lomatia Park	Economic	Tourist and	Hazard	542	Inspect /maintain APZs as required.	LGA			[1516	[1617]	[1718]	[1819]	[1920]
	162	Summerhayes Park	Economic	Recreation Tourist and	Reduction Hazard	543	Inspect /maintain APZs as required.	LGA			[1516		[1718]	[1819]	[1920]
				Recreation	Reduction	534	Inspect /maintain APZs as required.	RMS		RFS	[1516		[1718]	[1819]	[1920]
	163	Mt Boyce Vehicle Checking Station	Economic	Infrastructure	Hazard Reduction	563	Conduct mosaic pattern fuel management in LMZ/SFAZ	LGA		FRNSW;Private;	[1516		[1718]	[1819]	[1920]
		Katoomba Waste				535	LMZ/SFAZ Inspect /maintain APZs as required.	LGA		RFS	[1516		[1718]	[1819]	[1920]
	164	Management Facility / BMCC Depot	Economic	Infrastructure	Hazard Reduction	564	Conduct mosaic pattern fuel management in	LGA		FRNSW;Private;	[1516		[1718]	[1819]	[1920]
	165	Water Tower - Leura	Economic	Infrastructure	Hazard	536	LMZ/SFAZ	Other	Sydney Water Corporation	RFS	[1516		[1718]	[1819]	[1920]
		Mater Tower - Louid	Loonomic		Reduction	565	Conduct mosaic pattern fuel management in LMZ/SFAZ	LGA		FRNSW;Private ;RFS	[1516	[1617]	[1718]	[1819]	[1920]
	166	Water Tower -	Economic	Infrastructure	Hazard	537	Inspect /maintain APZs as required.	Other	Sydney Water Corporation	RFS	[1516	[1617]	[1718]	[1819]	[1920]
		Wentworth Falls			Reduction	566	Conduct mosaic pattern fuel management in LMZ/SFAZ	LGA		FRNSW;Private; RFS	[1516	[1617]	[1718]	[1819]	[1920]

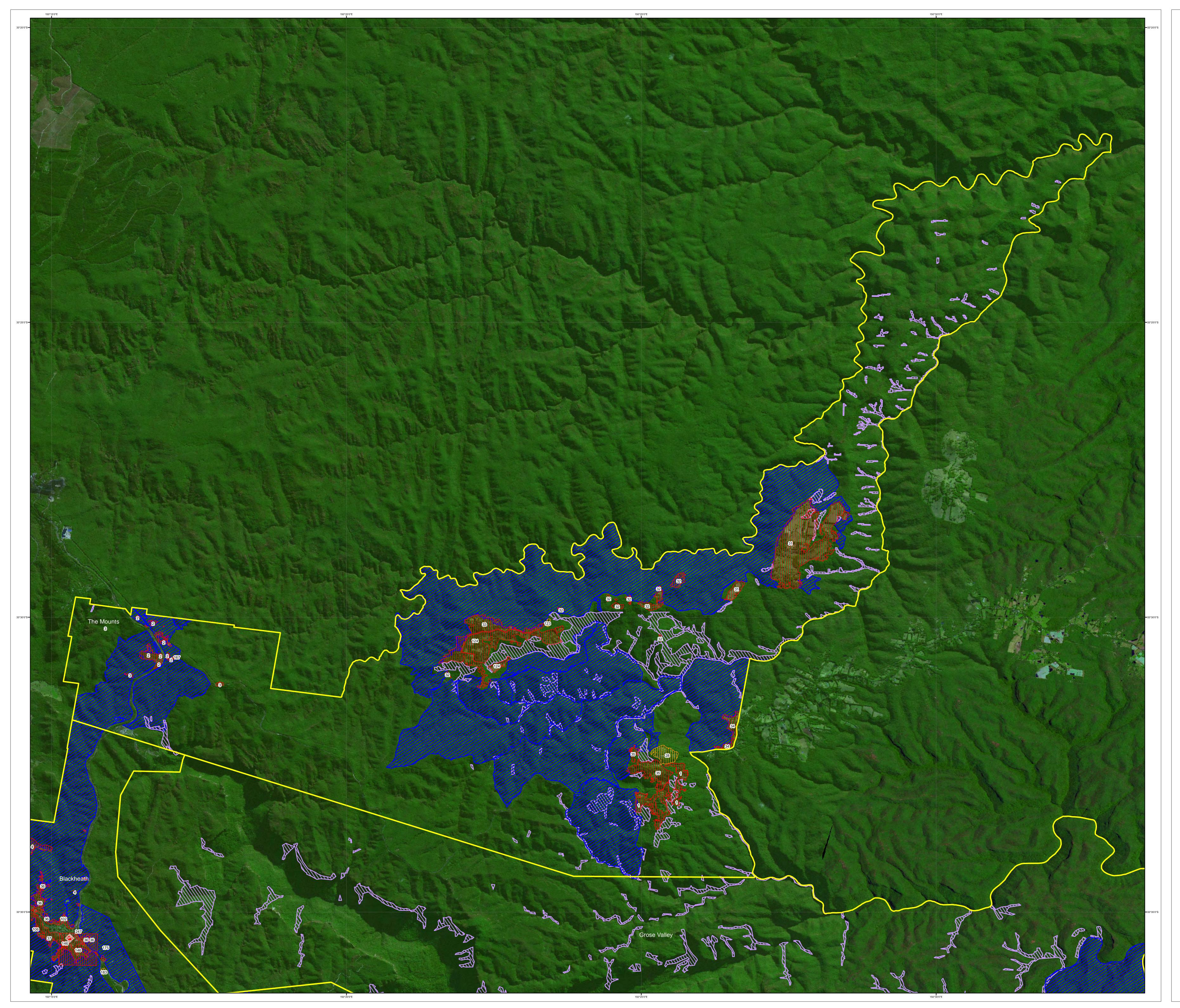
Priority (Risk Rating)	Asset ID	Asset Name	Class	Subclass	Strategy	Treatment ID	Action Description	Responsible Agencies	Other RA	Support Agencies	Other SA	1516	1617	1718	1819	1920	
	407	Bell Vehicle Checking	_ .		Hazard	538	Inspect /maintain APZs as required.	RMS				[1516]	[1617]	[1718]	[1819]	[1920]	
	167	Station	Economic	Infrastructure	Reduction	567	Conduct mosaic pattern fuel management in LMZ/SFAZ	OEH		LGA;FRNSW; Private;RFS		[1516]	[1617]	[1718]	[1819]	[1920]	
					Hazard	525	Inspect /maintain APZs as required.	Private		RFS		[1516]	[1617]	[1718]	[1819]	[1920]	
	168	Mt Boyce Nursery	Economic	Commercial	Reduction	556	Conduct mosaic pattern fuel management in LMZ/SFAZ	LGA		FRNSW;Private ;RFS		[1516]	[1617]	[1718]	[1819]	[1920]	
	100	Wit Doyoo Huisory	Loononnio	Commercial	Other	557	Implement NSL per 2011 report findings	LGA		RFS		[1516]	[1617]	[1718]	[1819]	[1920]	
					Preparedness	526	Inspect/maintain/construct fire trail as required.	LGA		RFS		[1516]	[1617]	[1718]	[1819]	[1920]	
	100	Industrial Area -	Feenemie	Commencial	Hazard	527	Inspect /maintain APZs as required.	Private		RFS		[1516]	[1617]	[1718]	[1819]	[1920]	
	169	Katoomba North	Economic	Commercial	Reduction	558	Conduct mosaic pattern fuel management in LMZ/SFAZ	LGA		FRNSW;Private; RFS		[1516]	[1617]	[1718]	[1819]	[1920]	
	170	Planet Ark Park	Economia	Commercial	Hazard	528	Inspect /maintain APZs as required.	Private		RFS		[1516]	[1617]	[1718]	[1819]	[1920]	
2C (Very High)	170	FIGHELAIK FAIK	Economic	Commercial	Reduction	559	Conduct mosaic pattern fuel management in LMZ/SFAZ	OEH		LGA;FRNSW; Private;RFS		[1516]	[1617]	[1718]	[1819]	[1920]	
	171	Conference Centre -	Economic	Commercial	Hazard	524	Inspect /maintain APZs as required.	Private		RFS		[1516]	[1617]	[1718]	[1819]	[1920]	
	17.1	Wentworth Falls	Economic	Commercial	Reduction	555	Conduct mosaic pattern fuel management in LMZ/SFAZ	OEH		LGA;FRNSW; Private;RFS		[1516]	[1617]	[1718]	[1819]	[1920]	
					Hazard	529	Conduct mosaic pattern fuel management in LMZ/SFAZ	OEH		LGA;FRNSW; Private;RFS		[1516]	[1617]	[1718]	[1819]	[1920]	
	172	Bunjaree Earth Cottages	Economic	Commercial	Reduction	531	Inspect /maintain APZs as required.	Private		RFS		[1516]	[1617]	[1718]	[1819]	[1920]	
		Ĵ			Preparedness	530	Inspect/maintain/construct fire trail as required.	LGA		OEH;RFS		[1516]	[1617]	[1718]	[1819]	[1920]	
	173				Hazard	532	Inspect /maintain APZs as required.	Private		RFS		[1516]	[1617]	[1718]	[1819]	[1920]	
	173	Bunjaree Earth CottagesEconomic $L_{eduction}$ $L_{eduction}$ 529 $Conduct mosaic pattern fuel management inLMZ/SFAZOEHLGA/FRNSW;Private;RFS(1516)(1617)Bunjaree EarthCottagesEconomicCommercialReduction529Conduct mosaic pattern fuel management inLMZ/SFAZOEHRFS(1516)(1617)The Fruit HouseEconomicCommercialReduction530Inspect/maintain/construct fire trail as required.LGAOEHRFS(1516)(1617)The Fruit HouseEconomicCommercialReduction530Inspect/maintain/Construct fire trail as required.PrivateRFS(1516)(1617)The Fruit HouseEconomicCommercialReduction530Inspect/maintain/APZs as required.PrivateRFS(1516)(1617)Potted ColourNurseryEconomicCommercialReduction560Conduct mosaic pattern fuel management inLMZ/SFAZOEHFRNSW; Private;RFS(1516)(1617)Potted ColourNurseryEconomicCommercialReduction561Conduct mosaic pattern fuel management inLMZ/SFAZOEHFRNSW; Private;RFSDLALC(1516)(1617)Cemetery - MountVictoriaCulturalNonHazard560Conduct mosaic pattern fuel management inLMZ/SFAZOEHFRNSW; Private;RFS; OtherDLALC(1516)(1617)Cemeter$	[1617]	[1718]	[1819]	[1920]											
					Hazard	533	•	Private				[1516]	[1617]	[1718]	[1819]	[1920]	
	174		Economic	conomic Commercial	Commercial	Reduction	561		OEH			DLALC	[1516]	[1617]	[1718]	[1819]	[1920]
					-	562	Implement NSL per 2011 report findings	RFS				[1516]	[1617]	[1718]	[1819]	[1920]	
	175	5		Indigenous	Reduction	549	Inspect /maintain APZs as required.	LGA				[1516]	[1617]	[1718]	[1819]	[1920]	
	176	Cemetery - Blackheath	Cultural Heritage	Non Indigenous	Hazard Reduction	550	Inspect /maintain APZs as required.	LGA				[1516]	[1617]	[1718]	[1819]	[1920]	
	177	Cemetery - Katoomba	Cultural Heritage	Non Indigenous	Hazard Reduction	551	Inspect /maintain APZs as required.	LGA				[1516]	[1617]	[1718]	[1819]	[1920]	
	178	Cemetery - Springwood	Cultural Heritage	Non Indigenous	Hazard Reduction	552	Inspect /maintain APZs as required.	LGA				[1516]	[1617]	[1718]	[1819]	[1920]	
	179	Blue Gum Forest	Cultural Heritage	Non Indigenous	Ignition Management	553	Manage access to potential ignition sources	OEH				[1516]	[1617]	[1718]	[1819]	[1920]	
		Jemby Rinjah Eco		Tourist and	Hazard	3	Inspect /maintain APZs as required.	OEH		LGA;RFS;Other	Endeavour Energy	[1516]	[1617]	[1718]	[1819]	[1920]	
	180	Lodges	Economic	Recreation	Reduction	571	Conduct mosaic pattern fuel management in LMZ/SFAZ	OEH		LGA;FRNSW; Private;RFS	Lifergy	[1516]	[1617]	[1718]	[1819]	[1920]	
				Tourist and	Hazard	3	Inspect /maintain APZs as required.	OEH		LGA;RFS;Other	Endeavour Energy	[1516]	[1617]	[1718]	[1819]	[1920]	
	181	Camp Fletcher	Economic	Recreation	Reduction	572	Conduct mosaic pattern fuel management in LMZ/SFAZ	DPI		LGA;FRNSW; Private;RFS	Liioigy	[1516]	[1617]	[1718]	[1819]	[1920]	
	182	Megalong Valley - Rural Residential	Human	Residential	Hazard Reduction	576	Conduct mosaic pattern fuel management in LMZ/SFAZ	LGA		RFS		[1516]	[1617]	[1718]	[1819]	[1920]	
	102	Cleared	Settlement	Residential	Preparedness	577	Inspect/maintain/construct fire trail as required.	OEH		LGA;RFS;DPI		[1516]	[1617]	[1718]	[1819]	[1920]	
	183	Browntown Oval	Economic	Tourist and Recreation													
3A (High)	184	Blackheath Memorial Park & Swimming Pools	Economic	Tourist and Recreation													
	185	Katoomba Falls Reserve	Economic	Tourist and Recreation													
	186	Katoomba Aquatic Centre	Economic	Tourist and Recreation													
	187	Lilianfels Park	Economic	Tourist and Recreation													
	188	Leura Cascades	Economic	Tourist and Recreation													

Priority (Risk Rating)	Asset ID	Asset Name	Class	Subclass	Strategy	Treatment ID	Action Description	Responsible Agencies	Other RA	Support Agencies	Other SA	1516	1617	1718	1819	1920
	189	Leura Sports Ground	Economic	Tourist and Recreation												
	190	Gordon Falls Reserve	Economic	Tourist and Recreation												
	191	Wilson Park	Economic	Tourist and Recreation												
	192	Murray Park	Economic	Tourist and Recreation												
	193	South Lawson Park	Economic	Tourist and Recreation												
	194	Lawson Golf Course Site	Economic	Tourist and Recreation												
	195	Gloria Park	Economic	Tourist and Recreation												
	196	Springwood Aquatic Centre	Economic	Tourist and Recreation												
	197	The Corridor of Oaks	Economic	Tourist and Recreation												
	198	Springwood Scout Hall	Economic	Tourist and Recreation												
	199	Warrimoo Oval	Economic	Tourist and Recreation												
3A (High)	200	St Johns Oval	Economic	Tourist and Recreation												
	201	Glenbrook Pool	Economic	Tourist and Recreation												
	202	NPWS Glenbrook	Economic	Tourist and Recreation												
	203	Lapstone Oval	Economic	Tourist and Recreation												
	204	Lapstone Scout Hall	Economic	Tourist and Recreation												
	205	Glenbrook Native Plant Reserve	Economic	Tourist and Recreation												
	206	Knapsack Park	Economic	Tourist and Recreation												
	207	State Emergency Service Base / Alt EOC	Economic	Infrastructure												
	208	Council Depot - Springwood	Economic	Infrastructure												
	209	Winmalee Sewage Treatment Plant	Economic	Infrastructure												
	210	Katoomba Caravan Park	Economic	Commercial												
	211	Katoomba Falls Kiosk	Economic	Commercial												
	212	The Pavilion	Economic	Commercial												
	213	Solitary Restaurant	Economic	Commercial												
	214	Shopping Centre - Katoomba	Economic	Commercial												
	215	Industrial Area - Katoomba South	Economic	Commercial												
	216	Ex Korowal School Site	Economic	Commercial												
	217	Fairmont Resort and Golf Course	Economic	Commercial												
	218	Service Station - Wentworth Falls	Economic	Commercial												
	219	Shopping Centre - Wentworth Falls	Economic	Commercial												
	220	Rest Easy Motel	Economic	Commercial												
	221	Longview Nursery	Economic	Commercial												
	222	Industrial Area - Lawson West	Economic	Commercial												
	223	Industrial Area - Lawson	Economic	Commercial												

Priority (Risk Rating)	Asset ID	Asset Name	Class	Subclass	Strategy	Treatment ID	Action Description	Responsible Agencies	Other RA	Support Agencies	Other SA	1516	1617	1718	1819	1920
	224	Shopping Centre - Coomassie (Faulconbridge)	Economic	Commercial												
	225	Shopping Centre - Springwood	Economic	Commercial												
	226	Industrial Area - Springwood	Economic	Commercial												
	227	Industrial Area - Valley Heights	Economic	Commercial												
3A (High)	228	Sonters Nursery	Economic	Commercial												
	229	Mushroom Farm - Yellow Rock	Economic	Commercial												
	230	Industrial Area - Blaxland	Economic	Commercial												
	231	Mushroom Farm - Glenbrook	Economic	Commercial												
	232	Cemetery - Wentworth Falls	Cultural Heritage	Non Indigenous												
	233	Cemetery - Lawson	Cultural Heritage	Non Indigenous												
	234	Megalong Reserve	Economic	Tourist and Recreation												
	235	Springwood Tennis Courts	Economic	Tourist and Recreation												
		Courts		Recreation	Community Education	580	Undertake targeted community engagement activities	OEH		LGA;RFS;DPI		[1516]	[1617]	[1718]	[1819]	[1920]
	236	Aboriginal Place-Red Hands Cave	Cultural Heritage	Aboriginal Significance	Hazard	578	Undertake burning in LMZ/SFAZ	OEH		LGA;RFS;DPI		[1516]	[1617]	[1718]	[1819]	[1920]
					Reduction	579	Inspect and maintain fire breaks as required.	OEH		LGA;RFS;DPI		[1516]	[1617]	[1718]	[1819]	[1920]
3D (High)	237	Faulconbridge Quarry	Economic	Commercial												
	238	Yellow Rock Quarry Faulconbridge	Economic	Commercial												
	0	Communications Tower	Economic	Infrastructure												
	239	Blackheath Golf Course	Economic	Tourist and Recreation												
	240	Springwood Golf Course	Economic	Tourist and Recreation												
	241	Blackheath Caravan Park	Economic	Commercial												
	242	Leura Crematorium	Economic	Commercial												
	243	Lawson Bowling Club	Economic	Commercial												·
	244	Shopping Centre - Faulconbridge	Economic	Commercial												
4 (Medium)	245	Mountain Blue Cafe Shopping Centre -	Economic	Commercial												
	246	Winmalee	Economic Human	Commercial												
	247	NSP-Imperial Hotel	Settlement	Other	Other	581	Maintain in accordance with RFS Guidelines	RFS		Private		[1516]	[1617]	[1718]	[1819]	[1920]
	248	NSP-Christ Church Anglican Hall (Adjacent Springwood Anglican Church)	Human Settlement	Other	Other	582	Maintain in accordance with RFS Guidelines	RFS		Private		[1516]	[1617]	[1718]	[1819]	[1920]
	249	NSP-Springwood Country Club	Human Settlement	Other	Other	583	Maintain in accordance with RFS Guidelines	RFS		LGA		[1516]	[1617]	[1718]	[1819]	[1920]
	250	NSP-Oasis Nursery Canteen Building	Human Settlement	Other	Other	584	Maintain in accordance with RFS Guidelines	RFS		Private		[1516]	[1617]	[1718]	[1819]	[1920]
	251	NSP-Blue Mountains City Church	Human Settlement	Other	Other	585	Maintain in accordance with RFS Guidelines	RFS		Private		[1516]	[1617]	[1718]	[1819]	[1920]
	252	NSP-Blaxland Uniting Church	Human Settlement	Other	Other	586	Maintain in accordance with RFS Guidelines	RFS		Private		[1516]	[1617]	[1718]	[1819]	[1920]
NA (Low)	253	Peter Carroll Field	Economic	Tourist and Recreation								1	1			
	254	Sun Valley Reserve	Economic	Tourist and Recreation												

Priority (Risk Rating)	Asset ID	Asset Name	Class	Subclass	Strategy	Treatment ID	Action Description	Responsible Agencies	Other RA	Support Agencies	Other SA	1516	1617	1718	1819	1920
	255	Water Tower - Katoomba	Economic	Infrastructure												
	256	Blaxland Waste Management Facility	Economic	Infrastructure												
	257	Alpine Motor Inn & Burmah Service Station	Economic	Commercial												
	258	Shopping Centre - Leura	Economic	Commercial												
	259	Shopping Centre - Hazelbrook	Economic	Commercial												
	260	Shopping Centre - Blaxland	Economic	Commercial												
	261	Shopping Centre - East Blaxland	Economic	Commercial												
	262	NSP-Blackheath Oval	Human Settlement	Other	Other	587	Maintain in accordance with RFS Guidelines	LGA		RFS		[1516]	[1617]	[1718]	[1819]	[1920]
	263	NSP-Megalong Tea Rooms Car Park	Human Settlement	Other	Other	588	Maintain in accordance with RFS Guidelines	Private		RFS		[1516]	[1617]	[1718]	[1819]	[1920]
	264	NSP-Melrose Park	Human Settlement	Other	Other	589	Maintain in accordance with RFS Guidelines	LGA		RFS		[1516]	[1617]	[1718]	[1819]	[1920]
	265	NSP-Council Chambers and Car Park	Human Settlement	Other	Other	590	Maintain in accordance with RFS Guidelines	LGA		RFS		[1516]	[1617]	[1718]	[1819]	[1920]
	266	NSP-Pioneer Place Car Park	Human Settlement	Other	Other	591	Maintain in accordance with RFS Guidelines	LGA		RFS		[1516]	[1617]	[1718]	[1819]	[1920]
	267	NSP-Katoomba Public School	Human Settlement	Other	Other	592	Maintain in accordance with RFS Guidelines	Other	Department of Education	RFS		[1516]	[1617]	[1718]	[1819]	[1920]
NA (Low)	268	NSP-Leura Mall Car Park	Human Settlement	Other	Other	593	Maintain in accordance with RFS Guidelines	LGA		RFS		[1516]	[1617]	[1718]	[1819]	[1920]
	269	NSP-Portion of Leura Golf Course	Human Settlement	Other	Other	594	Maintain in accordance with RFS Guidelines	Private		RFS		[1516]	[1617]	[1718]	[1819]	[1920]
	270	NSP-Pitt Park	Human Settlement	Other	Other	595	Maintain in accordance with RFS Guidelines	LGA		RFS		[1516]	[1617]	[1718]	[1819]	[1920]
	271	NSP-Wentworth Falls Bowling Club	Human Settlement	Other	Other	596	Maintain in accordance with RFS Guidelines	Private		RFS		[1516]	[1617]	[1718]	[1819]	[1920]
	272	NSP-Mid Mountains Community Centre	Human Settlement	Other	Other	597	Maintain in accordance with RFS Guidelines	LGA		RFS		[1516]	[1617]	[1718]	[1819]	[1920]
	273	NSP-Lawson Community Centre	Human Settlement	Other	Other	598	Maintain in accordance with RFS Guidelines	LGA		RFS		[1516]	[1617]	[1718]	[1819]	[1920]
	274	NSP-Hazelbrook Uniting Church	Human Settlement	Other	Other	599	Maintain in accordance with RFS Guidelines	Private		RFS		[1516]	[1617]	[1718]	[1819]	[1920]
	275	NSP-Woodford Presbyterian Church	Human Settlement	Other	Other	600	Maintain in accordance with RFS Guidelines	Private		RFS		[1516]	[1617]	[1718]	[1819]	[1920]
	276	NSP-Faulconbridge Public School Hall	Human Settlement	Other	Other	601	Maintain in accordance with RFS Guidelines	Other	Department of Education	RFS		[1516]	[1617]	[1718]	[1819]	[1920]
	277	NSP-Springwood Sports Club	Human Settlement	Other	Other	602	Maintain in accordance with RFS Guidelines	Private		RFS		[1516]	[1617]	[1718]	[1819]	[1920]
	278	NSP-Lennox Park	Human Settlement	Other	Other	603	Maintain in accordance with RFS Guidelines	LGA		RFS		[1516]	[1617]	[1718]	[1819]	[1920]
	279	NSP-Whitton Park	Human Settlement	Other	Other	604	Maintain in accordance with RFS Guidelines	LGA		RFS		[1516]	[1617]	[1718]	[1819]	[1920]
	280	NSP-C3 Church Blaxland	Human Settlement	Other	Other	605	Maintain in accordance with RFS Guidelines	Private		RFS		[1516]	[1617]	[1718]	[1819]	[1920]
	281	NSP-Glenbrook School of Arts	Human Settlement	Other	Other	606	Maintain in accordance with RFS Guidelines	LGA		RFS		[1516]	[1617]	[1718]	[1819]	[1920]
	282	NSP-Blue Mountains Theatre and Community Hub	Human Settlement	Other	Other	607	Maintain in accordance with RFS Guidelines	LGA		RFS		[1516]	[1617]	[1718]	[1819]	[1920]
	283	NSP-The Garden	Human Settlement	Other	Other	608	Maintain in accordance with RFS Guidelines	LGA		RFS		[1516]	[1617]	[1718]	[1819]	[1920]

Appendix 5 Maps



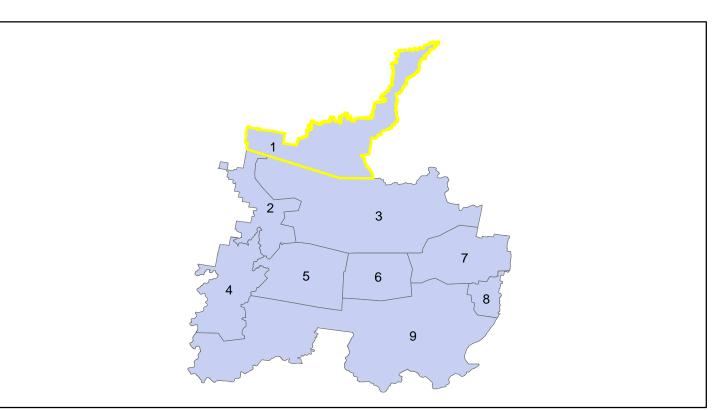
The Mounts - Map Display Area Map 1 of 9

This Bush Fire Risk Management Plan (BFRMP) has been prepared by the Blue Mountains Bush Fire Management Committee (BFMC) pursuant to section 52 of the Rural Fires Act 1997.

The **aim** of this BFRMP is to reduce the adverse impact of bush fires on life, property and the environment.

The **objectives** of this BFRMP are to: - reduce the number of human-induced bush fire ignitions that cause damage to life, property or the environment; - manage fuel to reduce the spread and intensity of bush fires while minimising environmental/ecological impacts; reduce the community's vulnerability to bush fires by improving its preparedness; and
effectively contain fires with a potential to cause damage to life, property and the environment.

This map forms part of the BFRMP for the Blue Mountains BFMC, covering the local government area(s) of Blue Mountains. It should be viewed in conjunction with the accompanying BFRMP document which provides further details on the BFMC area, the assets assessed and the risk assessment process used.



Review

Under the Rural Fires Act 1997 this plan must be reviewed and updated within each successive five year period following the constitution of the BFMC. The Blue Mountains BFMC will also review this plan as necessary. This may be triggered by a range of circumstances, including but not limited to:
changes to the BFMC area, organisational reponsibilities or legislation;
changes to the bush fire risk in the area; or

- following a major fire event. Assets

This BFRMP identifies the assets that are considered by the Blue Mountains BFMC and community to be at risk from bush fires, assesses the bush fire risk to each asset and assigns treatments designed to mitigate the risk. Assets in the BFMC area identified as requiring treatments are listed in the assets table. Other assets within the BFMC area that were assessed as not requiring treatments within the life of this plan are listed in the appendix to the BFRMP document. The Map Ref number "NA" denotes non-spatial assets. Treatments

Specific treatments assigned to assets in the Blue Mountains area are listed in the treatments table and linked to the assets which they are designed to protect. Standard BFMC wide treatments (i.e. not linked to a specific asset) which occur on an ongoing basis within the BFMC area are: - reviewing the bush fire prone land map;

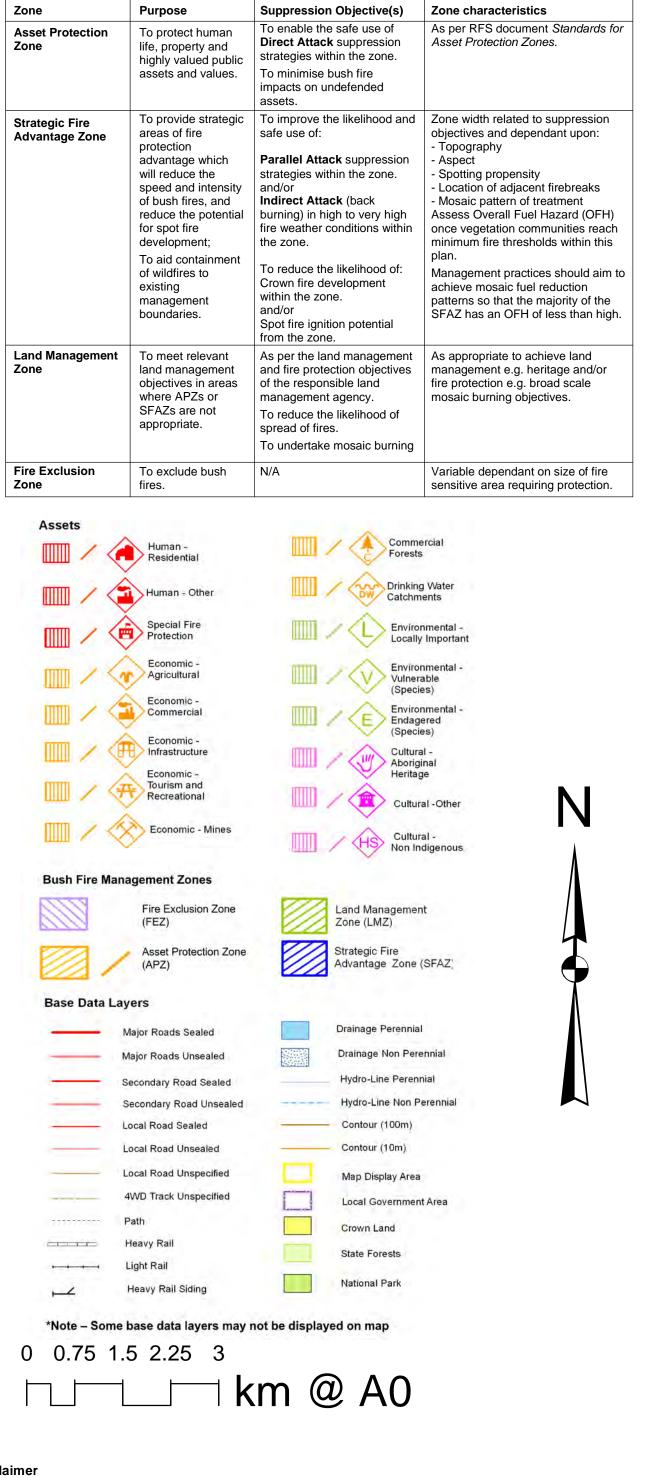
- ensuring developments in the bush fire prone land comply with Planning for Bush Fire Protection; - using the Local Environment Plan/s (LEPs) to control development in areas with a bush fire risk;

- varying the standard bush fire danger period as required; - requiring permits during bush fire danger periods
- prosecution of arsonists/offenders - investigation of bush fire cause;
- normal fire suppression activities; - assessing and managing compliance with strategic fire-fighting resource allocation management systems;

- preparation of a S52 Operations Coordination Plan; - fire management plans or plans of management; and

- bush fire hazard complaints.

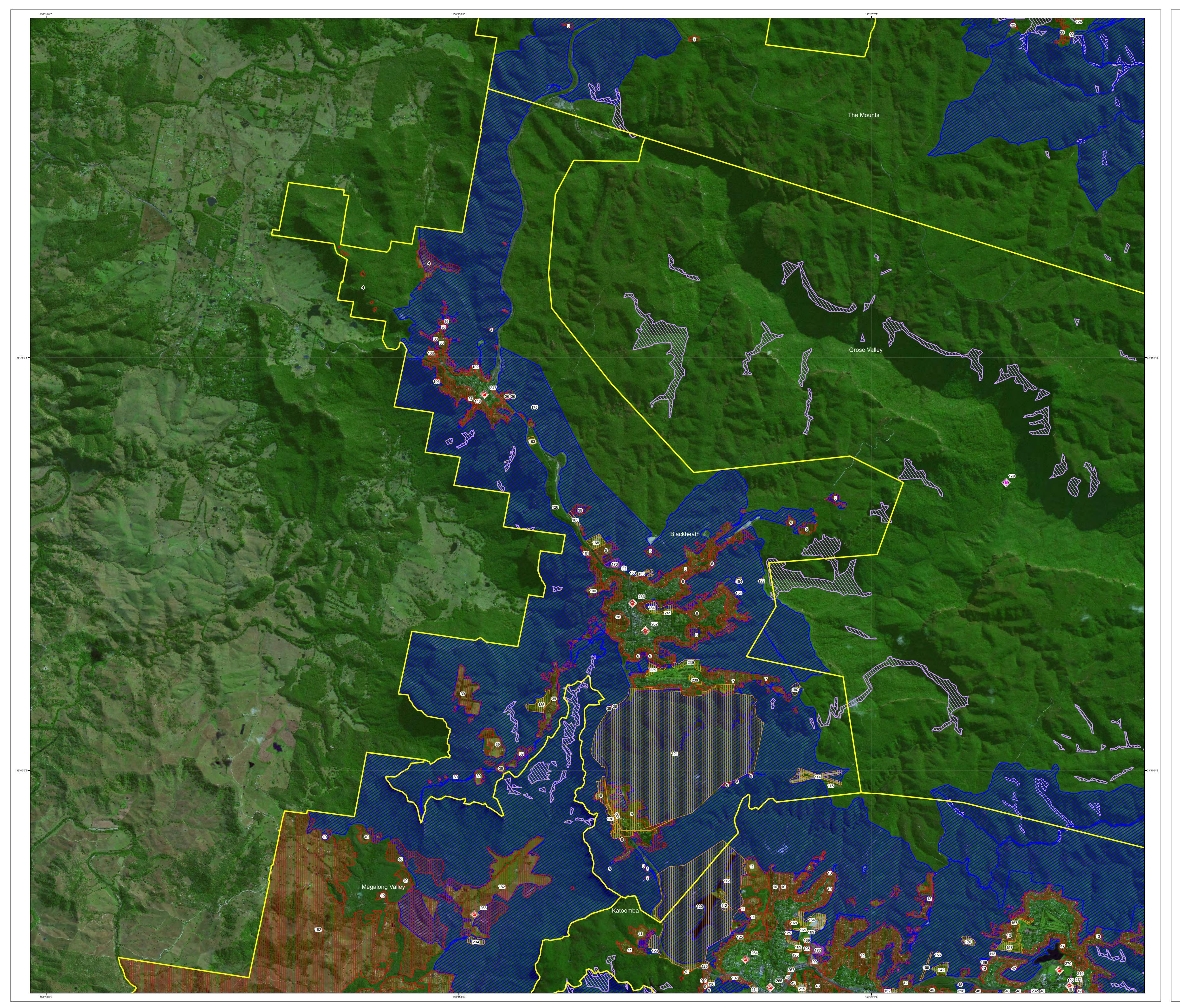
Note on LMZ: All areas not specifically mapped as an APZ, SFAZ or FEZ are considered as LMZ for this risk management plan. For areas identified by an LMZ polygon on the map, please refer to the BFRMP document for the specific land management objectives.



Disclaimer

The Blue Mountains BFMC makes every effort to ensure the quality of the information available on this map. Before relying on the information on this map, users should carefully evaluate its accuracy, completeness and relevance for their purposes, and should obtain any appropriate professional advice relevant to their particular circumstances. The Blue Mountains BFMC can not guarantee and assumes no legal liability or responsibility for the accuracy, currency or completeness of the information. Copyright: Blue Mountains BFMC 2016.

.. of Blue Mountains BFMC. Authorized by ... Date created: Wednesday, 11 May 2016



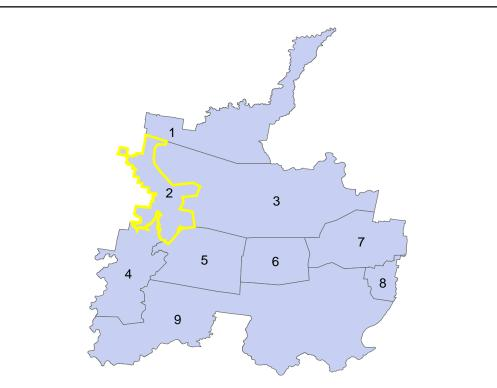
Blackheath - Map Display Area Map 2 of 9

This Bush Fire Risk Management Plan (BFRMP) has been prepared by the Blue Mountains Bush Fire Management Committee (BFMC) pursuant to section 52 of the *Rural Fires Act 1997*.

The **aim** of this BFRMP is to reduce the adverse impact of bush fires on life, property and the environment.

The objectives of this BFRMP are to:
reduce the number of human-induced bush fire ignitions that cause damage to life, property or the environment;
manage fuel to reduce the spread and intensity of bush fires while minimising environmental/ecological impacts;
reduce the community's vulnerability to bush fires by improving its preparedness; and
effectively contain fires with a potential to cause damage to life, property and the environment.

This map forms part of the BFRMP for the Blue Mountains BFMC, covering the local government area(s) of Blue Mountains. It should be viewed in conjunction with the accompanying BFRMP document which provides further details on the BFMC area, the assets assessed and the risk assessment process used.



Review

Neview
Under the *Rural Fires Act 1997* this plan must be reviewed and updated within each successive five year period following the constitution of the BFMC. The Blue Mountains BFMC will also review this plan as necessary. This may be triggered by a range of circumstances, including but not limited to:
changes to the BFMC area, organisational reponsibilities or legislation;
changes to the bush fire risk in the area; or
following a major fire event.

Assets Assets This BFRMP identifies the assets that are considered by the Blue Mountains BFMC and community to be at risk from bush fires, assesses the bush fire risk to each asset and assigns treatments designed to mitigate the risk. Assets in the BFMC area identified as requiring treatments are listed in the assets table. Other assets within the BFMC area that were assessed as not requiring treatments within the life of this plan are listed in the appendix to the BFRMP document. The Map Ref number "NA" denotes non-spatial assets. Treatments

Treatments
Specific treatments assigned to assets in the Blue Mountains area are listed in the treatments table and linked to the assets which they are designed to protect. Standard BFMC wide treatments (i.e. not linked to a specific asset) which occur on an ongoing basis within the BFMC area are:

reviewing the bush fire prone land map;
ensuring developments in the bush fire prone land comply with Planning for Bush Fire Protection;
using the Local Environment Plan/s (LEPs) to control development in areas with a bush fire risk;
varying the standard bush fire danger period as required;
requiring permits during bush fire danger periods
prosecution of arsonists/offenders
investigation of bush fire cause;
assessing and managing compliance with strategic fire-fighting resource allocation management systems;
preparation of a S52 Operations Coordination Plan;
fire management plans or plans of management; and
bush fire hazard complaints.

Note on LMZ: All areas not specifically mapped as an APZ, SFAZ or FEZ are considered as LMZ for this risk management plan. For areas identified by an LMZ polygon on the map, please refer to the BFRMP document for the specific land management objectives.

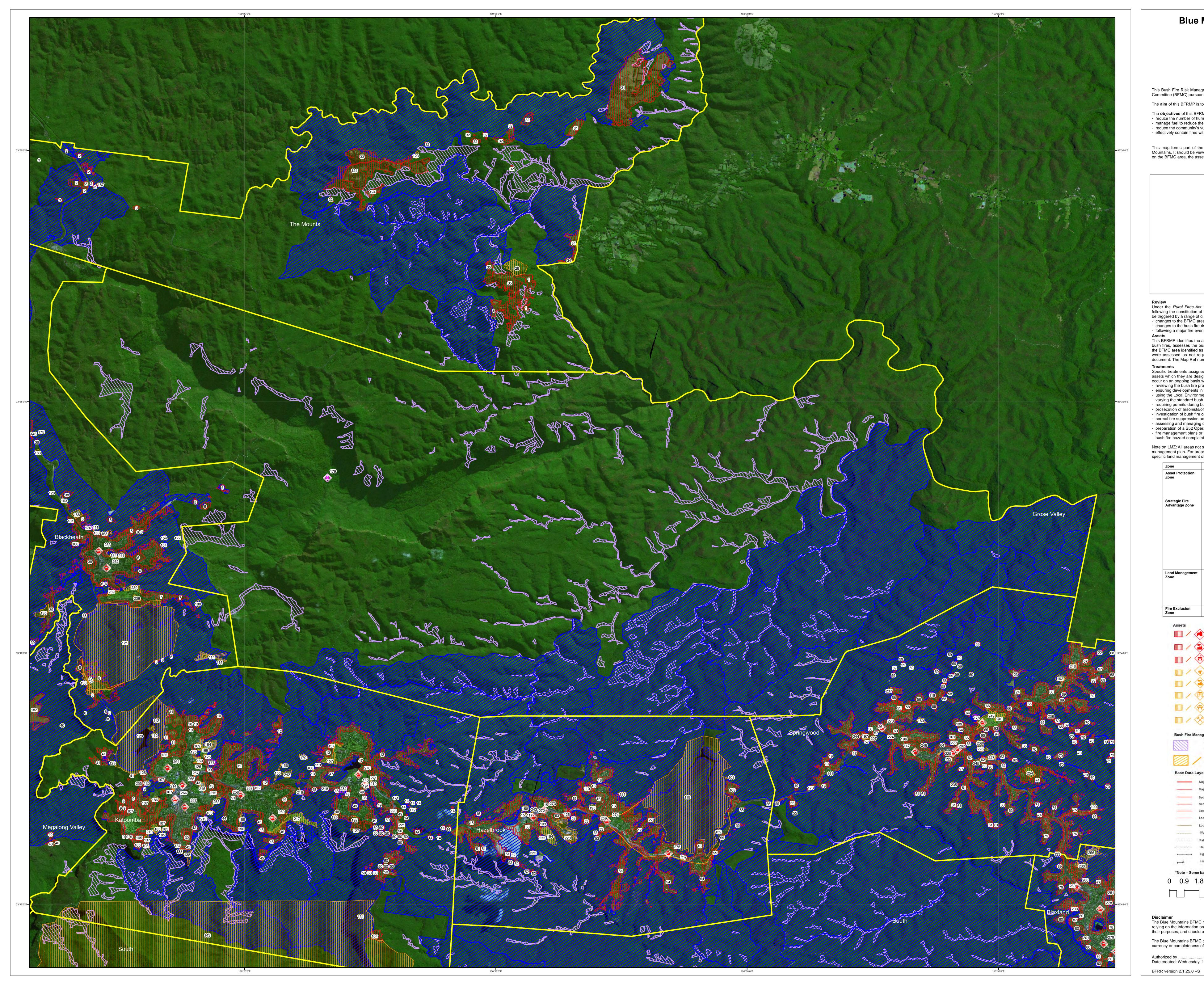
Zone	Purpose	Suppression Objective(s) To enable the safe use of	Zone characteristics As per RFS document Standards for
Asset Protection Zone	To protect human life, property and highly valued public assets and values.	Direct Attack suppression strategies within the zone. To minimise bush fire impacts on undefended	As per RFS document Standards for Asset Protection Zones.
Strategic Fire Advantage Zone	To provide strategic areas of fire protection advantage which will reduce the	To improve the likelihood and safe use of: Parallel Attack suppression strategies within the zone.	Zone width related to suppression objectives and dependant upon: - Topography - Aspect - Spotting propensity
	speed and intensity of bush fires, and reduce the potential for spot fire development; To aid containment	and/or Indirect Attack (back burning) in high to very high fire weather conditions within the zone.	 Location of adjacent firebreaks Mosaic pattern of treatment Assess Overall Fuel Hazard (OFH) once vegetation communities reach minimum fire thresholds within this plan.
	of wildfires to existing management boundaries.	To reduce the likelihood of: Crown fire development within the zone. and/or Spot fire ignition potential from the zone.	Management practices should aim to achieve mosaic fuel reduction patterns so that the majority of the SFAZ has an OFH of less than high.
and Management one	To meet relevant land management objectives in areas where APZs or SFAZs are not appropriate.	As per the land management and fire protection objectives of the responsible land management agency. To reduce the likelihood of spread of fires. To undertake mosaic burning	As appropriate to achieve land management e.g. heritage and/or fire protection e.g. broad scale mosaic burning objectives.
ire Exclusion	To exclude bush fires.	N/A	Variable dependant on size of fire sensitive area requiring protection.
Assets	1		
	Human - Residential	Comme Forests	
	Human - Other	Drinking Catchm	
			nmental - Important
	Economic - Agricultural Economic -	Environ Vulnera (Specie	
	Commercial Economic -	Environ Endag (Specie	
	Economic -	Cultura Aborigi Heritag	nal
	Fourism and Recreational	Cultur	al -Other
Ⅲ /	Economic - Mines	Cultur Non In	al - digenous
Bush Fire Mana	agement Zones	1.00	
	Fire Exclusion Zone (FEZ)	Land Managemer Zone (LMZ)	ut .
	Asset Protection Zone (APZ)	Strategic Fire Advantage Zone	(SFAZ)
Base Data Lay	vers		
	Najor Roads Sealed	Drainage Perennia Drainage Non Pere	
	lajor Roads Unsealed econdary Road Sealed	Hydro-Line Peren	
	econdary Road Unsealed	Hydro-Line Non P	erennial
L	ocal Road Sealed	Contour (100m)	
).	ocal Road Unsealed	Contour (10m)	
	ocal Road Unspecified	Map Display Area	
	WD Track Unspecified	Local Governmen	t Area
	^p ath Heavy Rail	Crown Land	
	Light Rail	State Forests	
	Heavy Rail Siding	National Park	
*Note – Some	base data layers may	not be displayed on map	
0 0.6 1.	2 1.8 2.4		
	k	m @ A0	

The relying on the information on this map, users should carefully evaluate its accuracy, completeness and relevance for their purposes, and should obtain any appropriate professional advice relevant to their particular circumstances. The Blue Mountains BFMC can not guarantee and assumes no legal liability or responsibility for the accuracy, currency or completeness of the information. Copyright: Blue Mountains BFMC 2016.

.. of Blue Mountains BFMC. Authorized by ... Date created: Wednesday, 11 May 2016

BFRR version 2.1.25.0 +S

Disc



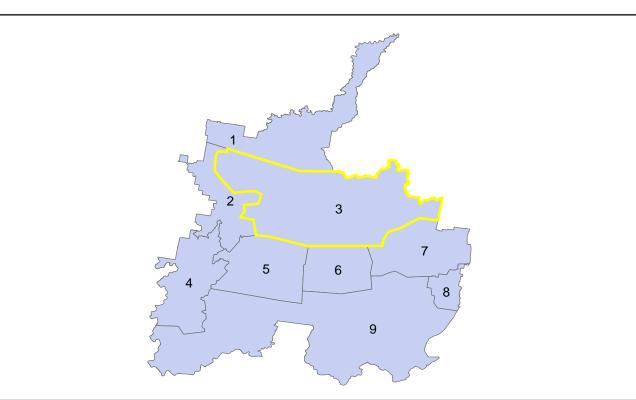
Grose Valley - Map Display Area Map 3 of 9

This Bush Fire Risk Management Plan (BFRMP) has been prepared by the Blue Mountains Bush Fire Management Committee (BFMC) pursuant to section 52 of the *Rural Fires Act 1997*.

The **aim** of this BFRMP is to reduce the adverse impact of bush fires on life, property and the environment.

The **objectives** of this BFRMP are to: - reduce the number of human-induced bush fire ignitions that cause damage to life, property or the environment; - manage fuel to reduce the spread and intensity of bush fires while minimising environmental/ecological impacts; reduce the community's vulnerability to bush fires by improving its preparedness; and
effectively contain fires with a potential to cause damage to life, property and the environment.

This map forms part of the BFRMP for the Blue Mountains BFMC, covering the local government area(s) of Blue Mountains. It should be viewed in conjunction with the accompanying BFRMP document which provides further details on the BFMC area, the assets assessed and the risk assessment process used.



Review

Under the *Rural Fires Act 1997* this plan must be reviewed and updated within each successive five year period following the constitution of the BFMC. The Blue Mountains BFMC will also review this plan as necessary. This may be triggered by a range of circumstances, including but not limited to: - changes to the BFMC area, organisational reponsibilities or legislation; - changes to the bush fire risk in the area; or

- following a major fire event. Assets

This BFRMP identifies the assets that are considered by the Blue Mountains BFMC and community to be at risk from bush fires, assesses the bush fire risk to each asset and assigns treatments designed to mitigate the risk. Assets in the BFMC area identified as requiring treatments are listed in the assets table. Other assets within the BFMC area that were assessed as not requiring treatments within the life of this plan are listed in the appendix to the BFRMP document. The Map Ref number "NA" denotes non-spatial assets.

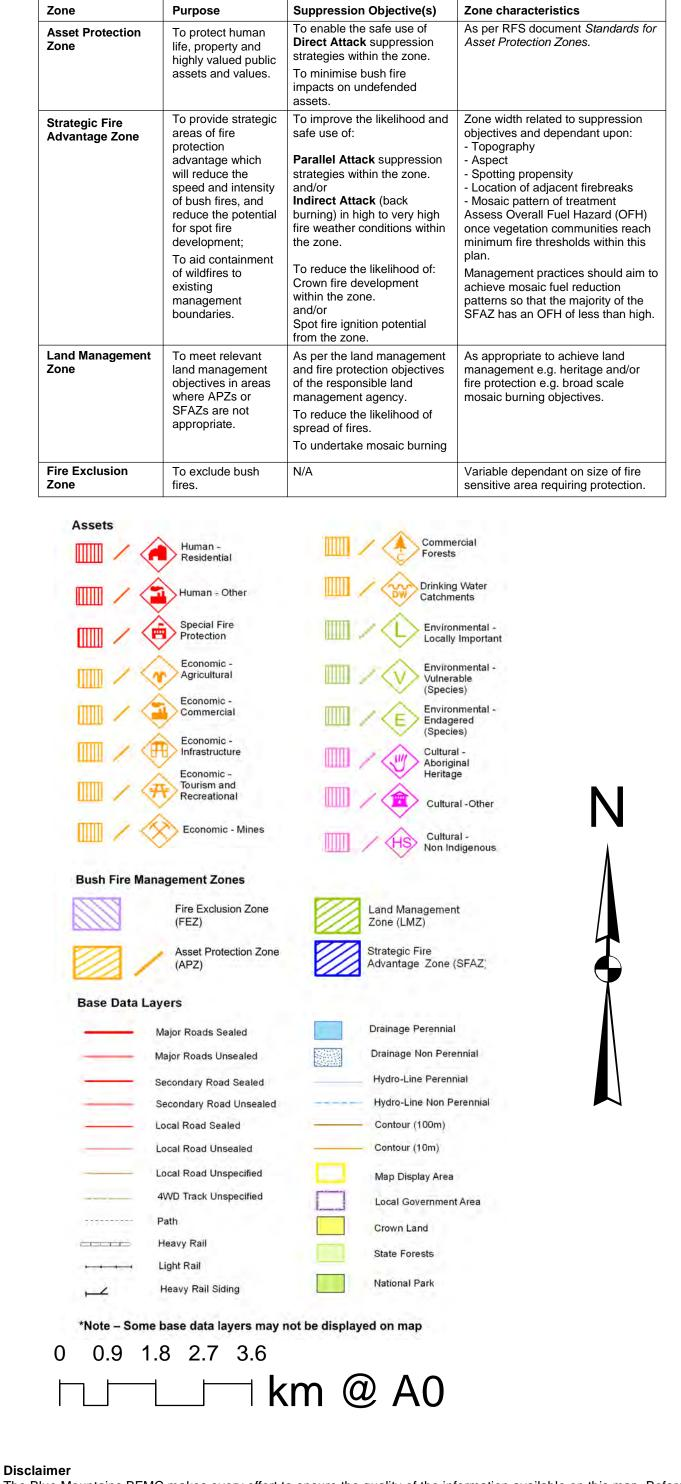
Treatments Specific treatments assigned to assets in the Blue Mountains area are listed in the treatments table and linked to the assets which they are designed to protect. Standard BFMC wide treatments (i.e. not linked to a specific asset) which occur on an ongoing basis within the BFMC area are: - reviewing the bush fire prone land map;

- ensuring developments in the bush fire prone land comply with Planning for Bush Fire Protection; - using the Local Environment Plan/s (LEPs) to control development in areas with a bush fire risk;

- varying the standard bush fire danger period as required; - requiring permits during bush fire danger periods
- prosecution of arsonists/offenders - investigation of bush fire cause;
- normal fire suppression activities; - assessing and managing compliance with strategic fire-fighting resource allocation management systems;

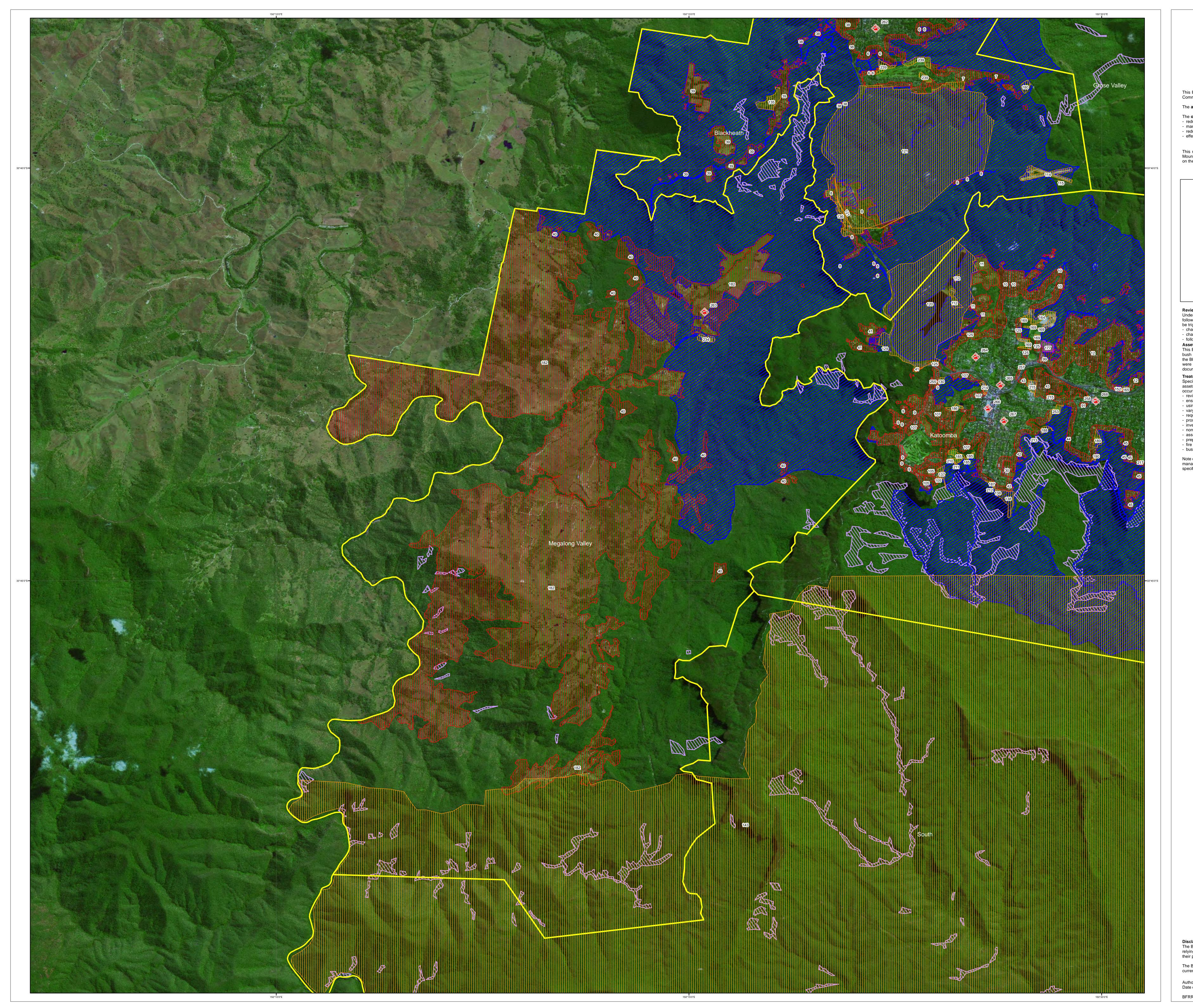
- preparation of a S52 Operations Coordination Plan; - fire management plans or plans of management; and - bush fire hazard complaints.

Note on LMZ: All areas not specifically mapped as an APZ, SFAZ or FEZ are considered as LMZ for this risk management plan. For areas identified by an LMZ polygon on the map, please refer to the BFRMP document for the specific land management objectives.



The Blue Mountains BFMC makes every effort to ensure the quality of the information available on this map. Before relying on the information on this map, users should carefully evaluate its accuracy, completeness and relevance for their purposes, and should obtain any appropriate professional advice relevant to their particular circumstances. The Blue Mountains BFMC can not guarantee and assumes no legal liability or responsibility for the accuracy, currency or completeness of the information. Copyright: Blue Mountains BFMC 2016.

.. of Blue Mountains BFMC. Authorized by ... Date created: Wednesday, 11 May 2016



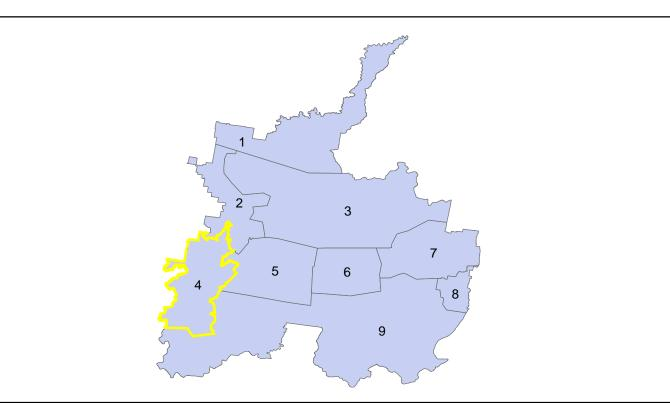
Megalong Valley - Map Display Area Map 4 of 9

This Bush Fire Risk Management Plan (BFRMP) has been prepared by the Blue Mountains Bush Fire Management Committee (BFMC) pursuant to section 52 of the *Rural Fires Act 19*97.

The **aim** of this BFRMP is to reduce the adverse impact of bush fires on life, property and the environment.

The objectives of this BFRMP are to:
reduce the number of human-induced bush fire ignitions that cause damage to life, property or the environment;
manage fuel to reduce the spread and intensity of bush fires while minimising environmental/ecological impacts;
reduce the community's vulnerability to bush fires by improving its preparedness; and
effectively contain fires with a potential to cause damage to life, property and the environment.

This map forms part of the BFRMP for the Blue Mountains BFMC, covering the local government area(s) of Blue Mountains. It should be viewed in conjunction with the accompanying BFRMP document which provides further details on the BFMC area, the assets assessed and the risk assessment process used.



Review

Under the *Rural Fires Act 1997* this plan must be reviewed and updated within each successive five year period following the constitution of the BFMC. The Blue Mountains BFMC will also review this plan as necessary. This may be triggered by a range of circumstances, including but not limited to: - changes to the BFMC area, organisational reponsibilities or legislation; - changes to the bush fire risk in the area; or - following a major fire event.

Assets

Assets This BFRMP identifies the assets that are considered by the Blue Mountains BFMC and community to be at risk from bush fires, assesses the bush fire risk to each asset and assigns treatments designed to mitigate the risk. Assets in the BFMC area identified as requiring treatments are listed in the assets table. Other assets within the BFMC area that were assessed as not requiring treatments within the life of this plan are listed in the appendix to the BFRMP document. The Map Ref number "NA" denotes non-spatial assets.

Treatments
Specific treatments assigned to assets in the Blue Mountains area are listed in the treatments table and linked to the assets which they are designed to protect. Standard BFMC wide treatments (i.e. not linked to a specific asset) which occur on an ongoing basis within the BFMC area are:

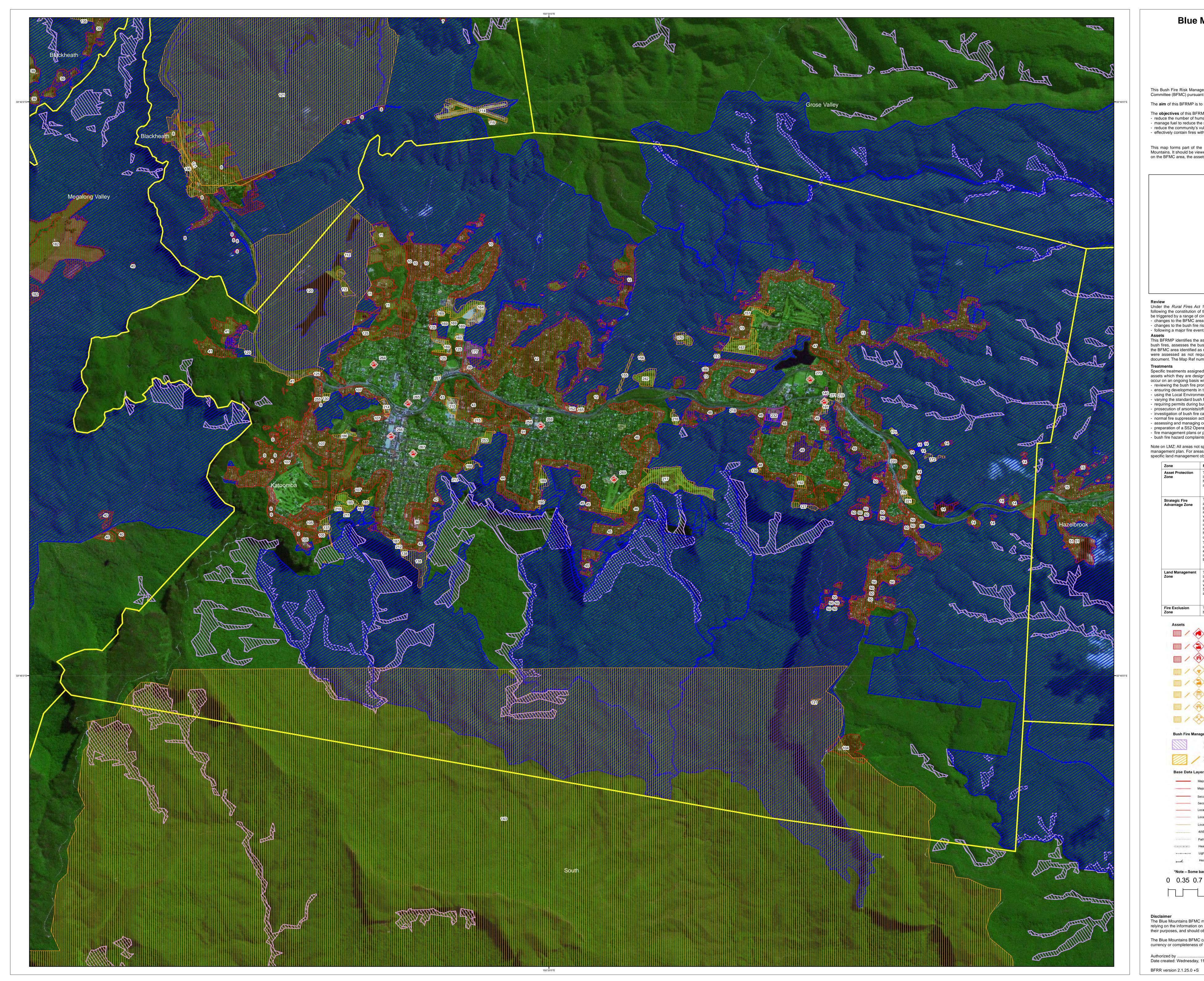
reviewing the bush fire prone land map;
ensuring developments in the bush fire prone land comply with Planning for Bush Fire Protection;
using the Local Environment Plan/s (LEPs) to control development in areas with a bush fire risk;
varying the standard bush fire danger period as required;
requiring permits during bush fire danger periods
prosecution of arsonists/offenders
investigation of bush fire cause;
assessing and managing compliance with strategic fire-fighting resource allocation management systems;
preparation of a S52 Operations Coordination Plan;
fire management plans or plans of management; and
bush fire hazard complaints. Treatments

Note on LMZ: All areas not specifically mapped as an APZ, SFAZ or FEZ are considered as LMZ for this risk management plan. For areas identified by an LMZ polygon on the map, please refer to the BFRMP document for the specific land management objectives. _____

Zone	Purpose	Suppression Objective(s)	Zone characteristics
Asset Protection Zone	To protect human life, property and highly valued public assets and values.	To enable the safe use of Direct Attack suppression strategies within the zone. To minimise bush fire	As per RFS document Standards for Asset Protection Zones.
Strategic Fire	To provide strategic areas of fire	impacts on undefended assets. To improve the likelihood and safe use of:	Zone width related to suppression objectives and dependant upon:
Advantage Zone	protection advantage which will reduce the speed and intensity of bush fires, and reduce the potential for spot fire development; To aid containment	Parallel Attack suppression strategies within the zone. and/or Indirect Attack (back burning) in high to very high fire weather conditions within the zone.	 Topography Aspect Spotting propensity Location of adjacent firebreaks Mosaic pattern of treatment Assess Overall Fuel Hazard (OFH) once vegetation communities reach minimum fire thresholds within this plan.
	of wildfires to existing management boundaries.	To reduce the likelihood of: Crown fire development within the zone. and/or Spot fire ignition potential from the zone.	Management practices should aim to achieve mosaic fuel reduction patterns so that the majority of the SFAZ has an OFH of less than high.
Land Managemer Zone	t To meet relevant land management objectives in areas where APZs or SFAZs are not appropriate.	As per the land management and fire protection objectives of the responsible land management agency. To reduce the likelihood of spread of fires. To undertake mosaic burning	As appropriate to achieve land management e.g. heritage and/or fire protection e.g. broad scale mosaic burning objectives.
Fire Exclusion Zone	To exclude bush fires.	N/A	Variable dependant on size of fire sensitive area requiring protection.
Assets	Human - Residential	Commo Forests	
	Human - Other		g Water ents
	Special Fire Protection		nmental - / Important
	Economic - Agricultural	Enviro Vulner (Speci	
	Economic - Commercial		nmental - ered
	Economic - Infrastructure	(Speci Cultura Aborig	al -
	Economic - Tourism and Recreational	Heritag	
	Economic - Mines	Cultur	UT IN
Bush Fire M	anagement Zones		
	Fire Exclusion Zone (FEZ)	Land Managemer Zone (LMZ)	ut .
	Asset Protection Zone (APZ)	Strategic Fire Advantage Zone	(SFAZ)
Base Data I	_ayers		Ĭ
	Major Roads Sealed	Drainage Perennia	
	Major Roads Unsealed	Drainage Non Pere	
	Secondary Road Sealed	Hydro-Line Peren	
	Secondary Road Unsealed	Hydro-Line Non P	
	Local Road Unsealed	Contour (10m)	
-	Local Road Unspecified	Map Display Area	
	4WD Track Unspecified	Local Governmen	
**********	Path	Crown Land	
	Heavy Rail	State Forests	
 	Light Rail	National Park	
μ	Heavy Rail Siding		
*Note – Son	ne base data layers may	not be displayed on map	
0 0.6	1.2 1.8 2.4		
	∣	m @ A0	

The B relying on the information on this map, users should carefully evaluate its accuracy, completeness and relevance for their purposes, and should obtain any appropriate professional advice relevant to their particular circumstances. The Blue Mountains BFMC can not guarantee and assumes no legal liability or responsibility for the accuracy, currency or completeness of the information. Copyright: Blue Mountains BFMC 2016.

.. of Blue Mountains BFMC. Authorized by ... Date created: Wednesday, 11 May 2016



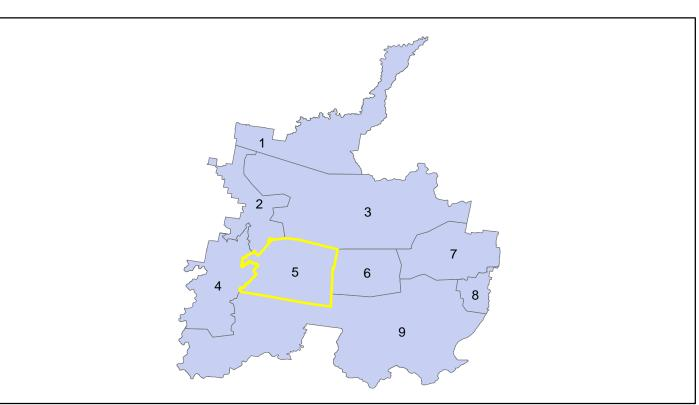
Katoomba - Map Display Area Map 5 of 9

This Bush Fire Risk Management Plan (BFRMP) has been prepared by the Blue Mountains Bush Fire Management Committee (BFMC) pursuant to section 52 of the *Rural Fires Act 19*97.

The **aim** of this BFRMP is to reduce the adverse impact of bush fires on life, property and the environment.

The objectives of this BFRMP are to:
reduce the number of human-induced bush fire ignitions that cause damage to life, property or the environment;
manage fuel to reduce the spread and intensity of bush fires while minimising environmental/ecological impacts;
reduce the community's vulnerability to bush fires by improving its preparedness; and
effectively contain fires with a potential to cause damage to life, property and the environment.

This map forms part of the BFRMP for the Blue Mountains BFMC, covering the local government area(s) of Blue Mountains. It should be viewed in conjunction with the accompanying BFRMP document which provides further details on the BFMC area, the assets assessed and the risk assessment process used.



Review

Under the *Rural Fires Act 1997* this plan must be reviewed and updated within each successive five year period following the constitution of the BFMC. The Blue Mountains BFMC will also review this plan as necessary. This may be triggered by a range of circumstances, including but not limited to: - changes to the BFMC area, organisational reponsibilities or legislation; - changes to the bush fire risk in the area; or - following a major fire event.

Assets

Assets This BFRMP identifies the assets that are considered by the Blue Mountains BFMC and community to be at risk from bush fires, assesses the bush fire risk to each asset and assigns treatments designed to mitigate the risk. Assets in the BFMC area identified as requiring treatments are listed in the assets table. Other assets within the BFMC area that were assessed as not requiring treatments within the life of this plan are listed in the appendix to the BFRMP document. The Map Ref number "NA" denotes non-spatial assets. Treatments

 Treatments

 Specific treatments assigned to assets in the Blue Mountains area are listed in the treatments table and linked to the assets which they are designed to protect. Standard BFMC wide treatments (i.e. not linked to a specific asset) which occur on an ongoing basis within the BFMC area are:

 reviewing the bush fire prone land map;
 ensuring developments in the bush fire prone land comply with Planning for Bush Fire Protection;
 using the Local Environment Plan/s (LEPs) to control development in areas with a bush fire risk;
 varying the standard bush fire danger period as required;
 requiring permits during bush fire danger periods
 prosecution of arsonists/offenders
 investigation of bush fire cause;
 normal fire suppression activities;
 assessing and managing compliance with strategic fire-fighting resource allocation management systems:

- normal file suppression activities,
 assessing and managing compliance with strategic fire-fighting resource allocation management systems;
 preparation of a S52 Operations Coordination Plan;
 fire management plans or plans of management; and
 bush fire hazard complaints.

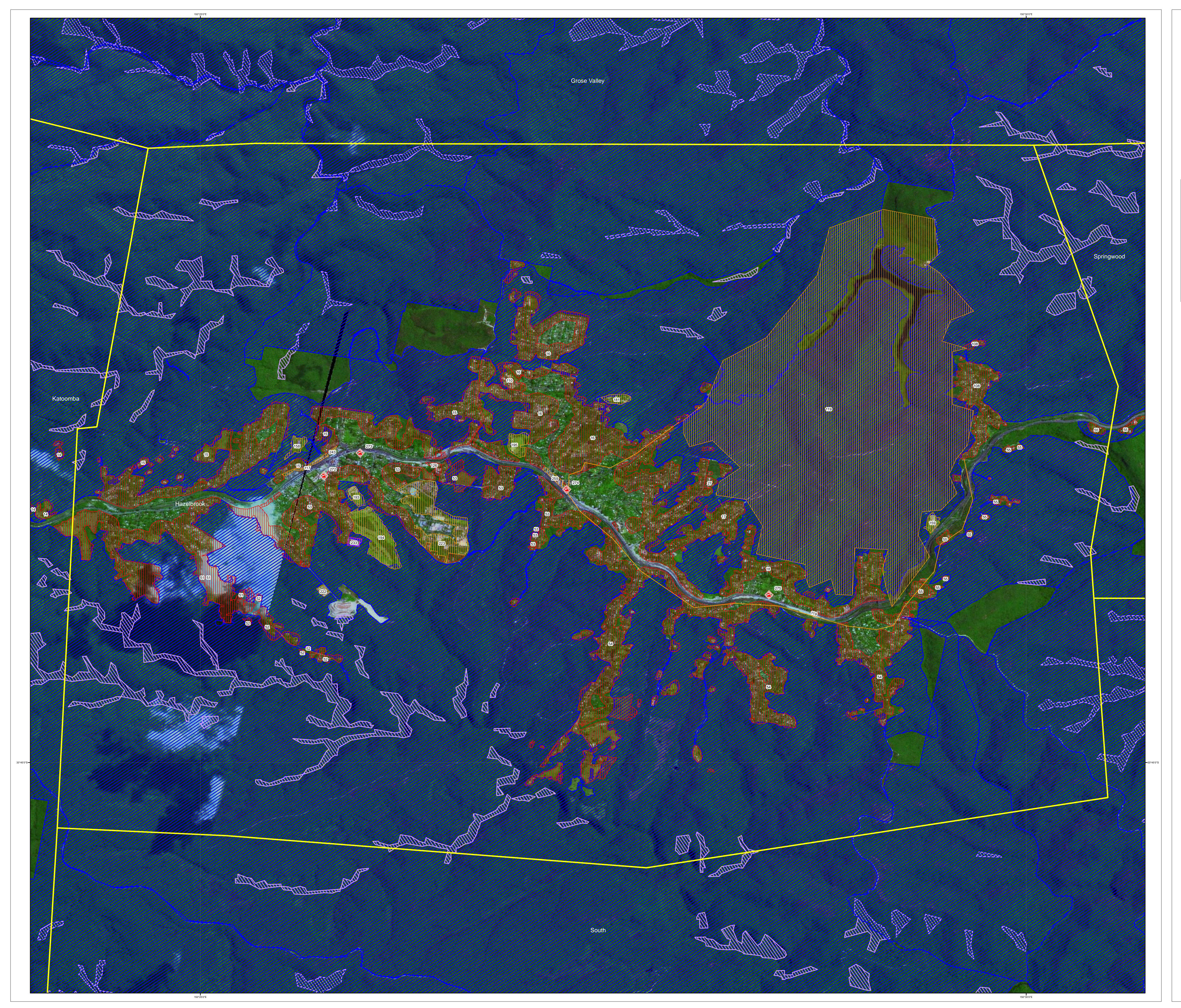
Note on LMZ: All areas not specifically mapped as an APZ, SFAZ or FEZ are considered as LMZ for this risk management plan. For areas identified by an LMZ polygon on the map, please refer to the BFRMP document for the specific land management objectives.

Zone Asset Protection Zone	Purpose To protect human life, property and highly valued public assets and values.	Suppression Objective(s) To enable the safe use of Direct Attack suppression strategies within the zone. To minimise bush fire impacts on undefended assets.	Zone characteristics As per RFS document Standards for Asset Protection Zones.
Strategic Fire Advantage Zone	To provide strategic areas of fire protection advantage which will reduce the speed and intensity of bush fires, and reduce the potential for spot fire development; To aid containment of wildfires to existing management boundaries.	To improve the likelihood and safe use of: Parallel Attack suppression strategies within the zone. and/or Indirect Attack (back burning) in high to very high fire weather conditions within the zone. To reduce the likelihood of: Crown fire development within the zone. and/or Spot fire ignition potential from the zone.	Zone width related to suppression objectives and dependant upon: - Topography - Aspect - Spotting propensity - Location of adjacent firebreaks - Mosaic pattern of treatment Assess Overall Fuel Hazard (OFH) once vegetation communities reach minimum fire thresholds within this plan. Management practices should aim to achieve mosaic fuel reduction patterns so that the majority of the SFAZ has an OFH of less than high.
Land Management Zone	To meet relevant land management objectives in areas where APZs or SFAZs are not appropriate.	As per the land management and fire protection objectives of the responsible land management agency. To reduce the likelihood of spread of fires. To undertake mosaic burning	As appropriate to achieve land management e.g. heritage and/or fire protection e.g. broad scale mosaic burning objectives.
Fire Exclusion Zone	To exclude bush fires.	N/A	Variable dependant on size of fire sensitive area requiring protection.
Bush Fire Mana	Economic - Agricultural Economic - Commercial Economic - Infrastructure Economic - Tourism and Recreational Economic - Mines	Enviror Vulnera (Specie Enviror Cultura Aborigi Heritag	es) nmental - ered es) al - nal ge al -Other al - digenous
Base Data Lay	Asset Protection Zone (APZ)	Strategic Fire Advantage Zone	(SFAZ)
	lajor Roads Sealed	Drainage Perennial	
M	lajor Roads Unsealed	Drainage Non Pere	
	econdary Road Sealed econdary Road Unsealed	Hydro-Line Perenr	
	ocal Road Sealed	Contour (100m)	
).	ocal Road Unsealed	Contour (10m)	
	ocal Road Unspecified	Map Display Area	
	WD Track Unspecified	Local Governmen	t Area
	'ath Ieavy Rail	Crown Land	
	light Rail	State Forests	
	Heavy Rail Siding	National Park	
*Note – Some I	base data layers may r	not be displayed on map	
	7 1.05 1.4		
\mathbf{U}			
∪ ∪.00 ∪. '	L I		
	k	m @ A0	

Discla

The Blue Mountains BFMC makes every effort to ensure the quality of the information available on this map. Before relying on the information on this map, users should carefully evaluate its accuracy, completeness and relevance for their purposes, and should obtain any appropriate professional advice relevant to their particular circumstances. The Blue Mountains BFMC can not guarantee and assumes no legal liability or responsibility for the accuracy, currency or completeness of the information. Copyright: Blue Mountains BFMC 2016.

.. of Blue Mountains BFMC. Authorized by ... Date created: Wednesday, 11 May 2016



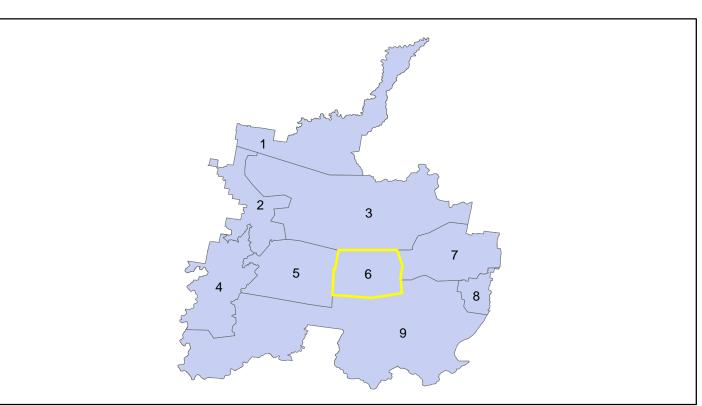
Hazelbrook - Map Display Area Map 6 of 9

This Bush Fire Risk Management Plan (BFRMP) has been prepared by the Blue Mountains Bush Fire Management Committee (BFMC) pursuant to section 52 of the *Rural Fires Act 1997*.

The **aim** of this BFRMP is to reduce the adverse impact of bush fires on life, property and the environment.

The **objectives** of this BFRMP are to: - reduce the number of human-induced bush fire ignitions that cause damage to life, property or the environment; - manage fuel to reduce the spread and intensity of bush fires while minimising environmental/ecological impacts; reduce the community's vulnerability to bush fires by improving its preparedness; and
effectively contain fires with a potential to cause damage to life, property and the environment.

This map forms part of the BFRMP for the Blue Mountains BFMC, covering the local government area(s) of Blue Mountains. It should be viewed in conjunction with the accompanying BFRMP document which provides further details on the BFMC area, the assets assessed and the risk assessment process used.



Review

Under the *Rural Fires Act 1997* this plan must be reviewed and updated within each successive five year period following the constitution of the BFMC. The Blue Mountains BFMC will also review this plan as necessary. This may be triggered by a range of circumstances, including but not limited to:
changes to the BFMC area, organisational reponsibilities or legislation;
changes to the bush fire risk in the area; or

- following a major fire event.

Assets This BFRMP identifies the assets that are considered by the Blue Mountains BFMC and community to be at risk from bush fires, assesses the bush fire risk to each asset and assigns treatments designed to mitigate the risk. Assets in the BFMC area identified as requiring treatments are listed in the assets table. Other assets within the BFMC area that were assessed as not requiring treatments within the life of this plan are listed in the appendix to the BFRMP document. The Map Ref number "NA" denotes non-spatial assets.

Treatments Specific treatments assigned to assets in the Blue Mountains area are listed in the treatments table and linked to the assets which they are designed to protect. Standard BFMC wide treatments (i.e. not linked to a specific asset) which occur on an ongoing basis within the BFMC area are: - reviewing the bush fire prone land map;

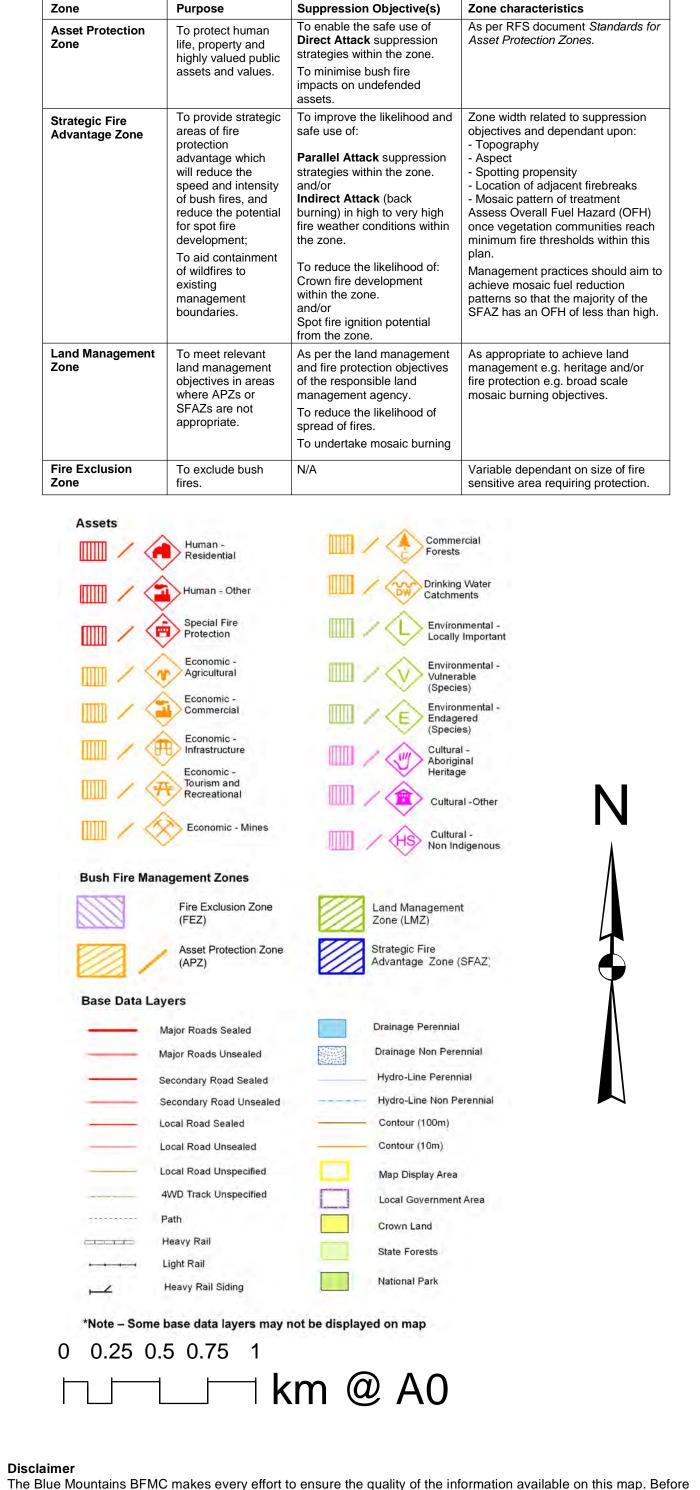
- ensuring developments in the bush fire prone land comply with Planning for Bush Fire Protection; - using the Local Environment Plan/s (LEPs) to control development in areas with a bush fire risk;

- varying the standard bush fire danger period as required; - requiring permits during bush fire danger periods
- prosecution of arsonists/offenders - investigation of bush fire cause;
- normal fire suppression activities;

- assessing and managing compliance with strategic fire-fighting resource allocation management systems; - preparation of a S52 Operations Coordination Plan;

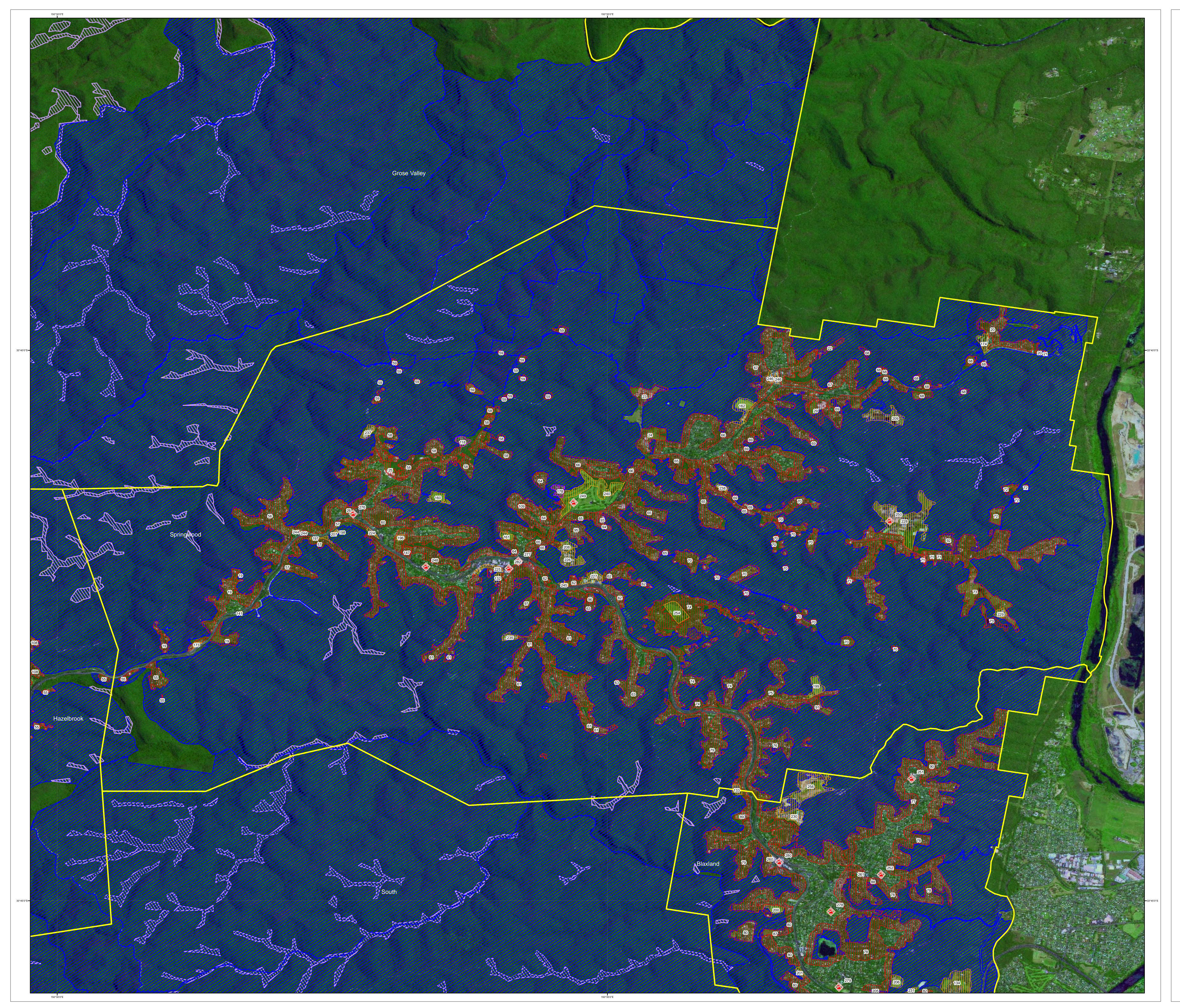
- fire management plans or plans of management; and - bush fire hazard complaints.

Note on LMZ: All areas not specifically mapped as an APZ, SFAZ or FEZ are considered as LMZ for this risk management plan. For areas identified by an LMZ polygon on the map, please refer to the BFRMP document for the specific land management objectives.



relying on the information on this map, users should carefully evaluate its accuracy, completeness and relevance for their purposes, and should obtain any appropriate professional advice relevant to their particular circumstances. The Blue Mountains BFMC can not guarantee and assumes no legal liability or responsibility for the accuracy, currency or completeness of the information. Copyright: Blue Mountains BFMC 2016.

.. of Blue Mountains BFMC. Authorized by ... Date created: Wednesday, 11 May 2016



Springwood - Map Display Area

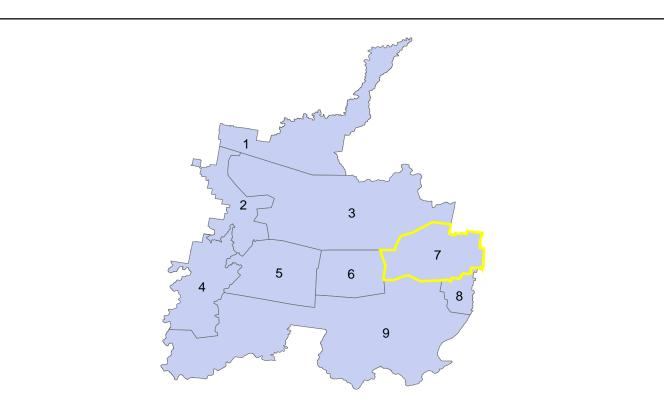
Map 7 of 9

This Bush Fire Risk Management Plan (BFRMP) has been prepared by the Blue Mountains Bush Fire Management Committee (BFMC) pursuant to section 52 of the *Rural Fires Act 1997*.

The **aim** of this BFRMP is to reduce the adverse impact of bush fires on life, property and the environment.

The **objectives** of this BFRMP are to:
reduce the number of human-induced bush fire ignitions that cause damage to life, property or the environment;
manage fuel to reduce the spread and intensity of bush fires while minimising environmental/ecological impacts;
reduce the community's vulnerability to bush fires by improving its preparedness; and
effectively contain fires with a potential to cause damage to life, property and the environment.

This map forms part of the BFRMP for the Blue Mountains BFMC, covering the local government area(s) of Blue Mountains. It should be viewed in conjunction with the accompanying BFRMP document which provides further details on the BFMC area, the assets assessed and the risk assessment process used.



Review

Under the *Rural Fires Act 1997* this plan must be reviewed and updated within each successive five year period following the constitution of the BFMC. The Blue Mountains BFMC will also review this plan as necessary. This may be triggered by a range of circumstances, including but not limited to: - changes to the BFMC area, organisational reponsibilities or legislation; - changes to the bush fire risk in the area; or - following a major fire event.

Assets

This BFRMP identifies the assets that are considered by the Blue Mountains BFMC and community to be at risk from bush fires, assesses the bush fire risk to each asset and assigns treatments designed to mitigate the risk. Assets in the BFMC area identified as requiring treatments are listed in the assets table. Other assets within the BFMC area that were assessed as not requiring treatments within the life of this plan are listed in the appendix to the BFRMP document. The Map Ref number "NA" denotes non-spatial assets. Treatments

Treatments
Specific treatments assigned to assets in the Blue Mountains area are listed in the treatments table and linked to the
assets which they are designed to protect. Standard BFMC wide treatments (i.e. not linked to a specific asset) which
occur on an ongoing basis within the BFMC area are:
- reviewing the bush fire prone land map;
- ensuring developments in the bush fire prone land comply with Planning for Bush Fire Protection;
- using the Local Environment Plan/s (LEPs) to control development in areas with a bush fire risk;
- varying the standard bush fire danger period as required;
- requiring permits during bush fire danger periods
- prosecution of arsonists/offenders
- investigation of bush fire cause;
- normal fire suppression activities;
- assessing and managing compliance with strategic fire-fighting resource allocation management systems:

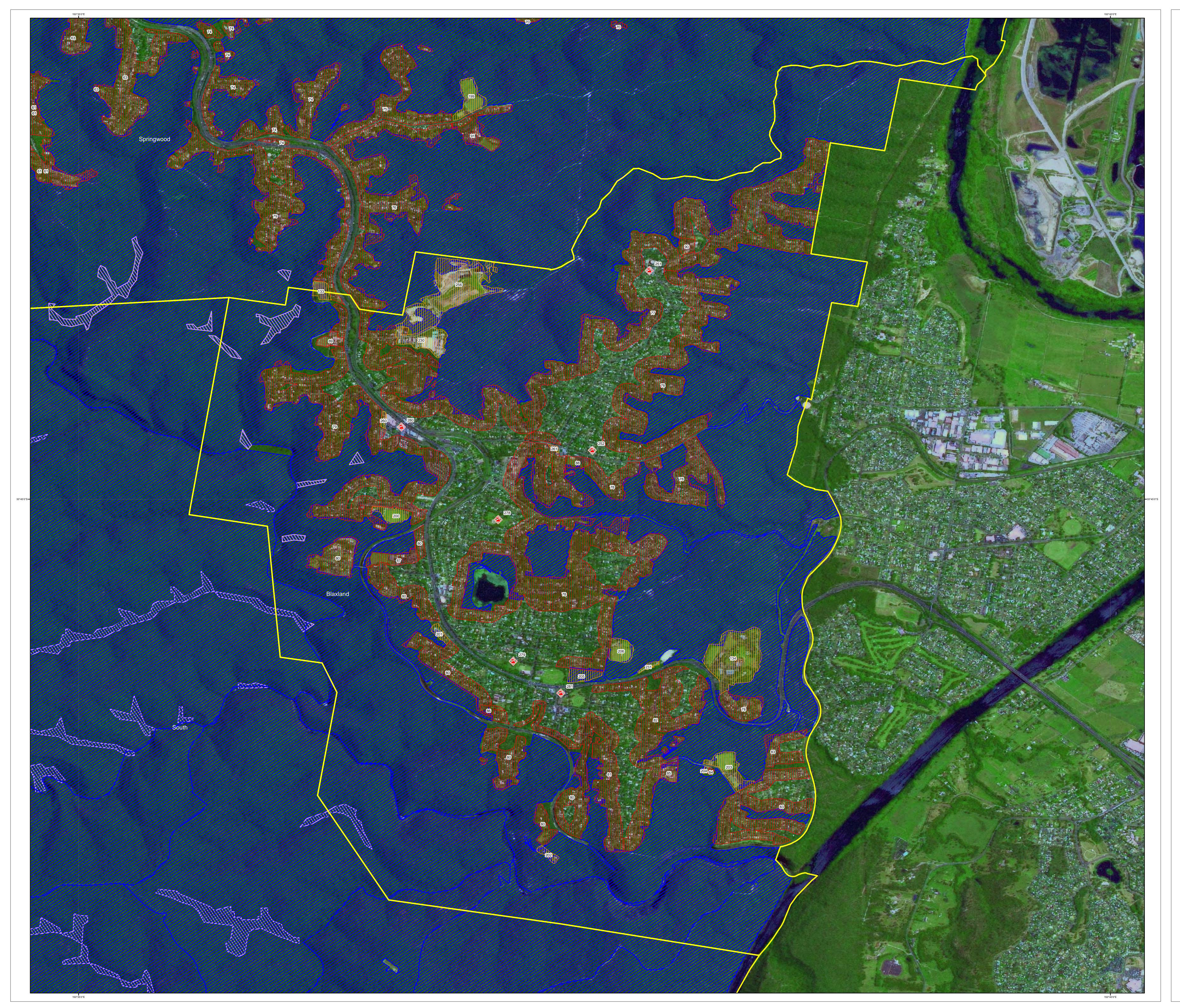
- assessing and managing compliance with strategic fire-fighting resource allocation management systems;
 preparation of a S52 Operations Coordination Plan;
 fire management plans or plans of management; and
 bush fire hazard complaints.

Note on LMZ: All areas not specifically mapped as an APZ, SFAZ or FEZ are considered as LMZ for this risk management plan. For areas identified by an LMZ polygon on the map, please refer to the BFRMP document for the specific land management objectives.

Zone	Purpose	Suppression Objective(s)	Zone characteristics
Asset Protection Zone	To protect human life, property and highly valued public assets and values.	To enable the safe use of Direct Attack suppression strategies within the zone. To minimise bush fire impacts on undefended assets.	As per RFS document Standards fo Asset Protection Zones.
Strategic Fire Advantage Zone	To provide strategic areas of fire protection advantage which will reduce the speed and intensity of bush fires, and reduce the potential for spot fire development; To aid containment of wildfires to existing management boundaries.	To improve the likelihood and safe use of: Parallel Attack suppression strategies within the zone. and/or Indirect Attack (back burning) in high to very high fire weather conditions within the zone. To reduce the likelihood of: Crown fire development within the zone. and/or Spot fire ignition potential from the zone.	Zone width related to suppression objectives and dependant upon: - Topography - Aspect - Spotting propensity - Location of adjacent firebreaks - Mosaic pattern of treatment Assess Overall Fuel Hazard (OFH) once vegetation communities reach minimum fire thresholds within this plan. Management practices should aim t achieve mosaic fuel reduction patterns so that the majority of the SFAZ has an OFH of less than high
Land Management Zone	To meet relevant land management objectives in areas where APZs or SFAZs are not appropriate.	As per the land management and fire protection objectives of the responsible land management agency. To reduce the likelihood of spread of fires. To undertake mosaic burning	As appropriate to achieve land management e.g. heritage and/or fire protection e.g. broad scale mosaic burning objectives.
Fire Exclusion Zone	To exclude bush fires.	N/A	Variable dependant on size of fire sensitive area requiring protection.
Assets	1		
	Human - Residential	Comme Forests	
- m / č	Human - Other		g Water ents
<u> </u>	Special Fire Protection		nmental - / Important
	Economic - Agricultural	Enviro Vulner (Speci	
	Economic - Commercial Economic -	Enviro Endag (Speci	
	Economic - Economic -	Cultura Aborig Heritag	inal
	Fourism and Recreational	Cultur	al -Other
	Economic - Mines	Cultur Non In	al - digenous
Bush Fire Mana	agement Zones	A state of the	
	Fire Exclusion Zone (FEZ)	Land Managemer Zone (LMZ)	nt
	Asset Protection Zone (APZ)	Strategic Fire Advantage Zone	(SFAZ)
Base Data Lay	vers		Λ
	lajor Roads Sealed	Drainage Perennia	
	lajor Roads Unsealed econdary Road Sealed	Drainage Non Pere	
	econdary Road Unsealed	Hydro-Line Non P	erennial
ų	ocal Road Sealed	Contour (100m)	
	ocal Road Unsealed	Contour (10m)	
	ocal Road Unspecified	Map Display Area	
	WD Track Unspecified	Local Governmen	t Area
	leavy Rail	Crown Land	
	light Rail	State Forests	
<u> </u>	Heavy Rail Siding	National Park	
*Note – Some !	base data layers may i	not be displayed on map	
	8 1.2 1.6	ior on anabiayed on map	
	_		
	K	m @ A0	

The Blue Mountains BFMC makes every effort to ensure the quality of the information available on this map. Before relying on the information on this map, users should carefully evaluate its accuracy, completeness and relevance for their purposes, and should obtain any appropriate professional advice relevant to their particular circumstances. The Blue Mountains BFMC can not guarantee and assumes no legal liability or responsibility for the accuracy, currency or completeness of the information. Copyright: Blue Mountains BFMC 2016.

... of Blue Mountains BFMC. Authorized by ... Date created: Wednesday, 11 May 2016



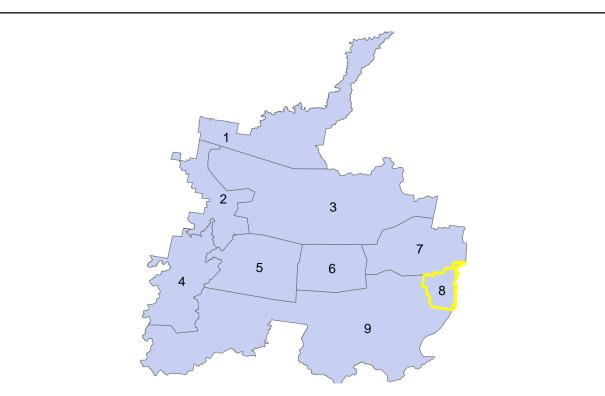
Blaxland - Map Display Area Map 8 of 9

This Bush Fire Risk Management Plan (BFRMP) has been prepared by the Blue Mountains Bush Fire Management Committee (BFMC) pursuant to section 52 of the *Rural Fires Act 1997*.

The **aim** of this BFRMP is to reduce the adverse impact of bush fires on life, property and the environment.

The objectives of this BFRMP are to:
reduce the number of human-induced bush fire ignitions that cause damage to life, property or the environment;
manage fuel to reduce the spread and intensity of bush fires while minimising environmental/ecological impacts;
reduce the community's vulnerability to bush fires by improving its preparedness; and
effectively contain fires with a potential to cause damage to life, property and the environment.

This map forms part of the BFRMP for the Blue Mountains BFMC, covering the local government area(s) of Blue Mountains. It should be viewed in conjunction with the accompanying BFRMP document which provides further details on the BFMC area, the assets assessed and the risk assessment process used.



Review

Under the *Rural Fires Act 1997* this plan must be reviewed and updated within each successive five year period following the constitution of the BFMC. The Blue Mountains BFMC will also review this plan as necessary. This may be triggered by a range of circumstances, including but not limited to: - changes to the BFMC area, organisational reponsibilities or legislation; - changes to the bush fire risk in the area; or

following a major fire event.
 Assets

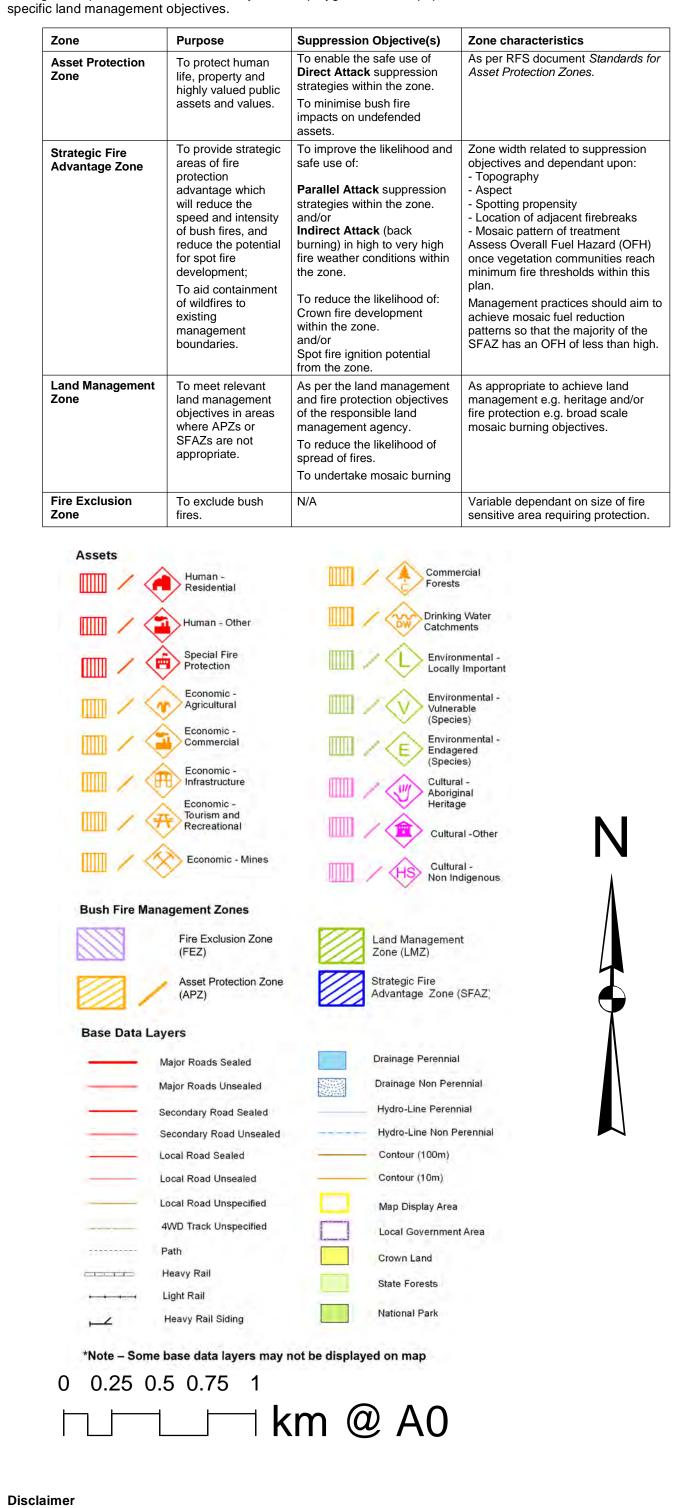
This BFRMP identifies the assets that are considered by the Blue Mountains BFMC and community to be at risk from bush fires, assesses the bush fire risk to each asset and assigns treatments designed to mitigate the risk. Assets in the BFMC area identified as requiring treatments are listed in the assets table. Other assets within the BFMC area that were assessed as not requiring treatments within the life of this plan are listed in the appendix to the BFRMP document. The Map Ref number "NA" denotes non-spatial assets.

Specific treatments assigned to assets in the Blue Mountains area are listed in the treatments table and linked to the assets which they are designed to protect. Standard BFMC wide treatments (i.e. not linked to a specific asset) which occur on an ongoing basis within the BFMC area are: - reviewing the bush fire prone land map;

ensuring developments in the bush fire prone land comply with Planning for Bush Fire Protection;
using the Local Environment Plan/s (LEPs) to control development in areas with a bush fire risk;

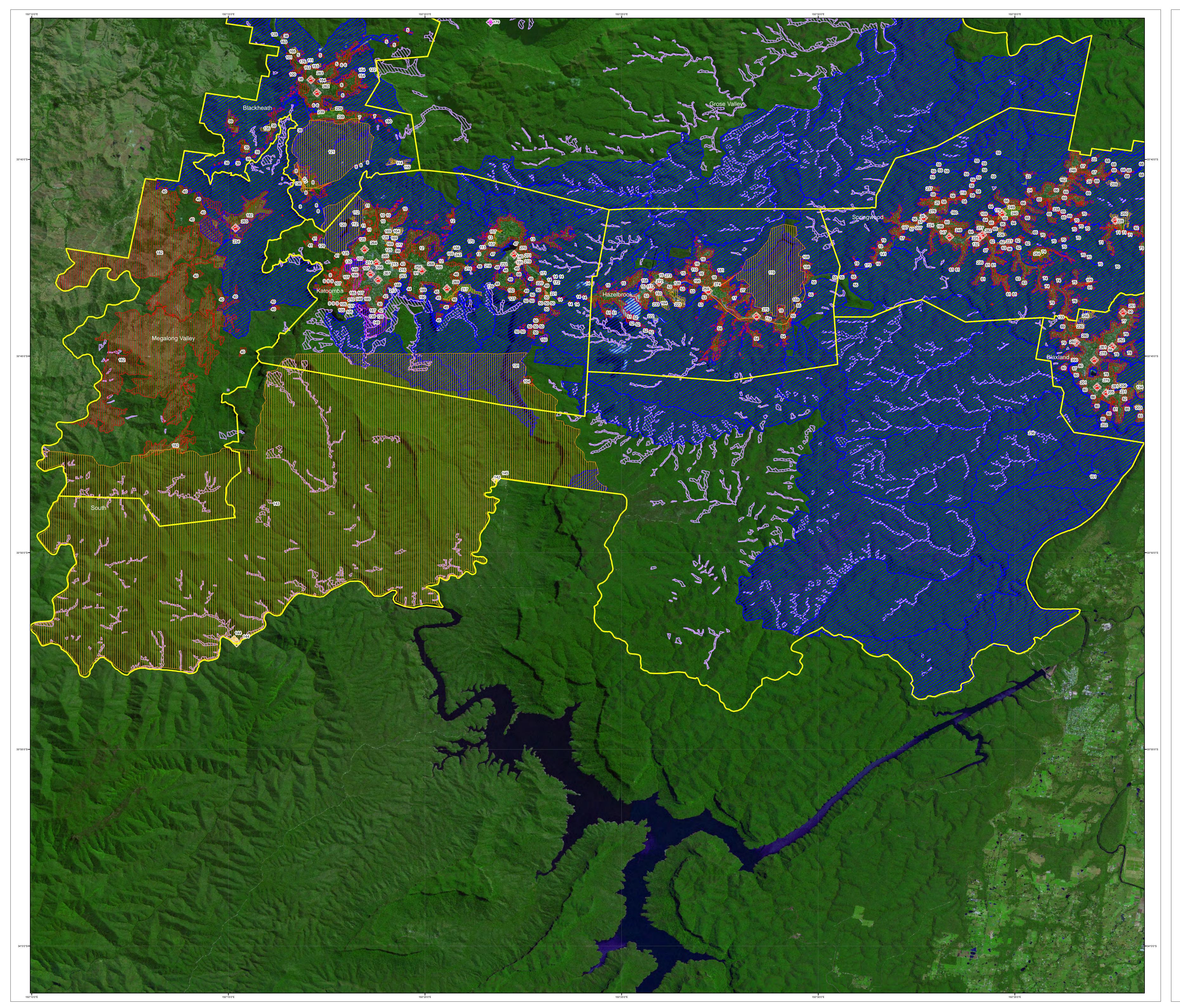
- varying the standard bush fire danger period as required;requiring permits during bush fire danger periods
- prosecution of arsonists/offendersinvestigation of bush fire cause;
- normal fire suppression activities;
 assessing and managing compliance with strategic fire-fighting resource allocation management systems;
- preparation of a S52 Operations Coordination Plan;
 fire management plans or plans of management; and

bush fire hazard complaints.
 Note on LMZ: All areas not specifically mapped as an APZ, SFAZ or FEZ are considered as LMZ for this risk management plan. For areas identified by an LMZ polygon on the map, please refer to the BFRMP document for the



The Blue Mountains BFMC makes every effort to ensure the quality of the information available on this map. Before relying on the information on this map, users should carefully evaluate its accuracy, completeness and relevance for their purposes, and should obtain any appropriate professional advice relevant to their particular circumstances. The Blue Mountains BFMC can not guarantee and assumes no legal liability or responsibility for the accuracy, currency or completeness of the information. Copyright: Blue Mountains BFMC 2016.

Authorized by of Blue Mountains BFMC. Date created: Wednesday, 11 May 2016



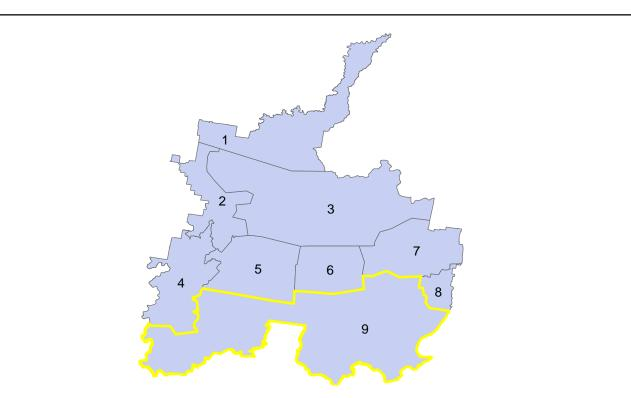
South - Map Display Area Map 9 of 9

This Bush Fire Risk Management Plan (BFRMP) has been prepared by the Blue Mountains Bush Fire Management Committee (BFMC) pursuant to section 52 of the *Rural Fires Act 1997*.

The **aim** of this BFRMP is to reduce the adverse impact of bush fires on life, property and the environment.

The **objectives** of this BFRMP are to: - reduce the number of human-induced bush fire ignitions that cause damage to life, property or the environment; - manage fuel to reduce the spread and intensity of bush fires while minimising environmental/ecological impacts; - reduce the community's vulnerability to bush fires by improving its preparedness; and - effectively contain fires with a potential to cause damage to life, property and the environment.

This map forms part of the BFRMP for the Blue Mountains BFMC, covering the local government area(s) of Blue Mountains. It should be viewed in conjunction with the accompanying BFRMP document which provides further details on the BFMC area, the assets assessed and the risk assessment process used.



Review

Under the *Rural Fires Act 1997* this plan must be reviewed and updated within each successive five year period following the constitution of the BFMC. The Blue Mountains BFMC will also review this plan as necessary. This may be triggered by a range of circumstances, including but not limited to: - changes to the BFMC area, organisational reponsibilities or legislation; - changes to the bush fire risk in the area; or

following a major fire event.
 Assets

Assets This BFRMP identifies the assets that are considered by the Blue Mountains BFMC and community to be at risk from bush fires, assesses the bush fire risk to each asset and assigns treatments designed to mitigate the risk. Assets in the BFMC area identified as requiring treatments are listed in the assets table. Other assets within the BFMC area that were assessed as not requiring treatments within the life of this plan are listed in the appendix to the BFRMP document. The Map Ref number "NA" denotes non-spatial assets. **Treatments**

Specific treatments assigned to assets in the Blue Mountains area are listed in the treatments table and linked to the assets which they are designed to protect. Standard BFMC wide treatments (i.e. not linked to a specific asset) which occur on an ongoing basis within the BFMC area are: - reviewing the bush fire prone land map;

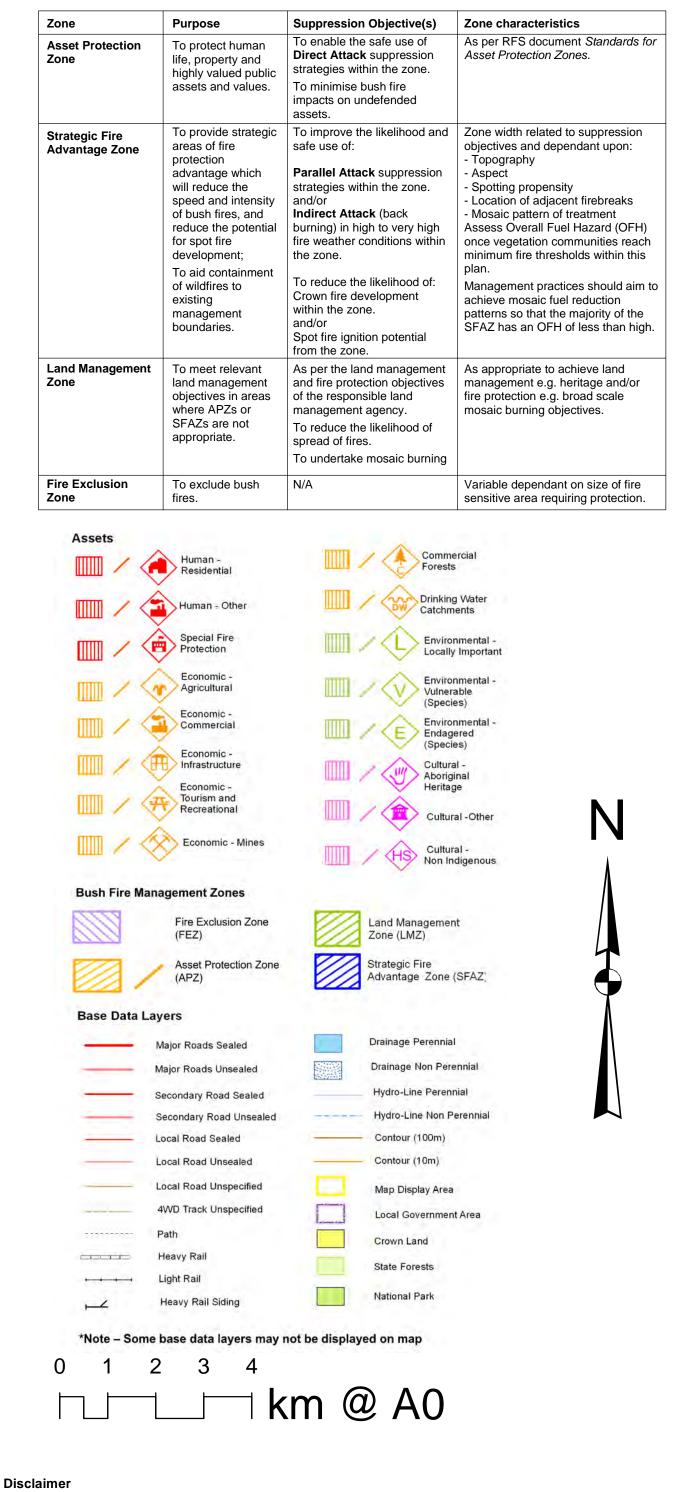
ensuring developments in the bush fire prone land comply with Planning for Bush Fire Protection;
using the Local Environment Plan/s (LEPs) to control development in areas with a bush fire risk;

- varying the standard bush fire danger period as required;
 requiring permits during bush fire danger periods
- prosecution of arsonists/offendersinvestigation of bush fire cause;

normal fire suppression activities;
assessing and managing compliance with strategic fire-fighting resource allocation management systems;
preparation of a S52 Operations Coordination Plan;

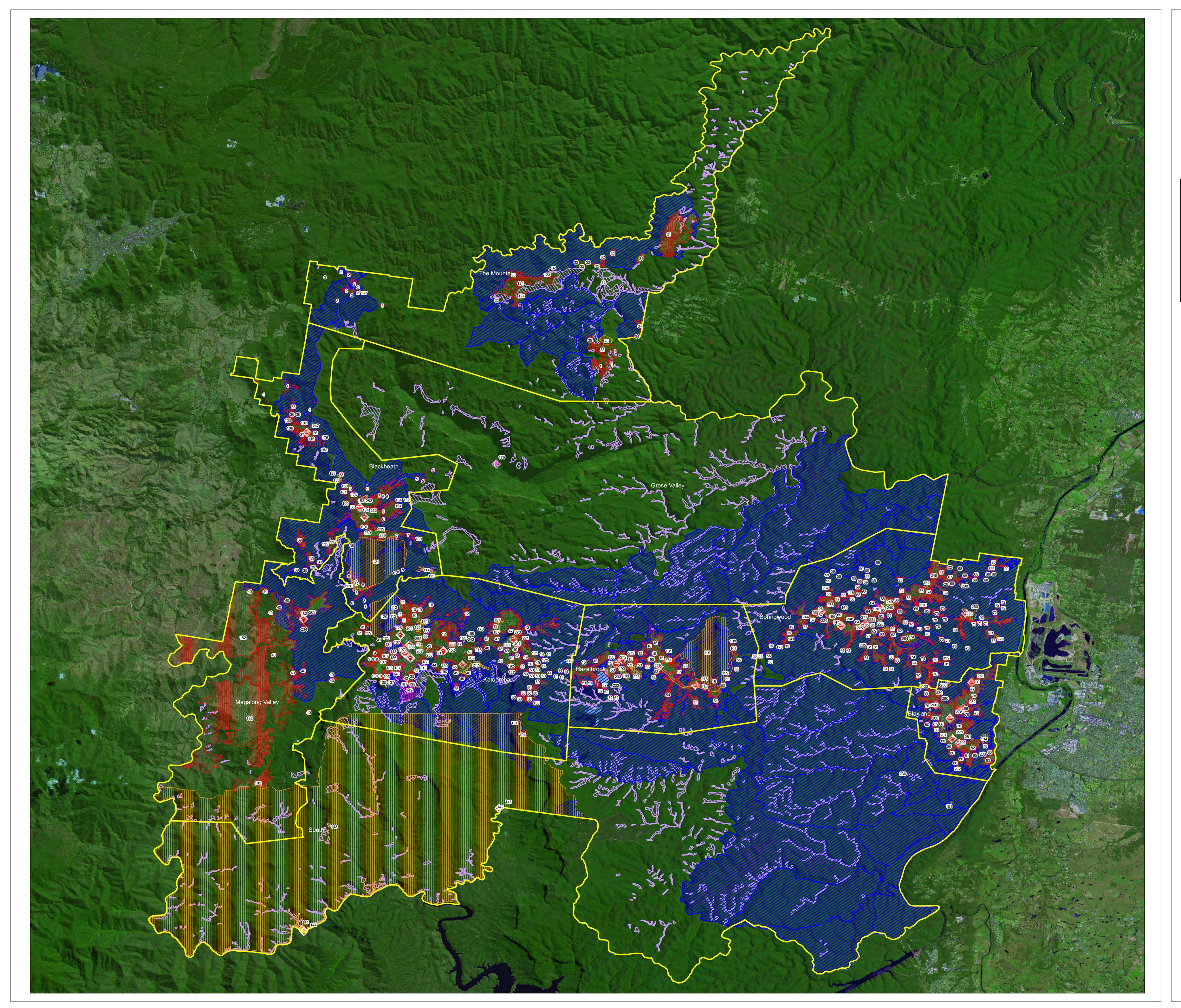
fire management plans or plans of management; and
bush fire hazard complaints.

Note on LMZ: All areas not specifically mapped as an APZ, SFAZ or FEZ are considered as LMZ for this risk management plan. For areas identified by an LMZ polygon on the map, please refer to the BFRMP document for the specific land management objectives.



The Blue Mountains BFMC makes every effort to ensure the quality of the information available on this map. Before relying on the information on this map, users should carefully evaluate its accuracy, completeness and relevance for their purposes, and should obtain any appropriate professional advice relevant to their particular circumstances. The Blue Mountains BFMC can not guarantee and assumes no legal liability or responsibility for the accuracy, currency or completeness of the information. Copyright: Blue Mountains BFMC 2016.

Authorized by of Blue Mountains BFMC. Date created: Wednesday, 11 May 2016



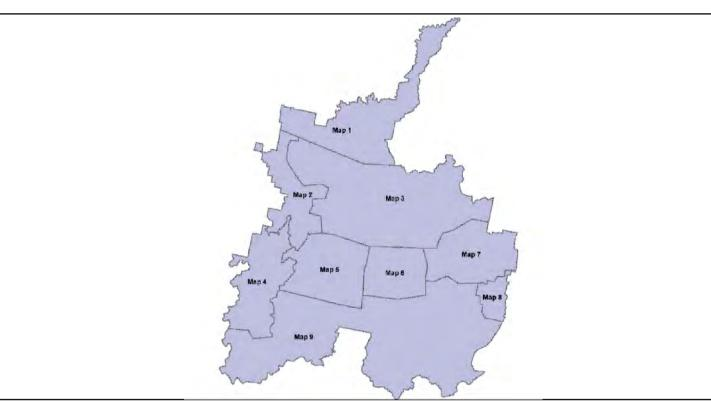
BFMC Overview - Map Display Area Map 10 of 10

This Bush Fire Risk Management Plan (BFRMP) has been prepared by the Blue Mountains Bush Fire Management Committee (BFMC) pursuant to section 52 of the *Rural Fires Act 1997*.

The **aim** of this BFRMP is to reduce the adverse impact of bush fires on life, property and the environment.

The **objectives** of this BFRMP are to: reduce the number of human-induced bush fire ignitions that cause damage to life, property or the environment;
manage fuel to reduce the spread and intensity of bush fires while minimising environmental/ecological impacts;
reduce the community's vulnerability to bush fires by improving its preparedness; and
effectively contain fires with a potential to cause damage to life, property and the environment.

This map forms part of the BFRMP for the Blue Mountains BFMC, covering the local government area of the Blue Mountains. It should be viewed in conjunction with the accompanying BFRMP document which provides further details on the BFMC area, the assets assessed and the risk assessment process used.



Review

Neview
Under the *Rural Fires Act 1997* this plan must be reviewed and updated within each successive five year period following the constitution of the BFMC. The Blue Mountains BFMC will also review this plan as necessary. This may be triggered by a range of circumstances, including but not limited to:

changes to the BFMC area, organisational reponsibilities or legislation;
changes to the bush fire risk in the area; or

- following a major fire event.

Assets This BFRMP identifies the assets that are considered by the Blue Mountains BFMC and community to be at risk from bush fires, assesses the bush fire risk to each asset and assigns treatments designed to mitigate the risk. Assets in the BFMC area identified as requiring treatments are listed in the assets table. Other assets within the BFMC area that were assessed as not requiring treatments within the life of this plan are listed in the appendix to the BFRMP

document. The Map Ref number "NA" denotes non-spatial assets. Treatments

Treatments
Specific treatments assigned to assets in the Blue Moutains BFMC area are listed in the treatments table and linked to the assets which they are designed to protect. Standard BFMC wide treatments (i.e. not linked to a specific asset) which occur on an ongoing basis within the BFMC area are:

reviewing the bush fire prone land map;
ensuring developments in the bush fire prone land comply with Planning for Bush Fire Protection;
using the Local Environment Plan/s (LEPs) to control development in areas with a bush fire risk;
varying the standard bush fire danger period as required;
requiring permits during bush fire danger periods
prosecution of arsonists/offenders
investigation of bush fire cause;
normal fire suppression activities;
assessing and managing compliance with strategic fire-fighting resource allocation management systems;

normal file suppression activities,
 assessing and managing compliance with strategic fire-fighting resource allocation management systems;
 preparation of a S52 Operations Coordination Plan;
 fire management plans or plans of management; and
 bush fire hazard complaints.

Note on LMZ: All areas not specifically mapped as an APZ, SFAZ or FEZ are considered as LMZ for this risk management plan. For areas identified by an LMZ polygon on the map, please refer to the BFRMP document for the specific land management objectives.

Zone	Purpose	Suppression Objective(s)	Zone characteristics				
Asset Protection Zone	To protect human life, property and highly valued public assets and values.	To enable the safe use of Direct Attack suppression strategies within the zone. To minimise bush fire impacts on undefended assets.	As per RFS document Standards for Asset Protection Zones.				
Strategic Fire Advantage Zone	To provide strategic areas of fire protection advantage which will reduce the speed and intensity of bush fires, and reduce the potential for spot fire development; To aid containment of wildfires to existing management boundaries.	To improve the likelihood and safe use of: Parallel Attack suppression strategies within the zone. and/or Indirect Attack (back burning) in high to very high fire weather conditions within the zone. To reduce the likelihood of: Crown fire development within the zone. and/or Spot fire ignition potential from the zone.	Zone width related to suppression objectives and dependant upon: - Topography - Aspect - Spotting propensity - Location of adjacent firebreaks - Mosaic pattern of treatment Assess Overall Fuel Hazard (OFH) once vegetation communities reach minimum fire thresholds within this plan. Management practices should aim to achieve mosaic fuel reduction patterns so that the majority of the SFAZ has an OFH of less than high.				
Land Management Zone	To meet relevant land management objectives in areas where APZs or SFAZs are not appropriate.	As per the land management and fire protection objectives of the responsible land management agency. To reduce the likelihood of spread of fires. To undertake mosaic burning	As appropriate to achieve land management e.g. heritage and/or fire protection e.g. broad scale mosaic burning objectives.				
Fire Exclusion Zone	To exclude bush fires.	N/A	Variable dependant on size of fire sensitive area requiring protection.				
Assets	Human - Residential Human - Ot Special Fire Protection Economic - Commercia Economic - Infrastructu Economic - Tourism and Recreationa	ther	Commercial Forests Drinking Water Catchments Environmental - Locally Important Culturable (Species) Environmental - Endagered (Species) Cultural - Aboriginal Heritage Cultural -Other				
	\sim		Non Indigenous				
Bush Fi	ire Management Zon	es					
	Fire Exclusio (FEZ)	Zor	nd Management ne (LMZ)				
	Asset Protect (APZ)		ategic Fire /antage Zone (SFAZ)				

	(APZ)
Base Dat	ta Layers
	 Major Roads Sea
	Major Roads Uns
	- Secondary Road

Secondary Road Unsealed

Local Road Sealed

Local Road Unsealed

Local Road Unspecified

4WD Track Unspecified



Path Heavy Rail State Forests Light Rail National Park Heavy Rail Siding

*Note – Some base data layers may not be displayed on map

Disclaimer

The Blue Mountains BFMC makes every effort to ensure the quality of the information available on this map. Before relying on the information on this map, users should carefully evaluate its accuracy, completeness and relevance for their purposes, and should obtain any appropriate professional advice relevant to their particular circumstances. The Blue Mountains BFMC can not guarantee and assumes no legal liability or responsibility for the accuracy, currency or completeness of the information. Copyright: Blue Mountains BFMC 2016 Year.

.. of Blue Mountains BFMC. Authorized by ... Date created: 10/05/2016

BFRR version 2.1.25 Version