

Bush Fire Survival Map



Grose Vale (Bowen Mountain)

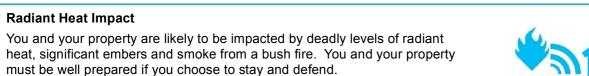
What is Your Bush Fire Threat?

Flame Impact

Radiant Heat Impact

You and your property are likely to be directly impacted by flame, deadly levels of radiant heat, significant embers and smoke from a bush fire. The risk of death and property destruction from bush fire is greatest within this zone. Leaving early is your safest option.









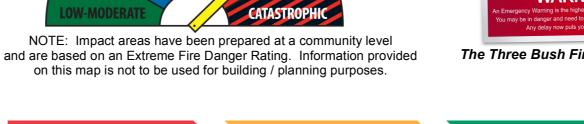
You and your property are likely to be impacted by low levels of radiant heat, significant embers and smoke from a bush fire. You and your property must be well prepared if you choose to stay and defend.



Be Aware Embers can cause fires kilometres from the main fire and can impact on houses up to one hour before the fire arrives and several hours after ther fire has passed. It only takes one ember to ignite your house and property. Ensure that you and your property are well prepared and monitor your property carefully during a bush



PREPARE.



SURVIVE.



Stay informed about local fire conditions. Check the NSW RFS website or listen to the local emergency radio broadcaster for information on the Fire Danger Rating and Bushfire Alert Level.

Know the Fire Danger Rating

ADVICE WATCH AND ACT EMERGENCY WARNING

The Three Bush Fire Alert Levels.

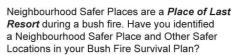
Your nearest NSP is located at:

KEEP YOURSELF INFORMED

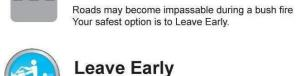
RTA Traffic Info Line: 132 701

Londonderry

Carrington Park, carrington Road









Base Data: LPMA Casastre and Topo Database

Emergency Local Broadcaster ABC Local Radio 702 AM ABC National Radio 576 AM

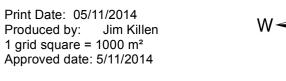
www.facebook.com/nswrfs www.twitter/nswrfs



Map Projetion: GCS GDA 1994

PRODUCTION INFORMATION

Print Date: 05/11/2014 Produced by: Jim Killen 1 grid square = 1000 m²



Leaving early means leaving LONG before a bush fire is

should leave early in the morning or even the night before.

in your area. On days of Catastrophic fire danger you

www.rfs.nsw.gov.au WARNING INFORMATION

- 1. This map has been prepared by the NSW Rural Fire Service ("The Service") using data supplied to it by other agencies and entities. See the "Data Dictionary" for further information about the sources of this data.
- 2. The Service has not verified or checked the data used to prepare this map. The map may contain errors and omissions. The Service has not made any attempt to ground truth the map.
- 3. There will be a margin of error in relation to the location of features recorded on the map. The Service is unable to specify the extent or magnitude of that margin of error.
- 4. Significant changes may have occurred; i. In the time between which the data was originally collected and the map produced; and ii. Since the map was produced
- 5. Users must, wherever possible, ground truth the map before relying on it or the accuracy of the map or the information recorded on the map for any purpose. 6. The Service accepts no responsibility for any injury loss or damage arising from the use of this map or any errors or
- omissions in the information recorded on the map.