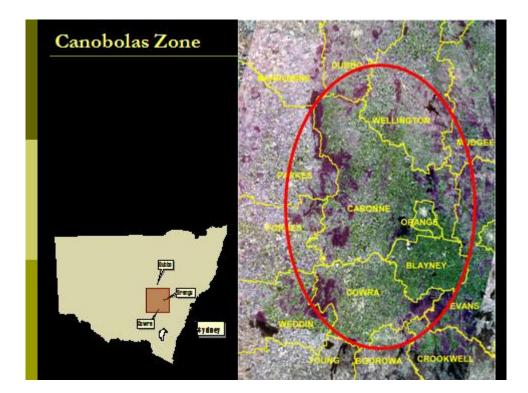
# Canobolas Zone Bush Fire Management Committee



# Bush Fire Risk Management Plan

GOAL: OUR AGENCIES, VOLUNTEERS AND BRIGADES WILL PROTECT OUR COMMUNITY FROM FIRES AND OTHER EMERGENCIES AND AIM TO PREVENT THEM FROM BECOMING DISASTERS THAT WOULD SEVERELY IMPACT ON OUR PEOPLE, FAMILIES, FRIENDS, OUR ASSETS AND THE LANDSCAPE.

TARGET: TO MAINTAIN A ROLLING LEVEL OF HAZARD REDUCTION THAT IS AT LEAST 7 TIMES GREATER THAN THE AREA LOST FROM WILDFIRE, I.E. 7 HECTARES OF HAZARD REDUCTION FOR EVERY HECTARE LOST FROM WILDFIRE. (THE ROLLING AVERAGE COMMENCED IN 2004/2005 AND IS UPDATED ANNUALLY AS WILDFIRES OCCUR AND HAZARD REDUCTION IS IMPLEMENTED)

"WHERE RISK MANAGEMENT IS OUR PASSION AND HAZARD REDUCTION IS OUR PRIORITY"

## Table of Contents

Glossary	7
Chapter 1. Introduction	9
1.1 Background	9
1.2 Aim and Objectives	9
1.3 Scope and Purpose of Plan	9
<ul> <li>1.4 Description of the Canobolas Zone BFMC Area</li> <li>1.4.1 Location and land tenure</li> <li>1.4.2 Climate and bush fire season</li> <li>1.4.3 Population and demographic information</li> <li>1.4.4 History of bush fire frequency and ignition cause</li> </ul>	10 10 10 11 11
Chapter 2. Identifying and Assessing the Bush Fire Risk	12
2.1 Process	12
2.2 Communication and Consultation	12
<ul> <li>2.3 Identifying the Bush Fire Risk</li> <li>2.3.1 Assets</li> <li>2.3.2 Assessing the Bush Fire Risk - Consequence</li> <li>2.3.3 Assessing the Bush Fire Risk - Likelihood</li> <li>2.3.4 Identifying the level of risk</li> <li>2.3.5 Evaluating the Bush Fire Risk</li> <li>2.3.6 Prioritising Treatments</li> <li>2.3.7 Risk Acceptability</li> </ul>	<b>13</b> 13 14 15 15 15 15 15 15
Chapter 3. Treating the Risk	17
3.1 Bush Fire Management Zones	17
3.2 BFMC Wide Treatments	19
3.3 Asset Specific Treatments	21
3.4 Fire Thresholds	22
3.5 Annual Works Programs	23
3.6 Implementation	23
3.7 Fire Trails	23
Chapter 4. Performance Monitoring and Reviewing	24
4.1 Review	24
4.2 Monitoring	24
4.3 Reporting	24
4.4 Performance Measurements	24
<b>4.5 Canobolas Zone Performance Measures</b> 4.5.1 Canobolas Zone Annual Targets	<b>24</b> 25
Appendix 1 Community Participation Strategy	28
Canobolas Zone "Gum Tree" meeting consultation	30
Appendix 2 Asset Register	31

Appendix 3 Treatment Register	57
Appendix 4 Maps	149
Appendix 5 Supporting Documents	152
4.6 Asset Protection Zones (APZ)	154
Strategic Fire Advantage Zones (SFAZ)	155
Land Management Zones	156
LMZ General	157
LMZ Agricultural LMZ Pine	<b>158</b> 159

## List of Tables

List of Figures	
Table 3.2 Asset specific treatments used in the Canobolas Zone BFMC area	21
Table 3.1 Bush Fire Management Zones: Purpose, objectives and characteristics	18
Table 1.1 Land Tenure	10

Figure 2.1 Overview of the risk assessment process	
Figure A1.1 The Community Engagement Spectrum	

Annex A to Bush Fire Coordinating Committee Policy No. 1/2008 Bush Fire Risk Management

#### Authorisation

In accordance with Part 3 Division 4 of the Rural Fires Act 1997, this Draft Plan has been prepared by the Canobolas Zone Bush Fire Management Committee and has been endorsed at the BFMC meeting on 26 May 2016 for submission to the Bush Fire Coordinating Committee.

Recommended

P.B. WRIGHT. PB WMght.

Chairperson Canobolas Zone Bush Fire Management Committee



Approved

# Amendment List

Amendment		Entered		
Number	Date	Signature	Date	

## Glossary

**Assets:** anything valued by the community which includes houses, crops, heritage buildings and places, infrastructure, the environment, businesses, and forests, that may be at risk from bush fire.

Bush Fire: a general term used to describe fire in vegetation, includes grass fire.

**Bush Fire Hazard:** the potential severity of a bush fire, which is determined by fuel load, fuel arrangement and topography under a given climatic condition.

**Bush Fire Risk:** the chance of a bush fire igniting, spreading and causing damage to the community or the assets they value.

**Bush Fire Risk Management:** a systematic process that provides a range of treatments which contribute to the well being of communities and the environment, which suffer the adverse effects of wildfire/bush fire.

**Bush Fire Threat:** potential bush fire exposure of an asset due to the proximity and type of a hazard and the slope on which the hazard is situated.

**Community Protection Plan:** a fine scale document that consists of a Bush Fire Survival Map, a Bush Fire Preparation Map and an Operational Brigade Map.

**Consequence:** outcome or impact of a bush fire event.

**Fire Fighting Authorities:** the NSW Rural Fire Service, NSW Fire Brigades, the National Parks and Wildlife Service and Forests NSW.

**Likelihood:** the chance of a bush fire igniting and spreading.

**Major Bush Fire:** A bush fire which requires the attendance of multiple brigades, or causes damage to property or injury to one or more persons.

**Display area:** geographic area determined by the Bush Fire Management Committee which is used to provide a suitable area and scale for community participation and mapping display purposes.

**Recovery costs:** the capacity of an asset to recover from the impacts of a bush fire.

**Risk Acceptance:** an informed decision to accept the consequences and the likelihood of a particular risk.

**Risk Analysis:** a systematic process to understand the nature of and to deduce the level of risk.

**Risk Assessment:** the overall process of risk identification, risk analysis and risk evaluation.

**Risk Identification:** the process of determining what, where, when, why, and how something could happen.

Risk Treatment: the process of selection and implementation of measures to modify risk.

**Vulnerability:** the susceptibility of an asset to the impacts of bush fire.

# Chapter 1. Introduction

## 1.1 Background

Under the *Rural Fires Act 1997* the Bush Fire Coordinating Committee (BFCC) must constitute a Bush Fire Management Committee (BFMC) for each area in the State, which is subject to the risk of bush fires. Each BFMC is required to prepare and submit to the BFCC a draft Bush Fire Risk Management Plan (BFRMP).

A BFRMP is a strategic document that identifies community assets at risk and sets out a five-year program of coordinated multi-agency treatments to reduce the risk of bush fire to the assets. Treatments may include such things as hazard reduction burning, grazing, community education, fire trail maintenance and establishing community fireguard groups.

Annual programs to implement the treatments identified in this Plan will be undertaken by the relevant land managers and fire fighting authorities.

In exercising its functions under the *Rural Fires Act 1997*, including the preparation of a draft BFRMP, the Canobolas Zone BFMC is required to have regard to the principles of ecologically sustainable development (ESD).

This document and the accompanying maps together form the BFRMP for the Canobolas Zone BFMC area.

This BFRMP has been prepared by the Canobolas Zone BFMC and covers both public and private lands. This BFRMP must be reviewed and updated within each successive five-year period from the constitution of the BFMC.

The BFCC recognises that climate change has the potential to increase bush fire risk. The risk assessment process applied in this BFRMP is based on current climatic conditions. The BFCC will monitor information on climate change and will modify the process when necessary.

## 1.2 Aim and Objectives

The **aim** of this BFRMP is to minimise the risk of adverse impact of bush fires on life, property and the environment.

The **objectives** of this BFRMP are to:

- reduce the number of human-induced bush fire ignitions that cause damage to life, property and the environment;
- manage fuel to reduce the rate of spread and intensity of bush fires, while minimising environmental/ecological impacts;
- reduce the community's vulnerability to bush fires by improving its preparedness; and
- effectively contain fires with a potential to cause damage to life, property and the environment.

In addition, the Canobolas Zone BFMC seeks to undertake an analysis, evaluation and treatment of bush fire risk across the BFMC area on a tenure blind basis as well as fostering ongoing community consultation and collaboration.

## 1.3 Scope and Purpose of Plan

This Plan has supporting documents being the *Canobolas Zone Brigade Threat Area Map* and *Description of Bush Fire Management Zones in the Canobolas Zone BFRMP*. These are local documents that are supplementary to the Canobolas Zone BFRMP and are contained in Appendix 5. The *Canobolas Zone Fire Threshold Map* also forms an important part of this Plan which is provided in Appendix 4.

The purpose of this BFRMP is to provide a strategic level document which:

- Identifies the level of bush fire risk across the Canobolas Zone BFMC area.
- Records treatment strategies identified by the BFMC, including the location of Bush Fire Management Zones, which will be implemented to manage the bush fire risk.
- Records the agencies responsible for implementing the treatment strategies.
- Provides a process to prioritise treatments and monitor the progress of the implementation program over the life of the Plan.

## 1.4 Description of the Canobolas Zone BFMC Area

#### 1.4.1 Location and land tenure

The Canobolas Zone BFMC area is located in the Central Ranges of New South Wales and includes the Local Government areas of Blayney, Orange, Cabonne and Cowra.

The area covered by the Canobolas Zone BFMC is **1,062,057** hectares and includes the land tenures outlined in Table 1.1.

Land Manager	% of BFMC area
National Parks & Wildlife Service	4.22%
Forestry Corporation of NSW	2.37%
Department of Lands	0.37%
Local Government	0.24%
Private	92.76%
State Rail	0.03%
RMS	0.001%

#### Table 1.1 Land Tenure

#### 1.4.2 Climate and bush fire season

The typical / average climate in the Canobolas Zone BFMC area is split into two distinct areas. The eastern tablelands country has a higher rainfall and later growing season compared to the slopes to the west. Rainfall is spread throughout the year and there is no clear pattern of winter or summer dominance. The bush fire season runs from October to March each year with the main danger period occurring between December and February.

Prevailing weather conditions associated with the bush fire season in the Canobolas Zone BFMC area are north-westerly winds accompanied by high daytime temperatures and low relative humidity. There are also frequent dry lightning storms occurring during the bush fire season.

## **1.4.3 Population and demographic information**

The population of the Canobolas Zone BFMC area is approximately 72,300 people. The major population centres are Orange, Cowra, Blayney, Molong, Canowindra, Manildra, Cumnock, Eugowra, Yeoval, Millthorpe and Woodstock. The following issues have been identified within the Canobolas Zone BFMC area as potentially impacting on the ability of certain sections of the community to prepare themselves for bush fire: general community apathy that fires will not happen to them (this is evidenced by the low percentage of the population that have Bush Fire Survival Plans) and the ageing of the population with fewer young people volunteering to protect their community than has occurred during previous generations.

#### **1.4.4 History of bush fire frequency and ignition cause**

The Canobolas Zone BFMC area has on average 300 to 500 incidents per year. Of these incidents approximately 200 bush and grass fires. All these have the potential to be major fires and 95% are usually contained to less than 10 hectares. Approximately 10 fires each year are considered major fires based on their potential and the fire danger rating applicable on the day.

The fire history has been compiled for Canobolas Zone BFMC area is based primarily on National Parks and Wildlife Service and State Forest's datasets. These were supplemented with anecdotal evidence from the community. Fire history from 1942-43 to the present is stored as a spatial GIS layer and updated annually.

It is recognised that whilst the fire history is not perfect it is biased toward fires in forested areas and larger fires. Historically the smaller fires in grass lands have often not been recorded and the data shows a bias against these events. All significant, large fire events since 1942-43 have been accounted for in the spatial layer.

The main sources of ignition in the Canobolas Zone BFMC area are lightening strikes, electrical infrastructure failures, arson, machinery, vehicles and welding / grinding activities.

# Chapter 2. Identifying and Assessing the Bush Fire Risk

## 2.1 Process

The Australia/New Zealand Standard *AS/NZS 4360: 2004 Risk Management* was used as the basis for the risk assessment process. See Figure 2.1 for the steps involved. For a detailed description of the process undertaken see the Bush Fire Risk Management Planning Guidelines for Bush Fire Management Committees on the NSW RFS website: <u>www.rfs.nsw.gov.au</u>.

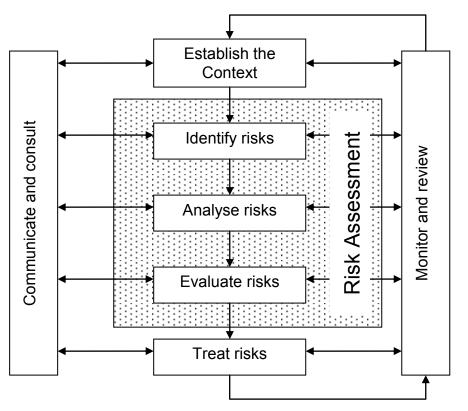


Figure 2.1 Overview of the risk assessment process

## 2.2 Communication and Consultation

Community participation is an integral part of risk management. The Community Participation Strategy involved developing and implementing a process to address the needs, issues and concerns of stakeholders within the BFMC area in regards to the BFRMP. See Appendix 1 for the Community Participation Strategy used by the Canobolas Zone BFMC in preparing this BFRMP.

The Canobolas Zone BFMC has a strong commitment to the community consultation process. Traditionally community participation was seen as "informing" the public of a predetermined decision. The BFMC has taken the approach of "collaborating" with and involving the community in developing alternatives and identifying the preferred solution.

The Canobolas Zone BFMC determined it was necessary to gather local knowledge and experience to assist in the risk planning process. This included fire history, brigade knowledge and identification of community and environmental assets.

As a result of this consultation an ownership of the BFRMP was developed by the whole community.

## 2.3 Identifying the Bush Fire Risk

Identifying the level of bush fire risk firstly involved identifying important community assets considered to be at risk from bush fire in the Canobolas Zone BFMC area, and then assessing the likelihood and consequence ratings.

#### 2.3.1 Assets

BFMC members and the community, including NSW RFS volunteers, identified assets within the Canobolas Zone BFMC area that they believed were at risk of bush fire.

The assets were divided into four asset types:

#### Human settlement

- Residential areas including urban bushland interface areas and rural properties;
- Special Fire Protection areas including schools, hospitals, nursing homes, and tourist facilities; and
- Other human settlement areas including commercial and industrial areas where distinct from major towns.
- Neighbourhood Safer Place (NSP) is defined by the *Rural Fires Act 1997* as *land or a building designated as a neighbourhood safer place under section 62C*. NSPs provide a place of last resort for people during a bush fire. All designated NSP locations for NSW are available at www.rfs.nsw.gov.au.

#### **Economic**

- Agricultural; e.g. major silos, regional saleyards, cropping/grazing land;
- Commercial/industrial e.g. major industries, waste treatment plants, sawmills;
- Infrastructure e.g. large power lines, gas pipelines, railway lines, electricity substations, communication facilities;
- Tourist and recreational e.g. tourist sites and facilities, resorts, retreats;
- Mines;
- Commercial forests e.g. pine plantations, eucalypt plantations and commercial native forests.
- Drinking water catchments.

#### **Environmental**

- Threatened species, populations and ecological communities and Ramsar wetlands;
- Locally important species and ecological communities, such as species and ecological communities especially sensitive to fire.

#### <u>Cultural</u>

• Aboriginal significance – Aboriginal places and items of significance;

- Non-indigenous heritage places and items arising from the early occupation of NSW by European or other non-indigenous settlers; and
- Other cultural assets community halls, clubs and recreational facilities.

Each community within the Canobolas Zone BFMC area contains a different mix of the various assets identified above.

See Appendix 2 for the full list of assets in the Canobolas Zone BFMC area. See Map 1 for the location of assets to be treated under this BFRMP.

#### 2.3.2 Assessing the Bush Fire Risk - Consequence

Once the assets were identified, the consequence of a bush fire impacting on these assets was assessed.

See Appendix 2 for the consequence ratings assigned to each asset identified in the Canobolas Zone BFMC area.

The different asset types had different assessment processes used to determine the consequence. These processes are identified below.

#### <u>Human settlement</u>

A potential fire behaviour model using vegetation type, slope and separation distance was used to produce a threat rating for human settlement assets. The vulnerability of the asset to a bush fire was also assessed and a rating assigned. These ratings were then used to assess the consequence of a bush fire impacting upon a human settlement asset.

Special Fire Protection (SFP) assets were considered inherently more vulnerable to bush fire due to mobility capacity, knowledge or other issues relating to their inhabitants, (e.g. the elderly, infirm, children or tourists) and therefore stricter requirements for vulnerability assessment and rating were applied. Due to circumstances surrounding NSPs and their use during a bush fire, stricter requirements for vulnerability assessment and rating will also apply to these assets.

#### Economic

The level of economic impact e.g. local, regional or state, as well as the economic recovery costs (how long and complicated a financial recovery will be) of the asset were identified. These ratings were used to assess the consequence of a bush fire impacting upon an economic asset.

#### <u>Environmental</u>

Environmental assets with known minimum fire threshold were assessed to determine if they were at risk of a bush fire within the 5 year life of the BFRMP using fire history and fire threshold data. Those environmental assets which were within or above the fire threshold were not assessed in the BFRMP, as the negative impact of a fire within the 5 year period was determined as being low and may even be of benefit to the asset and surrounding habitat.

The vulnerability of an environmental asset was determined by its conservation status and its geographic extent (distribution across the landscape). Vulnerability and potential impact of bush fire were used to assess the consequence of a bush fire impacting upon an environmental asset.

#### <u>Cultural</u>

For non-indigenous historical, Aboriginal and other cultural assets a potential fire behaviour model using fuel load, slope and proximity was used to produce a threat rating. The physical vulnerability of the asset to a bush fire was also assessed. These ratings were then used to assess the consequence of a bush fire impacting upon a cultural asset.

## 2.3.3 Assessing the Bush Fire Risk - Likelihood

For all asset types the likelihood of a bush fire occurring was assessed. This involves considering fire history, including ignition cause and patterns, known fire paths, access, containment potential and potential fire run (size of the vegetated area). See Appendix 2 for the likelihood ratings assigned to each asset identified in the Canobolas Zone BFMC area.

## 2.3.4 Identifying the level of risk

The consequence and likelihood ratings were then used to identify the level of risk. See Appendix 2 for the risk ratings assigned to each asset identified in the Canobolas Zone BFMC area.

As a support document for this BFRMP, the *Canobolas Zone Brigade Bush Fire Threat Map* has been prepared by the BFMC. This map combines the risk to Human Settlement assets identified in Appendix 2 for a brigade to generate a risk rating for that area. This process has been applied to each brigade within the Canobolas Zone to depict the risk profile across the BFMC area. The purpose of this map is to assist in the communication of bush fire risk with stakeholders and has been included in Appendix 5 of the Plan.

## 2.3.5 Evaluating the Bush Fire Risk

Once the risk ratings for each asset were identified, they were evaluated to:

- a) confirm that risk levels identified in the risk analysis process are appropriate and reflect the relative seriousness of the bush fire risk;
- b) identify which assets require treatments; and
- c) identify treatment priorities.

## 2.3.6 Prioritising Treatments

No organisation has limitless resources to deal with adverse risk. It is therefore necessary to define priorities. The bush fire risk ratings determined were used to prioritise the risk treatments, i.e. areas of extreme risk were considered first for treatment, then very high, then high, then medium, then low.

#### 2.3.7 Risk Acceptability

Risks below a certain level were assessed as not requiring treatment within the life of this Plan. This is due to a combination of higher priority works taking precedence and the

ability to achieve works over the life of this Plan. Within the Canobolas Zone BFMC area the level of acceptability is medium. Areas of medium or low are likely to be managed by routine procedures. However, Non Indigenous Cultural Heritage items have a risk acceptability of high and specific treatments have only been allocated to the Extreme and Very High risk assets within this category.

All NSPs for a BFMC area will require ongoing treatment, where required, by the applicable land owner to ensure that the asset remains viable as a place of last resort for people during a bush fire. Therefore, all NSP assets are allocated specific treatments in this Plan, regardless of the level of bush fire risk identified and the risk acceptability nominated by the Canobolas Zone BFMC.

# **Chapter 3. Treating the Risk**

## 3.1 Bush Fire Management Zones

Bush Fire Management Zones were identified within the Canobolas Zone BFMC area and mapped (see Map 1). These zones identify the fire management intent for a specific area. See Table 3.1 for descriptions of the zones and their purposes. The four categories of Bush Fire Management Zones are:

- Asset Protection Zone (APZ);
- Strategic Fire Advantage Zone (SFAZ);
- Land Management Zone (LMZ); and
- Fire Exclusion Zone (FEZ).

Some of these zones (usually Land Management Zones) may be further classified within this category by the land manager, e.g. LMZ – Heritage Management Zone (NPWS).

In the Canobolas Zone BFMC area, Land Management Zones have been classified into three separate categories which includes:

- 1. LMZ General
- 2. LMZ Agricultural
- 3. LMZ Pine

LMZs General consists of timbered fire prone areas that are not otherwise identified as another type of Bush Fire Management Zone. Generally, these LMZs are managed on a cycle in line with the biodiversity thresholds of the vegetation types located within the BFMC area (see Table 3.3).

LMZ Agricultural covers non timbered agricultural land within the BFMC area that is not identified as APZ or SFAZ. This LMZ is managed for primary production and treatment strategies reflect normal agricultural practices that minimise the impact and threat of fire.

LMZ Pine applies to all commercial pine plantations throughout the BFMC area that are not identified as APZ or SFAZ. This LMZ has been identified in the Forestry Corporation NSW Plans of Management and have been incorporated into this BFRMP to create strong linkages between the two documents and ensure a consistent approach to the management of pine plantations. Some retained native vegetation within the pine plantations are identified as SFAZ for the purposes of the Bush Fire Environmental Assessment Code.

A local document has been prepared titled *Description of Bush Fire Management Zones in the Canobolas Zone BFRMP* which informs our land managers and the community on the purpose each Zone and the applicable treatment strategies. Making this information available to community members is particularly important in Canobolas Zone BFMC area as 92.7% of our landscape is privately owned. This is a supporting document to the BFRMP and has been included in Appendix 5.

Zone	Purpose	Suppression Objective(s)	Zone characteristics
Asset Protection Zone	To protect human life, property and highly valued public assets and values.	To enable the safe use of <b>Direct Attack</b> suppression strategies within the zone. To minimise bush fire impacts on undefended assets.	As per RFS document Standards for Asset Protection Zones.
Strategic Fire Advantage Zone	To provide strategic areas of fire protection advantage which will reduce the speed and intensity of bush fires, and reduce the potential for spot fire development; To aid containment of wildfires to existing management boundaries.	To improve the likelihood and safe use of: <b>Parallel Attack</b> suppression strategies within the zone. and/or <b>Indirect Attack</b> (back burning) in high to very high fire weather conditions within the zone. To reduce the likelihood of: Crown fire development within the zone. and/or Spot fire ignition potential from the zone	<ul> <li>Zone width related to suppression objectives and dependent upon:</li> <li>Topography</li> <li>Aspect</li> <li>Spotting propensity</li> <li>Location of adjacent firebreaks</li> <li>Mosaic pattern of treatment</li> <li>Assess Overall Fuel Hazard (OFH) once vegetation communities reach minimum fire thresholds within this Plan.</li> <li>Management practices should aim to achieve mosaic fuel reduction patterns so that the majority of the SFAZ has an OFH of less than high.</li> </ul>
Land Management Zone	To meet relevant land management objectives in areas where APZs or SFAZs are not appropriate.	As per the land management and fire protection objectives of the responsible land management agency. To reduce the likelihood of spread of fires. To undertake mosaic burning.	As appropriate to achieve land management e.g. heritage and/or fire protection e.g. broad scale mosaic burning objectives.
Fire Exclusion Zone	To exclude bush fires.	To exclude and prevent fire.	Variable dependant on size of fire sensitive area requiring protection.

#### Table 3.1 Bush Fire Management Zones: Purpose, objectives and characteristics

NB: OFH refers the Overall Fuel Hazard Guide as described in the document published by (Dept. of Sustainability and Environment 3<sup>rd</sup> ed. 1999 & NPWS version); State-wide procedures for assessment of fuel hazard will be developed in conjunction with the BFCC.

For the purpose of the Bush Fire Environmental Assessment Code:

- 1. Plantations that are approved under the *Plantations* & *Reafforestation Act* 1999 after closure of the public exhibition period for this BFRMP are considered to be identified in this BFRMP; and
- 2. Retained vegetation within the aforementioned plantations is considered to be a Strategic Fire Advantage Zone identified in the text of this BFRMP as long as it

meets the suppression objectives for SFAZs included in the BFRMP, and is not mapped or otherwise described as a Fire Exclusion Zone in the BFRMP.

#### 3.2 BFMC Wide Treatments

BFMC wide treatments are activities which reduce the overall bush fire risk within the BFMC area and are undertaken on an ongoing basis as part of normal business. These treatments are not linked to specific assets in the BFRMP, rather they are applied across all or part of the BFMC area as designated by legislation or agency policy. BFMC wide treatments include the following:

#### • Reviewing the bush fire prone land map

These maps identify bush fire prone land and are used to trigger whether a development application is assessed using *Planning for Bush Fire Protection*<sup>1</sup>.

• Ensuring developments in bush fire prone land comply with *Planning for Bush Fire Protection* 

This assessment process requires new applications for development to include bush fire protection measures.

• Using the Local Environment Plan/s (LEPs) to control developments in areas with a bush fire risk

LEPs can be used to exclude development in extreme bush fire risk areas or where bush fire protection measures cannot be incorporated.

#### • Varying the standard bush fire danger period as required

In years where the weather is particularly adverse the bush fire danger period may be brought in early or extended. This is assessed every year by the BFMC.

#### • Requiring permits during the bush fire danger period

In the bush fire danger period a fire safety permit is required to light a fire in the open. Permits specify conditions such as fire fighting equipment that must be on site, or restrict burns based on weather conditions.

#### • Prosecution of arsonists/offenders

Under the *Rural Fires Act 1997* persons may be prosecuted for breaching the conditions on a fire permit, lighting a fire during a Total Fire Ban, allowing fire to escape their property, or other breaches of the Act.

<sup>&</sup>lt;sup>1</sup> NSW Rural Fire Service 2006 *Planning for Bush Fire Protection: A guide for councils, planners, fire authorities and developers.* 

#### • Investigation of bush fire cause

All bush fires which do not have a known cause are investigated to identify how they started.

#### • Fire suppression activities

Responding to bush fire is a normal business activity for the fire fighting authorities.

Canobolas Zone responds to fires according to our "Operational Response Code" which allocates a predetermined response based on the Fire Danger Index on the day. This ensures that an appropriate weighted response is deployed with the aim to extinguish fires that pose a threat to the community whilst they are small and as quickly as possible.

# • Assessing and managing compliance with strategic fire fighting resource allocation provisions

Strategic fire fighting resource allocation provisions is the process used to identify the number of stations, brigades and appliances required in an area, and considers members, training, assets and hazards.

#### • Preparation of a S52 Operations Coordination Plan

The Operations Coordination Plan is prepared biannually and sets out how coordinated fire fighting will occur. It includes specific operational restrictions on fire fighting techniques in certain areas, where fires will be managed from, and how agencies involved can communicate during operations.

#### • Fire Management Plans or Plans of Management

Some land management agencies have developed fire management plans or plans of management with specific fire or fuel management strategies, for example a Forests NSW Regional Fuel Management Risk Plan, a NPWS Fire Management Strategy. These publicly exhibited plans form the basis for operational fire planning on public parks, reserves and forests.

#### • Bush Fire Hazard Complaints

If someone is concerned about possible bush fire hazards on a neighbouring property or any other land, then this can be reported to the RFS Commissioner or their local RFS Fire Control Centre. The complaint will be investigated and may result in a notice being issued to the landowner or manager to reduce the hazard.

## 3.3 Asset Specific Treatments

There are six broad strategy groups available to treat the bush fire risk to assets identified in the BFRMP.

The types of asset specific treatments in each strategy group used in the Canobolas Zone BFMC area are listed below. A full list of the treatment strategies in the Canobolas Zone BFMC area are in Appendix 3.

Strategy	Targeted treatments used in the Canobolas Zone BFMC area					
Ignition	Bush Fire Danger period and permits issued					
Management	Public Awareness and Community Education Fire Towers					
Hazard Reduction	rescribed Burning based upon fire management zones, egetation types, fire thresholds and time since fire. lechanical treatments and roadside mowing and trittering trazing and Mosaic farming practices ection 66 Notices suing HRC's under the Code where required ncouragement of "Personal Responsibility" for all residents to repare their properties and prepare for fire.					
Community Education and Consultation	"Gum Tree" meetings with Brigades and the Community Media, Public Awareness and Community Education Canobolas Zone Website and Facebook. Distribution of Bush Fire Survival Plans by Brigades School visits					
Property Planning	Development Approval Processes Community Protection Planning in appropriate areas					
Preparedness	Operational Response and Readiness Standards of Fire Cover Section 52 Plan Pre Incident Planning Canobolas Zone Operational Response Code					
Other*	Volunteer Preparedness and Training Asset and Infrastructure Maintenance and Management Integration of Risk Plan treatments into the Zone RFS Business Planning for holistic protection of the community					

#### Table 3.2 Asset specific treatments used in the Canobolas Zone BFMC area

## 3.4 Fire Thresholds

The vegetation in the Canobolas Zone BFMC area was classified into fire threshold categories (see Table 3.3).

Vegetation formation	Minimum SFAZ Threshold	Minimum LMZ Threshold	Maximum Threshold	Notes
Rainforest	NA	NA	NA	Fire should be avoided.
Alpine complex	NA	NA	NA	Fire should be avoided.
Wet Sclerophyll forest (shrubby subformation)	25	30	60	Crown fires should be avoided in the lower end of the interval range.
Wet Sclerophyll forest (grassy subformation)	10	15	50	Crown fires should be avoided in the lower end of the interval range.
Grassy woodland	5	8	40	Minimum interval of 10 years should apply in the Southern Tablelands area. Occasional intervals greater than 15 years may be desirable.
Grassland	2	3	10	Occasional intervals greater than 7 years should be included in coastal areas. There was insufficient data to give a maximum interval; available evidence indicates maximum intervals should be approximately 10 years.
Dry sclerophyll forest (shrub/grass subformation)	5	8	50	Occasional intervals greater than 25 years may be desirable.
Dry sclerophyll forest (shrub subformation)	7	10	30	Occasional intervals greater than 25 years may be desirable.
Heathlands	7	10	30	Occasional intervals greater than 20 years may be desirable.
Freshwater wetlands	6	10	35	Occasional intervals greater than 30 years may be desirable.
Forested wetlands	7	10	35	Some intervals greater than 20 years may be desirable.
Saline wetlands	NA	NA	NA	Fire should be avoided.
Semi-arid woodlands (grassy subformation)	6	9	No max	Not enough data for a maximum fire interval.
Semi-arid woodlands (shrubby subformation)	10	15	No Max	Not enough data for a maximum fire interval.
Arid shrublands (chenopod subformation	NA	NA	NA	Fire should be avoided.
Arid shrublands (acacia subformation)	10	15	No Max	Not enough data for a maximum fire interval.

## Table 3.3 Fire Thresholds for Vegetation Categories (Bradstock)

## 3.5 Annual Works Programs

The land management agencies and fire fighting authorities responsible for implementing the treatments identified in this Plan will include those treatments in their annual works programs detailing how, when, and where the required activities will be undertaken.

Annual works programs will be reviewed in October each year and presented at the November BFMC meeting to allow agencies and organisation to develop their future programs.

#### 3.6 Implementation

When the treatments identified in this BFRMP are implemented there are a number of issues that need to be considered by the responsible agency including environmental assessments and approvals, smoke management and prescribed burn plans.

#### 3.7 Fire Trails

Fire trails are important fire control advantages that provide access for fire fighting appliances. The NSW BFCC standards are used as the basis for fire trail construction and maintenance. The Canobolas Zone BFMC endeavours to comply with the BFCC policy subject to slope and topography.

Where it is possible, the agencies of the Canobolas Zone BFMC will seek to create and maintain essential fire trails with a 4 metre wide trafficable surface and a 2 metre wide shoulder on each side (4m-2m-2m).

Shoulders are to be free of all obstacles (trees, rocks, holes) and be maintained in a suitable condition to allow vehicles to pass. Small shrubs, grasses and other low vegetation are permitted.

It is recognised that in some areas the desired "4-2-2" for fire trails cannot be met due to steep terrain and other environmental constraints. Where this is the case, turning bays (approximate 1km spacing) and passing bays (approximate 250m spacing) will be installed.

# Chapter 4. Performance Monitoring and Reviewing

## 4.1 Review

This BFRMP must be reviewed and updated within each successive five-year period from the constitution of the BFMC. The Canobolas Zone BFMC will also review this Plan as necessary to account for any changes in context or risk. This may be triggered by a range of circumstances, including but not limited to:

- changes to the BFMC area, organisational responsibilities or legislation;
- changes to the bush fire risk in the area; or
- following a major fire event.

## 4.2 Monitoring

The BFMC is required to monitor progress towards the completion of treatment works listed in the BFRMP, and the timeliness of the works.

The review of the annual works programs by the BFMC will identify completed and outstanding treatments and will assist in monitoring performance of the BFMC in implementing the strategies contained in the BFRMP.

Furthermore, the *Canobolas Zone Fire Threshold Map* will be updated as annual works programs are implemented and fire activity occurs. This will also provide another tool to assist in monitoring the performance of land management agencies in carryout hazard reduction activities across the BFMC area.

## 4.3 Reporting

The BFMC is required to report annually to the BFCC on its progress in implementing the bush fire risk management activities identified in this Plan.

#### 4.4 Performance Measurements

State wide performance measurements which are linked to the BFRMP have been identified by the BFCC. All BFMCs must use these to monitor and report on their success in reducing the bush fire risk in their BFMC area.

## 4.5 Canobolas Zone Performance Measures

Performance measures in the form of annual targets for area treated and properties protected have been established by the Canobolas Zone BFMC to achieve the long term strategic outcomes required by this Plan. The targets have been developed according to the total area of the Bush Fire Management Zones and the treatment cycle required to manage these areas and to protect properties. This involved an analysis of fire history and the frequency at which the area can be treated. The analysis is shown on the *Canobolas Zone Fire Threshold Map* which assists in monitoring the state of fuel across the landscape. Furthermore, the annual targets are linked with treatments in the Bush Fire Risk Register to facilitate a risk based approach to achieving the outcomes.

The BFMC acknowledges that the ability to achieve these results will be impacted by weather conditions, fuel loads, major fire activity and other factors from time to time. Nevertheless the targets provide a goal for the BFMC to aim for as our contribution to the State targets. All agencies have agreed to the annual targets.

#### 4.5.1 Canobolas Zone Annual Targets

Table 4.1 identifies the annual hazard reduction targets for all tenures within the Canobolas Zone BFMC area. The annual targets have been specified by Bush Fire Management Zone and information on the treatment cycle, total area, annual hazard reduction targets in hectares, annual targets for properties protected and where relevant, the target fuel loads for the zone have been included.

At this stage the hazard reduction activity of grazing is not recorded and is not taken into account in the completed works analysis.

Grazing as a hazard reduction activity takes place on private land and on Crown land (whilst it also occurs on Forest Corporation land and acts as a hazard reduction activity it is not in widespread use in Canobolas Zone)

The following assumptions are made for grazing:

The impact of grazing is assumed to be 50% of the privately owned SFAZ's and 70% on privately owned LMZ's. This figure was agreed to by the community and results in the following calculations for the Benchmarks:

- APZ Maximum 3 year cycles, with allowance for identified roads treated biannually.
- SFAZ Total area mapped less 50% grazed with the remainder treated on an approximate 10 year cycle to maintain a fuel level of less than 10 ton per hectare.
- LMZ Total area mapped less 70% grazed and the remainder treated on a cycle in line with the fire thresholds for the vegetation type.

Fire Management Zone	Cycle	Total Area	Annual Target Hectares	Annual Target Properties Protected	Target Fuel Loads per Hectare
SFAZ	6 Monthly (Roads)	1,208 ha	2,416 ha	3,000	
APZ	1 Year	35 ha	35 ha	275	
SFAZ	10 Year	41,246 ha	3,111 ha	1,800	Overall Fuel Hazard of <high (i.e.<br="">Approximately &lt;10 ton per ha)</high>
LMZ General	Treated on a cycle in line with vegetation type	110,497 ha	3,169 ha	950	Not to be treated when Overall Fuel Hazard is <high< td=""></high<>
TOTALS		152,986 ha	8,731 ha	6,025	<u> </u>

#### Table 4.1 – Annual Targets for the Canobolas Zone BFMC Area

The idealised benchmark for Canobolas Zone BFMC area for all of the above Bush Fire Management Zones is an annual treatment area of 8,731 ha and the protection of 6,025 properties. This may vary from year to year depending on weather conditions and fuel loads requiring treatment.

Table 4.2 – 4.8 provide a breakdown of the Canobolas Zone BFMC annual hazard reduction targets by land tenure.

Fire Management Zone	Cycle	Total Area	Annual Target Hectares	Annual Target Properties Protected	Target Fuel Loads per Hectare
APZ	1 Year	13 ha	13 ha	125	
SFAZ	10 Year	7,700 ha	770 ha	500	<10 ton per ha
LMZ	Treated on a cycle in line with vegetation type	30,340 ha	1,517 ha	300	Not to be treated when <7 ton per hectare
TOTALS		38,053 ha	2,300 ha	925	

 Table 4.2 – Annual Targets for National Parks and Wildlife Service

#### Table 4.3 – Annual Targets for Forestry Corporation NSW

Fire Management Zone	Cycle	Total Area	Annual Target Hectares	Annual Target Properties Protected	Target Fuel Loads per Hectare
APZ	1 Year	6 ha	6 ha	50	
SFAZ	10 Year	1,795 ha	179 ha	200	<10 ton per ha
LMZ	Treated on a cycle in line with vegetation type	9,430 ha	472 ha	150	Not to be treated when <7 ton per hectare
LMZ Pine	Fire Exclusion	14,852 ha	Nil	0	
TOTALS		26,083 ha	657 ha	400	

#### Table 4.4 – Annual Targets for Department of Primary Industries Crown Lands

Fire Management Zone	Cycle	Total Area	Annual Target Hectares	Annual Target Properties Protected	Target Fuel Loads per Hectare
APZ	1 Year	16 ha	16 ha	100	
SFAZ	10 Year	1,609 ha	161 ha	200	<10 ton per ha
LMZ	Treated on a cycle in line with vegetation type	1,400 ha	140 ha	50	Not to be treated when <7 ton per hectare
TOTALS		3,025 ha	317 ha	350	

Fire Management Zone	Cycle	Total Area	Annual Target Hectares	Annual Target Properties Protected	Target Fuel Loads per Hectare
SFAZ	10 Year	29,622 ha	1,481 ha	500	<10 ton per ha
LMZ	Treated on a cycle in line with vegetation type	69,317 ha	1,040 ha	450	Not to be treated when <7 ton per hectare
TOTALS		98,939 ha	2,521 ha	550	

#### Table 4.5 – Annual Targets for Private Property

## Table 4.6 – Annual Targets for State Rail

Fire Management Zone	Cycle	Total Area	Annual Target Hectares	Annual Target Properties Protected	Target Fuel Loads per Hectare
SFAZ	1 Year	445 ha	445 ha	200	
TOTALS		445 ha	445 ha	200	

#### Table 4.7 – Annual Targets for the Roads and Maritime Services

Fire Management Zone	Cycle	Total Area	Annual Target Hectares	Annual Target Properties Protected	Target Fuel Loads per Hectare
SFAZ	1 Year	75 ha	75 ha	200	
TOTALS		75 ha	75 ha	200	

#### Table 4.8 – Annual Targets for the Local Government

Fire Management Zone	Cycle	Total Area	Annual Target Hectares	Annual Target Properties Protected	Target Fuel Loads per Hectare
SFAZ	6 Monthly (Roads & Villages)	1,208 ha	2,416 ha	3,000	
TOTALS		1,208 ha	2,416 ha	3,000	

# **Appendix 1 Community Participation Strategy**

The Canobolas Zone BFMC has a strong history of effectively engaging our community and is commitment to the consultation process. Traditionally community participation was seen as "informing" the public of a pre-determined decision. The BFMC has taken the approach of "collaborating" with and involving the community in developing alternatives and identifying the preferred solution (see Figure A1.1).

The previous Bush Fire Risk Management Plan was developed in 2003/2004 with a strong basis of community consultation. Some 80 meetings were held at that time and over 2500 were consulted and involved in the process.

Since 2003/2004 the consultation process has continued with regular face to face meetings occurring with the community throughout the BFMC area. These meetings have been branded as "Gum Tree" meetings and are held twice per year in May and November. During each week some 6 – 10 meetings are held (15-20 per year). Between 100 to 200 members of the community are involved in Gum Tree meetings every six months as part of the regular and ongoing consultation delivered by the Canobolas Zone BFMC. This program has successfully kept our community involved in the development and progression of the BFRMP.

The Canobolas Zone BFMC *How Are We Going Map?* (now known as the *Canobolas Zone Fire Threshold Map* in the BFRMP) is displayed and discussed at each meeting to provide information on the progress of implementing the BFRMP.

Further meetings were held to specifically validate the different versions of the draft BFRMP with the community. These meetings also reflected on and analysed the performance of the previous plan which has been in operation for 8 years.

Local Government Area	Meeting Type	Number Held
Blayney	Gum Tree Meetings	6
Cabonne	Gum Tree Meetings	13
	Specific RMP Consultation	2
Cowra	Gum Tree Meetings	14
	Specific RMP Consultation	1
Orange	Gum Tree Meetings	4
	Specific RMP Consultation	1
	TOTAL MEETIGS	41

Between 2012 and 2015 the following meetings were held:

Promise of Community Consultation										
Inform	Consult	Involve		Empower						
			Collaborate	•						
Promise to the Public	Promise to the Public	Promise to the Public	Promise to the Public	Promise to the Public						
We will keep you informed	Listen to your concerns	Concerns and issues help shape decision- making process	Use concerns and issues to formulate solutions	Place final decision- making in the hands of the public						

Figure A1.1 The Community Engagement Spectrum

The Canobolas Zone BFRMP is an example of community based fire management planning that has been successfully implemented. The process employed has provided many community benefits which include:

- Community ownership of fire protection planning
- A community that is safer from the dangers of wildfires
- Increased community awareness of the risks of bush fire
- Developing and strengthening community and agency relationships
- SMART goals that monitor progress and inform the community
- Leadership from the community with the interest in contributing to the wider fire management debate

As a result of this process, residents and community of the Canobolas Zone BFMC area have experienced a significant increase in their protection from major fire events. The community awareness of the brigades and their activities are highly respected within the community. Most importantly relationships in the fire management community are stronger and more effective which results in a safer community.

Recent meetings endorsed the continuation of this planning methodology and endorsed the concepts and principles within the BFRMP.



Figure A1.2 Canobolas Zone "Gum Tree" meeting consultation

Map ref	Asset type	Asset sub type	Asset name	Asset Location	LGA	Likelihood	Consequence	Risk	Priority	Treatment number
46	Human Settlement	Residential	Cargo Village		Cabonne	Likely	Major	Very High	2A	2;25;135;280;267 ;279;282;270
119	Human Settlement	Residential	Barry Village		Blayney	Likely	Moderate	High	ЗA	25;135;2
508	Human Settlement	Residential	Moorbel Rural Residential		Cabonne	Almost certain	Moderate	Very High	2C	1;2;25;135;276;2 70
33	Human Settlement	Residential	Gap Isolated Rural Forest		Cowra	Likely	Major	Very High	2A	1;2;60;135;270
44	Human Settlement	Residential	Carcoar Village		Blayney	Likely	Moderate	High	ЗA	2;25;135;70
120	Human Settlement	Residential	Newbridge Village		Blayney	Likely	Moderate	High	ЗA	70;135;25;2
121	Human Settlement	Residential	Kings Plains Rural		Blayney	Likely	Minor	Medium	4	1;135;2;270;276
122	Human Settlement	Residential	Millthorpe Village		Blayney	Likely	Moderate	High	3A	2;135;70;25
388	Human Settlement	Residential	Borenore		Cabonne	Likely	Minor	Medium	4	1;60;2;135;261;2 69;272;290;291;7 0;270
92	Human Settlement	Residential	Panuara Isolated Rural Development		Blayney	Almost certain	Moderate	Very High	2C	135;1;2;266;262; 263
43	Human Settlement	Residential	Mandurama Village		Blayney	Likely	Major	Very High	2A	282;2;25;60;135; 280;70
387	Human Settlement	Residential	Bowen Park		Blayney	Likely	Minor	Medium	4	1;135;2;264;279
93	Human Settlement	Residential	Lidster Cargo Rd Forest		Cabonne	Almost certain	Catastrophic	Extreme	1A	135;1;2;60
95	Human Settlement	Residential	Springside Giles Rd		Orange	Likely	Catastrophic	Extreme	1B	266;135;1;2
123	Human Settlement	Residential	Spring Hill Village		Orange	Likely	Moderate	High	3A	2;135;70;25
124	Human Settlement	Residential	Lucknow Area		Orange	Likely	Moderate	High	3A	135;266;25;1;2
125	Human Settlement	Residential	Byng Isolated Rural		Cabonne	Likely	Moderate	High	3A	135;1;262;263;26 6;2

# Appendix 2 Asset Register

Map ref	Asset type	Asset sub type	Asset name	Asset Location	LGA	Likelihood	Consequence	Risk	Priority	Treatment number
47	Human Settlement	Residential	Ponds Isolated Rural		Cabonne	Likely	Major	Very High	2A	1;135;2;266;264; 270;269;261;290; 291
89	Human Settlement	Residential	North West Rural Residential		Orange	Likely	Major	Very High	2A	1;60;2;25;70;135; 274
45	Human Settlement	Residential	Tallwood Isolated Rural		Blayney	Likely	Minor	Medium	4	1;2;135;266
40	Human Settlement	Residential	Billimari Village		Cowra	Likely	Major	Very High	2A	78;25;70;2;265;2 78;279:274;7
376	Human Settlement	Residential	Gamboola Rural		Cabonne	Likely	Minor	Medium	4	1;70;2;135;279;2 64
36	Human Settlement	Residential	Manildra Village		Cabonne	Likely	Moderate	High	ЗA	2;25;135;278;282 ;70
23	Human Settlement	Residential	Baldry Isolated Rural Forest	Peak Hill Rd	Cabonne	Almost certain	Catastrophic	Extreme	1A	60;1;2;260;261;2 70;269;290;291
37	Human Settlement	Residential	Cumnock Village		Cabonne	Likely	Major	Very High	2A	1;2;25;276
38	Human Settlement	Residential	Eugowra		Cabonne	Likely	Major	Very High	2A	1;2;25;274;135;7 0;260;276;278;27 0;78
111	Human Settlement	Residential	Cudal Village		Cabonne	Likely	Moderate	High	ЗA	135;282;2;25
39	Human Settlement	Residential	Toogong Isolated Rural		Cabonne	Likely	Moderate	High	ЗA	2;25;1;135;266;2 65
113	Human Settlement	Residential	Gooloogong Village		Cowra	Likely	Moderate	High	ЗA	135;274;2;25
8	Human Settlement	Residential	Neville Village		Blayney	Likely	Moderate	High	ЗA	2;135;25
115	Human Settlement	Residential	Morongla Creek Rural		Cowra	Likely	Minor	Medium	4	1;135;2;276
386	Human Settlement	Residential	Walli Islands		Blayney	Likely	Minor	Medium	4	1;135;2;276
116	Human Settlement	Residential	Pine Mount Rural		Cowra	Likely	Moderate	High	ЗA	135;276;1;2
117	Human Settlement	Residential	Darbys Falls Village		Cowra	Likely	Moderate	High	ЗA	135;274;2;25
24	Human Settlement	Residential	Wyangala Village		Cowra	Likely	Major	Very High	2A	2;25;60;135;274
1	Human Settlement	Residential	Mt McDonald Isolated Rural		Cowra	Likely	Moderate	High	3A	1;135;60;2;284;2 85
41	Human Settlement	Residential	Woodstock Village		Cowra	Likely	Moderate	High	3A	2;25;135;274;278 ;70

Map ref	Asset type	Asset sub type	Asset name	Asset Location	LGA	Likelihood	Consequence	Risk	Priority	Treatment number
118	Human Settlement	Residential	Nargong Rural		Cowra	Likely	Minor	Medium	4	1;135;2;276
42	Human Settlement	Residential	Lyndhurst Village		Blayney	Likely	Moderate	High	3A	2;135;70;25
48	Human Settlement	Residential	Molong Rural Residential		Cabonne	Likely	Major	Very High	2A	82;1;2;25;135;70; 276
114	Human Settlement	Residential	Wattamondara Village		Cowra	Likely	Moderate	High	3A	135;2;25;274;278
492	Human Settlement	Residential	Merriganowry Stoney Hill Rd	Stoney Hill Rd Merriganowry	Cowra	Likely	Catastrophic	Extreme	1B	2;265;135;60;78; 294;260;261;269; 290;291
27	Human Settlement	Residential	Mogong Isolated Forest	Edge of Nangar	Cabonne	Likely	Major	Very High	2A	135;1;2;266;261; 264;265;269;272; 260;290;291
98	Human Settlement	Residential	Murga Isolated Rural		Cabonne	Likely	Moderate	High	3A	2;1;135;264;261; 265;266;269;290; 291
99	Human Settlement	Residential	Eulimore isolated Rural		Cabonne	Likely	Moderate	High	3A	2;135;1;261;265; 269;272;279;291; 290
100	Human Settlement	Residential	Mandagery Isolated Rural		Cabonne	Likely	Moderate	High	3A	2;135;1;265;264; 60;70;270
28	Human Settlement	Residential	Red Hill Isolated Rural		Cabonne	Likely	Major	Very High	2A	1;2;60;70;135;26 4;265
29	Human Settlement	Residential	Bocobra		Cabonne	Likely	Major	Very High	2A	60;1;2;70;135;26 4;272;260;261;26 9;290;291
133	Human Settlement	Residential	Gumble Rural		Cabonne	Likely	Moderate	High	3A	1;60;2;135
109	Human Settlement	Residential	Clifton Grove-Ophir Rural		Orange	Likely	Moderate	High	3A	2;1;135;266;263; 268;270;278;269; 272;264;265;287; 289;261;290;291
134	Human Settlement	Residential	Garra Rural		Cabonne	Likely	Minor	Medium	4	2;1;70;135;276;2 64;261;269;291;2 92
50	Human Settlement	Residential	North Bangaroo Isolated Rural		Cabonne	Likely	Moderate	High	3A	1;135;2;60;270
30	Human Settlement	Residential	Washpen Isolated Rural Forest		Cabonne	Almost certain	Major	Extreme	1C	1;2;272;260;60;1 35;265;269;261;2 90;291
135	Human Settlement	Residential	Cowra Township		Cowra	Likely	Moderate	High	3A	25;2;70;128;292

Map ref	Asset type	Asset sub type	Asset name	Asset Location	LGA	Likelihood	Consequence	Risk	Priority	Treatment number
522	Human Settlement	Residential	Towac Rural Forest		Cabonne	Likely	Catastrophic	Extreme	1B	1;2;70;60;135;26 1;269;272;290;29 1
520	Human Settlement	Residential	Mandurama Isolated Rural		Blayney	Likely	Minor	Medium	4	1;2;135;266;270
110	Human Settlement	Residential	Yeoval Village		Cabonne	Likely	Moderate	High	3A	135;274;2;25
186	Human Settlement	Residential	Blayney Township		Blayney	Likely	Moderate	High	3A	2;70;25;128;292
523	Human Settlement	Residential	Towac Isolated Rural		Cabonne	Likely	Moderate	High	3A	1;2;60;135;70
2	Human Settlement	Residential	Cranky Rock Estate Canowindra	Belubula Way Canowindra	Cowra	Likely	Catastrophic	Extreme	1B	2;7;135;265;25;6 0;4
395	Human Settlement	Residential	Gregra		Cabonne	Likely	Minor	Medium	4	135;1;2;279
392	Human Settlement	Residential	Warwick/Glenlogan		Cowra	Likely	Minor	Medium	4	1;135;2;279
126	Human Settlement	Residential	Boomey Rural		Cabonne	Likely	Minor	Medium	4	1;2;135;276;70
374	Human Settlement	Residential	Canowindra Township		Cabonne	Likely	Moderate	High	3A	128;2;70;25;278; 292
375	Human Settlement	Residential	Molong Township		Cabonne	Likely	Moderate	High	3A	25;70;2;128;292
80	Human Settlement	Residential	Orange City	Orange	Orange	Likely	Moderate	High	3A	70;2;25;128;292
127	Human Settlement	Residential	March Rural		Cabonne	Likely	Minor	Medium	4	1;2;70;60;135;26 0;261;269;290;29 1
128	Human Settlement	Residential	Orange Molong Road Windera Estate		Cabonne	Likely	Major	Very High	2A	1;60;2;135
129	Human Settlement	Residential	Milburn Creek Rural		Cowra	Likely	Moderate	High	3A	135;2;1;60
390	Human Settlement	Residential	Neila		Cowra	Likely	Minor	Medium	4	1;135;2;276
97	Human Settlement	Residential	Mt Pleasant Isolated Rural		Cabonne	Likely	Moderate	High	ЗA	1;2;135;261;265; 269;279;290;291; 260
391	Human Settlement	Residential	Torrington - Isolated Rural		Cowra	Likely	Minor	Medium	4	1;135;2;279
132	Human Settlement	Residential	Trajere		Cabonne	Likely	Minor	Medium	4	1;135;2;279;270

Map ref	Asset type	Asset sub type	Asset name	Asset Location	LGA	Likelihood	Consequence	Risk	Priority	Treatment number
130	Human Settlement	Residential	Koorawatha Rural		Cowra	Likely	Minor	Medium	4	1;135;269;2;276; 261;290;291
131	Human Settlement	Residential	Back Creek Rural		Cowra	Likely	Minor	Medium	4	1;135;2;276;264
9	Human Settlement	Residential	Barryrenie		Cowra	Likely	Major	Very High	2A	1;260;2;264;135; 261;272;269;265; 60;290;291
49	Human Settlement	Residential	Kangarooby Isolated Rural		Cowra	Likely	Major	Very High	2A	1;60;2;135;260;2 61;264;265;269;2 70;294;290;291
393	Human Settlement	Residential	Rivers		Cowra	Likely	Minor	Medium	4	1;2;135;279
394	Human Settlement	Residential	Lockwood		Cabonne	Likely	Minor	Medium	4	1;135;2;266
384	Human Settlement	Residential	Nyrang Creek Rural		Cabonne	Likely	Minor	Medium	4	1;135;2;266;270
35	Human Settlement	Residential	Mullion Creek Village	Mullion Creek Brigade	Cabonne	Likely	Catastrophic	Extreme	1B	70;25;135;60;2;4; 274
96	Human Settlement	Residential	Chaucer Rural		Cowra	Likely	Moderate	High	3A	1;135;2;279
489	Human Settlement	Residential	Neville Isolated Rural Development	Neville	Blayney	Almost certain	Moderate	Very High	2C	1;2;135;266;267; 262;263;273;283; 294
500	Human Settlement	Residential	Lyndhurst Isolated Rural		Blayney	Likely	Minor	Medium	4	1;2;135;266
34	Human Settlement	Residential	Panuara Isolated Rural (Forest)	Panuara Brigade Area	Blayney	Almost certain	Major	Extreme	1C	1;2;135;262;266; 273
22	Human Settlement	Residential	Mullion Creek - Range Road	Mullion Creek Brigade	Cabonne	Likely	Catastrophic	Extreme	1B	1;264;135;2;271; 60;289
389	Human Settlement	Residential	Cheesemans Creek		Cabonne	Likely	Minor	Medium	4	1;2;135;279;270
108	Human Settlement	Residential	Mullion Creek - Isolated Rural	Mullion Creek Brigade	Cabonne	Almost certain	Moderate	Very High	2C	1;2;60;70;135;26 1;262;263;264;27 1;272;269;273;28 9;290;291
514	Human Settlement	Residential	Newbridge Isolated Rural		Blayney	Likely	Minor	Medium	4	1;2;135;276
503	Human Settlement	Residential	Cargo Isolated Rural		Cabonne	Likely	Moderate	High	3A	1;2;135;264;265; 279;270
499	Human Settlement	Residential	Woodstock Rural		Cowra	Likely	Moderate	High	3A	1;2;135;276;270
498	Human Settlement	Residential	Billimari Isolated Rural		Cowra	Likely	Minor	Medium	4	1;2;135;279

Map ref	Asset type	Asset sub type	Asset name	Asset Location	LGA	Likelihood	Consequence	Risk	Priority	Treatment number
21	Human Settlement	Residential	Clifton Grove - Summer Hill	Summer Hill	Cabonne	Likely	Catastrophic	Extreme	1B	1;2;265;135;264; 260;269;270;266; 261;290;291;82
488	Human Settlement	Residential	Neville Kentucky Rd	Kentucky Rd Neville	Blayney	Almost certain	Major	Extreme	1C	1;2;135;262;266; 273
20	Human Settlement	Residential	Clifton Grove - Strathnook		Cabonne	Likely	Catastrophic	Extreme	1B	1;2;265;135;262; 267;268;266;270; 82
490	Human Settlement	Residential	Baldry Isolated Rural Grazing		Cabonne	Almost certain	Moderate	Very High	2C	1;2;60;135;270
491	Human Settlement	Residential	Mt McDonald Blue Mantle	Blue Mantle & Oakey Cr Rd	Cowra	Likely	Catastrophic	Extreme	1B	166;1;2;135;265; 264;60;7
493	Human Settlement	Residential	Merriganowry Isolated Rural		Cowra	Likely	Moderate	High	3A	1;2;60;135;265;2 72;270
518	Human Settlement	Residential	Blayney Rural		Blayney	Likely	Minor	Medium	4	1;2;135;276;70
494	Human Settlement	Residential	Mogong Isolated Rural		Cabonne	Likely	Moderate	High	3A	1;2;135;266;265; 261;269;272;264; 268;290;291
507	Human Settlement	Residential	Cudal Isolated Rural		Cabonne	Likely	Moderate	High	3A	1;2;135;279;270
497	Human Settlement	Residential	Cumnock Rural Woodlands		Blayney	Almost certain	Moderate	Very High	2C	1;2;135;264;276; 261;269;272;290; 291;270;260
496	Human Settlement	Residential	Manildra Rural		Cabonne	Likely	Moderate	High	3A	1;2;60;135;70;27 0;260;261;269;29 0;291
495	Human Settlement	Residential	Washpen Isolated Rural		Blayney	Almost certain	Moderate	Very High	2C	1;2;135;60
502	Human Settlement	Residential	Carcoar Isolated Rural		Blayney	Likely	Minor	Medium	4	1;2;135;266
505	Human Settlement	Residential	Springside Rural		Orange	Likely	Moderate	High	3A	1;2;135;266
515	Human Settlement	Residential	Millthorpe Isolated Rural		Blayney	Likely	Minor	Medium	4	1;2;135;276
516	Human Settlement	Residential	Spring Hill Isolated Rural		Blayney	Likely	Minor	Medium	4	1;2;135;266;270
517	Human Settlement	Residential	OMR Rural		Cabonne	Almost certain	Minor	High	3D	1;2;60;135;270
519	Human Settlement	Residential	Wyangala Isolated Rural		Cowra	Likely	Moderate	High	3A	1;2;135;60;284;2 85
510	Human Settlement	Residential	Gooloogong Rural Remote		Cowra	Likely	Minor	Medium	4	1;2;135;60

Map ref	Asset type	Asset sub type	Asset name	Asset Location	LGA	Likelihood	Consequence	Risk	Priority	Treatment number
511	Human Settlement	Residential	Wattamondara Isolated Rural		Cowra	Likely	Moderate	High	3A	1;2;135;276;270
512	Human Settlement	Residential	Darbys Falls Isolated Rural		Cowra	Likely	Minor	Medium	4	1;2;60;135
504	Human Settlement	Residential	Lidster Isolated Rural		Cabonne	Likely	Moderate	High	3A	1;2;60;135;265;2 69;291
513	Human Settlement	Residential	Barry - Hobbys Yards Isolated Rural		Blayney	Likely	Minor	Medium	4	1;2;135;266
506	Human Settlement	Residential	Yeoval Isolated Rural		Cabonne	Likely	Moderate	High	3A	1;2;60;135;270
378	Human Settlement	Other	Morongla NSP	Lachlan Valley Way Morongla	Cowra	Likely	Moderate	High	3A	236
486	Human Settlement	Other	Orange Showground NSP	Leeds Parade Orange	Orange	Unlikely	Minor	Low	NA	236
476	Human Settlement	Other	Holmwood School NSP	9959 Mid Western Highway Cowra	Cowra	Unlikely	Minor	Low	NA	236
487	Human Settlement	Other	Orange High School NSP	Woodward St Orange	Orange	Unlikely	Minor	Low	NA	236
484	Human Settlement	Other	Jack Brabham Park Orange NSP	Huntley Rd Orange	Orange	Unlikely	Minor	Low	NA	236
483	Human Settlement	Other	Spring Hill NSP	11 Seaton St Spring Hill	Orange	Unlikely	Minor	Low	NA	236
482	Human Settlement	Other	Lucknow NSP	Newman St Lucknow	Orange	Unlikely	Minor	Low	NA	236
481	Human Settlement	Other	Wyangala Dam NSP	Dam Foreshore Wyangala Dam	Cowra	Unlikely	Minor	Low	NA	236
480	Human Settlement	Other	Wyangala Country Club NSP	Sixth Ave Wyangala	Cowra	Unlikely	Minor	Low	NA	236
479	Human Settlement	Other	Woodstock NSP	Parkes St Woodstock	Cowra	Unlikely	Minor	Low	NA	236
478	Human Settlement	Other	Wattamondara NSP	West St Wattamondara	Cowra	Unlikely	Minor	Low	NA	236
485	Human Settlement	Other	Anzac Park NSP	Seymour St Orange	Orange	Unlikely	Minor	Low	NA	236
451	Human Settlement	Other	CTLX Carcoar NSP	4860 Mid western Highway Carcoar	Blayney	Unlikely	Moderate	Low	NA	236
458	Human Settlement	Other	Canowindra Recreation Ground NSP	Ross Street Canowindra	Cabonne	Unlikely	Minor	Low	NA	236
457	Human Settlement	Other	Canowindra High NSP	Browns Avenue Canowindra	Cabonne	Unlikely	Minor	Low	NA	236

Map ref	Asset type	Asset sub type	Asset name	Asset Location	LGA	Likelihood	Consequence	Risk	Priority	Treatment number
456	Human Settlement	Other	National Field Site NSP	563 Borenore Road Borenore	Cabonne	Possible	Minor	Low	NA	236
385	Human Settlement	Other	Baldry NSP	Peak Hill Rd Baldry	Cabonne	Almost certain	Minor	High	3D	236
455	Human Settlement	Other	Newbridge NSP	24 Trunkey Street Newbridge	Blayney	Unlikely	Moderate	Low	NA	236
454	Human Settlement	Other	Neville NSP	8 Crouch Street Neville	Blayney	Unlikely	Moderate	Low	NA	236
477	Human Settlement	Other	Gooloogong NSP	King St Gooloogong	Cowra	Unlikely	Minor	Low	NA	236
425	Human Settlement	Other	Mandurama NSP	2 Gold St Mandurama	Blayney	Unlikely	Major	Medium	4	236
461	Human Settlement	Other	Cudal Health Centre NSP	Cargo St Cudal	Cabonne	Unlikely	Minor	Low	NA	236
450	Human Settlement	Other	Carcoar NSP	13 Icely St Carcoar	Blayney	Unlikely	Minor	Low	NA	236
449	Human Settlement	Other	Blayney NSP Showground	22 Marshall Lane Blayney	Blayney	Unlikely	Moderate	Low	NA	236
448	Human Settlement	Other	Blayney High NSP	1 Water Street Blayney	Blayney	Unlikely	Moderate	Low	NA	236
424	Human Settlement	Other	Barry NSP	21 Selwyn St Barry	Blayney	Unlikely	Major	Medium	4	236
443	Human Settlement	Other	Cadia Valley Mine	Cadia Road Cadia		Unlikely	Minor	Low	NA	258
427	Human Settlement	Other	Neslee Factory	Millthorpe Road Blayney		Unlikely	Minor	Low	NA	259
453	Human Settlement	Other	Millthorpe NSP	32 Park St Millthorpe	Blayney	Unlikely	Minor	Low	NA	236
468	Human Settlement	Other	Molong NSP	Cnr Edward & Hill St Molong	Cabonne	Unlikely	Minor	Low	NA	236
475	Human Settlement	Other	Cowra Showground NSP	Grenfell Rd Cowra	Cowra	Unlikely	Minor	Low	NA	236
426	Human Settlement	Other	Billimari Hall NSP	Logan St Billimari	Cowra	Unlikely	Major	Medium	4	236
474	Human Settlement	Other	Yeoval Health Centre	Lord St Yeoval	Cabonne	Unlikely	Minor	Low	NA	236
473	Human Settlement	Other	Yeoval Bowling Club NSP	Bathurst St Yeoval	Cabonne	Unlikely	Minor	Low	NA	236
472	Human Settlement	Other	Yeoval Recreational Oval NSP	Lucknow St Yeoval	Cabonne	Unlikely	Minor	Low	NA	236
471	Human Settlement	Other	Nashdale Public School NSP	7 Nashdale Lane Nashdale	Cabonne	Unlikely	Minor	Low	NA	236

Map ref	Asset type	Asset sub type	Asset name	Asset Location	LGA	Likelihood	Consequence	Risk	Priority	Treatment number
459	Human Settlement	Other	Cargo NSP	24 Belmore St Cargo	Cabonne	Possible	Minor	Low	NA	236
469	Human Settlement	Other	Molong Central School NSP	Cnr Phillip & Wellington St Molong	Cabonne	Unlikely	Minor	Low	NA	236
460	Human Settlement	Other	Cudal NSP Community Hall	Main St Cudal	Cabonne	Unlikely	Minor	Low	NA	236
467	Human Settlement	Other	Manildra Public School NSP	Packham Drive Manildra	Cabonne	Unlikely	Minor	Low	NA	236
466	Human Settlement	Other	Manildra Bowling Club NSP	Kiewa St Manildra	Cabonne	Unlikely	Minor	Low	NA	236
465	Human Settlement	Other	Reedy Ck NSP	14 Mandagery Rd Mandagery	Cabonne	Unlikely	Moderate	Low	NA	236
464	Human Settlement	Other	Eugowra Rec Ground NSP	Nanima St Eugowra	Cabonne	Unlikely	Moderate	Low	NA	236
463	Human Settlement	Other	Eugowra Community Health NSP	Hill St Eugowra	Cabonne	Unlikely	Moderate	Low	NA	236
462	Human Settlement	Other	Cumnock NSP	Maclaughlan St Cumnock	Cabonne	Unlikely	Moderate	Low	NA	236
377	Human Settlement	Other	Darbys Falls NSP	Cnr Darbys Falls & Glen-Avon Rd Darbys Falls	Cowra	Likely	Moderate	High	3A	236
470	Human Settlement	Other	Nashdale Community Hall	721 Cargo Rd Nashdale	Cabonne	Unlikely	Minor	Low	NA	236
201	Human Settlement	Special Fire Protection	Molong District Hospital	127 King St Molong	Blayney	Likely	Moderate	High	3A	6;11
188	Human Settlement	Special Fire Protection	Spring Terrace Public School	573 Forest Road Springterrace	Blayney	Likely	Moderate	High	3A	104;10;292
189	Human Settlement	Special Fire Protection	Borenore Public School	1243 The Escort Way Borenore	Blayney	Likely	Moderate	High	3A	104;10;292
190	Human Settlement	Special Fire Protection	Nashdale Public School	7 Nashdale Lane Nashdale	Blayney	Likely	Moderate	High	3A	104;47;292
191	Human Settlement	Special Fire Protection	Canobolas Public School	386 Canobolas Road Canobolas	Blayney	Likely	Moderate	High	3A	104;275;292
192	Human Settlement	Special Fire Protection	Clergate Public School	1 Gazzard Lane Clergate	Blayney	Likely	Moderate	High	3A	104;47;292
194	Human Settlement	Special Fire Protection	Holmwood Public School	Mid Western Highway Holmwood	Blayney	Likely	Moderate	High	3A	104;10;292
399	Human Settlement	Special Fire Protection	Orange Christian School	500 Cecil Road Orange		Unlikely	Major	Medium	4	104;128
199	Human Settlement	Special Fire Protection	St Joseph Convent School Manildra	65Derowie St Manildra	Blayney	Likely	Moderate	High	3A	104;105;292

Map ref	Asset type	Asset sub type	Asset name	Asset Location	LGA	Likelihood	Consequence	Risk	Priority	Treatment number
200	Human Settlement	Special Fire Protection	Wyangala Dam Public School	Waugoola Road Wyangala Dam		Likely	Moderate	High	3A	104;105;292
401	Human Settlement	Special Fire Protection	Eugowra Memorial Hospital	Hill St Eugowra		Unlikely	Major	Medium	4	6;11
198	Human Settlement	Special Fire Protection	Manildra Public School	2110 Packham Drive Manildra	Cabonne	Likely	Moderate	High	3A	104;105;292
204	Human Settlement	Special Fire Protection	The Old Convent B & B	307 Convent Lane Borenore	Blayney	Likely	Moderate	High	3A	48
438	Human Settlement	Special Fire Protection	Eugowra Public School	3 Hill St Eugowra		Unlikely	Moderate	Low	NA	104;275;292
62	Human Settlement	Special Fire Protection	Ophir Valley Cabins	1606 Ophir Road Ophir	Cabonne	Likely	Major	Very High	2A	48;127
407	Human Settlement	Special Fire Protection	Uralba Retirement Village	5 Eulamore St Carcoar		Unlikely	Major	Medium	4	48
521	Human Settlement	Special Fire Protection	Mullion Creek School	Long Point Rd Mullion Creek	Blayney	Likely	Catastrophic	Extreme	1B	47;104;292
439	Human Settlement	Special Fire Protection	St Josephs School Eugowra	Pye St Eugowra		Unlikely	Minor	Low	NA	104;292;275
202	Human Settlement	Special Fire Protection	Greentrees B & B	6 Lysterfield Road Canobolas		Likely	Moderate	High	3A	48
440	Human Settlement	Special Fire Protection	Arancia B & B	69 Wrights Lane Canobolas		Unlikely	Moderate	Low	NA	48
402	Human Settlement	Special Fire Protection	Keronga Park Cottage	13 Wrights Lane Canobolas		Unlikely	Major	Medium	4	48
441	Human Settlement	Special Fire Protection	Borrodell Vineyard B & B	298 Lake Canobolas Rd Canobolas		Unlikely	Moderate	Low	NA	48
203	Human Settlement	Special Fire Protection	Black Sheep Inn B & B	Heifer Station Lane Orange		Likely	Moderate	High	3A	48
58	Human Settlement	Special Fire Protection	Moyne Nursing Home Canowindra	161 Nangar Road Canowindra	Cabonne	Likely	Major	Very High	2A	48
430	Human Settlement	Special Fire Protection	Millthorpe Public School	32 Park Street Millthorpe		Unlikely	Moderate	Low	NA	104;10;292
447	Human Settlement	Special Fire Protection	Yeoval School	Obley Street Yeoval	Cabonne	Unlikely	Moderate	Low	NA	104;10;292
433	Human Settlement	Special Fire Protection	Woodstock Public School	Parkes St Woodstock		Unlikely	Minor	Low	NA	104;275;292
55	Human Settlement	Special Fire Protection	Lyndhurst Public School	8 Russart St Lyndhurst	Blayney	Likely	Minor	Medium	4	104;275;292
54	Human Settlement	Special Fire Protection	Mandurama Public School	48 Loquat St Mandurama		Likely	Major	Very High	2A	104;275;292
205	Human Settlement	Special Fire Protection	Clifton Gardens B & B	4 Templer Place Clifton Grove	Cabonne	Likely	Moderate	High	3A	48

Map ref	Asset type	Asset sub type	Asset name	Asset Location	LGA	Likelihood	Consequence	Risk	Priority	Treatment number
333	Human Settlement	Special Fire Protection	Weigelli Aboriginal Centre	1745 Pine Mount Rd Cowra	Cowra	Likely	Moderate	High	ЗA	48
4	Human Settlement	Special Fire Protection	Riverside	1502 Forest Rd Orange	Orange	Almost certain	Catastrophic	Extreme	1A	6;11
432	Human Settlement	Special Fire Protection	Carcoar Public School	13 Icely St Carcoar		Unlikely	Minor	Low	NA	104;105;292
196	Human Settlement	Special Fire Protection	Spring Hill Public School	2 Seaton St Spring Hill	Blayney	Likely	Moderate	High	ЗA	104;105;292
445	Human Settlement	Special Fire Protection	DPI Research Station	1447 Forest Rd Orange		Unlikely	Minor	Low	NA	48
210	Human Settlement	Special Fire Protection	Conargo B & B Nargong	286 Nargong Road Woodstock		Likely	Moderate	High	3A	48
209	Human Settlement	Special Fire Protection	Platpus Hollow B & B	3306 Mitchell Highway Molong		Likely	Moderate	High	3A	48
208	Human Settlement	Special Fire Protection	Warriwillah B & B	168 Forest Reefs Rd Millthorpe	Blayney	Likely	Moderate	High	ЗA	48
207	Human Settlement	Special Fire Protection	Nyrang Homestead B & B	154 Peabody Road Molong		Likely	Moderate	High	ЗA	48
53	Human Settlement	Special Fire Protection	Neville Public School	8 Crouch St Neville	Blayney	Likely	Moderate	High	ЗA	104;47;292
211	Human Settlement	Special Fire Protection	Western Institute of Tafe	1587 Forest Rd Orange		Likely	Moderate	High	ЗA	104;292
404	Human Settlement	Special Fire Protection	Duck Pond B & B	51 Lakes Avenue lifton Grove		Likely	Minor	Medium	4	48
206	Human Settlement	Special Fire Protection	Gundela B & B	133 Frewin Rd Borenore		Likely	Moderate	High	ЗA	48
19	Human Settlement	Special Fire Protection	Abby Lodge	224 Strathnook Lane Clifton Grove	Cabonne	Likely	Catastrophic	Extreme	1B	48
56	Human Settlement	Special Fire Protection	Cargo Public School	10 Hamilton St Cargo		Likely	Major	Very High	2A	104;275;292
13	Human Settlement	Special Fire Protection	Kallara	1067 Ophir Rd Orange	Cabonne	Likely	Catastrophic	Extreme	1B	48
403	Human Settlement	Special Fire Protection	Ophir Gold B & B	538 Ophir Road Clifton Grove		Possible	Moderate	Medium	4	48
446	Human Settlement	Special Fire Protection	Wangarang Industries	1635 Forest Rd Orange		Unlikely	Moderate	Low	NA	48
60	Human Settlement	Special Fire Protection	Cag O'Brien Centre	Huntley Rd Orange	Blayney	Likely	Moderate	High	3A	6;11
3	Human Settlement	Special Fire Protection	Bloomfield Health Complex	1502 Forest Rd Orange	Orange	Almost certain	Catastrophic	Extreme	1A	6;11
197	Human Settlement	Special Fire Protection	Gooloogong Public School	King St Gooloogong		Likely	Moderate	High	3A	104;47;292

Map ref	Asset type	Asset sub type	Asset name	Asset Location	LGA	Likelihood	Consequence	Risk	Priority	Treatment number
57	Human Settlement	Special Fire Protection	Cumnock Public School	Railway Parade Cumnock		Likely	Major	Very High	2A	104;105;292
435	Human Settlement	Special Fire Protection	Cudal Public School	7 Toogong St Cudal		Unlikely	Minor	Low	NA	104;47;292
442	Human Settlement	Special Fire Protection	The Grove B & B	7 Templer Place Clifton Grove		Unlikely	Minor	Low	NA	48
181	Economic	Agricultural	Nancarrow Lane Orchards	Nancarrow Lane Nashdale		Likely	Moderate	High	3A	125
173	Economic	Agricultural	Meadow Lea Orchard	174 Cadia Road Springside		Likely	Moderate	High	3A	125
175	Economic	Agricultural	Girraween Orchard	40 Carthew Road Canobolas		Likely	Moderate	High	3A	125
174	Economic	Agricultural	Ballykeane Orchard	38 Ballykeane Lane Springside		Likely	Moderate	High	3A	125
172	Economic	Agricultural	McClymont Holdings Orchard	45 Failford Lane Spring Creek		Likely	Moderate	High	3A	125
171	Economic	Agricultural	Coilsfield Orchard	331 Cadia Road Springside		Likely	Moderate	High	3A	125
176	Economic	Agricultural	Kirkwood Orchards	501 Canobolas Road Canobolas		Likely	Moderate	High	3A	125
177	Economic	Agricultural	Martinville Orchard	259 Canobolas Road Canobolas		Likely	Moderate	High	3A	125
178	Economic	Agricultural	Roweth Orchard	630 Canobolas Road Canobolas		Likely	Moderate	High	3A	125
0	Economic	Agricultural	Wests Orchard	Cargo Rd Orange		Likely	Moderate	High	3A	125
180	Economic	Agricultural	Bonny Glen Orchard			Likely	Moderate	High	3A	125
182	Economic	Agricultural	Lake Canobolas Road Orchards	Lake Canobolas Road Canobolas		Likely	Moderate	High	3A	125
183	Economic	Agricultural	Borenore Road Orchards	Borenore Road Borenore		Likely	Moderate	High	3A	125
184	Economic	Agricultural	Pearce Orchard	Pearce Lane Orange		Likely	Moderate	High	3A	125
170	Economic	Agricultural	Hillcrest Orchard	598 Cadia Road Springside		Likely	Moderate	High	3A	125
227	Economic	Agricultural	Richmond Grove Vineyards	109 Reids Flat Road Cowra		Likely	Moderate	High	3A	125
156	Economic	Agricultural	Sharpe Wines	789 Icely Road Emu Swamp	Cabonne	Likely	Moderate	High	3A	125
179	Economic	Agricultural	Roweth Orchards	298 Lake Canobolas Road Canobolas		Likely	Moderate	High	3A	125

Map ref	Asset type	Asset sub type	Asset name	Asset Location	LGA	Likelihood	Consequence	Risk	Priority	Treatment number
157	Economic	Agricultural	Toogoolah Vineyard	210 Phoenix Mine Road Lucknow	Orange	Likely	Moderate	High	3A	125
143	Economic	Agricultural	Lofty Vineyard	125 Mount Lofty Rd Nashdale	Cabonne	Likely	Moderate	High	3A	125
142	Economic	Agricultural	De Salis Wines	Wattleview" Mt Lofty Road Nashdale"	Blayney	Likely	Moderate	High	ЗA	125
141	Economic	Agricultural	Vin De Vie Vineyard	113 Nashdale Lane Nashdale	Cabonne	Likely	Moderate	High	3A	125
166	Economic	Agricultural	AP & S P/L Vineyard	3142 The Escort Way Cudal	Cabonne	Likely	Moderate	High	3A	125
169	Economic	Agricultural	Windowrie Wine Company	82 Cultowa Road Billimari		Likely	Moderate	High	3A	125
164	Economic	Agricultural	Bloodwood Estate Vineyard	231 Griffin Road Orange	Cabonne	Likely	Moderate	High	3A	125
162	Economic	Agricultural	Brittle Jack Chestnut Farm	645 Lookout Road Mullion Creek	Cabonne	Likely	Moderate	High	3A	125
161	Economic	Agricultural	Jarretts Vineyard	2329 Cargo Road Orange	Cabonne	Likely	Moderate	High	3A	125
144	Economic	Agricultural	Habitat Vineyard	329 Old Canobolas Rd Nashdale	Cabonne	Likely	Moderate	High	3A	125
159	Economic	Agricultural	Woodhouse Wines	627 Burrendong Way Orange	Orange	Likely	Moderate	High	3A	125
165	Economic	Agricultural	Ross Hill Vineyard	62 Griffin Road Orange	Cabonne	Likely	Moderate	High	3A	125
155	Economic	Agricultural	Prince of Orange Vineyard	1814 The Escort Way Borenore	Cabonne	Likely	Moderate	High	3A	125
154	Economic	Agricultural	Indigo Ridge Vineyards	719 Icely Road Orange	Cabonne	Likely	Moderate	High	3A	125
140	Economic	Agricultural	Highland Heritage Estate Wines	4968 Mitchell Highway Orange	Orange	Likely	Moderate	High	3A	125
139	Economic	Agricultural	Patina Wines	109 Summerhill Lane Lucknow	Orange	Likely	Moderate	High	3A	125
396	Economic	Agricultural	Moody's Wines	69 Stagecoach Road Emu Swamp		Likely	Minor	Medium	4	125
138	Economic	Agricultural	Mayfield Vineyard	954 Icely Road Orange	Cabonne	Likely	Moderate	High	3A	125
137	Economic	Agricultural	Mortimers Winery	780 Burrendong Way March	Cabonne	Likely	Moderate	High	3A	125
158	Economic	Agricultural	Turners Vineyard	4929 Mitchell Highway Orange	Orange	Likely	Moderate	High	3A	125
160	Economic	Agricultural	Windchime Wines	421 Strathmore Lane Molong	Cabonne	Likely	Moderate	High	3A	125

Map ref	Asset type	Asset sub type	Asset name	Asset Location	LGA	Likelihood	Consequence	Risk	Priority	Treatment number
149	Economic	Agricultural	Hillside Orchards	1207 The Escort Way Borenore	Cabonne	Likely	Moderate	High	3A	125
146	Economic	Agricultural	Gordon Hills Estate Vineyard	1119 Cargo Rd Orange	Cabonne	Likely	Moderate	High	3A	125
147	Economic	Agricultural	Canobolas Smith Wines	61 Boree Lane Lidster	Cabonne	Likely	Moderate	High	3A	125
153	Economic	Agricultural	Belgravia Vineyards	Tantallon Road Belgravia	Cabonne	Likely	Moderate	High	3A	125
148	Economic	Agricultural	Hedberg Hill Wines	701 The Escort Way Orange	Cabonne	Likely	Moderate	High	3A	125
163	Economic	Agricultural	Anynco Hazelnut Farm	995 Cadia Road Orange	Cabonne	Likely	Moderate	High	3A	125
167	Economic	Agricultural	Chiverton Grove Vineyard	605 Grenfell Road Cowra	Cowra	Likely	Moderate	High	3A	125
397	Economic	Agricultural	Orange Mountain Wines	10 Radnedge Lane Borenore		Likely	Minor	Medium	4	125
145	Economic	Agricultural	Cargo Road Winery	1064 Cargo Rd Orange	Cabonne	Likely	Moderate	High	3A	125
168	Economic	Agricultural	Spring Ridge Wines	880 Darbys Falls Road Cowra		Likely	Moderate	High	3A	125
151	Economic	Agricultural	Angullong Vineyards	2723 Four Mile Creek Rd Panuara		Likely	Moderate	High	3A	125
150	Economic	Agricultural	Printhie Wines	480 Yuranigh Road Molong	Cabonne	Likely	Moderate	High	3A	125
152	Economic	Agricultural	Barton Creek Vineyard	Nyrang Homestead" 154 Peabody Road Molong"	Cabonne	Likely	Moderate	High	3A	125
340	Economic	Commercial	Holmwood Silo	Mid western Highway Holmwood	Cowra	Likely	Moderate	High	3A	125
339	Economic	Commercial	Wattamondara Silo	Morongla St Wattamondara	Cowra	Likely	Moderate	High	3A	125
337	Economic	Commercial	Nyrang Creek Silo	5915 Warraderry Way Nyrang Creek	Cabonne	Likely	Moderate	High	3A	125
336	Economic	Commercial	Eugowra Silo	Nanima Street Eugowra	Cabonne	Likely	Moderate	High	3A	125
61	Economic	Commercial	Canola Mill	Carusle St Manildra		Likely	Major	Very High	2A	125
335	Economic	Commercial	Canowindra Silo	Gaskill St Canowindra	Cabonne	Likely	Moderate	High	3A	125
334	Economic	Commercial	Cumnock Silo	Railway Parade Cumnock	Cabonne	Likely	Moderate	High	3A	125

Map ref	Asset type	Asset sub type	Asset name	Asset Location	LGA	Likelihood	Consequence	Risk	Priority	Treatment number
82	Economic	Commercial	Cumulus Wines	892 Davys Plains Road Cudal	Cabonne	Likely	Major	Very High	2A	125
338	Economic	Commercial	Billimari Silo	Sloan St Billimari	Cowra	Likely	Moderate	High	3A	125
91	Economic	Commercial	Manildra Flour Mill		Cabonne	Possible	Catastrophic	Very High	2B	130
343	Economic	Commercial	Canobolas Eggs	137 Euchareena Rd Molong	Cabonne	Likely	Moderate	High	3A	125
342	Economic	Commercial	Molong Quarry	Quarry Road Molong	Cabonne	Likely	Moderate	High	3A	125
383	Economic	Commercial	Neslee Factory	Millthorpe Road Blayney		Unlikely	Catastrophic	High	3C	125
86	Economic	Infrastructur e	Totens Hill Communications Site	Emu Swamp Road Lucknow	Orange	Likely	Major	Very High	2A	29
398	Economic	Infrastructur e	Belview Hill Communications	Scenic Road Cowra	Cowra	Unlikely	Major	Medium	4	29
382	Economic	Infrastructur e	West Orange Telstra Communications Site	34 Wrights Lane Orange		Unlikely	Catastrophic	High	3C	238
85	Economic	Infrastructur e	Mt Meehan Radio Site	Tower Fire Trail Mullion Creek	Cabonne	Likely	Major	Very High	2A	29
107	Economic	Infrastructur e	Pennsylvania Tower	Bugs Ridge Trail Neville	Cowra	Almost certain	Moderate	Very High	2C	
32	Economic	Infrastructur e	High Voltage Power Lines	Canobolas Zone	Cowra	Almost certain	Major	Extreme	1C	66
84	Economic	Infrastructur e	Essential Energy Cowra Substation	716 Darbys Falls Rd Cowra	Cowra	Likely	Major	Very High	2A	106
11	Economic	Infrastructur e	Mt Canobolas Communication network	Mt Canobolas Road Canobolas	Cabonne	Likely	Catastrophic	Extreme	1B	29
83	Economic	Infrastructur e	Molong Substation	19 Back Daleyards Road Molong	Cabonne	Likely	Major	Very High	2A	108
0	Economic	Infrastructur e	Above Ground Low Voltage Power Lines	Canobolas Zone	Blayney	Likely	Major	Very High	2A	107
31	Economic	Infrastructur e	Mt Coonambro Communications	Wanera Lane Mandagery	Cabonne	Almost certain	Major	Extreme	1C	29
185	Economic	Infrastructur e	Karuga Park Communications	Bournewood Road Bournewood		Likely	Moderate	High	3A	29
381	Economic	Infrastructur e	Gas Pipeline Pumping Station	Darbys Falls Road Cowra		Unlikely	Catastrophic	High	3C	237

Map ref	Asset type	Asset sub type	Asset name	Asset Location	LGA	Likelihood	Consequence	Risk	Priority	Treatment number
51	Economic	Infrastructur e	Mt Ragan Communications	813 Dry Creek Road Lewis Ponds		Likely	Major	Very High	2A	29
52	Economic	Infrastructur e	Mt McDonald Communications	Blue Mantle Road Mt McDonald		Likely	Major	Very High	2A	29
101	Economic	Infrastructur e	Conimbla Communications	Major West Road Cowra		Almost certain	Moderate	Very High	2C	29
12	Economic	Infrastructur e	Mt Macquarie Communications	Mt Macquarie Road Blayney		Likely	Catastrophic	Extreme	1B	29
79	Economic	Infrastructur e	Electricity Substation Cumnock	Baldry Rd Cumnock	Cabonne	Likely	Major	Very High	2A	106
106	Economic	Infrastructur e	Forestry Tower	Mt Canobolas	Cabonne	Almost certain	Moderate	Very High	2C	
0	Economic	Tourist and Recreational	Borenore Caves	Borenore	Cabonne	Likely	Moderate	High	3A	171
59	Economic	Tourist and Recreational	Wyangala Dam Tourist Park	Reg Hailstone Way Wyangala	Cowra	Likely	Major	Very High	2A	110;111
405	Economic	Tourist and Recreational	Cowra Prisoner of War Camp	Sakura Avenue Cowra		Likely	Minor	Medium	4	251
0	Economic	Tourist and Recreational	Ophir Reserve	Ophir Road Ophir	Cabonne	Likely	Minor	Medium	4	287;253
379	Economic	Tourist and Recreational	Yuranigh Aboriginal Grave	Yuranigh Road Molong	Cabonne	Likely	Moderate	High	3A	162
0	Economic	Tourist and Recreational	Mt Canobolas Lookout	Mt Canobolas	Cabonne	Likely	Moderate	High	3A	207;261;290;291
412	Economic	Mines	Copper Hill Mine	Copper Hill Molong	Cabonne	Likely	Minor	Medium	4	254
0	Economic	Mines	Doctors Hill Mines	Lewis Ponds Road Ophir		Likely	Moderate	High	3A	208
423	Economic	Mines	Cadia Valley Mines	Cadia Road Cadia	Blayney	Unlikely	Major	Medium	4	257
341	Economic	Mines	Broula Mine	Mid Western Highway Bumbaldry	Cowra	Likely	Moderate	High	3A	209
16	Economic	Commercial Forest	Mt Macquarie Softwood Plantations	Canobolas Zone	Cabonne	Likely	Catastrophic	Extreme	1B	262;263;267;273; 286;288;293
7	Economic	Commercial Forest	Vittoria State Forest	Vittoria	Cabonne	Almost certain	Catastrophic	Extreme	1A	262;263;267;273; 286;288;293
6	Economic	Commercial Forest	Kinross Pine Plantation	Clifton Grove	Cabonne	Almost certain	Catastrophic	Extreme	1A	262;263;267;273; 286;288;293
15	Economic	Commercial Forest	Mullion State Forest	Mullion Creek	Blayney	Likely	Catastrophic	Extreme	1B	262;263;267;273; 286;288;293

Map ref	Asset type	Asset sub type	Asset name	Asset Location	LGA	Likelihood	Consequence	Risk	Priority	Treatment number
17	Economic	Commercial Forest	Roseberg State Forest	Garland	Blayney	Likely	Catastrophic	Extreme	1B	262;263;267;273; 286;283;288;293
14	Economic	Commercial Forest	Glenwood State Forest Softwood Plantation	Cargo Road Lidster		Likely	Catastrophic	Extreme	1B	262;263;267;273; 286;288;293
5	Economic	Commercial Forest	Canobolas Softwood Plantations	Mt Canobolas	Cabonne	Almost certain	Catastrophic	Extreme	1A	262;263;267;273; 286;288;283;293
81	Economic	Commercial Forest	Private Softwood Plantations	Mullion Creek	Cabonne	Likely	Major	Very High	2A	119;120
87	Economic	Drinking Water Catchment	Lake Rowlands Catchment	Blayney LGA	Blayney	Likely	Major	Very High	2A	112
104	Economic	Drinking Water Catchment	Orange Water Catchment	Orange LGA	Orange	Almost certain	Moderate	Very High	2C	126
105	Economic	Drinking Water Catchment	Molong Water Catchment	Molong LGA	Cabonne	Almost certain	Moderate	Very High	2C	126
90	Economic	Drinking Water Catchment	Cowra Drinking Water Catchment		Cowra	Likely	Major	Very High	2A	126
102	Environment	Endangered	Pomaderris queenslandica	Hervey Range / Currembunya Section Goobang NP	Cabonne	Almost certain	Moderate	Very High	2C	146;147
0	Environment	Endangered	Box Gum Woodland	All of Canobolas Zone	Blayney	Almost certain	Moderate	Very High	2C	163
0	Environment	Endangered	Diuris pedunculata	Clergate, Mullion Creek, Springside	Cabonne	Almost certain	Major	Extreme	1C	67;68;69
0	Environment	Endangered	Fuzzy Box Woodland EEC	Baldry / Yeoval area	Cabonne	Almost certain	Moderate	Very High	2C	164
0	Environment	Vulnerable	Koala	Blayney & Cabonne LGA's	Blayney	Likely	Moderate	High	3A	215
332	Environment	Vulnerable	Dichanthium setosum	Borenore Caves	Cabonne	Likely	Moderate	High	3A	224;225
0	Environment	Vulnerable	Southern Myotis	Neville & Koorawatha	Blayney	Likely	Moderate	High	3A	223
0	Environment	Vulnerable	Yellow-bellied Glider	Mt Canobolas	Cabonne	Likely	Moderate	High	3A	222
0	Environment	Vulnerable	Yellow-bellied Sheathtail-bat	Canowindra & Cowra	Cowra	Likely	Moderate	High	3A	221

Map ref	Asset type	Asset sub type	Asset name	Asset Location	LGA	Likelihood	Consequence	Risk	Priority	Treatment number
0	Environment	Vulnerable	Squirrel Glider	Curumbenya Section Goobang NP, Cadia	Cabonne	Almost certain	Moderate	Very High	2C	151
0	Environment	Vulnerable	Spotted-tailed Quoll	Ophir & Roseberg	Blayney	Likely	Moderate	High	3A	220
0	Environment	Vulnerable	Sloane's Froglet	Wanda Wandong Section Goobang & Darbys Falls	Cabonne	Almost certain	Moderate	Very High	2C	150
0	Environment	Vulnerable	Rosenberg's Goanna	Cadia	Blayney	Likely	Major	Very High	2A	116
0	Environment	Vulnerable	Large-eared Pied Bat	Ophir	Cabonne	Likely	Moderate	High	3A	216;217
0	Environment	Vulnerable	Eastern Pygmy- possum	Curumbenya Section Goobang National Park	Cabonne	Almost certain	Moderate	Very High	2C	148;149
411	Environment	Vulnerable	Philotheca ericifolia	Nangar National Park	Cabonne	Likely	Minor	Medium	4	255;256
0	Environment	Vulnerable	Eastern Bentwing- bat	Borenore Caves, Belgravia & Girralang Nature Reserve	Cabonne	Likely	Moderate	High	3A	214
331	Environment	Vulnerable	Swainsona sericea	Woodstock	Cowra	Likely	Moderate	High	3A	210;211
330	Environment	Vulnerable	Tylophora linearis	Middle Earth Creek Mani	Cabonne	Likely	Moderate	High	3A	212;213
78	Environment	Vulnerable	Prostanthera cryptandroides subsp cryptandroides	Mandagery	Cabonne	Likely	Major	Very High	2A	113;114;115
329	Environment	Vulnerable	Swainsona sericea	Bowan Park	Cabonne	Likely	Moderate	High	3A	210;211
328	Environment	Vulnerable	Swainsona serices	Cudal	Cabonne	Likely	Moderate	High	3A	210;211
327	Environment	Vulnerable	Swainsona sericea	Cumnock	Cabonne	Likely	Moderate	High	3A	210;211
0	Environment	Vulnerable	Little Pied Bat	Bumberry Hills Manildra	Cabonne	Likely	Moderate	High	ЗA	218;219
0	Cultural	Aboriginal Significance	Site Group 1	Canobolas Zone	Blayney	Almost certain	Moderate	Very High	2C	152
0	Cultural	Aboriginal Significance	Site Group 5	Canobolas Zone	Blayney	Almost certain	Moderate	Very High	2C	155
0	Cultural	Aboriginal Significance	Site Group 4	Canobolas Zone	Blayney	Almost certain	Moderate	Very High	2C	154
0	Cultural	Aboriginal Significance	Site Group 3	Canobolas Zone	Blayney	Almost certain	Catastrophic	Extreme	1A	12

Map ref	Asset type	Asset sub type	Asset name	Asset Location	LGA	Likelihood	Consequence	Risk	Priority	Treatment number
0	Cultural	Aboriginal Significance	Site Group 2	Canobolas Zone	Blayney	Almost certain	Moderate	Very High	2C	153
276	Cultural	Non Indigenous	Coombing Vale Homestead & Outbuildings	959 Mount Macquarie Rd Neville	Blayney	Likely	Moderate	High	3A	117
239	Cultural	Non Indigenous	Borenore Railway Precinct	584 Borenore Road Borenore	Cabonne	Likely	Moderate	High	3A	117
325	Cultural	Non Indigenous	Garryowen	571 Forest Reefs Rd Forest Reefs	Blayney	Likely	Moderate	High	3A	117
326	Cultural	Non Indigenous	Mayville Homestead	902 Forest Reefs Rd Forest Reefs	Blayney	Likely	Moderate	High	3A	117
410	Cultural	Non Indigenous	Forest Reefs Tavern	1000 Forest Reefs Rd Forest Reefs	Blayney	Likely	Minor	Medium	4	117
77	Cultural	Non Indigenous	School, Resdience & Pine Plantation Forest Reefs	139 Long Swamp Rd Forest Reefs	Blayney	Likely	Major	Very High	2A	117
234	Cultural	Non Indigenous	Claremont Homestead	4841 Mitchell Highway Larras Lee	Cabonne	Likely	Moderate	High	3A	117
308	Cultural	Non Indigenous	Iralee Homestead, Gardens & Outbuildings	3011 Mid Western Highway Kings Plains	Blayney	Likely	Moderate	High	3A	117
238	Cultural	Non Indigenous	Nyrang Homestead	154 Peabody Rd Molong	Cabonne	Likely	Moderate	High	3A	117
322	Cultural	Non Indigenous	Uniting Church Forest Reefs	13 Calvert Lane Forest Reefs	Blayney	Likely	Moderate	High	3A	117
241	Cultural	Non Indigenous	Post Office / Hotel	2528 The Escort Way Boree	Cabonne	Likely	Moderate	High	3A	117
242	Cultural	Non Indigenous	Boree Cabonne Homestead	2951 The Escort Way Boree	Cabonne	Likely	Moderate	High	3A	117
243	Cultural	Non Indigenous	The Barracks / Post Office (Former)	1 Barrack St Toogong	Cabonne	Likely	Moderate	High	3A	117
244	Cultural	Non Indigenous	Building	5064 The Escort Way Toogong	Cabonne	Likely	Moderate	High	3A	117
0	Cultural	Non Indigenous	March Public School	780 Burrendong Way March	Orange	Likely	Moderate	High	3A	
344	Cultural	Non Indigenous	Dwelling (Former Post Office)	792 Burrendong Way March	Orange	Likely	Moderate	High	3A	
235	Cultural	Non Indigenous	Claremont	Mitchell Highway Larras Lee	Cabonne	Likely	Moderate	High	3A	117
316	Cultural	Non Indigenous	Suma Park Homestead	190 Ophir Rd Orange	Orange	Likely	Moderate	High	3A	117

Map ref	Asset type	Asset sub type	Asset name	Asset Location	LGA	Likelihood	Consequence	Risk	Priority	Treatment number
309	Cultural	Non Indigenous	Lynfern Homestead, Garden, Stable & Woolshed	3293 Mid Western Highway Kings Plains	Blayney	Likely	Moderate	High	3A	117
310	Cultural	Non Indigenous	Woolshed (Unusual)	222 Pounds lane Kings Plains	Blayney	Likely	Moderate	High	3A	117
311	Cultural	Non Indigenous	Kareela Homestead & Garden	61 Walkom Rd Kings Plains	Blayney	Likely	Moderate	High	3A	117
312	Cultural	Non Indigenous	Reform Mine Buildings & Relics	Mitchell Highway Lucknow	Orange	Likely	Moderate	High	3A	117
74	Cultural	Non Indigenous	Summer Hill House & Farm Buildings	4837 Mitchell Highway Lucknow	Orange	Likely	Major	Very High	2A	117
314	Cultural	Non Indigenous	Bloomfield House	15 Catto Close Orange	Orange	Likely	Moderate	High	3A	117
324	Cultural	Non Indigenous	Cherwood Park Catholic Church (Former)	51 Convent Lane Forest Reefs	Blayney	Likely	Moderate	High	3A	117
212	Cultural	Non Indigenous	Westbrook Stables & Trees	425 Forest Reefs Road Millthorpe		Likely	Moderate	High	3A	117
323	Cultural	Non Indigenous	Anglican Church Forest Reefs	20 Calvert Lane Forest Reefs	Blayney	Likely	Moderate	High	3A	117
65	Cultural	Non Indigenous	Browns Creek School & Gold Mine (Former)	755 Browns Ck Rd Browns Creek	Blayney	Likely	Major	Very High	2A	117
318	Cultural	Non Indigenous	Rosedale Homestead	671 Ophir Rd Orange	Orange	Likely	Moderate	High	3A	117
320	Cultural	Non Indigenous	Thurlstone House & Garden	26 Hills Lane Blayney	Blayney	Likely	Moderate	High	3A	117
76	Cultural	Non Indigenous	Trevlyn Woolshed	706 Beneree Road Beneree	Blayney	Likely	Major	Very High	2A	117
321	Cultural	Non Indigenous	Narellan Park	125 Burtons Lane Forest Reefs	Blayney	Likely	Moderate	High	3A	117
348	Cultural	Non Indigenous	Charmaine" Dwelling & Sheds"	730 Burrendong Way March	Orange	Likely	Moderate	High	3A	117
75	Cultural	Non Indigenous	Bloomfield Hospital Complex	1486 Forest Rd Orange	Orange	Likely	Major	Very High	2A	117
88	Cultural	Non Indigenous	Towac Pinnacle Park	Cnr Pinnacle & Walker Rd Canobolas	Orange	Likely	Major	Very High	2A	118
346	Cultural	Non Indigenous	Mirrimbeena" (Former School House)"	774 Burrendong Way March	Orange	Likely	Moderate	High	3A	117

Map ref	Asset type	Asset sub type	Asset name	Asset Location	LGA	Likelihood	Consequence	Risk	Priority	Treatment number
415	Cultural	Non Indigenous	Failford" Homestead"	45 failford Lane Springside	Orange	Likely	Minor	Medium	4	117
360	Cultural	Non Indigenous	Glenfield Country In (Former)	1007 Forest Rd Springside	Orange	Likely	Moderate	High	3A	117
361	Cultural	Non Indigenous	Evergreen" Homestead"	22 Evergreen Lane Springside	Orange	Likely	Moderate	High	3A	117
362	Cultural	Non Indigenous	Springside School	716 Cadia Rd Springside	Orange	Likely	Moderate	High	3A	117
364	Cultural	Non Indigenous	Bayoud-Inn (Former)	365 Cadia Rd Springside	Orange	Likely	Moderate	High	3A	117
421	Cultural	Non Indigenous	Glengarra" Homestead"	84 Mt Pleasant Lane Orange	Orange	Likely	Minor	Medium	4	117
366	Cultural	Non Indigenous	Sheltering Pines House & Gardens	784 Pinnacle Rd Canobolas	Orange	Likely	Moderate	High	3A	117
373	Cultural	Non Indigenous	Bloomfield Public School (Former)	11 Louie Lane Bloomfield	Orange	Likely	Moderate	High	3A	117
367	Cultural	Non Indigenous	Dockities House & Shed	8 Canobolas Rd Calare	Orange	Likely	Moderate	High	ЗA	117
368	Cultural	Non Indigenous	Thornleigh" Dwelling"	132 Canobolas Rd Calare	Orange	Likely	Moderate	High	ЗA	117
418	Cultural	Non Indigenous	Luxultan" Dwelling"	291 Canobolas Rd Canobolas	Orange	Likely	Minor	Medium	4	117
369	Cultural	Non Indigenous	Dwelling & Packing Sheds (Former)	168 Shiralee Rd Canobolas	Orange	Likely	Moderate	High	3A	117
370	Cultural	Non Indigenous	Dwelling	148 Shiralee Rd Canobolas	Orange	Likely	Moderate	High	3A	117
419	Cultural	Non Indigenous	Colveath" Homestead & Buildings"	100 Shiralee Road Canobolas	Orange	Likely	Minor	Medium	4	117
365	Cultural	Non Indigenous	Campbells Corner	Pinnacle Rd Canobolas	Orange	Likely	Moderate	High	3A	117
355	Cultural	Non Indigenous	Carramar" Dwelling"	26 Kinghorn Lane Huntley	Orange	Likely	Moderate	High	3A	117
315	Cultural	Non Indigenous	Rose Cottage	471 Canobolas Rd Canobolas	Orange	Likely	Moderate	High	ЗA	117
349	Cultural	Non Indigenous	Dwelling	678 Burrendong Way March	Orange	Likely	Moderate	High	3A	117
350	Cultural	Non Indigenous	Dwelling	8 Springbank Lane March	Orange	Likely	Moderate	High	ЗA	117
351	Cultural	Non Indigenous	Wyelba""	459 Clergate Rd March	Orange	Likely	Moderate	High	3A	

Map ref	Asset type	Asset sub type	Asset name	Asset Location	LGA	Likelihood	Consequence	Risk	Priority	Treatment number
352	Cultural	Non Indigenous	Dairy Creek Dwelling	5110 Mitchell Highway Summer Hill	Orange	Likely	Moderate	High	3A	117
353	Cultural	Non Indigenous	Rose, Shamrock & Thistle	115-119 Shadforth Drive Shadforth	Orange	Likely	Moderate	High	3A	117
422	Cultural	Non Indigenous	Brick Barn & Shed	98 Mt Pleasant Lane Orange	Orange	Likely	Minor	Medium	4	117
414	Cultural	Non Indigenous	Homestead	1706 Millthorpe Rd Springhill	Orange	Likely	Minor	Medium	4	117
347	Cultural	Non Indigenous	St Phillip's Anglican Church	768 Burrendong Way March	Orange	Likely	Moderate	High	3A	118
356	Cultural	Non Indigenous	Railway Shop	1067 Huntley Rd Huntley	Orange	Likely	Moderate	High	3A	117
357	Cultural	Non Indigenous	Winora" dwelling & Barn"	1208 Huntley Rd Huntley	Orange	Likely	Moderate	High	3A	117
358	Cultural	Non Indigenous	Tuckonie" "	793 Huntley Rd Huntley	Orange	Likely	Moderate	High	3A	117
359	Cultural	Non Indigenous	Adavale""	40 Brooking Lane Spring Creek	Orange	Likely	Moderate	High	3A	117
420	Cultural	Non Indigenous	Girraween" Dwelling"	150 Sourway Lane Canobolas	Orange	Likely	Minor	Medium	4	117
372	Cultural	Non Indigenous	Cottage	11 Shepherd Rd Bloomfield	Orange	Likely	Moderate	High	3A	117
354	Cultural	Non Indigenous	Edenglassie" two dwellings"	92 Whiley Rd Springhill	Orange	Likely	Moderate	High	3A	117
64	Cultural	Non Indigenous	Pair of Early Timber Cottages	651 Matthews Rd Tallwood	Blayney	Likely	Major	Very High	2A	117
409	Cultural	Non Indigenous	General Store (Former) & Residence	22 Selwyn St Barry	Blayney	Likely	Minor	Medium	4	117
267	Cultural	Non Indigenous	Nuneham Park Woolshed & Dairy	449 Millpost Creek Rd Mandurama	Blayney	Likely	Moderate	High	3A	117
268	Cultural	Non Indigenous	Robinlee Homestead	93 Hilltop Lane Garland	Blayney	Likely	Moderate	High	3A	117
269	Cultural	Non Indigenous	Hilltop Homestead	88 Hilltop Lane Garland	Blayney	Likely	Moderate	High	3A	117
270	Cultural	Non Indigenous	Sunny Downs Woolshed	430 Belubula Way Mandurama	Blayney	Likely	Moderate	High	3A	117
271	Cultural	Non Indigenous	Coombing Park Homestead & Outbuildings	5607 Mid Western Highway Carcoar	Blayney	Likely	Moderate	High	3A	117

Map ref	Asset type	Asset sub type	Asset name	Asset Location	LGA	Likelihood	Consequence	Risk	Priority	Treatment number
272	Cultural	Non Indigenous	Errowanbang Homestead, Outbuildings & Garden	1553 Burnt Yards Rd Errowanbang	Blayney	Likely	Moderate	High	ЗA	117
273	Cultural	Non Indigenous	Old Errowanbang	64 Old Errowanbang Rd Errowanbang	Blayney	Likely	Moderate	High	3A	117
263	Cultural	Non Indigenous	Sydenham Homestead & Buildings	192 Mandurama Rd Mandurama	Blayney	Likely	Moderate	High	ЗA	117
274	Cultural	Non Indigenous	Vermont Homestead, Woolshed & Buildings	339 Tallwood Rd Beneree	Blayney	Likely	Moderate	High	ЗА	117
262	Cultural	Non Indigenous	Rockville Homestead, Granary & Woolshed	2 Millpost Creek Rd Mandurama	Blayney	Likely	Moderate	High	ЗA	117
275	Cultural	Non Indigenous	Highfield Homestead & Tree Planting	21 Fell Timber Rd Carcoar	Blayney	Likely	Moderate	High	3A	117
277	Cultural	Non Indigenous	Fernill - Dan Charters Cottages & Stables	798 Neville Rd Neville	Blayney	Likely	Moderate	High	3A	117
278	Cultural	Non Indigenous	Blayney Lime Kilns	339 Millthorpe Rd Blayney	Blayney	Likely	Moderate	High	3A	117
279	Cultural	Non Indigenous	Cottage & Gardens	274 Millthorpe Rd Blayney	Blayney	Likely	Moderate	High	3A	117
281	Cultural	Non Indigenous	Bundaleer Homestead, Shed & Bakery (Former)	33 Prices Lane Blayney	Blayney	Likely	Moderate	High	3A	117
282	Cultural	Non Indigenous	Slaughter House (Former)	3400 Hobbys Yards Rd Blayney	Blayney	Likely	Moderate	High	3A	117
283	Cultural	Non Indigenous	Allonby House & Garden	3165 Hobbys Yards Rd Blayney	Blayney	Likely	Moderate	High	ЗA	117
284	Cultural	Non Indigenous	Costello's Inn (Former)	3180 Hobbys Yards Rd Blayney	Blayney	Likely	Moderate	High	3A	117
317	Cultural	Non Indigenous	Clifton Grove Homestead	2 Coolabah Dr Clifton Grove	Cabonne	Likely	Moderate	High	3A	117
63	Cultural	Non Indigenous	Cooramilla Woolshed	167 Beneree Rd Browns Creek	Blayney	Likely	Major	Very High	2A	117
224	Cultural	Non Indigenous	Cornish Engine Room	Cadia Valley Mine Site		Likely	Moderate	High	3A	117

Map ref	Asset type	Asset sub type	Asset name	Asset Location	LGA	Likelihood	Consequence	Risk	Priority	Treatment number
213	Cultural	Non Indigenous	Grove Farm Homestead	273 Forest Reefs Rd Millthorpe		Likely	Moderate	High	3A	117
214	Cultural	Non Indigenous	Woodlands	271 Forest Reefs Rd Millthorpe		Likely	Moderate	High	3A	117
215	Cultural	Non Indigenous	Allowah Driveway Plantings	33 Smiths Lane Millthorpe		Likely	Moderate	High	3A	117
216	Cultural	Non Indigenous	Canberra House, Gardens & Associated buildings	85 Forest Reefs Rd Millthorpe		Likely	Moderate	High	3A	117
217	Cultural	Non Indigenous	The Pines Cottage & Avenue of Pines	73 Forest Reefs Rd Millthorpe		Likely	Moderate	High	3A	117
218	Cultural	Non Indigenous	Railway Station Complex Millthorpe	1 Station Place Millthorpe	Blayney	Likely	Moderate	High	3A	117
219	Cultural	Non Indigenous	Spring Grove House , Gardens & Outbuildings	1334 Millthorpe Rd Millthorpe		Likely	Moderate	High	3A	117
220	Cultural	Non Indigenous	St Mark Evangelist Anglican Church	52 Park St Millthorpe		Likely	Moderate	High	3A	117
264	Cultural	Non Indigenous	Sunny Ridge Homestead, Coach House & Stables	58 Belubula Way Mandurama	Blayney	Likely	Moderate	High	3A	117
222	Cultural	Non Indigenous	The Wattles Driveway Plantings & Garden	1400 Vittoria Rd Millthorpe		Likely	Moderate	High	3A	117
66	Cultural	Non Indigenous	Barry School & Residence (Former)	21-23 Selwyn St Barry	Blayney	Likely	Major	Very High	2A	117
225	Cultural	Non Indigenous	Carcoar Railway Station	Station St Carcoar		Likely	Moderate	High	3A	117
226	Cultural	Non Indigenous	Newbridge Railway Station	Caloola St Newbridge	Blayney	Likely	Moderate	High	3A	117
229	Cultural	Non Indigenous	Yullundry Homestead, Stables & Outbuildings	3191 Banjo Paterson Way Cumnock	Cabonne	Likely	Moderate	High	3A	117
230	Cultural	Non Indigenous	Geneffe Homestead & Outbuildings	156 Burrawong Rd Cumnock	Cabonne	Likely	Moderate	High	3A	117
247	Cultural	Non Indigenous	Woodstock Railway Station	Glenlogan St Woodstock	Cowra	Likely	Moderate	High	3A	117
249	Cultural	Non Indigenous	Clifden Homestead & Outbuildings	1521 Belubula Way Mandurama	Blayney	Likely	Moderate	High	3A	117

Map ref	Asset type	Asset sub type	Asset name	Asset Location	LGA	Likelihood	Consequence	Risk	Priority	Treatment number
250	Cultural	Non Indigenous	Millamolong Homestead & Post Office (Former)	425 Millamolong Rd Mandurama	Blayney	Likely	Moderate	High	3A	117
252	Cultural	Non Indigenous	Sion Hill Homestead	199 Garland Rd Lyndhurst	Blayney	Likely	Moderate	High	3A	117
253	Cultural	Non Indigenous	Ellen Gowan House	15 Mount McDonald Rd Lyndhurst	Blayney	Likely	Moderate	High	3A	117
221	Cultural	Non Indigenous	St Canice's Roman Catholic Church	70 Park St Millthorpe		Likely	Moderate	High	3A	117
70	Cultural	Non Indigenous	Moorilda Public School (Former)	782 Moorilda Rd Moorilda	Blayney	Likely	Major	Very High	2A	117
285	Cultural	Non Indigenous	Athol Homestead, Mill/Stable & Gardens	84 Newbridge Rd Blayney	Blayney	Likely	Moderate	High	3A	117
68	Cultural	Non Indigenous	Lachlan Downs Cottage	1795 Hobbys Yards Rd Barry	Blayney	Likely	Major	Very High	2A	117
289	Cultural	Non Indigenous	School House (Former) & Garden	11 Church Lane Hobbys Yards	Blayney	Likely	Moderate	High	3A	117
290	Cultural	Non Indigenous	St Peters Presbyterian Church & Cemetery	9 Church Lane Hobbys Yards	Blayney	Likely	Moderate	High	3A	117
291	Cultural	Non Indigenous	Neville Showground	54 Pascoe St Neville	Blayney	Likely	Moderate	High	3A	117
293	Cultural	Non Indigenous	Three Cottages	10-44 Moorilda St Neville	Blayney	Likely	Moderate	High	3A	117
297	Cultural	Non Indigenous	Showerlea Homestead & Garden	456 Moorilda Rd Moorilda	Blayney	Likely	Moderate	High	3A	117
69	Cultural	Non Indigenous	Roseleigh Woolshed	617 Moorilda Rd Moorilda	Blayney	Likely	Major	Very High	2A	117
67	Cultural	Non Indigenous	Springvale Homestead	1983 Hobbys Yards Rd Barry	Blayney	Likely	Major	Very High	2A	117
299	Cultural	Non Indigenous	St Brigid's Roman Catholic Church (Former)	24 St Brigids Lane Moorilda	Blayney	Likely	Moderate	High	3A	117
287	Cultural	Non Indigenous	St Theresa's Roman Catholic Church (Former)	18 Selwyn St Barry	Blayney	Likely	Moderate	High	3A	117
71	Cultural	Non Indigenous	Glengowna Homestead	782 Moorilda Road Moorilda	Blayney	Likely	Major	Very High	2A	117
300	Cultural	Non Indigenous	Moorilda Flour Mill (Remants	410 Moorilda Rd Moorilda	Blayney	Likely	Moderate	High	3A	117

Map ref	Asset type	Asset sub type	Asset name	Asset Location	LGA	Likelihood	Consequence	Risk	Priority	Treatment number
301	Cultural	Non Indigenous	Anglican Church (Former)	890 Moorilda Rd Moorilda	Blayney	Likely	Moderate	High	3A	117
302	Cultural	Non Indigenous	St David's Presbyterian Church	305 Three Brothers Rd Newbridge	Blayney	Likely	Moderate	High	3A	117
303	Cultural	Non Indigenous	Lynch's Homestead (Ruins)	973 Moorilda Rd Newbridge	Blayney	Likely	Moderate	High	3A	117
72	Cultural	Non Indigenous	St. Bartholomew The Apostle Anglican Church	11 Blayney St Newbridge	Blayney	Likely	Major	Very High	2A	117
306	Cultural	Non Indigenous	Shamrock Homestead & Garden	191 Village Rd Newbridge	Blayney	Likely	Moderate	High	3A	117
307	Cultural	Non Indigenous	Trendon Grange Homestead	602 Village Road Newbridge	Blayney	Likely	Moderate	High	3A	117
298	Cultural	Non Indigenous	Cross Hills Homestead, Woolshed & Shearers Quarters	1021 Three Brothers Rd Hobbys Yards	Blayney	Likely	Moderate	High	3A	117
288	Cultural	Non Indigenous	Tearsdale Park Homestead	1835 Hobbys Yards Rd Barry	Blayney	Likely	Moderate	High	3A	117
73	Cultural	Non Indigenous	Kings Plains Anglican Church	2935 Mid Western Highway Kings Plains	Blayney	Likely	Major	Very High	2A	117

## Appendix 3 Treatment Register

Priority (Risk Rating)	ID	Asset Name	Class	Strategy	Treat ment ID	Action Description	Responsible Agencies	Other RA	Support Agencies			Yea	ar		
	0	Site Group 3	Cultural Heritage	Hazard Reduction	12	As per Conditions for Hazard Reduction	OEH		TI CL;LGA;Pr ivate;RMS ;RFS;FCN SW;Other	[1617]	[1718]	[1819]	[1920]	[2021]	[2122]
	3	Bloomfield Health	Human	Hazard Reduction	6	Maintain APZ around building	Other	Dept of Health	RFS	[1617]	[1718]	[1819]	[1920]	[2021]	[2122]
	3	Complex	Settlement	Ignition Management	11	Dept Health fire management plan to be followed	Other	Dept of Health	RFS	[1617]	[1718]	[1819]	[1920]	[2021]	[2122]
	4	Riverside	Human	Hazard Reduction	6	Maintain APZ around building	Other	Dept of Health	RFS	[1617]	[1718]	[1819]	[1920]	[2021]	[2122]
	4	Riverside	Settlement	Ignition Management	11	Dept Health fire management plan to be followed	Other	Dept of Health	RFS	[1617]	[1718]	[1819]	[1920]	[2021]	[2122]
1A				Hazard	267	Undertake burning within SFAZ as required	FCNSW			[1617]	[1718]	[1819]	[1920]	[2021]	[2122]
Extreme				Reduction	273	Undertake Mosiac Burning within LMZ	FCNSW			[1617]	[1718]	[1819]	[1920]	[2021]	[2122]
					283	Man Fire Towers during BFDP as required	FCNSW			[1617]	[1718]	[1819]	[1920]	[2021]	[2122]
		<b>.</b>		Ignition Management	286	Activate no burn plan	FCNSW			[1617]	[1718]	[1819]	[1920]	[2021]	[2122]
	5	Canobolas Softwood Plantations	Economic	5	288	Undertake patrols during BFDP as required	FCNSW			[1617]	[1718]	[1819]	[1920]	[2021]	[2122]
					262	Inspect and Maintain Strategic Fire Trails	FCNSW			[1617]	[1718]	[1819]	[1920]	[2021]	[2122]
				Preparedness	263	Inspect and maintain perimeter fire breaks	FCNSW			[1617]	[1718]	[1819]	[1920]	[2021]	[2122]
					293	Implement FC NSW State of Preparedness Guidelines	FCNSW			[1617]	[1718]	[1819]	[1920]	[2021]	[2122]

Priority (Risk Rating)	ID	Asset Name	Class	Strategy	Treat ment ID	Action Description	Responsible Agencies	Other RA	Support Agencies			Yea	ır		
				Hazard	267	Undertake burning within SFAZ as required	FCNSW			[1617]	[1718]	[1819]	[1920]	[2021]	[2122]
				Reduction	273	Undertake Mosiac Burning within LMZ	FCNSW			[1617]	[1718]	[1819]	[1920]	[2021]	[2122]
				Ignition	286	Activate no burn plan	FCNSW			[1617]	[1718]	[1819]	[1920]	[2021]	[2122]
	6	Kinross Pine	Economic	Management	288	Undertake patrols during BFDP as required	FCNSW			[1617]	[1718]	[1819]	[1920]	[2021]	[2122]
		Plantation			262	Inspect and Maintain Strategic Fire Trails	FCNSW			[1617]	[1718]	[1819]	[1920]	[2021]	[2122]
				Preparedness	263	Inspect and maintain perimeter fire breaks	FCNSW			[1617]	[1718]	[1819]	[1920]	[2021]	[2122]
					293	Implement FC NSW State of Preparedness Guidelines	FCNSW			[1617]	[1718]	[1819]	[1920]	[2021]	[2122]
				Hazard	267	Undertake burning within SFAZ as required	FCNSW			[1617]	[1718]	[1819]	[1920]	[2021]	[2122]
				Reduction	273	Undertake Mosiac Burning within LMZ	FCNSW			[1617]	[1718]	[1819]	[1920]	[2021]	[2122]
				Ignition	286	Activate no burn plan	FCNSW			[1617]	[1718]	[1819]	[1920]	[2021]	[2122]
	7	Vittoria State	Economic	Management	288	Undertake patrols during BFDP as required	FCNSW			[1617]	[1718]	[1819]	[1920]	[2021]	[2122]
	7	Forest			262	Inspect and Maintain Strategic Fire Trails	FCNSW			[1617]	[1718]	[1819]	[1920]	[2021]	[2122]
				Preparedness	263	Inspect and maintain perimeter fire breaks	FCNSW			[1617]	[1718]	[1819]	[1920]	[2021]	[2122]
					293	Implement FC NSW State of Preparedness Guidelines	FCNSW			[1617]	[1718]	[1819]	[1920]	[2021]	[2122]
	23	Baldry Isolated Rural	Human Settlement	Community Education	60	Deliver Gum Tree Meetings/Worksho ps	RFS			[1617]		[1819]		[2021]	

Priority (Risk Rating)	ID	Asset Name	Class	Strategy	Treat ment ID	Action Description	Responsible Agencies	Other RA	Support Agencies			Yea	ır		
		Forest			1	Undertake mosaic burning within LMZ	RFS		LGA;OEH; Private;R MS;DPI;F CNSW;Ot her	[1617]	[1718]	[1819]	[1920]	[2021]	[2122]
					2	Maintain road side SFAZs	LGA		RFS	[1617]	[1718]	[1819]	[1920]	[2021]	[2122]
				Hazard Reduction	260	Undertake burning within SFAZ as required	OEH			[1617]	[1718]	[1819]	[1920]	[2021]	[2122]
					269	Undertake Mosiac Burning within LMZ	OEH			[1617]	[1718]	[1819]	[1920]	[2021]	[2122]
					270	Undertake Mosiac Burning within LMZ	TI CL			[1617]	[1718]	[1819]	[1920]	[2021]	[2122]
					261	Activate no burn plan	OEH			[1617]	[1718]	[1819]	[1920]	[2021]	[2122]
				Ignition Management	290	Restrict access during BFDP as required	OEH			[1617]	[1718]	[1819]	[1920]	[2021]	[2122]
					291	Undertake patrols during BFDP as required	OEH			[1617]	[1718]	[1819]	[1920]	[2021]	[2122]
					60	Deliver Gum Tree Meetings/Worksho ps	RFS			[1617]		[1819]		[2021]	
	93	Lidster Cargo Rd	Human	Community Education	135	Undertake targeted community engagemant activity	RFS			[1617]	[1718]	[1819]	[1920]	[2021]	[2122]
		Forest	Settlement	Hazard Reduction	1	Undertake mosaic burning within LMZ	RFS		LGA;OEH; Private;R MS;DPI;F CNSW;Ot her	[1617]	[1718]	[1819]	[1920]	[2021]	[2122]
					2	Maintain road side SFAZs	LGA		RFS	[1617]	[1718]	[1819]	[1920]	[2021]	[2122]
		Cranky Rock			60	Deliver Gum Tree Meetings/Worksho ps	RFS			[1617]		[1819]		[2021]	
1B (Extreme)		Estate Canowindr a	Human Settlement	Community Education	135	Undertake targeted community engagemant activity	RFS			[1617]	[1718]	[1819]	[1920]	[2021]	[2122]

Priority (Risk Rating)	ID	Asset Name	Class	Strategy	Treat ment ID	Action Description	Responsible Agencies	Other RA	Support Agencies			Yea	ır		
					2	Maintain road side SFAZs	LGA		RFS	[1617]	[1718]	[1819]	[1920]	[2021]	[2122]
				Hazard Reduction	25	Undertake proactive S66 inspections	RFS			[1617]	[1718]	[1819]	[1920]	[2021]	[2122]
					265	Undertake burning within SFAZ as required	Private		RFS	[1617]	[1718]	[1819]	[1920]	[2021]	[2122]
				Property	4	Prepare and implement Community Protection Plan	RFS				[1718]				
				Planning	7	Prepare and implement Community Protection Plan	RFS		LGA;Privat e			[1819]			
	11	Mt Canobolas Communic ation network	Economic	Hazard Reduction	29	Implement Communications site APZ program	RFS			[1617]	[1718]	[1819]	[1920]	[2021]	[2122]
	12	Mt Macquarie Communic ations	Economic	Hazard Reduction	29	Implement Communications site APZ program	RFS			[1617]	[1718]	[1819]	[1920]	[2021]	[2122]
	13	Kallara	Human Settlement	Hazard Reduction	48	Maintain APZ around buildings	Private			[1617]	[1718]	[1819]	[1920]	[2021]	[2122]
				Hazard	267	Undertake burning within SFAZ as required	FCNSW			[1617]	[1718]	[1819]	[1920]	[2021]	[2122]
				Reduction	273	Undertake Mosiac Burning within LMZ	FCNSW			[1617]	[1718]	[1819]	[1920]	[2021]	[2122]
				Ignition	286	Activate no burn plan	FCNSW			[1617]	[1718]	[1819]	[1920]	[2021]	[2122]
	14	Glenwood State Forest	Economic	Management	288	Undertake patrols during BFDP as required	FCNSW			[1617]	[1718]	[1819]	[1920]	[2021]	[2122]
		Softwood Plantation			262	Inspect and Maintain Strategic Fire Trails	FCNSW			[1617]	[1718]	[1819]	[1920]	[2021]	[2122]
				Preparedness	263	Inspect and maintain perimeter fire breaks	FCNSW			[1617]	[1718]	[1819]	[1920]	[2021]	[2122]
					293	Implement FC NSW State of Preparedness Guidelines	FCNSW			[1617]	[1718]	[1819]	[1920]	[2021]	[2122]

Priority (Risk Rating)	ID	Asset Name	Class	Strategy	Treat ment ID	Action Description	Responsible Agencies	Other RA	Support Agencies			Yea	ar		
				Hazard	267	Undertake burning within SFAZ as required	FCNSW			[1617]	[1718]	[1819]	[1920]	[2021]	[2122]
				Reduction	273	Undertake Mosiac Burning within LMZ	FCNSW			[1617]	[1718]	[1819]	[1920]	[2021]	[2122]
				Ignition	286	Activate no burn plan	FCNSW			[1617]	[1718]	[1819]	[1920]	[2021]	[2122]
	15	Mullion State	Economic	Ignition Management	288	Undertake patrols during BFDP as required	FCNSW			[1617]	[1718]	[1819]	[1920]	[2021]	[2122]
		Forest			262	Inspect and Maintain Strategic Fire Trails	FCNSW			[1617]	[1718]	[1819]	[1920]	[2021]	[2122]
				Preparedness	263	Inspect and maintain perimeter fire breaks	FCNSW			[1617]	[1718]	[1819]	[1920]	[2021]	[2122]
					293	Implement FC NSW State of Preparedness Guidelines	FCNSW			[1617]	[1718]	[1819]	[1920]	[2021]	[2122]
				Hazard	267	Undertake burning within SFAZ as required	FCNSW			[1617]	[1718]	[1819]	[1920]	[2021]	[2122]
				Reduction	273	Undertake Mosiac Burning within LMZ	FCNSW			[1617]	[1718]	[1819]	[1920]	[2021]	[2122]
				Ignition	286	Activate no burn plan	FCNSW			[1617]	[1718]	[1819]	[1920]	[2021]	[2122]
	16	Mt Macquarie Softwood	Economic	Management	288	Undertake patrols during BFDP as required	FCNSW			[1617]	[1718]	[1819]	[1920]	[2021]	[2122]
		Plantations			262	Inspect and Maintain Strategic Fire Trails	FCNSW			[1617]	[1718]	[1819]	[1920]	[2021]	[2122]
				Preparedness	263	Inspect and maintain perimeter fire breaks	FCNSW			[1617]	[1718]	[1819]	[1920]	[2021]	[2122]
					293	Implement FC NSW State of Preparedness Guidelines	FCNSW			[1617]	[1718]	[1819]	[1920]	[2021]	[2122]
	17	Roseberg State	Foonomia	Hazard	267	Undertake burning within SFAZ as required	FCNSW			[1617]	[1718]	[1819]	[1920]	[2021]	[2122]
	17	Forest	Economic	Reduction	273	Undertake Mosiac Burning within LMZ	FCNSW			[1617]	[1718]	[1819]	[1920]	[2021]	[2122]

Priority (Risk Rating)	ID	Asset Name	Class	Strategy	Treat ment ID	Action Description	Responsible Agencies	Other RA	Support Agencies			Yea	ar		
					283	Man Fire Towers during BFDP as required	FCNSW			[1617]	[1718]	[1819]	[1920]	[2021]	[2122]
				Ignition Management	286	Activate no burn plan	FCNSW			[1617]	[1718]	[1819]	[1920]	[2021]	[2122]
					288	Undertake patrols during BFDP as required	FCNSW			[1617]	[1718]	[1819]	[1920]	[2021]	[2122]
					262	Inspect and Maintain Strategic Fire Trails	FCNSW			[1617]	[1718]	[1819]	[1920]	[2021]	[2122]
				Preparedness	263	Inspect and maintain perimeter fire breaks	FCNSW			[1617]	[1718]	[1819]	[1920]	[2021]	[2122]
					293	Implement FC NSW State of Preparedness Guidelines	FCNSW			[1617]	[1718]	[1819]	[1920]	[2021]	[2122]
	19	Abby Lodge	Human Settlement	Hazard Reduction	48	Maintain APZ around buildings	Private			[1617]	[1718]	[1819]	[1920]	[2021]	[2122]
				Community Education	135	Undertake targeted community engagemant activity	RFS			[1617]	[1718]	[1819]	[1920]	[2021]	[2122]
					266	Deliver Gumtree meetings / workshops	RFS				[1718]		[1920]	[2021]	
		Clifton			1	Undertake mosaic burning within LMZ	RFS		LGA;OEH; Private;R MS;DPI;F CNSW;Ot her	[1617]	[1718]	[1819]	[1920]	[2021]	[2122]
	20	Grove - Strathnook	Human Settlement		2	Maintain road side SFAZs	LGA		RFS	[1617]	[1718]	[1819]	[1920]	[2021]	[2122]
	Strat			Hazard Reduction	265	Undertake burning within SFAZ as required	Private		RFS	[1617]	[1718]	[1819]	[1920]	[2021]	[2122]
					267	Undertake burning within SFAZ as required	FCNSW			[1617]	[1718]	[1819]	[1920]	[2021]	[2122]
					270	Undertake Mosiac Burning within LMZ	TI CL			[1617]	[1718]	[1819]	[1920]	[2021]	[2122]
				Preparedness	262	Inspect and Maintain Strategic Fire Trails	FCNSW			[1617]	[1718]	[1819]	[1920]	[2021]	[2122]

Priority (Risk Rating)	ID	Asset Name	Class	Strategy	Treat ment ID	Action Description	Responsible Agencies	Other RA	Support Agencies			Yea	ır		
					268	Inspect and Maintain Strategic Fire Trails	TI CL			[1617]	[1718]	[1819]	[1920]	[2021]	[2122]
				Property Planning	82	Prepare and implement Community Protection Plan	RFS			[1617]				[2021]	
				Community Education	135	Undertake targeted community engagemant activity	RFS			[1617]	[1718]	[1819]	[1920]	[2021]	[2122]
					266	Deliver Gumtree meetings / workshops	RFS				[1718]		[1920]	[2021]	
					1	Undertake mosaic burning within LMZ	RFS		LGA;OEH; Private;R MS;DPI;F CNSW;Ot her	[1617]	[1718]	[1819]	[1920]	[2021]	[2122]
					2	Maintain road side SFAZs	LGA		RFS	[1617]	[1718]	[1819]	[1920]	[2021]	[2122]
		Clifton		Hazard	260	Undertake burning within SFAZ as required	OEH			[1617]	[1718]	[1819]	[1920]	[2021]	[2122]
	21	Grove - Summer Hill	Human Settlement	Reduction	265	Undertake burning within SFAZ as required	Private		RFS	[1617]	[1718]	[1819]	[1920]	[2021]	[2122]
					269	Undertake Mosiac Burning within LMZ	OEH			[1617]	[1718]	[1819]	[1920]	[2021]	[2122]
					270	Undertake Mosiac Burning within LMZ	TI CL			[1617]	[1718]	[1819]	[1920]	[2021]	[2122]
					261	Activate no burn plan	OEH			[1617]	[1718]	[1819]	[1920]	[2021]	[2122]
				Ignition Management	290	Restrict access during BFDP as required	OEH			[1617]	[1718]	[1819]	[1920]	[2021]	[2122]
					291	Undertake patrols during BFDP as required	OEH			[1617]	[1718]	[1819]	[1920]	[2021]	[2122]
				Preparedness	264	Inspect and Maintain Strategic Fire Trails	RFS			[1617]	[1718]	[1819]	[1920]	[2021]	[2122]

Priority (Risk Rating)	ID	Asset Name	Class	Strategy	Treat ment ID	Action Description	Responsible Agencies	Other RA	Support Agencies			Yea	ır		
				Property Planning	82	Prepare and implement Community Protection Plan	RFS			[1617]				[2021]	
					60	Deliver Gum Tree Meetings/Worksho ps	RFS			[1617]		[1819]		[2021]	
				Community Education	135	Undertake targeted community engagemant activity	RFS			[1617]	[1718]	[1819]	[1920]	[2021]	[2122]
	22 C F	Mullion Creek - Range	Human Settlement	Hazard	1	Undertake mosaic burning within LMZ	RFS		LGA;OEH; Private;R MS;DPI;F CNSW;Ot her	[1617]	[1718]	[1819]	[1920]	[2021]	[2122]
		Road		Reduction	2	Maintain road side SFAZs	LGA		RFS	[1617]	[1718]	[1819]	[1920]	[2021]	[2122]
					271	Inspect and Maintain fire breaks as required	Private		RFS	[1617]	[1718]	[1819]	[1920]	[2021]	[2122]
				Preparedness	264	Inspect and Maintain Strategic Fire Trails	RFS			[1617]	[1718]	[1819]	[1920]	[2021]	[2122]
				Property Planning	289	Implement and Maintain Hotspots Program	RFS			[1617]	[1718]	[1819]	[1920]	[2021]	[2122]
					60	Deliver Gum Tree Meetings/Worksho ps	RFS			[1617]		[1819]		[2021]	
				Community Education	135	Undertake targeted community engagemant activity	RFS			[1617]	[1718]	[1819]	[1920]	[2021]	[2122]
	35	Mullion	Human		2	Maintain road side SFAZs	LGA		RFS	[1617]	[1718]	[1819]	[1920]	[2021]	[2122]
		Creek Village	Settlement	Hazard Reduction	25	Undertake proactive S66 inspections	RFS			[1617]	[1718]	[1819]	[1920]	[2021]	[2122]
				Reduction	70	Maintain Rail Corridor	Other	John Hollan d Group		[1617]	[1718]	[1819]	[1920]	[2021]	[2122]
				Preparedness	274	Inspect and Maintain water points	LGA	· ·		[1617]	[1718]	[1819]	[1920]	[2021]	[2122]

Priority (Risk Rating)	ID	Asset Name	Class	Strategy	Treat ment ID	Action Description	Responsible Agencies	Other RA	Support Agencies			Yea	ır		
				Property Planning	4	Prepare and implement Community Protection Plan	RFS				[1718]				
				Community Education	135	Undertake targeted community engagemant activity	RFS			[1617]	[1718]	[1819]	[1920]	[2021]	[2122]
	95	Springside Giles Rd	Human		266	Deliver Gumtree meetings / workshops	RFS				[1718]		[1920]	[2021]	
		Glies Ru	Settlement	Hazard Reduction	1	Undertake mosaic burning within LMZ	RFS		LGA;OEH; Private;R MS;DPI;F CNSW;Ot her	[1617]	[1718]	[1819]	[1920]	[2021]	[2122]
					2	Maintain road side SFAZs	LGA		RFS	[1617]	[1718]	[1819]	[1920]	[2021]	[2122]
					60	Deliver Gum Tree Meetings/Worksho ps	RFS			[1617]		[1819]		[2021]	
				Community Education	135	Undertake targeted community engagemant activity	RFS			[1617]	[1718]	[1819]	[1920]	[2021]	[2122]
		Mt			1	Undertake mosaic burning within LMZ	RFS		LGA;OEH; Private;R MS;DPI;F CNSW;Ot her	[1617]	[1718]	[1819]	[1920]	[2021]	[2122]
	49 1	McDonald Blue	Human Settlement	Hazard Reduction	2	Maintain road side SFAZs	LGA		RFS	[1617]	[1718]	[1819]	[1920]	[2021]	[2122]
		Mantle			166	Deliver Hotspots Program	RFS				[1718]				
					265	Undertake burning within SFAZ as required	Private		RFS	[1617]	[1718]	[1819]	[1920]	[2021]	[2122]
				Preparedness	264	Inspect and Maintain Strategic Fire Trails	RFS			[1617]	[1718]	[1819]	[1920]	[2021]	[2122]
				Property Planning	7	Prepare and implement Community Protection Plan	RFS		LGA;Privat e			[1819]			

Priority (Risk Rating)	ID	Asset Name	Class	Strategy	Treat ment ID	Action Description	Responsible Agencies	Other RA	Support Agencies			Yea	ır		
					60	Deliver Gum Tree Meetings/Worksho ps	RFS			[1617]		[1819]		[2021]	
				Community Education	135	Undertake targeted community engagemant activity	RFS			[1617]	[1718]	[1819]	[1920]	[2021]	[2122]
					2	Maintain road side SFAZs	LGA		RFS	[1617]	[1718]	[1819]	[1920]	[2021]	[2122]
					260	Undertake burning within SFAZ as required	OEH			[1617]	[1718]	[1819]	[1920]	[2021]	[2122]
	49 2	Merrigano wry Stoney		Hazard Reduction	265	Undertake burning within SFAZ as required	Private		RFS	[1617]	[1718]	[1819]	[1920]	[2021]	[2122]
	2	2 Hill Rd Settlement		269	Undertake Mosiac Burning within LMZ	OEH			[1617]	[1718]	[1819]	[1920]	[2021]	[2122]	
					294	Undertake burning within a SFAZ	TI CL			[1617]	[1718]	[1819]	[1920]	[2021]	[2122]
					261	Activate no burn plan	OEH			[1617]	[1718]	[1819]	[1920]	[2021]	[2122]
				Ignition Management	290	Restrict access during BFDP as required	OEH			[1617]	[1718]	[1819]	[1920]	[2021]	[2122]
					291	Undertake patrols during BFDP as required	OEH			[1617]	[1718]	[1819]	[1920]	[2021]	[2122]
				Property Planning	78	Prepare and implement CPP	RFS		LGA;Privat e;Other				[1920]		
				Community Education	47	Carry out school visits	RFS						[1920]		
	1 Sct	Mullion Creek	Human	Hazard Reduction	104	Maintain APZ around buildings	Other	Dept of Educa tion		[1617]	[1718]	[1819]	[1920]	[2021]	[2122]
		School	Settlement	Property Planning	292	Develop & maintain emergency plan Dept Educ/Health	Other	Dept of Educa tion & Health		[1617]	[1718]	[1819]	[1920]	[2021]	[2122]
	52 2	Towac Rural Forest	Human Settlement	Community Education	60	Deliver Gum Tree Meetings/Worksho ps	RFS			[1617]		[1819]		[2021]	

Priority (Risk Rating)	ID	Asset Name	Class	Strategy	Treat ment ID	Action Description	Responsible Agencies	Other RA	Support Agencies			Yea	ar		
					135	Undertake targeted community engagemant activity	RFS			[1617]	[1718]	[1819]	[1920]	[2021]	[2122]
					1	Undertake mosaic burning within LMZ	RFS		LGA;OEH; Private;R MS;DPI;F CNSW;Ot her	[1617]	[1718]	[1819]	[1920]	[2021]	[2122]
				Hazard	2	Maintain road side SFAZs	LGA		RFS	[1617]	[1718]	[1819]	[1920]	[2021]	[2122]
				Reduction	70	Maintain Rail Corridor	Other	John Hollan d Group		[1617]	[1718]	[1819]	[1920]	[2021]	[2122]
					269	Undertake Mosiac Burning within LMZ	OEH			[1617]	[1718]	[1819]	[1920]	[2021]	[2122]
					261	Activate no burn plan	OEH			[1617]	[1718]	[1819]	[1920]	[2021]	[2122]
				Ignition Management	290	Restrict access during BFDP as required	OEH			[1617]	[1718]	[1819]	[1920]	[2021]	[2122]
					291	Undertake patrols during BFDP as required	OEH			[1617]	[1718]	[1819]	[1920]	[2021]	[2122]
				Preparedness	272	Inspect and Maintain Strategic Fire Trails	OEH			[1617]	[1718]	[1819]	[1920]	[2021]	[2122]
					67	No fire more than once every 10 yrs	OEH		TI CL;LGA;Pr ivate;RFS; FCNSW	[1617]	[1718]	[1819]	[1920]	[2021]	[2122]
1C (Extreme)	0	Diuris pedunculat a	Environme ntal	Hazard Reduction	68	No fire in Spring or Autumn	OEH		TI CL;LGA;Pr ivate;RFS; FCNSW	[1617]	[1718]	[1819]	[1920]	[2021]	[2122]
					69	No slashing, trittering or tree removal	OEH		TI CL;LGA;Pr ivate;RFS; FCNSW	[1617]	[1718]	[1819]	[1920]	[2021]	[2122]
	30	Washpen Isolated Rural	Human Settlement	Community Education	60	Deliver Gum Tree Meetings/Worksho ps	RFS			[1617]		[1819]		[2021]	

Priority (Risk Rating)	ID	Asset Name	Class	Strategy	Treat ment ID	Action Description	Responsible Agencies	Other RA	Support Agencies			Yea	ır		
		Forest			135	Undertake targeted community engagemant activity	RFS			[1617]	[1718]	[1819]	[1920]	[2021]	[2122]
					1	Undertake mosaic burning within LMZ	RFS		LGA;OEH; Private;R MS;DPI;F CNSW;Ot her	[1617]	[1718]	[1819]	[1920]	[2021]	[2122]
					2	Maintain road side SFAZs	LGA		RFS	[1617]	[1718]	[1819]	[1920]	[2021]	[2122]
				Hazard Reduction	260	Undertake burning within SFAZ as required	OEH			[1617]	[1718]	[1819]	[1920]	[2021]	[2122]
					265	Undertake burning within SFAZ as required	Private		RFS	[1617]	[1718]	[1819]	[1920]	[2021]	[2122]
					269	Undertake Mosiac Burning within LMZ	OEH			[1617]	[1718]	[1819]	[1920]	[2021]	[2122]
					261	Activate no burn plan	OEH			[1617]	[1718]	[1819]	[1920]	[2021]	[2122]
				Ignition Management	290	Restrict access during BFDP as required	OEH			[1617]	[1718]	[1819]	[1920]	[2021]	[2122]
					291	Undertake patrols during BFDP as required	OEH			[1617]	[1718]	[1819]	[1920]	[2021]	[2122]
				Preparedness	272	Inspect and Maintain Strategic Fire Trails	OEH			[1617]	[1718]	[1819]	[1920]	[2021]	[2122]
	31	Mt Coonambr o Communic ations	Economic	Hazard Reduction	29	Implement Communications site APZ program	RFS			[1617]	[1718]	[1819]	[1920]	[2021]	[2122]
	32	High Voltage Power Lines	Economic	Hazard Reduction	66	Maintain powerline veasement	Other	Trans grid		[1617]	[1718]	[1819]	[1920]	[2021]	[2122]
	34	Panuara Isolated Rural (Forest)	Human Settlement	Community Education	135	Undertake targeted community engagemant activity	RFS			[1617]	[1718]	[1819]	[1920]	[2021]	[2122]

Priority (Risk Rating)	ID	Asset Name	Class	Strategy	Treat ment ID	Action Description	Responsible Agencies	Other RA	Support Agencies			Yea	ır		
					266	Deliver Gumtree meetings / workshops	RFS				[1718]		[1920]	[2021]	
				Hazard	1	Undertake mosaic burning within LMZ	RFS		LGA;OEH; Private;R MS;DPI;F CNSW;Ot her	[1617]	[1718]	[1819]	[1920]	[2021]	[2122]
				Reduction	2	Maintain road side SFAZs	LGA		RFS	[1617]	[1718]	[1819]	[1920]	[2021]	[2122]
					273	Undertake Mosiac Burning within LMZ	FCNSW			[1617]	[1718]	[1819]	[1920]	[2021]	[2122]
				Preparedness	262	Inspect and Maintain Strategic Fire Trails	FCNSW			[1617]	[1718]	[1819]	[1920]	[2021]	[2122]
				Community Education	135	Undertake targeted community engagemant activity	RFS			[1617]	[1718]	[1819]	[1920]	[2021]	[2122]
					266	Deliver Gumtree meetings / workshops	RFS				[1718]		[1920]	[2021]	
	48 8	Neville Kentucky Rd	Human Settlement	Hazard	1	Undertake mosaic burning within LMZ	RFS		LGA;OEH; Private;R MS;DPI;F CNSW;Ot her	[1617]	[1718]	[1819]	[1920]	[2021]	[2122]
				Reduction	2	Maintain road side SFAZs	LGA		RFS	[1617]	[1718]	[1819]	[1920]	[2021]	[2122]
					273	Undertake Mosiac Burning within LMZ	FCNSW			[1617]	[1718]	[1819]	[1920]	[2021]	[2122]
				Preparedness	262	Inspect and Maintain Strategic Fire Trails	FCNSW			[1617]	[1718]	[1819]	[1920]	[2021]	[2122]
2A (Very High)	0	Above Ground Low Voltage Power Lines	Economic	Hazard Reduction	107	Maintain powerline easement	Other	Essent ial Energ y		[1617]	[1718]	[1819]	[1920]	[2021]	[2122]
		Rosenberg' s Goanna	Environme ntal	Hazard Reduction	116	Restrict removal of Termite mounds & fallen timber	OEH		LGA;RFS; FCNSW;O ther	[1617]	[1718]	[1819]	[1920]	[2021]	[2122]

Priority (Risk Rating)	ID	Asset Name	Class	Strategy	Treat ment ID	Action Description	Responsible Agencies	Other RA	Support Agencies			Yea	ar		
					60	Deliver Gum Tree Meetings/Worksho ps	RFS			[1617]		[1819]		[2021]	
				Community Education	135	Undertake targeted community engagemant activity	RFS			[1617]	[1718]	[1819]	[1920]	[2021]	[2122]
					1	Undertake mosaic burning within LMZ	RFS		LGA;OEH; Private;R MS;DPI;F CNSW;Ot her	[1617]	[1718]	[1819]	[1920]	[2021]	[2122]
					2	Maintain road side SFAZs	LGA		RFS	[1617]	[1718]	[1819]	[1920]	[2021]	[2122]
			ie Human Settlement	Hazard Reduction	260	Undertake burning within SFAZ as required	OEH			[1617]	[1718]	[1819]	[1920]	[2021]	[2122]
	9	Barryrenie			265	Undertake burning within SFAZ as required	Private		RFS	[1617]	[1718]	[1819]	[1920]	[2021]	[2122]
					269	Undertake Mosiac Burning within LMZ	OEH			[1617]	[1718]	[1819]	[1920]	[2021]	[2122]
					261	Activate no burn plan	OEH			[1617]	[1718]	[1819]	[1920]	[2021]	[2122]
				Ignition Management	290	Restrict access during BFDP as required	OEH			[1617]	[1718]	[1819]	[1920]	[2021]	[2122]
					291	Undertake patrols during BFDP as required	OEH			[1617]	[1718]	[1819]	[1920]	[2021]	[2122]
				Droporodpooo	264	Inspect and Maintain Strategic Fire Trails	RFS			[1617]	[1718]	[1819]	[1920]	[2021]	[2122]
				Preparedness	272	Inspect and Maintain Strategic Fire Trails	OEH			[1617]	[1718]	[1819]	[1920]	[2021]	[2122]
					60	Deliver Gum Tree Meetings/Worksho ps	RFS			[1617]		[1819]		[2021]	
	24	Wyangala Village	Human Settlement	Community Education	135	Undertake targeted community engagemant activity	RFS			[1617]	[1718]	[1819]	[1920]	[2021]	[2122]
				Hazard Reduction	2	Maintain road side SFAZs	LGA		RFS	[1617]	[1718]	[1819]	[1920]	[2021]	[2122]

Priority (Risk Rating)	ID	Asset Name	Class	Strategy	Treat ment ID	Action Description	Responsible Agencies	Other RA	Support Agencies			Yea	ır		
					25	Undertake proactive S66 inspections	RFS			[1617]	[1718]	[1819]	[1920]	[2021]	[2122]
				Preparedness	274	Inspect and Maintain water points	LGA			[1617]	[1718]	[1819]	[1920]	[2021]	[2122]
				Community Education	135	Undertake targeted community engagemant activity	RFS			[1617]	[1718]	[1819]	[1920]	[2021]	[2122]
					266	Deliver Gumtree meetings / workshops	RFS				[1718]		[1920]	[2021]	
					1	Undertake mosaic burning within LMZ	RFS		LGA;OEH; Private;R MS;DPI;F CNSW;Ot her	[1617]	[1718]	[1819]	[1920]	[2021]	[2122]
					2	Maintain road side SFAZs	LGA		RFS	[1617]	[1718]	[1819]	[1920]	[2021]	[2122]
		Manana		Hazard Reduction	260	Undertake burning within SFAZ as required	OEH			[1617]	[1718]	[1819]	[1920]	[2021]	[2122]
	27	Mogong Isolated Forest	Human Settlement		265	Undertake burning within SFAZ as required	Private		RFS	[1617]	[1718]	[1819]	[1920]	[2021]	[2122]
					269	Undertake Mosiac Burning within LMZ	OEH			[1617]	[1718]	[1819]	[1920]	[2021]	[2122]
					261	Activate no burn plan	OEH			[1617]	[1718]	[1819]	[1920]	[2021]	[2122]
				Ignition Management	290	Restrict access during BFDP as required	OEH			[1617]	[1718]	[1819]	[1920]	[2021]	[2122]
					291	Undertake patrols during BFDP as required	OEH			[1617]	[1718]	[1819]	[1920]	[2021]	[2122]
				Dranaradasaa	264	Inspect and Maintain Strategic Fire Trails	RFS			[1617]	[1718]	[1819]	[1920]	[2021]	[2122]
				Preparedness	272	Inspect and Maintain Strategic Fire Trails	OEH			[1617]	[1718]	[1819]	[1920]	[2021]	[2122]
	28	Red Hill Isolated Rural	Human Settlement	Community Education	60	Deliver Gum Tree Meetings/Worksho ps	RFS			[1617]		[1819]		[2021]	

Priority (Risk Rating)	ID	Asset Name	Class	Strategy	Treat ment ID	Action Description	Responsible Agencies	Other RA	Support Agencies			Yea	ır		
					135	Undertake targeted community engagemant activity	RFS			[1617]	[1718]	[1819]	[1920]	[2021]	[2122]
					1	Undertake mosaic burning within LMZ	RFS		LGA;OEH; Private;R MS;DPI;F CNSW;Ot her	[1617]	[1718]	[1819]	[1920]	[2021]	[2122]
				Hazard	2	Maintain road side SFAZs	LGA		RFS	[1617]	[1718]	[1819]	[1920]	[2021]	[2122]
				Reduction	70	Maintain Rail Corridor	Other	John Hollan d Group		[1617]	[1718]	[1819]	[1920]	[2021]	[2122]
					265	Undertake burning within SFAZ as required	Private		RFS	[1617]	[1718]	[1819]	[1920]	[2021]	[2122]
				Preparedness	264	Inspect and Maintain Strategic Fire Trails	RFS			[1617]	[1718]	[1819]	[1920]	[2021]	[2122]
					60	Deliver Gum Tree Meetings/Worksho ps	RFS			[1617]		[1819]		[2021]	
				Community Education	135	Undertake targeted community engagemant activity	RFS			[1617]	[1718]	[1819]	[1920]	[2021]	[2122]
	29	Bocobra	obra Human Settlement		1	Undertake mosaic burning within LMZ	RFS		LGA;OEH; Private;R MS;DPI;F CNSW;Ot her	[1617]	[1718]	[1819]	[1920]	[2021]	[2122]
					2	Maintain road side SFAZs	LGA		RFS	[1617]	[1718]	[1819]	[1920]	[2021]	[2122]
				Hazard Reduction	70	Maintain Rail Corridor	Other	John Hollan d Group		[1617]	[1718]	[1819]	[1920]	[2021]	[2122]
					260	Undertake burning within SFAZ as required	OEH			[1617]	[1718]	[1819]	[1920]	[2021]	[2122]
					269	Undertake Mosiac Burning within LMZ	OEH			[1617]	[1718]	[1819]	[1920]	[2021]	[2122]

Priority (Risk Rating)	ID	Asset Name	Class	Strategy	Treat ment ID	Action Description	Responsible Agencies	Other RA	Support Agencies			Yea	ar		
					261	Activate no burn plan	OEH			[1617]	[1718]	[1819]	[1920]	[2021]	[2122]
				Ignition Management	290	Restrict access during BFDP as required	OEH			[1617]	[1718]	[1819]	[1920]	[2021]	[2122]
					291	Undertake patrols during BFDP as required	OEH			[1617]	[1718]	[1819]	[1920]	[2021]	[2122]
				Preparedness	264	Inspect and Maintain Strategic Fire Trails	RFS			[1617]	[1718]	[1819]	[1920]	[2021]	[2122]
					272	Inspect and Maintain Strategic Fire Trails	OEH			[1617]	[1718]	[1819]	[1920]	[2021]	[2122]
					60	Deliver Gum Tree Meetings/Worksho ps	RFS			[1617]		[1819]		[2021]	
		Gap		Community Education	135	Undertake targeted community engagemant activity	RFS			[1617]	[1718]	[1819]	[1920]	[2021]	[2122]
	33	Isolated Rural Forest	Human Settlement	Hazard	1	Undertake mosaic burning within LMZ	RFS		LGA;OEH; Private;R MS;DPI;F CNSW;Ot her	[1617]	[1718]	[1819]	[1920]	[2021]	[2122]
				Reduction	2	Maintain road side SFAZs	LGA		RFS	[1617]	[1718]	[1819]	[1920]	[2021]	[2122]
					270	Undertake Mosiac Burning within LMZ	TI CL			[1617]	[1718]	[1819]	[1920]	[2021]	[2122]
				Community Education	276	Deliver Gumtree meetings/worksho ps	RFS			[1617]		[1819]	[1920]		
	37	Cumnock Village	nnock Human lage Settlement Hazard Reduction	Hazard	1	Undertake mosaic burning within LMZ	RFS		LGA;OEH; Private;R MS;DPI;F CNSW;Ot her	[1617]	[1718]	[1819]	[1920]	[2021]	[2122]
				Reduction	2	Maintain road side SFAZs	LGA		RFS	[1617]	[1718]	[1819]	[1920]	[2021]	[2122]
				25	Undertake proactive S66 inspections	RFS			[1617]	[1718]	[1819]	[1920]	[2021]	[2122]	

Priority (Risk Rating)	ID	Asset Name	Class	Strategy	Treat ment ID	Action Description	Responsible Agencies	Other RA	Support Agencies			Yea	ır		
				Community Education	135	Undertake targeted community engagemant activity	RFS			[1617]	[1718]	[1819]	[1920]	[2021]	[2122]
					276	Deliver Gumtree meetings/worksho ps	RFS			[1617]		[1819]	[1920]		
					1	Undertake mosaic burning within LMZ	RFS		LGA;OEH; Private;R MS;DPI;F CNSW;Ot her	[1617]	[1718]	[1819]	[1920]	[2021]	[2122]
					2	Maintain road side SFAZs	LGA		RFS	[1617]	[1718]	[1819]	[1920]	[2021]	[2122]
	38	Eugowra	Human		25	Undertake proactive S66 inspections	RFS			[1617]	[1718]	[1819]	[1920]	[2021]	[2122]
	30	Eugowia	Settlement	Hazard Reduction	70	Maintain Rail Corridor	Other	John Hollan d Group		[1617]	[1718]	[1819]	[1920]	[2021]	[2122]
					260	Undertake burning within SFAZ as required	OEH			[1617]	[1718]	[1819]	[1920]	[2021]	[2122]
					270	Undertake Mosiac Burning within LMZ	TI CL			[1617]	[1718]	[1819]	[1920]	[2021]	[2122]
					278	Inspect and Maintain fire breaks as required	TI CL			[1617]	[1718]	[1819]	[1920]	[2021]	[2122]
				Preparedness	274	Inspect and Maintain water points	LGA			[1617]	[1718]	[1819]	[1920]	[2021]	[2122]
				Property Planning	78	Prepare and implement CPP	RFS		LGA;Privat e;Other				[1920]		
				Community Education	279	Deliver Gumtree meetings/worksho ps	RFS				[1718]		[1920]		[2122]
					2	Maintain road side SFAZs	LGA		RFS	[1617]	[1718]	[1819]	[1920]	[2021]	[2122]
	40	Billimari Village	Human Settlement	Hazard Reduction	25	Undertake proactive S66 inspections	RFS			[1617]	[1718]	[1819]	[1920]	[2021]	[2122]
				Reduction	70	Maintain Rail Corridor	Other	John Hollan d Group		[1617]	[1718]	[1819]	[1920]	[2021]	[2122]

Priority (Risk Rating)	ID	Asset Name	Class	Strategy	Treat ment ID	Action Description	Responsible Agencies	Other RA	Support Agencies			Yea	ar		
					265	Undertake burning within SFAZ as required	Private		RFS	[1617]	[1718]	[1819]	[1920]	[2021]	[2122]
					278	Inspect and Maintain fire breaks as required	TI CL			[1617]	[1718]	[1819]	[1920]	[2021]	[2122]
				Preparedness	274	Inspect and Maintain water points	LGA			[1617]	[1718]	[1819]	[1920]	[2021]	[2122]
				Property Planning	7	Prepare and implement Community Protection Plan	RFS		LGA;Privat e			[1819]			
					78	Prepare and implement CPP	RFS		LGA;Privat e;Other				[1920]		
					60	Deliver Gum Tree Meetings/Worksho ps	RFS			[1617]		[1819]		[2021]	
				Community Education	135	Undertake targeted community engagemant activity	RFS			[1617]	[1718]	[1819]	[1920]	[2021]	[2122]
					2	Maintain road side SFAZs	LGA		RFS	[1617]	[1718]	[1819]	[1920]	[2021]	[2122]
	43	Manduram a Village	Human Settlement		25	Undertake proactive S66 inspections	RFS			[1617]	[1718]	[1819]	[1920]	[2021]	[2122]
		a village	Gettiement	Hazard Reduction	70	Maintain Rail Corridor	Other	John Hollan d Group		[1617]	[1718]	[1819]	[1920]	[2021]	[2122]
					280	Inspect and Maintain fire breaks as required	LGA			[1617]	[1718]	[1819]	[1920]	[2021]	[2122]
				Preparedness	282	Inspect and Maintain water points	Other	Centra I Tablel ands Water		[1617]	[1718]	[1819]	[1920]	[2021]	[2122]
	46	Cargo Village	Human Settlement	Community Education	135	Undertake targeted community engagemant activity	RFS			[1617]	[1718]	[1819]	[1920]	[2021]	[2122]
					279	Deliver Gumtree meetings/worksho ps	RFS				[1718]		[1920]		[2122]

Priority (Risk Rating)	ID	Asset Name	Class	Strategy	Treat ment ID	Action Description	Responsible Agencies	Other RA	Support Agencies			Yea	ar		
					2	Maintain road side SFAZs	LGA		RFS	[1617]	[1718]	[1819]	[1920]	[2021]	[2122]
					25	Undertake proactive S66 inspections	RFS			[1617]	[1718]	[1819]	[1920]	[2021]	[2122]
				Hazard Reduction	267	Undertake burning within SFAZ as required	FCNSW			[1617]	[1718]	[1819]	[1920]	[2021]	[2122]
					270	Undertake Mosiac Burning within LMZ	TI CL			[1617]	[1718]	[1819]	[1920]	[2021]	[2122]
					280	Inspect and Maintain fire breaks as required	LGA			[1617]	[1718]	[1819]	[1920]	[2021]	[2122]
				Preparedness	282	Inspect and Maintain water points	Other	Centra I Tablel ands Water		[1617]	[1718]	[1819]	[1920]	[2021]	[2122]
				Community Education	135	Undertake targeted community engagemant activity	RFS			[1617]	[1718]	[1819]	[1920]	[2021]	[2122]
					266	Deliver Gumtree meetings / workshops	RFS				[1718]		[1920]	[2021]	
					1	Undertake mosaic burning within LMZ	RFS		LGA;OEH; Private;R MS;DPI;F CNSW;Ot her	[1617]	[1718]	[1819]	[1920]	[2021]	[2122]
	47	Ponds Isolated	Human	Hazard	2	Maintain road side SFAZs	LGA		RFS	[1617]	[1718]	[1819]	[1920]	[2021]	[2122]
		Rural		Reduction	269	Undertake Mosiac Burning within LMZ	OEH			[1617]	[1718]	[1819]	[1920]	[2021]	[2122]
					270	Undertake Mosiac Burning within LMZ	TI CL			[1617]	[1718]	[1819]	[1920]	[2021]	[2122]
					261	Activate no burn plan	OEH			[1617]	[1718]	[1819]	[1920]	[2021]	[2122]
				Ignition Management	290	Restrict access during BFDP as required	OEH			[1617]	[1718]	[1819]	[1920]	[2021]	[2122]
					291	Undertake patrols during BFDP as required	OEH			[1617]	[1718]	[1819]	[1920]	[2021]	[2122]

Priority (Risk Rating)	ID	Asset Name	Class	Strategy	Treat ment ID	Action Description	Responsible Agencies	Other RA	Support Agencies			Yea	r		
				Preparedness	264	Inspect and Maintain Strategic Fire Trails	RFS			[1617]	[1718]	[1819]	[1920]	[2021]	[2122]
				Community Education	135	Undertake targeted community engagemant activity	RFS			[1617]	[1718]	[1819]	[1920]	[2021]	[2122]
					276	Deliver Gumtree meetings/worksho ps	RFS			[1617]		[1819]	[1920]		
	48	Pural	Human		1	Undertake mosaic burning within LMZ	RFS		LGA;OEH; Private;R MS;DPI;F CNSW;Ot her	[1617]	[1718]	[1819]	[1920]	[2021]	[2122]
	40		Settlement	Hazard	2	Maintain road side SFAZs	LGA		RFS	[1617]	[1718]	[1819]	[1920]	[2021]	[2122]
				Reduction	25	Undertake proactive S66 inspections	RFS			[1617]	[1718]	[1819]	[1920]	[2021]	[2122]
					70	Maintain Rail Corridor	Other	John Hollan d Group		[1617]	[1718]	[1819]	[1920]	[2021]	[2122]
				Property Planning	82	Prepare and implement Community Protection Plan	RFS			[1617]				[2021]	
					60	Deliver Gum Tree Meetings/Worksho ps	RFS			[1617]		[1819]		[2021]	
				Community Education	135	Undertake targeted community engagemant activity	RFS			[1617]	[1718]	[1819]	[1920]	[2021]	[2122]
	49		Human Settlement	Hazard	1	Undertake mosaic burning within LMZ	RFS		LGA;OEH; Private;R MS;DPI;F CNSW;Ot her	[1617]	[1718]	[1819]	[1920]	[2021]	[2122]
				Reduction	2	Maintain road side SFAZs	LGA		RFS	[1617]	[1718]	[1819]	[1920]	[2021]	[2122]
					260	Undertake burning within SFAZ as required	OEH			[1617]	[1718]	[1819]	[1920]	[2021]	[2122]

Priority (Risk Rating)	ID	Asset Name	Class	Strategy	Treat ment ID	Action Description	Responsible Agencies	Other RA	Support Agencies			Yea	ır		
					265	Undertake burning within SFAZ as required	Private		RFS	[1617]	[1718]	[1819]	[1920]	[2021]	[2122]
					269	Undertake Mosiac Burning within LMZ	OEH			[1617]	[1718]	[1819]	[1920]	[2021]	[2122]
					270	Undertake Mosiac Burning within LMZ	TI CL			[1617]	[1718]	[1819]	[1920]	[2021]	[2122]
					294	Undertake burning within a SFAZ	TI CL			[1617]	[1718]	[1819]	[1920]	[2021]	[2122]
					261	Activate no burn plan	OEH			[1617]	[1718]	[1819]	[1920]	[2021]	[2122]
				Ignition Management	290	Restrict access during BFDP as required	OEH			[1617]	[1718]	[1819]	[1920]	[2021]	[2122]
					291	Undertake patrols during BFDP as required	OEH			[1617]	[1718]	[1819]	[1920]	[2021]	[2122]
				Preparedness	264	Inspect and Maintain Strategic Fire Trails	RFS			[1617]	[1718]	[1819]	[1920]	[2021]	[2122]
	51	Mt Ragan Communic ations	Economic	Hazard Reduction	29	Implement Communications site APZ program	RFS			[1617]	[1718]	[1819]	[1920]	[2021]	[2122]
	52	Mt McDonald Communic ations	Economic	Hazard Reduction	29	Implement Communications site APZ program	RFS			[1617]	[1718]	[1819]	[1920]	[2021]	[2122]
				Community Education	275	Carry out school visits	RFS				[1718]				[2122]
	54	Manduram a Public	Human Settlement	Hazard Reduction	104	Maintain APZ around buildings	Other	Dept of Educa tion		[1617]	[1718]	[1819]	[1920]	[2021]	[2122]
		School	Settement	Property Planning	292	Develop & maintain emergency plan Dept Educ/Health	Other	Dept of Educa tion & Health		[1617]	[1718]	[1819]	[1920]	[2021]	[2122]
		Cargo		Community Education	275	Carry out school visits	RFS				[1718]				[2122]
	56	Public School	Human Settlement	Hazard Reduction	104	Maintain APZ around buildings	Other	Dept of Educa tion		[1617]	[1718]	[1819]	[1920]	[2021]	[2122]

Priority (Risk Rating)	ID	Asset Name	Class	Strategy	Treat ment ID	Action Description	Responsible Agencies	Other RA	Support Agencies			Yea	ır		
				Property Planning	292	Develop & maintain emergency plan Dept Educ/Health	Other	Dept of Educa tion & Health		[1617]	[1718]	[1819]	[1920]	[2021]	[2122]
				Community Education	105	Conduct school education visit	RFS			[1617]				[2021]	
	57	Cumnock Public	Human Settlement	Hazard Reduction	104	Maintain APZ around buildings	Other	Dept of Educa tion		[1617]	[1718]	[1819]	[1920]	[2021]	[2122]
		School	Settlement	Property Planning	292	Develop & maintain emergency plan Dept Educ/Health	Other	Dept of Educa tion & Health		[1617]	[1718]	[1819]	[1920]	[2021]	[2122]
	58	Moyne Nursing Home Canowindr a	Human Settlement	Hazard Reduction	48	Maintain APZ around buildings	Private			[1617]	[1718]	[1819]	[1920]	[2021]	[2122]
		Wyangala Dam		Hazard Reduction	110	As per Wyangala Waters Management Plan	Other	Wyan gala Water s	RFS	[1617]	[1718]	[1819]	[1920]	[2021]	[2122]
	59	Tourist Park	Economic	Ignition Management	111	Manage camp fires	Other	Wyan gala State Water s	RFS	[1617]	[1718]	[1819]	[1920]	[2021]	[2122]
	61	Canola Mill	Economic	Hazard Reduction	125	Undertake maintenance program around buildings	Private			[1617]	[1718]	[1819]	[1920]	[2021]	[2122]
	62	Ophir Valley	Human	Hazard	48	Maintain APZ around buildings	Private			[1617]	[1718]	[1819]	[1920]	[2021]	[2122]
	02	Cabins	Settlement	Reduction	127	Undertake Mosiac Burn Program	Private			[1617]	[1718]	[1819]	[1920]	[2021]	[2122]
	63	Cooramilla Woolshed	Cultural Heritage	Hazard Reduction	117	Conduct APZ Maintenance	Private			[1617]	[1718]	[1819]	[1920]	[2021]	[2122]
	64	Pair of Early Timber Cottages	Cultural Heritage	Hazard Reduction	117	Conduct APZ Maintenance	Private			[1617]	[1718]	[1819]	[1920]	[2021]	[2122]

Priority (Risk Rating)	ID	Asset Name	Class	Strategy	Treat ment ID	Action Description	Responsible Agencies	Other RA	Support Agencies			Yea	ır		
	65	Browns Creek School & Gold Mine (Former)	Cultural Heritage	Hazard Reduction	117	Conduct APZ Maintenance	Private			[1617]	[1718]	[1819]	[1920]	[2021]	[2122]
	66	Barry School & Residence (Former)	Cultural Heritage	Hazard Reduction	117	Conduct APZ Maintenance	Private			[1617]	[1718]	[1819]	[1920]	[2021]	[2122]
	67	Springvale Homestead	Cultural Heritage	Hazard Reduction	117	Conduct APZ Maintenance	Private			[1617]	[1718]	[1819]	[1920]	[2021]	[2122]
	68	Lachlan Downs Cottage	Cultural Heritage	Hazard Reduction	117	Conduct APZ Maintenance	Private			[1617]	[1718]	[1819]	[1920]	[2021]	[2122]
	69	Roseleigh Woolshed	Cultural Heritage	Hazard Reduction	117	Conduct APZ Maintenance	Private			[1617]	[1718]	[1819]	[1920]	[2021]	[2122]
	70	Moorilda Public School (Former)	Cultural Heritage	Hazard Reduction	117	Conduct APZ Maintenance	Private			[1617]	[1718]	[1819]	[1920]	[2021]	[2122]
	71	Glengowna Homestead	Cultural Heritage	Hazard Reduction	117	Conduct APZ Maintenance	Private			[1617]	[1718]	[1819]	[1920]	[2021]	[2122]
	72	St. Bartholome w The Apostle Anglican Church	Cultural Heritage	Hazard Reduction	117	Conduct APZ Maintenance	Private			[1617]	[1718]	[1819]	[1920]	[2021]	[2122]
	73	Kings Plains Anglican Church	Cultural Heritage	Hazard Reduction	117	Conduct APZ Maintenance	Private			[1617]	[1718]	[1819]	[1920]	[2021]	[2122]
	74	Summer Hill House & Farm Buildings	Cultural Heritage	Hazard Reduction	117	Conduct APZ Maintenance	Private			[1617]	[1718]	[1819]	[1920]	[2021]	[2122]
	75	Bloomfield Hospital Complex	Cultural Heritage	Hazard Reduction	117	Conduct APZ Maintenance	Private			[1617]	[1718]	[1819]	[1920]	[2021]	[2122]
	76	Trevlyn Woolshed	Cultural Heritage	Hazard Reduction	117	Conduct APZ Maintenance	Private			[1617]	[1718]	[1819]	[1920]	[2021]	[2122]
	77	School, Resdience & Pine Plantation Forest Reefs	Cultural Heritage	Hazard Reduction	117	Conduct APZ Maintenance	Private			[1617]	[1718]	[1819]	[1920]	[2021]	[2122]

Priority (Risk Rating)	ID	Asset Name	Class	Strategy	Treat ment ID	Action Description	Responsible Agencies	Other RA	Support Agencies			Yea	ır		
		Dreatenthe		Hazard Reduction	114	No slashing, trittering or tree removal	OEH		LGA;Privat e;RFS;FC NSW;Othe r	[1617]	[1718]	[1819]	[1920]	[2021]	[2122]
	78	Prostanthe ra cryptandroi des subsp cryptandroi des	Environme ntal	Ignition Management	113	No fire more than once every 7 years	OEH		TI CL;LGA;Pr ivate;RFS; FCNSW;O ther	[1617]	[1718]	[1819]	[1920]	[2021]	[2122]
		ues		Preparedness	115	Runoff & sedimentation controls	LGA		TI CL;Private ;RFS;FCN SW;Other	[1617]	[1718]	[1819]	[1920]	[2021]	[2122]
	79	Electricity Substation Cumnock	Economic	Hazard Reduction	106	Conduct Mowing, Slashing & Trittering	Other	Essent ial Energ y		[1617]	[1718]	[1819]	[1920]	[2021]	[2122]
	81	Private Softwood	Economic	Preparedness	119	Inspect and maintain perimeter fire breaks	Private		RFS	[1617]	[1718]	[1819]	[1920]	[2021]	[2122]
	01	Plantations	Economic	Freparedness	120	Inspect and Maintain Strategic Fire Trails	Private		RFS	[1617]	[1718]	[1819]	[1920]	[2021]	[2122]
	82	Cumulus Wines	Economic	Hazard Reduction	125	Undertake maintenance program around buildings	Private			[1617]	[1718]	[1819]	[1920]	[2021]	[2122]
	83	Molong Substation	Economic	Hazard Reduction	108	Undertake maintenance programs around buildings	Other	Trans grid		[1617]	[1718]	[1819]	[1920]	[2021]	[2122]
	84	Essential Energy Cowra Substation	Economic	Hazard Reduction	106	Conduct Mowing, Slashing & Trittering	Other	Essent ial Energ V		[1617]	[1718]	[1819]	[1920]	[2021]	[2122]
	85	Mt Meehan Radio Site	Economic	Hazard Reduction	29	Implement Communications site APZ program	RFS			[1617]	[1718]	[1819]	[1920]	[2021]	[2122]
	86	Totens Hill Communic ations Site	Economic	Hazard Reduction	29	Implement Communications site APZ program	RFS			[1617]	[1718]	[1819]	[1920]	[2021]	[2122]
	87	Lake Rowlands Catchment	Economic	Ignition Management	112	Control Fire within Riparian area of lake	RFS			[1617]	[1718]	[1819]	[1920]	[2021]	[2122]
	88	Towac Pinnacle Park	Cultural Heritage	Hazard Reduction	118	Conduct hazard reduction burns	LGA		RFS	[1617]	[1718]	[1819]	[1920]	[2021]	[2122]

Priority (Risk Rating)	ID	Asset Name	Class	Strategy	Treat ment ID	Action Description	Responsible Agencies	Other RA	Support Agencies			Yea	r		
					60	Deliver Gum Tree Meetings/Worksho ps	RFS			[1617]		[1819]		[2021]	
				Community Education	135	Undertake targeted community engagemant activity	RFS			[1617]	[1718]	[1819]	[1920]	[2021]	[2122]
	89	North West Rural	Human Settlement		1	Undertake mosaic burning within LMZ	RFS		LGA;OEH; Private;R MS;DPI;F CNSW;Ot her	[1617]	[1718]	[1819]	[1920]	[2021]	[2122]
		Residential	Settlement	Hazard	2	Maintain road side SFAZs	LGA		RFS	[1617]	[1718]	[1819]	[1920]	[2021]	[2122]
				Reduction	25	Undertake proactive S66 inspections	RFS			[1617]	[1718]	[1819]	[1920]	[2021]	[2122]
					70	Maintain Rail Corridor	Other	John Hollan d Group		[1617]	[1718]	[1819]	[1920]	[2021]	[2122]
				Preparedness	274	Inspect and Maintain water points	LGA			[1617]	[1718]	[1819]	[1920]	[2021]	[2122]
	90	Cowra Drinking Water Catchment	Economic	Ignition Management	126	Reduce ignitions via permits	RFS		LGA;Privat e	[1617]	[1718]	[1819]	[1920]	[2021]	[2122]
					60	Deliver Gum Tree Meetings/Worksho ps	RFS			[1617]		[1819]		[2021]	
	12 8	Orange Molong Road	Human Settlement	Community Education	135	Undertake targeted community engagemant activity	RFS			[1617]	[1718]	[1819]	[1920]	[2021]	[2122]
	0	Windera Estate	Setternent	Hazard Reduction	1	Undertake mosaic burning within LMZ	RFS		LGA;OEH; Private;R MS;DPI;F CNSW;Ot her	[1617]	[1718]	[1819]	[1920]	[2021]	[2122]
					2	Maintain road side SFAZs	LGA		RFS	[1617]	[1718]	[1819]	[1920]	[2021]	[2122]
2B (Very High)	91	Manildra Flour Mill	Economic	Hazard Reduction	130	Conduct Mowing, Slashing & Chemical Treatment	Private			[1617]	[1718]	[1819]	[1920]	[2021]	[2122]

Priority (Risk Rating)	ID	Asset Name	Class	Strategy	Treat ment ID	Action Description	Responsible Agencies	Other RA	Support Agencies			Yea	ır		
		Box Gum Woodland	Environme ntal	Hazard Reduction	163	Fire intervals as privided by regulatory framework	OEH		LGA;Privat e;RMS;RF S;DPI;FC NSW;Othe r	[1617]	[1718]	[1819]	[1920]	[2021]	[2122]
		Eastern Pygmy-	Environme	Hazard Reduction	148	No slashing, trittering or tree removal	OEH		TI CL;LGA;Pr ivate;RFS; FCNSW;O ther	[1617]	[1718]	[1819]	[1920]	[2021]	[2122]
		possum	ntal	Ignition Management	149	No fire more than once every 7 years	OEH		TI CL;LGA;Pr ivate;RFS; FCNSW;O ther	[1617]	[1718]	[1819]	[1920]	[2021]	[2122]
		Fuzzy Box Woodland EEC	Environme ntal	Hazard Reduction	164	Fire intervals as privided by regulatory framework	OEH		TI CL;LGA;Pr ivate;RMS ;RFS;DPI; FCNSW;O ther	[1617]	[1718]	[1819]	[1920]	[2021]	[2122]
2C (Very High)	0	Site Group 1	Cultural Heritage	Hazard Reduction	152	As per Conditions for Hazard Reduction	OEH		TI CL;LGA;Pr ivate;RMS ;RFS;FCN SW;Other	[1617]	[1718]	[1819]	[1920]	[2021]	[2122]
		Site Group 2	Cultural Heritage	Hazard Reduction	153	As per Conditions for Hazard Reduction	OEH		TI CL;LGA;Pr ivate;RMS ;RFS;FCN SW;Other	[1617]	[1718]	[1819]	[1920]	[2021]	[2122]
		Site Group 4	Cultural Heritage	Hazard Reduction	154	As per Conditions for Hazard Reduction	OEH		TI CL;LGA;Pr ivate;RMS ;RFS;FCN SW;Other	[1617]	[1718]	[1819]	[1920]	[2021]	[2122]
		Site Group 5	Cultural Heritage	Hazard Reduction	155	As per Conditions for Hazard Reduction	OEH		TI CL;LGA;Pr ivate;RMS ;RFS;FCN SW;Other	[1617]	[1718]	[1819]	[1920]	[2021]	[2122]
		Sloane's Froglet	Environme ntal	Ignition Management	150	No burning adjacent to water & swamps	OEH		TI CL;LGA;Pr ivate;RMS ;RFS;FCN SW;Other	[1617]	[1718]	[1819]	[1920]	[2021]	[2122]

Priority (Risk Rating)	ID	Asset Name	Class	Strategy	Treat ment ID	Action Description	Responsible Agencies	Other RA	Support Agencies			Yea	ır		
		Squirrel Glider	Environme ntal	Hazard Reduction	151	No slashing, trittering or tree removal	OEH		TI CL;LGA;Pr ivate;RFS; FCNSW;O ther	[1617]	[1718]	[1819]	[1920]	[2021]	[2122]
				Community Education	135	Undertake targeted community engagemant activity	RFS			[1617]	[1718]	[1819]	[1920]	[2021]	[2122]
					266	Deliver Gumtree meetings / workshops	RFS				[1718]		[1920]	[2021]	
	92	Panuara Isolated Rural Developme nt	Human Settlement	Hazard Reduction	1	Undertake mosaic burning within LMZ	RFS		LGA;OEH; Private;R MS;DPI;F CNSW;Ot her	[1617]	[1718]	[1819]	[1920]	[2021]	[2122]
					2	Maintain road side SFAZs	LGA		RFS	[1617]	[1718]	[1819]	[1920]	[2021]	[2122]
				Preparedness	262	Inspect and Maintain Strategic Fire Trails	FCNSW			[1617]	[1718]	[1819]	[1920]	[2021]	[2122]
				Frepareuness	263	Inspect and maintain perimeter fire breaks	FCNSW			[1617]	[1718]	[1819]	[1920]	[2021]	[2122]
	10 1	Conimbla Communic ations	Economic	Hazard Reduction	29	Implement Communications site APZ program	RFS			[1617]	[1718]	[1819]	[1920]	[2021]	[2122]
	10	Pomaderris	Environme	Hazard	146	No slashing, trittering or tree removal	OEH		Private;RF S;FCNSW	[1617]	[1718]	[1819]	[1920]	[2021]	[2122]
	2	queenslan dica	ntal	Reduction	147	No fire more than once every 25 years	OEH		TI CL;RFS;D PI;FCNS W	[1617]	[1718]	[1819]	[1920]	[2021]	[2122]
	10 4	Orange Water Catchment	Economic	Ignition Management	126	Reduce ignitions via permits	RFS		LGA;Privat e	[1617]	[1718]	[1819]	[1920]	[2021]	[2122]
	10 5	Molong Water Catchment	Economic	Ignition Management	126	Reduce ignitions via permits	RFS		LGA;Privat e	[1617]	[1718]	[1819]	[1920]	[2021]	[2122]
	10 6	Forestry Tower	Economic												
	10 7	Pennsylva nia Tower	Economic												

Priority (Risk Rating)	ID	Asset Name	Class	Strategy	Treat ment ID	Action Description	Responsible Agencies	Other RA	Support Agencies			Yea	ır		
					60	Deliver Gum Tree Meetings/Worksho ps	RFS			[1617]		[1819]		[2021]	
				Community Education	135	Undertake targeted community engagemant activity	RFS			[1617]	[1718]	[1819]	[1920]	[2021]	[2122]
					1	Undertake mosaic burning within LMZ	RFS		LGA;OEH; Private;R MS;DPI;F CNSW;Ot her	[1617]	[1718]	[1819]	[1920]	[2021]	[2122]
					2	Maintain road side SFAZs	LGA		RFS	[1617]	[1718]	[1819]	[1920]	[2021]	[2122]
		8 Isolated Settlemen		Hazard Reduction	70	Maintain Rail Corridor	Other	John Hollan d Group		[1617]	[1718]	[1819]	[1920]	[2021]	[2122]
					269	Undertake Mosiac Burning within LMZ	OEH			[1617]	[1718]	[1819]	[1920]	[2021]	[2122]
	10 8		Human Settlement		271	Inspect and Maintain fire breaks as required	Private		RFS	[1617]	[1718]	[1819]	[1920]	[2021]	[2122]
		Rural			273	Undertake Mosiac Burning within LMZ	FCNSW			[1617]	[1718]	[1819]	[1920]	[2021]	[2122]
					261	Activate no burn plan	OEH			[1617]	[1718]	[1819]	[1920]	[2021]	[2122]
				Ignition Management	290	Restrict access during BFDP as required	OEH			[1617]	[1718]	[1819]	[1920]	[2021]	[2122]
					291	Undertake patrols during BFDP as required	OEH			[1617]	[1718]	[1819]	[1920]	[2021]	[2122]
					262	Inspect and Maintain Strategic Fire Trails	FCNSW			[1617]	[1718]	[1819]	[1920]	[2021]	[2122]
				Preparedness	263	Inspect and maintain perimeter fire breaks	FCNSW			[1617]	[1718]	[1819]	[1920]	[2021]	[2122]
					264	Inspect and Maintain Strategic Fire Trails	RFS			[1617]	[1718]	[1819]	[1920]	[2021]	[2122]
					272	Inspect and Maintain Strategic Fire Trails	OEH			[1617]	[1718]	[1819]	[1920]	[2021]	[2122]

Priority (Risk Rating)	ID	Asset Name	Class	Strategy	Treat ment ID	Action Description	Responsible Agencies	Other RA	Support Agencies			Yea	ır		
				Property Planning	289	Implement and Maintain Hotspots Program	RFS			[1617]	[1718]	[1819]	[1920]	[2021]	[2122]
				Community Education	135	Undertake targeted community engagemant activity	RFS			[1617]	[1718]	[1819]	[1920]	[2021]	[2122]
					266	Deliver Gumtree meetings / workshops	RFS				[1718]		[1920]	[2021]	
					1	Undertake mosaic burning within LMZ	RFS		LGA;OEH; Private;R MS;DPI;F CNSW;Ot her	[1617]	[1718]	[1819]	[1920]	[2021]	[2122]
		Neville		Horord	2	Maintain road side SFAZs	LGA		RFS	[1617]	[1718]	[1819]	[1920]	[2021]	[2122]
	48 9	Isolated Rural Developme nt	Human Settlement	Hazard Reduction	267	Undertake burning within SFAZ as required	FCNSW			[1617]	[1718]	[1819]	[1920]	[2021]	[2122]
		IIL			273	Undertake Mosiac Burning within LMZ	FCNSW			[1617]	[1718]	[1819]	[1920]	[2021]	[2122]
					294	Undertake burning within a SFAZ	TI CL			[1617]	[1718]	[1819]	[1920]	[2021]	[2122]
				Ignition Management	283	Man Fire Towers during BFDP as required	FCNSW			[1617]	[1718]	[1819]	[1920]	[2021]	[2122]
				Preparedness	262	Inspect and Maintain Strategic Fire Trails	FCNSW			[1617]	[1718]	[1819]	[1920]	[2021]	[2122]
				Treparedness	263	Inspect and maintain perimeter fire breaks	FCNSW			[1617]	[1718]	[1819]	[1920]	[2021]	[2122]
					60	Deliver Gum Tree Meetings/Worksho ps	RFS			[1617]		[1819]		[2021]	
	49 Isol 0 Ru	Baldry Isolated Rural	Human Settlement	Community Education	135	Undertake targeted community engagemant activity	RFS			[1617]	[1718]	[1819]	[1920]	[2021]	[2122]
		Grazing		Hazard Reduction	1	Undertake mosaic burning within LMZ	RFS		LGA;OEH; Private;R MS;DPI;F CNSW;Ot her	[1617]	[1718]	[1819]	[1920]	[2021]	[2122]

Priority (Risk Rating)	ID	Asset Name	Class	Strategy	Treat ment ID	Action Description	Responsible Agencies	Other RA	Support Agencies			Yea	ır		
					2	Maintain road side SFAZs	LGA		RFS	[1617]	[1718]	[1819]	[1920]	[2021]	[2122]
					270	Undertake Mosiac Burning within LMZ	TI CL			[1617]	[1718]	[1819]	[1920]	[2021]	[2122]
					60	Deliver Gum Tree Meetings/Worksho ps	RFS			[1617]		[1819]		[2021]	
	49 5	Washpen Isolated	Human	Community Education	135	Undertake targeted community engagemant activity	RFS			[1617]	[1718]	[1819]	[1920]	[2021]	[2122]
	Э	Rural	Settlement	Hazard Reduction	1	Undertake mosaic burning within LMZ	RFS		LGA;OEH; Private;R MS;DPI;F CNSW;Ot her	[1617]	[1718]	[1819]	[1920]	[2021]	[2122]
					2	Maintain road side SFAZs	LGA		RFS	[1617]	[1718]	[1819]	[1920]	[2021]	[2122]
				Community Education	135	Undertake targeted community engagemant activity	RFS			[1617]	[1718]	[1819]	[1920]	[2021]	[2122]
					276	Deliver Gumtree meetings/worksho ps	RFS			[1617]		[1819]	[1920]		
	49	Cumnock	Human		1	Undertake mosaic burning within LMZ	RFS		LGA;OEH; Private;R MS;DPI;F CNSW;Ot her	[1617]	[1718]	[1819]	[1920]	[2021]	[2122]
		Rural Woodlands	Settlement		2	Maintain road side SFAZs	LGA		RFS	[1617]	[1718]	[1819]	[1920]	[2021]	[2122]
				Hazard Reduction	260	Undertake burning within SFAZ as required	OEH			[1617]	[1718]	[1819]	[1920]	[2021]	[2122]
					269	Undertake Mosiac Burning within LMZ	OEH			[1617]	[1718]	[1819]	[1920]	[2021]	[2122]
					270	Undertake Mosiac Burning within LMZ	TI CL			[1617]	[1718]	[1819]	[1920]	[2021]	[2122]
				Ignition Management	261	Activate no burn plan	OEH			[1617]	[1718]	[1819]	[1920]	[2021]	[2122]

Priority (Risk Rating)	ID	Asset Name	Class	Strategy	Treat ment ID	Action Description	Responsible Agencies	Other RA	Support Agencies			Yea	ır		
					290	Restrict access during BFDP as required	OEH			[1617]	[1718]	[1819]	[1920]	[2021]	[2122]
					291	Undertake patrols during BFDP as required	OEH			[1617]	[1718]	[1819]	[1920]	[2021]	[2122]
				Preparedness	264	Inspect and Maintain Strategic Fire Trails	RFS			[1617]	[1718]	[1819]	[1920]	[2021]	[2122]
					272	Inspect and Maintain Strategic Fire Trails	OEH			[1617]	[1718]	[1819]	[1920]	[2021]	[2122]
				Community Education	135	Undertake targeted community engagemant activity	RFS			[1617]	[1718]	[1819]	[1920]	[2021]	[2122]
					276	Deliver Gumtree meetings/worksho ps	RFS			[1617]		[1819]	[1920]		
	50 8	Moorbel Rural Residential	Human Settlement		1	Undertake mosaic burning within LMZ	RFS		LGA;OEH; Private;R MS;DPI;F CNSW;Ot her	[1617]	[1718]	[1819]	[1920]	[2021]	[2122]
				Hazard Reduction	2	Maintain road side SFAZs	LGA		RFS	[1617]	[1718]	[1819]	[1920]	[2021]	[2122]
				Reduction	25	Undertake proactive S66 inspections	RFS			[1617]	[1718]	[1819]	[1920]	[2021]	[2122]
					270	Undertake Mosiac Burning within LMZ	TI CL			[1617]	[1718]	[1819]	[1920]	[2021]	[2122]
		Borenore Caves	Economic	Other	171	NPWS Management Plan	OEH		RFS	[1617]	[1718]	[1819]	[1920]	[2021]	[2122]
		Doctors Hill Mines	Economic	Hazard Reduction	208	Mine Fire Management Plan	Private			[1617]	[1718]	[1819]	[1920]	[2021]	[2122]
3A (High)	0	Eastern Bentwing- bat	Environme ntal	Ignition Management	214	No fire around known roost sites	OEH		TI CL;LGA;Pr ivate;RFS; FCNSW;O ther	[1617]	[1718]	[1819]	[1920]	[2021]	[2122]
		Koala	Environme ntal	Ignition Management	215	Reduce fire intensity ensure canopy is not burnt	OEH		TI CL;LGA;Pr ivate;RFS; FCNSW	[1617]	[1718]	[1819]	[1920]	[2021]	[2122]

Priority (Risk Rating)	ID	Asset Name	Class	Strategy	Treat ment ID	Action Description	Responsible Agencies	Other RA	Support Agencies			Yea	ar		
		Large- eared Pied	Environme	Hazard Reduction	217	No slashing, trittering or tree removal	OEH		TI CL;LGA;Pr ivate;RFS; FCNSW;O ther		[1718]	[1819]	[1920]	[2021]	[2122]
		Bat	ntal	Ignition Management	216	No burning around known roost sites	OEH		TI CL;LGA;Pr ivate;RFS; FCNSW;O ther	[1617]	[1718]	[1819]	[1920]	[2021]	[2122]
		Little Pied	Environme	Hazard Reduction	219	No slashing, trittering or tree removal	OEH		TI CL;LGA;Pr ivate;RFS; FCNSW;O ther	[1617]	[1718]	[1819]	[1920]	[2021]	[2122]
		Bat	ntal	lgnition Management	218	No burning around known roost sites	OEH		TI CL;LGA;F RNSW;RF S;FCNSW ;Other	[1617]	[1718]	[1819]	[1920]	[2021]	[2122]
		March Public School	Cultural Heritage												
		Moorilda Flour Mill (Remants	Cultural Heritage												
					207	Manage camp fires	OEH		RFS	[1617]	[1718]	[1819]	[1920]	[2021]	[2122]
		Mt			261	Activate no burn plan	OEH			[1617]	[1718]	[1819]	[1920]	[2021]	[2122]
		Canobolas Lookout	Economic	Ignition Management	290	Restrict access during BFDP as required	OEH			[1617]	[1718]	[1819]	[1920]	[2021]	[2122]
					291	Undertake patrols during BFDP as required	OEH			[1617]	[1718]	[1819]	[1920]	[2021]	[2122]
		Southern Myotis	Environme ntal	Hazard Reduction	223	No slashing, trittering or tree removal	OEH		TI CL;LGA;Pr ivate;RFS; FCNSW;O ther	[1617]	[1718]	[1819]	[1920]	[2021]	[2122]
		Spotted- tailed Quoll	Environme ntal	Hazard Reduction	220	No slashing, trittering or tree removal	OEH		TI CL;LGA;Pr ivate;RFS; FCNSW;O ther	[1617]	[1718]	[1819]	[1920]	[2021]	[2122]

Priority (Risk Rating)	ID	Asset Name	Class	Strategy	Treat ment ID	Action Description	Responsible Agencies	Other RA	Support Agencies			Yea	ır		
		Wests Orchard	Economic	Hazard Reduction	125	Undertake maintenance program around buildings	Private			[1617]	[1718]	[1819]	[1920]	[2021]	[2122]
		Yellow- bellied Glider	Environme ntal	Hazard Reduction	222	No slashing, trittering or tree removal	OEH		TI CL;LGA;Pr ivate;RFS; FCNSW;O ther	[1617]	[1718]	[1819]	[1920]	[2021]	[2122]
		Yellow- bellied Sheathtail- bat	Environme ntal	Ignition Management	221	Avoid Known roost sites	OEH		TI CL;LGA;Pr ivate;RFS; FCNSW;O ther	[1617]	[1718]	[1819]	[1920]	[2021]	[2122]
					60	Deliver Gum Tree Meetings/Worksho ps	RFS			[1617]		[1819]		[2021]	
				Community Education	135	Undertake targeted community engagemant activity	RFS			[1617]	[1718]	[1819]	[1920]	[2021]	[2122]
	1	Mt McDonald Isolated	Human Settlement	Useed	1	Undertake mosaic burning within LMZ	RFS		LGA;OEH; Private;R MS;DPI;F CNSW;Ot her	[1617]	[1718]	[1819]	[1920]	[2021]	[2122]
		Rural		Hazard Reduction	2	Maintain road side SFAZs	LGA		RFS	[1617]	[1718]	[1819]	[1920]	[2021]	[2122]
					284	Undertake Mosiac Burning within LMZ	Other	Wyan gala State Trust		[1617]	[1718]	[1819]	[1920]	[2021]	[2122]
				Preparedness	285	Inspect and Maintain Strategic Fire Trails	Other	Wyan gala State Trust		[1617]	[1718]	[1819]	[1920]	[2021]	[2122]
		Neville	Human	Community Education	135	Undertake targeted community engagemant activity	RFS			[1617]	[1718]	[1819]	[1920]	[2021]	[2122]
	8	Village	Settlement		2	Maintain road side SFAZs	LGA		RFS	[1617]	[1718]	[1819]	[1920]	[2021]	[2122]
				Hazard Reduction	25	Undertake proactive S66 inspections	RFS			[1617]	[1718]	[1819]	[1920]	[2021]	[2122]

Priority (Risk Rating)	ID	Asset Name	Class	Strategy	Treat ment ID	Action Description	Responsible Agencies	Other RA	Support Agencies			Yea	r		
				Community Education	135	Undertake targeted community engagemant activity	RFS			[1617]	[1718]	[1819]	[1920]	[2021]	[2122]
					2	Maintain road side SFAZs	LGA		RFS	[1617]	[1718]	[1819]	[1920]	[2021]	[2122]
					25	Undertake proactive S66 inspections	RFS			[1617]	[1718]	[1819]	[1920]	[2021]	[2122]
	36	Manildra Village	Human Settlement	Hazard Reduction	70	Maintain Rail Corridor	Other	John Hollan d Group		[1617]	[1718]	[1819]	[1920]	[2021]	[2122]
					278	Inspect and Maintain fire breaks as required	TI CL			[1617]	[1718]	[1819]	[1920]	[2021]	[2122]
				Preparedness	282	Inspect and Maintain water points	Other	Centra I Tablel ands Water		[1617]	[1718]	[1819]	[1920]	[2021]	[2122]
				Community Education	135	Undertake targeted community engagemant activity	RFS			[1617]	[1718]	[1819]	[1920]	[2021]	[2122]
					266	Deliver Gumtree meetings / workshops	RFS				[1718]		[1920]	[2021]	
	39	Toogong Isolated Rural	Human Settlement		1	Undertake mosaic burning within LMZ	RFS		LGA;OEH; Private;R MS;DPI;F CNSW;Ot her	[1617]	[1718]	[1819]	[1920]	[2021]	[2122]
				Hazard Reduction	2	Maintain road side SFAZs	LGA		RFS	[1617]	[1718]	[1819]	[1920]	[2021]	[2122]
				Reduction	25	Undertake proactive S66 inspections	RFS			[1617]	[1718]	[1819]	[1920]	[2021]	[2122]
					265	Undertake burning within SFAZ as required	Private		RFS	[1617]	[1718]	[1819]	[1920]	[2021]	[2122]
	41	Woodstock Village	Human Settlement	Community Education	135	Undertake targeted community engagemant activity	RFS			[1617]	[1718]	[1819]	[1920]	[2021]	[2122]

Priority (Risk Rating)	ID	Asset Name	Class	Strategy	Treat ment ID	Action Description	Responsible Agencies	Other RA	Support Agencies			Yea	ır		
					2	Maintain road side SFAZs	LGA		RFS	[1617]	[1718]	[1819]	[1920]	[2021]	[2122]
					25	Undertake proactive S66 inspections	RFS			[1617]	[1718]	[1819]	[1920]	[2021]	[2122]
				Hazard Reduction	70	Maintain Rail Corridor	Other	John Hollan d Group		[1617]	[1718]	[1819]	[1920]	[2021]	[2122]
					278	Inspect and Maintain fire breaks as required	TI CL			[1617]	[1718]	[1819]	[1920]	[2021]	[2122]
				Preparedness	274	Inspect and Maintain water points	LGA			[1617]	[1718]	[1819]	[1920]	[2021]	[2122]
				Community Education	135	Undertake targeted community engagemant activity	RFS			[1617]	[1718]	[1819]	[1920]	[2021]	[2122]
	42	Lyndhurst	Human		2	Maintain road side SFAZs	LGA		RFS	[1617]	[1718]	[1819]	[1920]	[2021]	[2122]
	42	Village	Settlement	Hazard Reduction	25	Undertake proactive S66 inspections	RFS			[1617]	[1718]	[1819]	[1920]	[2021]	[2122]
				Reduction	70	Maintain Rail Corridor	Other	John Hollan d Group		[1617]	[1718]	[1819]	[1920]	[2021]	[2122]
				Community Education	135	Undertake targeted community engagemant activity	RFS			[1617]	[1718]	[1819]	[1920]	[2021]	[2122]
	44	Carcoar	Human		2	Maintain road side SFAZs	LGA		RFS	[1617]	[1718]	[1819]	[1920]	[2021]	[2122]
	44	Village	Settlement	Hazard Reduction	25	Undertake proactive S66 inspections	RFS			[1617]	[1718]	[1819]	[1920]	[2021]	[2122]
				Reduction	70	Maintain Rail Corridor	Other	John Hollan d Group		[1617]	[1718]	[1819]	[1920]	[2021]	[2122]
	50	North Bangaroo Isolated	Human Settlement	Community Education	60	Deliver Gum Tree Meetings/Worksho ps	RFS			[1617]		[1819]		[2021]	

Priority (Risk Rating)	ID	Asset Name	Class	Strategy	Treat ment ID	Action Description	Responsible Agencies	Other RA	Support Agencies			Yea	ır		
		Rural			135	Undertake targeted community engagemant activity	RFS			[1617]	[1718]	[1819]	[1920]	[2021]	[2122]
				Hazard	1	Undertake mosaic burning within LMZ	RFS		LGA;OEH; Private;R MS;DPI;F CNSW;Ot her	[1617]	[1718]	[1819]	[1920]	[2021]	[2122]
				Reduction	2	Maintain road side SFAZs	LGA		RFS	[1617]	[1718]	[1819]	[1920]	[2021]	[2122]
					270	Undertake Mosiac Burning within LMZ	TI CL			[1617]	[1718]	[1819]	[1920]	[2021]	[2122]
				Community Education	47	Carry out school visits	RFS						[1920]		
	53	Neville Public	Human	Hazard Reduction	104	Maintain APZ around buildings	Other	Dept of Educa tion		[1617]	[1718]	[1819]	[1920]	[2021]	[2122]
		School	Settlement	Property Planning	292	Develop & maintain emergency plan Dept Educ/Health	Other	Dept of Educa tion & Health		[1617]	[1718]	[1819]	[1920]	[2021]	[2122]
	60	Cag O'Brien	Human Settlement	Hazard Reduction	6	Maintain APZ around building	Other	Depart ment of Health	RFS	[1617]	[1718]	[1819]	[1920]	[2021]	[2122]
		Centre	Settlement	Ignition Management	11	Dept Health fire management plan to be followed	Other	Dept of Health	RFS	[1617]	[1718]	[1819]	[1920]	[2021]	[2122]
				Community Education	128	Carry out school visits	FRNSW			[1617]	[1718]	[1819]	[1920]	[2021]	[2122]
					2	Maintain road side SFAZs	LGA		RFS	[1617]	[1718]	[1819]	[1920]	[2021]	[2122]
	80	Orange City	Human Settlement	Hazard Reduction	25	Undertake proactive S66 inspections	RFS			[1617]	[1718]	[1819]	[1920]	[2021]	[2122]
				Reduction	70	Maintain Rail Corridor	Other	John Hollan d Group		[1617]	[1718]	[1819]	[1920]	[2021]	[2122]

Priority (Risk Rating)	ID	Asset Name	Class	Strategy	Treat ment ID	Action Description	Responsible Agencies	Other RA	Support Agencies			Yea	ır		
				Property Planning	292	Develop & maintain emergency plan Dept Educ/Health	Other	Dept of Educa tion & Health		[1617]	[1718]	[1819]	[1920]	[2021]	[2122]
				Community Education	135	Undertake targeted community engagemant activity	RFS			[1617]	[1718]	[1819]	[1920]	[2021]	[2122]
	96	Chaucer	Human		279	Deliver Gumtree meetings/worksho ps	RFS				[1718]		[1920]		[2122]
		Rural	Settlement	Hazard Reduction	1	Undertake mosaic burning within LMZ	RFS		LGA;OEH; Private;R MS;DPI;F CNSW;Ot her	[1617]	[1718]	[1819]	[1920]	[2021]	[2122]
					2	Maintain road side SFAZs	LGA		RFS	[1617]	[1718]	[1819]	[1920]	[2021]	[2122]
				Community Education	135	Undertake targeted community engagemant activity	RFS			[1617]	[1718]	[1819]	[1920]	[2021]	[2122]
					279	Deliver Gumtree meetings/worksho ps	RFS				[1718]		[1920]		[2122]
	u/	Mt Pleasant	Human		1	Undertake mosaic burning within LMZ	RFS		LGA;OEH; Private;R MS;DPI;F CNSW;Ot her	[1617]	[1718]	[1819]	[1920]	[2021]	[2122]
		lsolated Rural	Settlement		2	Maintain road side SFAZs	LGA		RFS	[1617]	[1718]	[1819]	[1920]	[2021]	[2122]
				Hazard Reduction	260	Undertake burning within SFAZ as required	OEH			[1617]	[1718]	[1819]	[1920]	[2021]	[2122]
					265	Undertake burning within SFAZ as required	Private		RFS	[1617]	[1718]	[1819]	[1920]	[2021]	[2122]
					269	Undertake Mosiac Burning within LMZ	OEH			[1617]	[1718]	[1819]	[1920]	[2021]	[2122]
				Ignition Management	261	Activate no burn plan	OEH			[1617]	[1718]	[1819]	[1920]	[2021]	[2122]

Priority (Risk Rating)	ID	Asset Name	Class	Strategy	Treat ment ID	Action Description	Responsible Agencies	Other RA	Support Agencies			Yea	ar		
					290	Restrict access during BFDP as required	OEH			[1617]	[1718]	[1819]	[1920]	[2021]	[2122]
					291	Undertake patrols during BFDP as required	OEH			[1617]	[1718]	[1819]	[1920]	[2021]	[2122]
				Community Education	135	Undertake targeted community engagemant activity	RFS			[1617]	[1718]	[1819]	[1920]	[2021]	[2122]
					266	Deliver Gumtree meetings / workshops	RFS				[1718]		[1920]	[2021]	
					1	Undertake mosaic burning within LMZ	RFS		LGA;OEH; Private;R MS;DPI;F CNSW;Ot her	[1617]	[1718]	[1819]	[1920]	[2021]	[2122]
		Murao		Hazard Reduction	2	Maintain road side SFAZs	LGA		RFS	[1617]	[1718]	[1819]	[1920]	[2021]	[2122]
	98	Murga Isolated Rural	Human Settlement	Reduction	265	Undertake burning within SFAZ as required	Private		RFS	[1617]	[1718]	[1819]	[1920]	[2021]	[2122]
					269	Undertake Mosiac Burning within LMZ	OEH			[1617]	[1718]	[1819]	[1920]	[2021]	[2122]
					261	Activate no burn plan	OEH			[1617]	[1718]	[1819]	[1920]	[2021]	[2122]
				Ignition Management	290	Restrict access during BFDP as required	OEH			[1617]	[1718]	[1819]	[1920]	[2021]	[2122]
					291	Undertake patrols during BFDP as required	OEH			[1617]	[1718]	[1819]	[1920]	[2021]	[2122]
				Preparedness	264	Inspect and Maintain Strategic Fire Trails	RFS			[1617]	[1718]	[1819]	[1920]	[2021]	[2122]
	99	Eulimore isolated Rural	Human Settlement	Community Education	135	Undertake targeted community engagemant activity	RFS			[1617]	[1718]	[1819]	[1920]	[2021]	[2122]
		i turdi			279	Deliver Gumtree meetings/worksho ps	RFS				[1718]		[1920]		[2122]

Priority (Risk Rating)	ID	Asset Name	Class	Strategy	Treat ment ID	Action Description	Responsible Agencies	Other RA	Support Agencies			Yea	ır		
					1	Undertake mosaic burning within LMZ	RFS		LGA;OEH; Private;R MS;DPI;F CNSW;Ot her	[1617]	[1718]	[1819]	[1920]	[2021]	[2122]
				Hazard	2	Maintain road side SFAZs	LGA		RFS	[1617]	[1718]	[1819]	[1920]	[2021]	[2122]
				Reduction	265	Undertake burning within SFAZ as required	Private		RFS	[1617]	[1718]	[1819]	[1920]	[2021]	[2122]
					269	Undertake Mosiac Burning within LMZ	OEH			[1617]	[1718]	[1819]	[1920]	[2021]	[2122]
					261	Activate no burn plan	OEH			[1617]	[1718]	[1819]	[1920]	[2021]	[2122]
				Ignition Management	290	Restrict access during BFDP as required	OEH			[1617]	[1718]	[1819]	[1920]	[2021]	[2122]
					291	Undertake patrols during BFDP as required	OEH			[1617]	[1718]	[1819]	[1920]	[2021]	[2122]
				Preparedness	272	Inspect and Maintain Strategic Fire Trails	OEH			[1617]	[1718]	[1819]	[1920]	[2021]	[2122]
					60	Deliver Gum Tree Meetings/Worksho ps	RFS			[1617]		[1819]		[2021]	
				Community Education	135	Undertake targeted community engagemant activity	RFS			[1617]	[1718]	[1819]	[1920]	[2021]	[2122]
	10 0	Mandagery Isolated Rural	Human Settlement Hazard Reduction		1	Undertake mosaic burning within LMZ	RFS		LGA;OEH; Private;R MS;DPI;F CNSW;Ot her	[1617]	[1718]	[1819]	[1920]	[2021]	[2122]
				Hazard	2	Maintain road side SFAZs	LGA		RFS	[1617]	[1718]	[1819]	[1920]	[2021]	[2122]
				Reduction	70	Maintain Rail Corridor	Other	John Hollan d Group		[1617]	[1718]	[1819]	[1920]	[2021]	[2122]
					265	Undertake burning within SFAZ as required	Private		RFS	[1617]	[1718]	[1819]	[1920]	[2021]	[2122]

Priority (Risk Rating)	ID	Asset Name	Class	Strategy	Treat ment ID	Action Description	Responsible Agencies	Other RA	Support Agencies			Yea	ır		
					270	Undertake Mosiac Burning within LMZ	TI CL			[1617]	[1718]	[1819]	[1920]	[2021]	[2122]
				Preparedness	264	Inspect and Maintain Strategic Fire Trails	RFS			[1617]	[1718]	[1819]	[1920]	[2021]	[2122]
				Community Education	135	Undertake targeted community engagemant activity	RFS			[1617]	[1718]	[1819]	[1920]	[2021]	[2122]
					266	Deliver Gumtree meetings / workshops	RFS				[1718]		[1920]	[2021]	
					1	Undertake mosaic burning within LMZ	RFS		LGA;OEH; Private;R MS;DPI;F CNSW;Ot her	[1617]	[1718]	[1819]	[1920]	[2021]	[2122]
					2	Maintain road side SFAZs	LGA		RFS	[1617]	[1718]	[1819]	[1920]	[2021]	[2122]
				Hazard Reduction	265	Undertake burning within SFAZ as required	Private		RFS	[1617]	[1718]	[1819]	[1920]	[2021]	[2122]
	10 9	Clifton Grove-	Human Settlement	Reduction	269	Undertake Mosiac Burning within LMZ	OEH			[1617]	[1718]	[1819]	[1920]	[2021]	[2122]
		Ophir Rural			270	Undertake Mosiac Burning within LMZ	TI CL			[1617]	[1718]	[1819]	[1920]	[2021]	[2122]
					278	Inspect and Maintain fire breaks as required	TI CL			[1617]	[1718]	[1819]	[1920]	[2021]	[2122]
					261	Activate no burn plan	OEH			[1617]	[1718]	[1819]	[1920]	[2021]	[2122]
					287	Activate no burn plan	Other	Trusts		[1617]	[1718]	[1819]	[1920]	[2021]	[2122]
				Ignition Management	290	Restrict access during BFDP as required	OEH			[1617]	[1718]	[1819]	[1920]	[2021]	[2122]
					291	Undertake patrols during BFDP as required	OEH			[1617]	[1718]	[1819]	[1920]	[2021]	[2122]
				Preparedness	263	Inspect and maintain perimeter fire breaks	FCNSW			[1617]	[1718]	[1819]	[1920]	[2021]	[2122]

Priority (Risk Rating)	ID	Asset Name	Class	Strategy	Treat ment ID	Action Description	Responsible Agencies	Other RA	Support Agencies			Yea	ır		
					264	Inspect and Maintain Strategic Fire Trails	RFS			[1617]	[1718]	[1819]	[1920]	[2021]	[2122]
					268	Inspect and Maintain Strategic Fire Trails	TI CL			[1617]	[1718]	[1819]	[1920]	[2021]	[2122]
					272	Inspect and Maintain Strategic Fire Trails	OEH			[1617]	[1718]	[1819]	[1920]	[2021]	[2122]
				Property Planning	289	Implement and Maintain Hotspots Program	RFS			[1617]	[1718]	[1819]	[1920]	[2021]	[2122]
				Community Education	135	Undertake targeted community engagemant activity	RFS			[1617]	[1718]	[1819]	[1920]	[2021]	[2122]
	11 0	Yeoval	Human Settlement	Hazard	2	Maintain road side SFAZs	LGA		RFS	[1617]	[1718]	[1819]	[1920]	[2021]	[2122]
	0	Village	Settlement	Reduction	25	Undertake proactive S66 inspections	RFS			[1617]	[1718]	[1819]	[1920]	[2021]	[2122]
				Preparedness	274	Inspect and Maintain water points	LGA			[1617]	[1718]	[1819]	[1920]	[2021]	[2122]
				Community Education	135	Undertake targeted community engagemant activity	RFS			[1617]	[1718]	[1819]	[1920]	[2021]	[2122]
	11	Quidal	Liveran	Llanand	2	Maintain road side SFAZs	LGA		RFS	[1617]	[1718]	[1819]	[1920]	[2021]	[2122]
	11 1	Cudal Village	Human Settlement	Hazard Reduction	25	Undertake proactive S66 inspections	RFS			[1617]	[1718]	[1819]	[1920]	[2021]	[2122]
				Preparedness	282	Inspect and Maintain water points	Other	Centra I Tablel ands Water		[1617]	[1718]	[1819]	[1920]	[2021]	[2122]
	11 3	Gooloogon g Village	Human Settlement	Community Education	135	Undertake targeted community engagemant activity	RFS			[1617]	[1718]	[1819]	[1920]	[2021]	[2122]
				Hazard Reduction	2	Maintain road side SFAZs	LGA		RFS	[1617]	[1718]	[1819]	[1920]	[2021]	[2122]

Priority (Risk Rating)	ID	Asset Name	Class	Strategy	Treat ment ID	Action Description	Responsible Agencies	Other RA	Support Agencies			Yea	ır		
					25	Undertake proactive S66 inspections	RFS			[1617]	[1718]	[1819]	[1920]	[2021]	[2122]
				Preparedness	274	Inspect and Maintain water points	LGA			[1617]	[1718]	[1819]	[1920]	[2021]	[2122]
				Community Education	135	Undertake targeted community engagemant activity	RFS			[1617]	[1718]	[1819]	[1920]	[2021]	[2122]
					2	Maintain road side SFAZs	LGA		RFS	[1617]	[1718]	[1819]	[1920]	[2021]	[2122]
	11 4	Wattamond ara Village	Human Settlement	Hazard Reduction	25	Undertake proactive S66 inspections	RFS			[1617]	[1718]	[1819]	[1920]	[2021]	[2122]
					278	Inspect and Maintain fire breaks as required	TI CL			[1617]	[1718]	[1819]	[1920]	[2021]	[2122]
			Preparedness	274	Inspect and Maintain water points	LGA			[1617]	[1718]	[1819]	[1920]	[2021]	[2122]	
				Community Education	135	Undertake targeted community engagemant activity	RFS			[1617]	[1718]	[1819]	[1920]	[2021]	[2122]
	11	Pine Mount	Human		276	Deliver Gumtree meetings/worksho ps	RFS			[1617]		[1819]	[1920]		
	6		Settlement	Hazard Reduction	1	Undertake mosaic burning within LMZ	RFS		LGA;OEH; Private;R MS;DPI;F CNSW;Ot her	[1617]	[1718]	[1819]	[1920]	[2021]	[2122]
					2	Maintain road side SFAZs	LGA		RFS	[1617]	[1718]	[1819]	[1920]	[2021]	[2122]
		Darbys	Human	Community Education	135	Undertake targeted community engagemant activity	RFS			[1617]	[1718]	[1819]	[1920]	[2021]	[2122]
	7	Falls	Settlement	Hazard	2	Maintain road side SFAZs	LGA		RFS	[1617]	[1718]	[1819]	[1920]	[2021]	[2122]
				Reduction	25	Undertake proactive S66 inspections	RFS			[1617]	[1718]	[1819]	[1920]	[2021]	[2122]

Priority (Risk Rating)	ID	Asset Name	Class	Strategy	Treat ment ID	Action Description	Responsible Agencies	Other RA	Support Agencies			Yea	ır		
				Preparedness	274	Inspect and Maintain water points	LGA			[1617]	[1718]	[1819]	[1920]	[2021]	[2122]
	11	Barry	Human	Community Education	135	Undertake targeted community engagemant activity	RFS			[1617]	[1718]	[1819]	[1920]	[2021]	[2122]
	9	Village	Settlement		2	Maintain road side SFAZs	LGA		RFS	[1617]	[1718]	[1819]	[1920]	[2021]	[2122]
				Hazard Reduction	25	Undertake proactive S66 inspections	RFS			[1617]	[1718]	[1819]	[1920]	[2021]	[2122]
				Community Education	135	Undertake targeted community engagemant activity	RFS			[1617]	[1718]	[1819]	[1920]	[2021]	[2122]
	12	Newbridge	Human		2	Maintain road side SFAZs	LGA		RFS	[1617]	[1718]	[1819]	[1920]	[2021]	[2122]
	0	Village	Settlement	Hazard Reduction	25	Undertake proactive S66 inspections	RFS			[1617]	[1718]	[1819]	[1920]	[2021]	[2122]
				Reduction	70	Maintain Rail Corridor	Other	John Hollan d Group		[1617]	[1718]	[1819]	[1920]	[2021]	[2122]
				Community Education	135	Undertake targeted community engagemant activity	RFS			[1617]	[1718]	[1819]	[1920]	[2021]	[2122]
	12	Millthorpe	Human		2	Maintain road side SFAZs	LGA		RFS	[1617]	[1718]	[1819]	[1920]	[2021]	[2122]
	2	12 Millthorpe 2 Village	Settlement	Hazard Reduction	25	Undertake proactive S66 inspections	RFS			[1617]	[1718]	[1819]	[1920]	[2021]	[2122]
				Reduction	70	Maintain Rail Corridor	Other	John Hollan d Group		[1617]	[1718]	[1819]	[1920]	[2021]	[2122]
	12 3	Spring Hill Village	Human Settlement	Community Education	135	Undertake targeted community engagemant activity	RFS			[1617]	[1718]	[1819]	[1920]	[2021]	[2122]
				Hazard Reduction	2	Maintain road side SFAZs	LGA		RFS	[1617]	[1718]	[1819]	[1920]	[2021]	[2122]

Priority (Risk Rating)	ID	Asset Name	Class	Strategy	Treat ment ID	Action Description	Responsible Agencies	Other RA	Support Agencies			Yea	ar		
					25	Undertake proactive S66 inspections	RFS			[1617]	[1718]	[1819]	[1920]	[2021]	[2122]
					70	Maintain Rail Corridor	Other	John Hollan d Group		[1617]	[1718]	[1819]	[1920]	[2021]	[2122]
				Community Education	135	Undertake targeted community engagemant activity	RFS			[1617]	[1718]	[1819]	[1920]	[2021]	[2122]
					266	Deliver Gumtree meetings / workshops	RFS				[1718]		[1920]	[2021]	
	12 4	Lucknow Area	Human Settlement	Hazard	1	Undertake mosaic burning within LMZ	RFS		LGA;OEH; Private;R MS;DPI;F CNSW;Ot her	[1617]	[1718]	[1819]	[1920]	[2021]	[2122]
				Reduction	2	Maintain road side SFAZs	LGA		RFS	[1617]	[1718]	[1819]	[1920]	[2021]	[2122]
					25	Undertake proactive S66 inspections	RFS			[1617]	[1718]	[1819]	[1920]	[2021]	[2122]
				Community Education	135	Undertake targeted community engagemant activity	RFS			[1617]	[1718]	[1819]	[1920]	[2021]	[2122]
					266	Deliver Gumtree meetings / workshops	RFS				[1718]		[1920]	[2021]	
	5 Isola	Byng Isolated Rural	Human Settlement	Hazard Reduction	1	Undertake mosaic burning within LMZ	RFS		LGA;OEH; Private;R MS;DPI;F CNSW;Ot her	[1617]	[1718]	[1819]	[1920]	[2021]	[2122]
					2	Maintain road side SFAZs	LGA		RFS	[1617]	[1718]	[1819]	[1920]	[2021]	[2122]
				Preparedness	262	Inspect and Maintain Strategic Fire Trails	FCNSW			[1617]	[1718]	[1819]	[1920]	[2021]	[2122]
				i reparediress	263	Inspect and maintain perimeter fire breaks	FCNSW			[1617]	[1718]	[1819]	[1920]	[2021]	[2122]

Priority (Risk Rating)	ID	Asset Name	Class	Strategy	Treat ment ID	Action Description	Responsible Agencies	Other RA	Support Agencies			Yea	ır		
					60	Deliver Gum Tree Meetings/Worksho ps	RFS			[1617]		[1819]		[2021]	
	12 9	Milburn Creek	Human Settlement	Community Education	135	Undertake targeted community engagemant activity	RFS			[1617]	[1718]	[1819]	[1920]	[2021]	[2122]
	9	Rural	Settlement	Hazard Reduction	1	Undertake mosaic burning within LMZ	RFS		LGA;OEH; Private;R MS;DPI;F CNSW;Ot her	[1617]	[1718]	[1819]	[1920]	[2021]	[2122]
					2	Maintain road side SFAZs	LGA		RFS	[1617]	[1718]	[1819]	[1920]	[2021]	[2122]
					60	Deliver Gum Tree Meetings/Worksho ps	RFS			[1617]		[1819]		[2021]	
	13	Gumble	Human Settlement	Community Education	135	Undertake targeted community engagemant activity	RFS			[1617]	[1718]	[1819]	[1920]	[2021]	[2122]
	13 Gumble 3 Rural	Gettiement	Hazard Reduction	1	Undertake mosaic burning within LMZ	RFS		LGA;OEH; Private;R MS;DPI;F CNSW;Ot her	[1617]	[1718]	[1819]	[1920]	[2021]	[2122]	
					2	Maintain road side SFAZs	LGA		RFS	[1617]	[1718]	[1819]	[1920]	[2021]	[2122]
				Community Education	128	Carry out school visits	FRNSW			[1617]	[1718]	[1819]	[1920]	[2021]	[2122]
			-		2	Maintain road side SFAZs	LGA		RFS	[1617]	[1718]	[1819]	[1920]	[2021]	[2122]
				Hazard Reduction	25	Undertake proactive S66 inspections	RFS			[1617]	[1718]	[1819]	[1920]	[2021]	[2122]
	13 5		Human Settlement	Reduction	70	Maintain Rail Corridor	Other	John Hollan d Group		[1617]	[1718]	[1819]	[1920]	[2021]	[2122]
				Property Planning	292	Develop & maintain emergency plan Dept Educ/Health	Other	Dept of Educa tion & Health		[1617]	[1718]	[1819]	[1920]	[2021]	[2122]

Priority (Risk Rating)	ID	Asset Name	Class	Strategy	Treat ment ID	Action Description	Responsible Agencies	Other RA	Support Agencies			Yea	ır		
	13 7	Mortimers Winery	Economic	Hazard Reduction	125	Undertake maintenance program around buildings	Private			[1617]	[1718]	[1819]	[1920]	[2021]	[2122]
	13 8	Mayfield Vineyard	Economic	Hazard Reduction	125	Undertake maintenance program around buildings	Private			[1617]	[1718]	[1819]	[1920]	[2021]	[2122]
	13 9	Patina Wines	Economic	Hazard Reduction	125	Undertake maintenance program around buildings	Private			[1617]	[1718]	[1819]	[1920]	[2021]	[2122]
	14 0	Highland Heritage Estate Wines	Economic	Hazard Reduction	125	Undertake maintenance program around buildings	Private			[1617]	[1718]	[1819]	[1920]	[2021]	[2122]
	14 1	Vin De Vie Vineyard	Economic	Hazard Reduction	125	Undertake maintenance program around buildings	Private			[1617]	[1718]	[1819]	[1920]	[2021]	[2122]
	14 2	De Salis Wines	Economic	Hazard Reduction	125	Undertake maintenance program around buildings	Private			[1617]	[1718]	[1819]	[1920]	[2021]	[2122]
	14 3	Lofty Vineyard	Economic	Hazard Reduction	125	Undertake maintenance program around buildings	Private			[1617]	[1718]	[1819]	[1920]	[2021]	[2122]
	14 4	Habitat Vineyard	Economic	Hazard Reduction	125	Undertake maintenance program around buildings	Private			[1617]	[1718]	[1819]	[1920]	[2021]	[2122]
	14 5	Cargo Road Winery	Economic	Hazard Reduction	125	Undertake maintenance program around buildings	Private			[1617]	[1718]	[1819]	[1920]	[2021]	[2122]
	14 6	Gordon Hills Estate Vineyard	Economic	Hazard Reduction	125	Undertake maintenance program around buildings	Private			[1617]	[1718]	[1819]	[1920]	[2021]	[2122]
	14 7	Canobolas Smith Wines	Economic	Hazard Reduction	125	Undertake maintenance program around buildings	Private			[1617]	[1718]	[1819]	[1920]	[2021]	[2122]
	14 8	Hedberg Hill Wines	Economic	Hazard Reduction	125	Undertake maintenance program around buildings	Private			[1617]	[1718]	[1819]	[1920]	[2021]	[2122]

Priority (Risk Rating)	ID	Asset Name	Class	Strategy	Treat ment ID	Action Description	Responsible Agencies	Other RA	Support Agencies			Yea	ır		
	14 9	Hillside Orchards	Economic	Hazard Reduction	125	Undertake maintenance program around buildings	Private			[1617]	[1718]	[1819]	[1920]	[2021]	[2122]
	15 0	Printhie Wines	Economic	Hazard Reduction	125	Undertake maintenance program around buildings	Private			[1617]	[1718]	[1819]	[1920]	[2021]	[2122]
	15 1	Angullong Vineyards	Economic	Hazard Reduction	125	Undertake maintenance program around buildings	Private			[1617]	[1718]	[1819]	[1920]	[2021]	[2122]
	15 2	Barton Creek Vineyard	Economic	Hazard Reduction	125	Undertake maintenance program around buildings	Private			[1617]	[1718]	[1819]	[1920]	[2021]	[2122]
	15 3	Belgravia Vineyards	Economic	Hazard Reduction	125	Undertake maintenance program around buildings	Private			[1617]	[1718]	[1819]	[1920]	[2021]	[2122]
	15 4	Indigo Ridge Vineyards	Economic	Hazard Reduction	125	Undertake maintenance program around buildings	Private			[1617]	[1718]	[1819]	[1920]	[2021]	[2122]
	15 5	Prince of Orange Vineyard	Economic	Hazard Reduction	125	Undertake maintenance program around buildings	Private			[1617]	[1718]	[1819]	[1920]	[2021]	[2122]
	15 6	Sharpe Wines	Economic	Hazard Reduction	125	Undertake maintenance program around buildings	Private			[1617]	[1718]	[1819]	[1920]	[2021]	[2122]
	15 7	Toogoolah Vineyard	Economic	Hazard Reduction	125	Undertake maintenance program around buildings	Private			[1617]	[1718]	[1819]	[1920]	[2021]	[2122]
	15 8	Turners Vineyard	Economic	Hazard Reduction	125	Undertake maintenance program around buildings	Private			[1617]	[1718]	[1819]	[1920]	[2021]	[2122]
	15 9	Woodhous e Wines	Economic	Hazard Reduction	125	Undertake maintenance program around buildings	Private			[1617]	[1718]	[1819]	[1920]	[2021]	[2122]
	16 0	Windchime Wines	Economic	Hazard Reduction	125	Undertake maintenance program around buildings	Private			[1617]	[1718]	[1819]	[1920]	[2021]	[2122]

Priority (Risk Rating)	ID	Asset Name	Class	Strategy	Treat ment ID	Action Description	Responsible Agencies	Other RA	Support Agencies			Yea	ır		
	16 1	Jarretts Vineyard	Economic	Hazard Reduction	125	Undertake maintenance program around buildings	Private			[1617]	[1718]	[1819]	[1920]	[2021]	[2122]
	16 2	Brittle Jack Chestnut Farm	Economic	Hazard Reduction	125	Undertake maintenance program around buildings	Private			[1617]	[1718]	[1819]	[1920]	[2021]	[2122]
	16 3	Anynco Hazelnut Farm	Economic	Hazard Reduction	125	Undertake maintenance program around buildings	Private			[1617]	[1718]	[1819]	[1920]	[2021]	[2122]
	16 4	Bloodwood Estate Vineyard	Economic	Hazard Reduction	125	Undertake maintenance program around buildings	Private			[1617]	[1718]	[1819]	[1920]	[2021]	[2122]
	16 5	Ross Hill Vineyard	Economic	Hazard Reduction	125	Undertake maintenance program around buildings	Private			[1617]	[1718]	[1819]	[1920]	[2021]	[2122]
	16 6	AP & S P/L Vineyard	Economic	Hazard Reduction	125	Undertake maintenance program around buildings	Private			[1617]	[1718]	[1819]	[1920]	[2021]	[2122]
	16 7	Chiverton Grove Vineyard	Economic	Hazard Reduction	125	Undertake maintenance program around buildings	Private			[1617]	[1718]	[1819]	[1920]	[2021]	[2122]
	16 8	Spring Ridge Wines	Economic	Hazard Reduction	125	Undertake maintenance program around buildings	Private			[1617]	[1718]	[1819]	[1920]	[2021]	[2122]
	16 9	Windowrie Wine Company	Economic	Hazard Reduction	125	Undertake maintenance program around buildings	Private			[1617]	[1718]	[1819]	[1920]	[2021]	[2122]
	17 0	Hillcrest Orchard	Economic	Hazard Reduction	125	Undertake maintenance program around buildings	Private			[1617]	[1718]	[1819]	[1920]	[2021]	[2122]
	17 1	Coilsfield Orchard	Economic	Hazard Reduction	125	Undertake maintenance program around buildings	Private			[1617]	[1718]	[1819]	[1920]	[2021]	[2122]
	17 2	McClymont Holdings Orchard	Economic	Hazard Reduction	125	Undertake maintenance program around buildings	Private			[1617]	[1718]	[1819]	[1920]	[2021]	[2122]

Priority (Risk Rating)	ID	Asset Name	Class	Strategy	Treat ment ID	Action Description	Responsible Agencies	Other RA	Support Agencies			Yea	ır		
	17 3	Meadow Lea Orchard	Economic	Hazard Reduction	125	Undertake maintenance program around buildings	Private			[1617]	[1718]	[1819]	[1920]	[2021]	[2122]
	17 4	Ballykeane Orchard	Economic	Hazard Reduction	125	Undertake maintenance program around buildings	Private			[1617]	[1718]	[1819]	[1920]	[2021]	[2122]
	17 5	Girraween Orchard	Economic	Hazard Reduction	125	Undertake maintenance program around buildings	Private			[1617]	[1718]	[1819]	[1920]	[2021]	[2122]
	17 6	Kirkwood Orchards	Economic	Hazard Reduction	125	Undertake maintenance program around buildings	Private			[1617]	[1718]	[1819]	[1920]	[2021]	[2122]
	17 7	Martinville Orchard	Economic	Hazard Reduction	125	Undertake maintenance program around buildings	Private			[1617]	[1718]	[1819]	[1920]	[2021]	[2122]
	17 8	Roweth Orchard	Economic	Hazard Reduction	125	Undertake maintenance program around buildings	Private			[1617]	[1718]	[1819]	[1920]	[2021]	[2122]
	17 9	Roweth Orchards	Economic	Hazard Reduction	125	Undertake maintenance program around buildings	Private			[1617]	[1718]	[1819]	[1920]	[2021]	[2122]
	18 0	Bonny Glen Orchard	Economic	Hazard Reduction	125	Undertake maintenance program around buildings	Private			[1617]	[1718]	[1819]	[1920]	[2021]	[2122]
	18 1	Nancarrow Lane Orchards	Economic	Hazard Reduction	125	Undertake maintenance program around buildings	Private			[1617]	[1718]	[1819]	[1920]	[2021]	[2122]
	18 2	Lake Canobolas Road Orchards	Economic	Hazard Reduction	125	Undertake maintenance program around buildings	Private			[1617]	[1718]	[1819]	[1920]	[2021]	[2122]
	18 3	Borenore Road Orchards	Economic	Hazard Reduction	125	Undertake maintenance program around buildings	Private			[1617]	[1718]	[1819]	[1920]	[2021]	[2122]
	18 4	Pearce Orchard	Economic	Hazard Reduction	125	Undertake maintenance program around buildings	Private			[1617]	[1718]	[1819]	[1920]	[2021]	[2122]

Priority (Risk Rating)	ID	Asset Name	Class	Strategy	Treat ment ID	Action Description	Responsible Agencies	Other RA	Support Agencies			Yea	r		
	18 5	Karuga Park Communic ations	Economic	Hazard Reduction	29	Implement Communications site APZ program	RFS			[1617]	[1718]	[1819]	[1920]	[2021]	[2122]
				Community Education	128	Carry out school visits	FRNSW			[1617]	[1718]	[1819]	[1920]	[2021]	[2122]
					2	Maintain road side SFAZs	LGA		RFS	[1617]	[1718]	[1819]	[1920]	[2021]	[2122]
				Hazard Reduction	25	Undertake proactive S66 inspections	RFS			[1617]	[1718]	[1819]	[1920]	[2021]	[2122]
	18 6	Blayney Township	Human Settlement	Reduction	70	Maintain Rail Corridor	Other	John Hollan d Group		[1617]	[1718]	[1819]	[1920]	[2021]	[2122]
				Property Planning	292	Develop & maintain emergency plan Dept Educ/Health	Other	Dept of Educa tion & Health		[1617]	[1718]	[1819]	[1920]	[2021]	[2122]
				Community Education	10	Carry out school visits	RFS					[1819]			
	18	Spring Terrace	Human	Hazard Reduction	104	Maintain APZ around buildings	Other	Dept of Educa tion		[1617]	[1718]	[1819]	[1920]	[2021]	[2122]
	8	Public School	Settlement	Property Planning	292	Develop & maintain emergency plan Dept Educ/Health	Other	Dept of Educa tion & Health		[1617]	[1718]	[1819]	[1920]	[2021]	[2122]
				Community Education	10	Carry out school visits	RFS					[1819]			
	18 9	Borenore Public	Human Settlement	Hazard Reduction	104	Maintain APZ around buildings	Other	Dept of Educa tion		[1617]	[1718]	[1819]	[1920]	[2021]	[2122]
	5	School	Settiement	Property Planning	292	Develop & maintain emergency plan Dept Educ/Health	Other	Dept of Educa tion & Health		[1617]	[1718]	[1819]	[1920]	[2021]	[2122]
		Nashdala	Nashdale	Community Education	47	Carry out school visits	RFS						[1920]		
	19 0	Public School	Human Settlement	Hazard Reduction	104	Maintain APZ around buildings	Other	Dept of Educa tion		[1617]	[1718]	[1819]	[1920]	[2021]	[2122]

Priority (Risk Rating)	ID	Asset Name	Class	Strategy	Treat ment ID	Action Description	Responsible Agencies	Other RA	Support Agencies			Yea	ır		
				Property Planning	292	Develop & maintain emergency plan Dept Educ/Health	Other	Dept of Educa tion & Health		[1617]	[1718]	[1819]	[1920]	[2021]	[2122]
				Community Education	275	Carry out school visits	RFS				[1718]				[2122]
	19 1	Canobolas Public	Human Settlement	Hazard Reduction	104	Maintain APZ around buildings	Other	Dept of Educa tion		[1617]	[1718]	[1819]	[1920]	[2021]	[2122]
	1	School	Settiement	Property Planning	292	Develop & maintain emergency plan Dept Educ/Health	Other	Dept of Educa tion & Health		[1617]	[1718]	[1819]	[1920]	[2021]	[2122]
				Community Education	47	Carry out school visits	RFS						[1920]		
	19 2	Clergate Public	Human Settlement	Hazard Reduction	104	Maintain APZ around buildings	Other	Dept of Educa tion		[1617]	[1718]	[1819]	[1920]	[2021]	[2122]
	2	School	Settlement	Property Planning	292	Develop & maintain emergency plan Dept Educ/Health	Other	Dept of Educa tion & Health		[1617]	[1718]	[1819]	[1920]	[2021]	[2122]
				Community Education	10	Carry out school visits	RFS					[1819]			
	19 4	Holmwood Public	Human	Hazard Reduction	104	Maintain APZ around buildings	Other	Dept of Educa tion		[1617]	[1718]	[1819]	[1920]	[2021]	[2122]
	4	School	Settlement	Property Planning	292	Develop & maintain emergency plan Dept Educ/Health	Other	Dept of Educa tion & Health		[1617]	[1718]	[1819]	[1920]	[2021]	[2122]
				Community Education	105	Conduct school education visit	RFS			[1617]				[2021]	
	19 6	Spring Hill Public School	Human Settlement	Hazard Reduction	104	Maintain APZ around buildings	Other	Dept of Educa tion		[1617]	[1718]	[1819]	[1920]	[2021]	[2122]

Priority (Risk Rating)	ID	Asset Name	Class	Strategy	Treat ment ID	Action Description	Responsible Agencies	Other RA	Support Agencies			Yea	ır		
				Property Planning	292	Develop & maintain emergency plan Dept Educ/Health	Other	Dept of Educa tion & Health		[1617]	[1718]	[1819]	[1920]	[2021]	[2122]
				Community Education	47	Carry out school visits	RFS						[1920]		
	19 7	Gooloogon g Public	Human Settlement	Hazard Reduction	104	Maintain APZ around buildings	Other	Dept of Educa tion		[1617]	[1718]	[1819]	[1920]	[2021]	[2122]
	1	School	Settlement	Property Planning	292	Develop & maintain emergency plan Dept Educ/Health	Other	Dept of Educa tion & Health		[1617]	[1718]	[1819]	[1920]	[2021]	[2122]
				Community Education	105	Conduct school education visit	RFS			[1617]				[2021]	
	19 8	Manildra Public	Human Settlement	Hazard Reduction	104	Maintain APZ around buildings	Other	Dept of Educa tion		[1617]	[1718]	[1819]	[1920]	[2021]	[2122]
	0	School	Settlement	Property Planning	292	Develop & maintain emergency plan Dept Educ/Health	Other	Dept of Educa tion & Health		[1617]	[1718]	[1819]	[1920]	[2021]	[2122]
				Community Education	105	Conduct school education visit	RFS			[1617]				[2021]	
	19 9	St Joseph Convent School	Human Settlement	Hazard Reduction	104	Maintain APZ around buildings	Other	Dept of Educa tion		[1617]	[1718]	[1819]	[1920]	[2021]	[2122]
	9	Manildra	Settlement	Property Planning	292	Develop & maintain emergency plan Dept Educ/Health	Other	Dept of Educa tion & Health		[1617]	[1718]	[1819]	[1920]	[2021]	[2122]
		Wyongolo		Community Education	105	Conduct school education visit	RFS			[1617]				[2021]	
	20 0	Wyangala Dam Public School	Human Settlement	Hazard Reduction	104	Maintain APZ around buildings	Other	Dept of Educa tion		[1617]	[1718]	[1819]	[1920]	[2021]	[2122]

Priority (Risk Rating)	ID	Asset Name	Class	Strategy	Treat ment ID	Action Description	Responsible Agencies	Other RA	Support Agencies			Yea	ır		
				Property Planning	292	Develop & maintain emergency plan Dept Educ/Health	Other	Dept of Educa tion & Health		[1617]	[1718]	[1819]	[1920]	[2021]	[2122]
	20 1	Molong District	Human Settlement	Hazard Reduction	6	Maintain APZ around building	Other	Depart ment of Health	RFS	[1617]	[1718]	[1819]	[1920]	[2021]	[2122]
		Hospital	Settlement	Ignition Management	11	Dept Health fire management plan to be followed	Other	Dept of Health	RFS	[1617]	[1718]	[1819]	[1920]	[2021]	[2122]
	20 2	Greentrees B & B	Human Settlement	Hazard Reduction	48	Maintain APZ around buildings	Private			[1617]	[1718]	[1819]	[1920]	[2021]	[2122]
	20 3	Black Sheep Inn B & B	Human Settlement	Hazard Reduction	48	Maintain APZ around buildings	Private			[1617]	[1718]	[1819]	[1920]	[2021]	[2122]
	20 4	The Old Convent B & B	Human Settlement	Hazard Reduction	48	Maintain APZ around buildings	Private			[1617]	[1718]	[1819]	[1920]	[2021]	[2122]
	20 5	Clifton Gardens B & B	Human Settlement	Hazard Reduction	48	Maintain APZ around buildings	Private			[1617]	[1718]	[1819]	[1920]	[2021]	[2122]
	20 6	Gundela B & B	Human Settlement	Hazard Reduction	48	Maintain APZ around buildings	Private			[1617]	[1718]	[1819]	[1920]	[2021]	[2122]
	20 7	Nyrang Homestead B & B	Human Settlement	Hazard Reduction	48	Maintain APZ around buildings	Private			[1617]	[1718]	[1819]	[1920]	[2021]	[2122]
	20 8	Warriwillah B & B	Human Settlement	Hazard Reduction	48	Maintain APZ around buildings	Private			[1617]	[1718]	[1819]	[1920]	[2021]	[2122]
	20 9	Platpus Hollow B & B	Human Settlement	Hazard Reduction	48	Maintain APZ around buildings	Private			[1617]	[1718]	[1819]	[1920]	[2021]	[2122]
	21 0	Conargo B & B Nargong	Human Settlement	Hazard Reduction	48	Maintain APZ around buildings	Private			[1617]	[1718]	[1819]	[1920]	[2021]	[2122]
	21	Western	Humon	Hazard Reduction	104	Maintain APZ around buildings	Other	Dept of Educa tion		[1617]	[1718]	[1819]	[1920]	[2021]	[2122]
	1	Institute of Tafe	Human Settlement	Property Planning	292	Develop & maintain emergency plan Dept Educ/Health	Other	Dept of Educa tion & Health		[1617]	[1718]	[1819]	[1920]	[2021]	[2122]
	21 2	Westbrook Stables & Trees	Cultural Heritage	Hazard Reduction	117	Conduct APZ Maintenance	Private			[1617]	[1718]	[1819]	[1920]	[2021]	[2122]

Priority (Risk Rating)	ID	Asset Name	Class	Strategy	Treat ment ID	Action Description	Responsible Agencies	Other RA	Support Agencies			Yea	ar		
	21 3	Grove Farm Homestead	Cultural Heritage	Hazard Reduction	117	Conduct APZ Maintenance	Private			[1617]	[1718]	[1819]	[1920]	[2021]	[2122]
	21 4	Woodlands	Cultural Heritage	Hazard Reduction	117	Conduct APZ Maintenance	Private			[1617]	[1718]	[1819]	[1920]	[2021]	[2122]
	21 5	Allowah Driveway Plantings	Cultural Heritage	Hazard Reduction	117	Conduct APZ Maintenance	Private			[1617]	[1718]	[1819]	[1920]	[2021]	[2122]
	21 6	Canberra House, Gardens & Associated buildings	Cultural Heritage	Hazard Reduction	117	Conduct APZ Maintenance	Private			[1617]	[1718]	[1819]	[1920]	[2021]	[2122]
	21 7	The Pines Cottage & Avenue of Pines	Cultural Heritage	Hazard Reduction	117	Conduct APZ Maintenance	Private			[1617]	[1718]	[1819]	[1920]	[2021]	[2122]
	21 8	Railway Station Complex Millthorpe	Cultural Heritage	Hazard Reduction	117	Conduct APZ Maintenance	Private			[1617]	[1718]	[1819]	[1920]	[2021]	[2122]
	21 9	Spring Grove House , Gardens & Outbuilding s	Cultural Heritage	Hazard Reduction	117	Conduct APZ Maintenance	Private			[1617]	[1718]	[1819]	[1920]	[2021]	[2122]
	22 0	St Mark Evangelist Anglican Church	Cultural Heritage	Hazard Reduction	117	Conduct APZ Maintenance	Private			[1617]	[1718]	[1819]	[1920]	[2021]	[2122]
	22 1	St Canice's Roman Catholic Church	Cultural Heritage	Hazard Reduction	117	Conduct APZ Maintenance	Private			[1617]	[1718]	[1819]	[1920]	[2021]	[2122]
	22 2	The Wattles Driveway Plantings & Garden	Cultural Heritage	Hazard Reduction	117	Conduct APZ Maintenance	Private			[1617]	[1718]	[1819]	[1920]	[2021]	[2122]
	22 4	Cornish Engine Room	Cultural Heritage	Hazard Reduction	117	Conduct APZ Maintenance	Private			[1617]	[1718]	[1819]	[1920]	[2021]	[2122]
	22 5	Carcoar Railway Station	Cultural Heritage	Hazard Reduction	117	Conduct APZ Maintenance	Private			[1617]	[1718]	[1819]	[1920]	[2021]	[2122]

Priority (Risk Rating)	ID	Asset Name	Class	Strategy	Treat ment ID	Action Description	Responsible Agencies	Other RA	Support Agencies			Yea	ır		
	22 6	Newbridge Railway Station	Cultural Heritage	Hazard Reduction	117	Conduct APZ Maintenance	Private			[1617]	[1718]	[1819]	[1920]	[2021]	[2122]
	22 7	Richmond Grove Vineyards	Economic	Hazard Reduction	125	Undertake maintenance program around buildings	Private			[1617]	[1718]	[1819]	[1920]	[2021]	[2122]
	22 9	Yullundry Homestead , Stables & Outbuilding s	Cultural Heritage	Hazard Reduction	117	Conduct APZ Maintenance	Private			[1617]	[1718]	[1819]	[1920]	[2021]	[2122]
	23 0	Geneffe Homestead & Outbuilding s	Cultural Heritage	Hazard Reduction	117	Conduct APZ Maintenance	Private			[1617]	[1718]	[1819]	[1920]	[2021]	[2122]
	23 4	Claremont Homestead	Cultural Heritage	Hazard Reduction	117	Conduct APZ Maintenance	Private			[1617]	[1718]	[1819]	[1920]	[2021]	[2122]
	23 5	Claremont	Cultural Heritage	Hazard Reduction	117	Conduct APZ Maintenance	Private			[1617]	[1718]	[1819]	[1920]	[2021]	[2122]
	23 8	Nyrang Homestead	Cultural Heritage	Hazard Reduction	117	Conduct APZ Maintenance	Private			[1617]	[1718]	[1819]	[1920]	[2021]	[2122]
	23 9	Borenore Railway Precinct	Cultural Heritage	Hazard Reduction	117	Conduct APZ Maintenance	Private			[1617]	[1718]	[1819]	[1920]	[2021]	[2122]
	24 1	Post Office / Hotel	Cultural Heritage	Hazard Reduction	117	Conduct APZ Maintenance	Private			[1617]	[1718]	[1819]	[1920]	[2021]	[2122]
	24 2	Boree Cabonne Homestead	Cultural Heritage	Hazard Reduction	117	Conduct APZ Maintenance	Private			[1617]	[1718]	[1819]	[1920]	[2021]	[2122]
	24 3	The Barracks / Post Office (Former)	Cultural Heritage	Hazard Reduction	117	Conduct APZ Maintenance	Private			[1617]	[1718]	[1819]	[1920]	[2021]	[2122]
	24 4	Building	Cultural Heritage	Hazard Reduction	117	Conduct APZ Maintenance	Private			[1617]	[1718]	[1819]	[1920]	[2021]	[2122]
	24 7	Woodstock Railway Station	Cultural Heritage	Hazard Reduction	117	Conduct APZ Maintenance	Private			[1617]	[1718]	[1819]	[1920]	[2021]	[2122]
	24 9	Clifden Homestead & Outbuilding s	Cultural Heritage	Hazard Reduction	117	Conduct APZ Maintenance	Private			[1617]	[1718]	[1819]	[1920]	[2021]	[2122]

Priority (Risk Rating)	ID	Asset Name	Class	Strategy	Treat ment ID	Action Description	Responsible Agencies	Other RA	Support Agencies			Yea	ır		
	25 0	Millamolon g Homestead & Post Office (Former)	Cultural Heritage	Hazard Reduction	117	Conduct APZ Maintenance	Private			[1617]	[1718]	[1819]	[1920]	[2021]	[2122]
	25 2	Sion Hill Homestead	Cultural Heritage	Hazard Reduction	117	Conduct APZ Maintenance	Private			[1617]	[1718]	[1819]	[1920]	[2021]	[2122]
	25 3	Ellen Gowan House	Cultural Heritage	Hazard Reduction	117	Conduct APZ Maintenance	Private			[1617]	[1718]	[1819]	[1920]	[2021]	[2122]
	26 2	Rockville Homestead , Granary & Woolshed	Cultural Heritage	Hazard Reduction	117	Conduct APZ Maintenance	Private			[1617]	[1718]	[1819]	[1920]	[2021]	[2122]
	26 3	Sydenham Homestead & Buildings	Cultural Heritage	Hazard Reduction	117	Conduct APZ Maintenance	Private			[1617]	[1718]	[1819]	[1920]	[2021]	[2122]
	26 4	Sunny Ridge Homestead , Coach House & Stables	Cultural Heritage	Hazard Reduction	117	Conduct APZ Maintenance	Private			[1617]	[1718]	[1819]	[1920]	[2021]	[2122]
	26 7	Nuneham Park Woolshed & Dairy	Cultural Heritage	Hazard Reduction	117	Conduct APZ Maintenance	Private			[1617]	[1718]	[1819]	[1920]	[2021]	[2122]
	26 8	Robinlee Homestead	Cultural Heritage	Hazard Reduction	117	Conduct APZ Maintenance	Private			[1617]	[1718]	[1819]	[1920]	[2021]	[2122]
	26 9	Hilltop Homestead	Cultural Heritage	Hazard Reduction	117	Conduct APZ Maintenance	Private			[1617]	[1718]	[1819]	[1920]	[2021]	[2122]
	27 0	Sunny Downs Woolshed	Cultural Heritage	Hazard Reduction	117	Conduct APZ Maintenance	Private			[1617]	[1718]	[1819]	[1920]	[2021]	[2122]
	27 1	Coombing Park Homestead & Outbuilding s	Cultural Heritage	Hazard Reduction	117	Conduct APZ Maintenance	Private			[1617]	[1718]	[1819]	[1920]	[2021]	[2122]
	27 2	Errowanba ng Homestead , Outbuilding s & Garden	Cultural Heritage	Hazard Reduction	117	Conduct APZ Maintenance	Private			[1617]	[1718]	[1819]	[1920]	[2021]	[2122]

Priority (Risk Rating)	ID	Asset Name	Class	Strategy	Treat ment ID	Action Description	Responsible Agencies	Other RA	Support Agencies			Yea	ır		
	27 3	Old Errowanba ng	Cultural Heritage	Hazard Reduction	117	Conduct APZ Maintenance	Private			[1617]	[1718]	[1819]	[1920]	[2021]	[2122]
	27 4	Vermont Homestead , Woolshed & Buildings	Cultural Heritage	Hazard Reduction	117	Conduct APZ Maintenance	Private			[1617]	[1718]	[1819]	[1920]	[2021]	[2122]
	27 5	Highfield Homestead & Tree Planting	Cultural Heritage	Hazard Reduction	117	Conduct APZ Maintenance	Private			[1617]	[1718]	[1819]	[1920]	[2021]	[2122]
	27 6	Coombing Vale Homestead & Outbuilding s	Cultural Heritage	Hazard Reduction	117	Conduct APZ Maintenance	Private			[1617]	[1718]	[1819]	[1920]	[2021]	[2122]
	27 7	Fernill - Dan Charters Cottages & Stables	Cultural Heritage	Hazard Reduction	117	Conduct APZ Maintenance	Private			[1617]	[1718]	[1819]	[1920]	[2021]	[2122]
	27 8	Blayney Lime Kilns	Cultural Heritage	Hazard Reduction	117	Conduct APZ Maintenance	Private			[1617]	[1718]	[1819]	[1920]	[2021]	[2122]
	27 9	Cottage & Gardens	Cultural Heritage	Hazard Reduction	117	Conduct APZ Maintenance	Private			[1617]	[1718]	[1819]	[1920]	[2021]	[2122]
	28 1	Bundaleer Homestead , Shed & Bakery (Former)	Cultural Heritage	Hazard Reduction	117	Conduct APZ Maintenance	Private			[1617]	[1718]	[1819]	[1920]	[2021]	[2122]
	28 2	Slaughter House (Former)	Cultural Heritage	Hazard Reduction	117	Conduct APZ Maintenance	Private			[1617]	[1718]	[1819]	[1920]	[2021]	[2122]
	28 3	Allonby House & Garden	Cultural Heritage	Hazard Reduction	117	Conduct APZ Maintenance	Private			[1617]	[1718]	[1819]	[1920]	[2021]	[2122]
	28 4	Costello's Inn (Former)	Cultural Heritage	Hazard Reduction	117	Conduct APZ Maintenance	Private			[1617]	[1718]	[1819]	[1920]	[2021]	[2122]
	28 5	Athol Homestead , Mill/Stable & Gardens	Cultural Heritage	Hazard Reduction	117	Conduct APZ Maintenance	Private			[1617]	[1718]	[1819]	[1920]	[2021]	[2122]

Priority (Risk Rating)	ID	Asset Name	Class	Strategy	Treat ment ID	Action Description	Responsible Agencies	Other RA	Support Agencies			Yea	ır		
	28 7	St Theresa's Roman Catholic Church (Former)	Cultural Heritage	Hazard Reduction	117	Conduct APZ Maintenance	Private			[1617]	[1718]	[1819]	[1920]	[2021]	[2122]
	28 8	Tearsdale Park Homestead	Cultural Heritage	Hazard Reduction	117	Conduct APZ Maintenance	Private			[1617]	[1718]	[1819]	[1920]	[2021]	[2122]
	28 9	School House (Former) & Garden	Cultural Heritage	Hazard Reduction	117	Conduct APZ Maintenance	Private			[1617]	[1718]	[1819]	[1920]	[2021]	[2122]
	29 0	St Peters Presbyteria n Church & Cemetery	Cultural Heritage	Hazard Reduction	117	Conduct APZ Maintenance	Private			[1617]	[1718]	[1819]	[1920]	[2021]	[2122]
	29 1	Neville Showgroun d	Cultural Heritage	Hazard Reduction	117	Conduct APZ Maintenance	Private			[1617]	[1718]	[1819]	[1920]	[2021]	[2122]
	29 3	Three Cottages	Cultural Heritage	Hazard Reduction	117	Conduct APZ Maintenance	Private			[1617]	[1718]	[1819]	[1920]	[2021]	[2122]
	29 7	Showerlea Homestead & Garden	Cultural Heritage	Hazard Reduction	117	Conduct APZ Maintenance	Private			[1617]	[1718]	[1819]	[1920]	[2021]	[2122]
	29 8	Cross Hills Homestead , Woolshed & Shearers Quarters	Cultural Heritage	Hazard Reduction	117	Conduct APZ Maintenance	Private			[1617]	[1718]	[1819]	[1920]	[2021]	[2122]
	29 9	St Brigid's Roman Catholic Church (Former)	Cultural Heritage	Hazard Reduction	117	Conduct APZ Maintenance	Private			[1617]	[1718]	[1819]	[1920]	[2021]	[2122]
	30 0	Moorilda Flour Mill (Remants	Cultural Heritage	Hazard Reduction	117	Conduct APZ Maintenance	Private			[1617]	[1718]	[1819]	[1920]	[2021]	[2122]
	30 1	Anglican Church (Former)	Cultural Heritage	Hazard Reduction	117	Conduct APZ Maintenance	Private			[1617]	[1718]	[1819]	[1920]	[2021]	[2122]
	30 2	St David's Presbyteria n Church	Cultural Heritage	Hazard Reduction	117	Conduct APZ Maintenance	Private			[1617]	[1718]	[1819]	[1920]	[2021]	[2122]
	30 3	Lynch's Homestead (Ruins)	Cultural Heritage	Hazard Reduction	117	Conduct APZ Maintenance	Private			[1617]	[1718]	[1819]	[1920]	[2021]	[2122]

Priority (Risk Rating)	ID	Asset Name	Class	Strategy	Treat ment ID	Action Description	Responsible Agencies	Other RA	Support Agencies			Yea	ır		
	30 6	Shamrock Homestead & Garden	Cultural Heritage	Hazard Reduction	117	Conduct APZ Maintenance	Private			[1617]	[1718]	[1819]	[1920]	[2021]	[2122]
	30 7	Trendon Grange Homestead	Cultural Heritage	Hazard Reduction	117	Conduct APZ Maintenance	Private			[1617]	[1718]	[1819]	[1920]	[2021]	[2122]
	30 8	Iralee Homestead , Gardens & Outbuilding s	Cultural Heritage	Hazard Reduction	117	Conduct APZ Maintenance	Private			[1617]	[1718]	[1819]	[1920]	[2021]	[2122]
	30 9	Lynfern Homestead , Garden, Stable & Woolshed	Cultural Heritage	Hazard Reduction	117	Conduct APZ Maintenance	Private			[1617]	[1718]	[1819]	[1920]	[2021]	[2122]
	31 0	Woolshed (Unusual)	Cultural Heritage	Hazard Reduction	117	Conduct APZ Maintenance	Private			[1617]	[1718]	[1819]	[1920]	[2021]	[2122]
	31 1	Kareela Homestead & Garden	Cultural Heritage	Hazard Reduction	117	Conduct APZ Maintenance	Private			[1617]	[1718]	[1819]	[1920]	[2021]	[2122]
	31 2	Reform Mine Buildings & Relics	Cultural Heritage	Hazard Reduction	117	Conduct APZ Maintenance	Private			[1617]	[1718]	[1819]	[1920]	[2021]	[2122]
	31 4	Bloomfield House	Cultural Heritage	Hazard Reduction	117	Conduct APZ Maintenance	Private			[1617]	[1718]	[1819]	[1920]	[2021]	[2122]
	31 5	Rose Cottage	Cultural Heritage	Hazard Reduction	117	Conduct APZ Maintenance	Private			[1617]	[1718]	[1819]	[1920]	[2021]	[2122]
	31 6	Suma Park Homestead	Cultural Heritage	Hazard Reduction	117	Conduct APZ Maintenance	Private			[1617]	[1718]	[1819]	[1920]	[2021]	[2122]
	31 7	Clifton Grove Homestead	Cultural Heritage	Hazard Reduction	117	Conduct APZ Maintenance	Private			[1617]	[1718]	[1819]	[1920]	[2021]	[2122]
	31 8	Rosedale Homestead	Cultural Heritage	Hazard Reduction	117	Conduct APZ Maintenance	Private			[1617]	[1718]	[1819]	[1920]	[2021]	[2122]
	32 0	Thurlstone House & Garden	Cultural Heritage	Hazard Reduction	117	Conduct APZ Maintenance	Private			[1617]	[1718]	[1819]	[1920]	[2021]	[2122]
	32 1	Narellan Park	Cultural Heritage	Hazard Reduction	117	Conduct APZ Maintenance	Private			[1617]	[1718]	[1819]	[1920]	[2021]	[2122]
	32 2	Uniting Church Forest Reefs	Cultural Heritage	Hazard Reduction	117	Conduct APZ Maintenance	Private			[1617]	[1718]	[1819]	[1920]	[2021]	[2122]

Priority (Risk Rating)	ID	Asset Name	Class	Strategy	Treat ment ID	Action Description	Responsible Agencies	Other RA	Support Agencies			Yea	ır		
	32 3	Anglican Church Forest Reefs	Cultural Heritage	Hazard Reduction	117	Conduct APZ Maintenance	Private			[1617]	[1718]	[1819]	[1920]	[2021]	[2122]
	32 4	Cherwood Park Catholic Church (Former)	Cultural Heritage	Hazard Reduction	117	Conduct APZ Maintenance	Private			[1617]	[1718]	[1819]	[1920]	[2021]	[2122]
	32 5	Garryowen	Cultural Heritage	Hazard Reduction	117	Conduct APZ Maintenance	Private			[1617]	[1718]	[1819]	[1920]	[2021]	[2122]
	32 6	Mayville Homestead	Cultural Heritage	Hazard Reduction	117	Conduct APZ Maintenance	Private			[1617]	[1718]	[1819]	[1920]	[2021]	[2122]
				Hazard Reduction	211	No slashing, trittering or tree removal	OEH		LGA;Privat e;RFS;FC NSW	[1617]	[1718]	[1819]	[1920]	[2021]	[2122]
	32 7	Swainsona sericea	Environme ntal	Ignition Management	210	No fire more than once every 5 years	OEH		TI CL;LGA;Pr ivate;RFS; FCNSW;O ther	[1617]	[1718]	[1819]	[1920]	[2021]	[2122]
				Hazard Reduction	211	No slashing, trittering or tree removal	OEH		LGA;Privat e;RFS;FC NSW	[1617]	[1718]	[1819]	[1920]	[2021]	[2122]
	32 8	Swainsona serices	Environme ntal	Ignition Management	210	No fire more than once every 5 years	OEH		TI CL;LGA;Pr ivate;RFS; FCNSW;O ther	[1617]	[1718]	[1819]	[1920]	[2021]	[2122]
				Hazard Reduction	211	No slashing, trittering or tree removal	OEH		LGA;Privat e;RFS;FC NSW	[1617]	[1718]	[1819]	[1920]	[2021]	[2122]
	32 9	Swainsona sericea	Environme ntal	Ignition Management	210	No fire more than once every 5 years	OEH		TI CL;LGA;Pr ivate;RFS; FCNSW;O ther	[1617]	[1718]	[1819]	[1920]	[2021]	[2122]
	33	Tylophora	Environme	Hazard Reduction	213	No slashing, trittering or tree removal	OEH		TI CL;LGA;Pr ivate;RMS ;FCNSW; Other	[1617]	[1718]	[1819]	[1920]	[2021]	[2122]
	0	linearis	ntal	Ignition Management	212	No fire more than once every 10 years	OEH		TI CL;LGA;Pr ivate;RFS; FCNSW;O ther	[1617]	[1718]	[1819]	[1920]	[2021]	[2122]

Priority (Risk Rating)	ID	Asset Name	Class	Strategy	Treat ment ID	Action Description	Responsible Agencies	Other RA	Support Agencies			Yea	ır		
				Hazard Reduction	211	No slashing, trittering or tree removal	OEH		LGA;Privat e;RFS;FC NSW	[1617]	[1718]	[1819]	[1920]	[2021]	[2122]
	33 1	Swainsona sericea	Environme ntal	Ignition Management	210	No fire more than once every 5 years	OEH		TI CL;LGA;Pr ivate;RFS; FCNSW;O ther	[1617]	[1718]	[1819]	[1920]	[2021]	[2122]
	33	Dichanthiu	Environme	Hazard Reduction	225	No slashing, trittering or tree removal	OEH		TI CL;LGA;Pr ivate;RFS; FCNSW;O ther	[1617]	[1718]	[1819]	[1920]	[2021]	[2122]
	2	m setosum	ntal	Ignition Management	224	No fire more than once every 5 years	OEH		TI CL;LGA;Pr ivate;RFS; FCNSW;O ther	[1617]	[1718]	[1819]	[1920]	[2021]	[2122]
	33 3	Weigelli Aboriginal Centre	Human Settlement	Hazard Reduction	48	Maintain APZ around buildings	Private			[1617]	[1718]	[1819]	[1920]	[2021]	[2122]
	33 4	Cumnock Silo	Economic	Hazard Reduction	125	Undertake maintenance program around buildings	Private			[1617]	[1718]	[1819]	[1920]	[2021]	[2122]
	33 5	Canowindr a Silo	Economic	Hazard Reduction	125	Undertake maintenance program around buildings	Private			[1617]	[1718]	[1819]	[1920]	[2021]	[2122]
	33 6	Eugowra Silo	Economic	Hazard Reduction	125	Undertake maintenance program around buildings	Private			[1617]	[1718]	[1819]	[1920]	[2021]	[2122]
	33 7	Nyrang Creek Silo	Economic	Hazard Reduction	125	Undertake maintenance program around buildings	Private			[1617]	[1718]	[1819]	[1920]	[2021]	[2122]
	33 8	Billimari Silo	Economic	Hazard Reduction	125	Undertake maintenance program around buildings	Private			[1617]	[1718]	[1819]	[1920]	[2021]	[2122]
	33 9	Wattamond ara Silo	Economic	Hazard Reduction	125	Undertake maintenance program around buildings	Private			[1617]	[1718]	[1819]	[1920]	[2021]	[2122]

Priority (Risk Rating)	ID	Asset Name	Class	Strategy	Treat ment ID	Action Description	Responsible Agencies	Other RA	Support Agencies			Yea	ır		
	34 0	Holmwood Silo	Economic	Hazard Reduction	125	Undertake maintenance program around buildings	Private			[1617]	[1718]	[1819]	[1920]	[2021]	[2122]
	34 1	Broula Mine	Economic	Hazard Reduction	209	Mine Fire Management Plan	Private			[1617]	[1718]	[1819]	[1920]	[2021]	[2122]
	34 2	Molong Quarry	Economic	Hazard Reduction	125	Undertake maintenance program around buildings	Private			[1617]	[1718]	[1819]	[1920]	[2021]	[2122]
	34 3	Canobolas Eggs	Economic	Hazard Reduction	125	Undertake maintenance program around buildings	Private			[1617]	[1718]	[1819]	[1920]	[2021]	[2122]
	34 4	Dwelling (Former Post Office)	Cultural Heritage												
	34 6	"Mirrimbee na" (Former School House)	Cultural Heritage	Hazard Reduction	117	Conduct APZ Maintenance	Private			[1617]	[1718]	[1819]	[1920]	[2021]	[2122]
	34 7	St Phillip's Anglican Church	Cultural Heritage	Hazard Reduction	118	Conduct hazard reduction burns	LGA		RFS	[1617]	[1718]	[1819]	[1920]	[2021]	[2122]
	34 8	"Charmain e" Dwelling & Sheds	Cultural Heritage	Hazard Reduction	117	Conduct APZ Maintenance	Private			[1617]	[1718]	[1819]	[1920]	[2021]	[2122]
	34 9	Duvelling	Cultural Heritage	Hazard Reduction	117	Conduct APZ Maintenance	Private			[1617]	[1718]	[1819]	[1920]	[2021]	[2122]
	35 0	Dwelling	Cultural Heritage	Hazard Reduction	117	Conduct APZ Maintenance	Private			[1617]	[1718]	[1819]	[1920]	[2021]	[2122]
	35 1	"Wyelba"	Cultural Heritage												
	35 2	Dairy Creek Dwelling	Cultural Heritage	Hazard Reduction	117	Conduct APZ Maintenance	Private			[1617]	[1718]	[1819]	[1920]	[2021]	[2122]
	35 3	Rose, Shamrock & Thistle	Cultural Heritage	Hazard Reduction	117	Conduct APZ Maintenance	Private			[1617]	[1718]	[1819]	[1920]	[2021]	[2122]
	35 4	"Edenglass ie" two dwellings	Cultural Heritage	Hazard Reduction	117	Conduct APZ Maintenance	Private			[1617]	[1718]	[1819]	[1920]	[2021]	[2122]
	35 5	"Carramar" Dwelling	Cultural Heritage	Hazard Reduction	117	Conduct APZ Maintenance	Private			[1617]	[1718]	[1819]	[1920]	[2021]	[2122]
	35 6	Railway Shop	Cultural Heritage	Hazard Reduction	117	Conduct APZ Maintenance	Private			[1617]	[1718]	[1819]	[1920]	[2021]	[2122]

Priority (Risk Rating)	ID	Asset Name	Class	Strategy	Treat ment ID	Action Description	Responsible Agencies	Other RA	Support Agencies			Yea	ır		
	35 7	"Winora" dwelling & Barn	Cultural Heritage	Hazard Reduction	117	Conduct APZ Maintenance	Private			[1617]	[1718]	[1819]	[1920]	[2021]	[2122]
	35 8	"Tuckonie"	Cultural Heritage	Hazard Reduction	117	Conduct APZ Maintenance	Private			[1617]	[1718]	[1819]	[1920]	[2021]	[2122]
	35 9	"Adavale"	Cultural Heritage	Hazard Reduction	117	Conduct APZ Maintenance	Private			[1617]	[1718]	[1819]	[1920]	[2021]	[2122]
	36 0	Glenfield Country In (Former)	Cultural Heritage	Hazard Reduction	117	Conduct APZ Maintenance	Private			[1617]	[1718]	[1819]	[1920]	[2021]	[2122]
	36 1	"Evergreen " Homestead	Cultural Heritage	Hazard Reduction	117	Conduct APZ Maintenance	Private			[1617]	[1718]	[1819]	[1920]	[2021]	[2122]
	36 2	Springside School	Cultural Heritage	Hazard Reduction	117	Conduct APZ Maintenance	Private			[1617]	[1718]	[1819]	[1920]	[2021]	[2122]
	36 4	Bayoud-Inn (Former)	Cultural Heritage	Hazard Reduction	117	Conduct APZ Maintenance	Private			[1617]	[1718]	[1819]	[1920]	[2021]	[2122]
	36 5	Campbells Corner	Cultural Heritage	Hazard Reduction	117	Conduct APZ Maintenance	Private			[1617]	[1718]	[1819]	[1920]	[2021]	[2122]
	36 6	Sheltering Pines House & Gardens	Cultural Heritage	Hazard Reduction	117	Conduct APZ Maintenance	Private			[1617]	[1718]	[1819]	[1920]	[2021]	[2122]
	36 7	Dockities House & Shed	Cultural Heritage	Hazard Reduction	117	Conduct APZ Maintenance	Private			[1617]	[1718]	[1819]	[1920]	[2021]	[2122]
	36 8	"Thornleigh " Dwelling	Cultural Heritage	Hazard Reduction	117	Conduct APZ Maintenance	Private			[1617]	[1718]	[1819]	[1920]	[2021]	[2122]
	36 9	Dwelling & Packing Sheds (Former)	Cultural Heritage	Hazard Reduction	117	Conduct APZ Maintenance	Private			[1617]	[1718]	[1819]	[1920]	[2021]	[2122]
	37 0	Dwelling	Cultural Heritage	Hazard Reduction	117	Conduct APZ Maintenance	Private			[1617]	[1718]	[1819]	[1920]	[2021]	[2122]
	37 2	Cottage	Cultural Heritage	Hazard Reduction	117	Conduct APZ Maintenance	Private			[1617]	[1718]	[1819]	[1920]	[2021]	[2122]
	37 3	Bloomfield Public School (Former)	Cultural Heritage	Hazard Reduction	117	Conduct APZ Maintenance	Private			[1617]	[1718]	[1819]	[1920]	[2021]	[2122]
				Community Education	128	Carry out school visits	FRNSW			[1617]	[1718]	[1819]	[1920]	[2021]	[2122]
	37 4	Canowindr a Township	Human Settlement	Hazard	2	Maintain road side SFAZs	LGA		RFS	[1617]	[1718]	[1819]	[1920]	[2021]	[2122]
	т		Controlle	Reduction	25	Undertake proactive S66 inspections	RFS			[1617]	[1718]	[1819]	[1920]	[2021]	[2122]

Priority (Risk Rating)	ID	Asset Name	Class	Strategy	Treat ment ID	Action Description	Responsible Agencies	Other RA	Support Agencies			Yea	ar		
					70	Maintain Rail Corridor	Other	John Hollan d Group		[1617]	[1718]	[1819]	[1920]	[2021]	[2122]
					278	Inspect and Maintain fire breaks as required	TI CL			[1617]	[1718]	[1819]	[1920]	[2021]	[2122]
				Property Planning	292	Develop & maintain emergency plan Dept Educ/Health	Other	Dept of Educa tion & Health		[1617]	[1718]	[1819]	[1920]	[2021]	[2122]
				Community Education	128	Carry out school visits	FRNSW			[1617]	[1718]	[1819]	[1920]	[2021]	[2122]
					2	Maintain road side SFAZs	LGA		RFS	[1617]	[1718]	[1819]	[1920]	[2021]	[2122]
				Hazard Reduction	25	Undertake proactive S66 inspections	RFS			[1617]	[1718]	[1819]	[1920]	[2021]	[2122]
	37 5	Molong Township	Human Settlement	Reduction	70	Maintain Rail Corridor	Other	John Hollan d Group		[1617]	[1718]	[1819]	[1920]	[2021]	[2122]
				Property Planning	292	Develop & maintain emergency plan Dept Educ/Health	Other	Dept of Educa tion & Health		[1617]	[1718]	[1819]	[1920]	[2021]	[2122]
	37 7	Darbys Falls NSP	Human Settlement	Hazard Reduction	236	Maintain fuels as per NSW RFS Guidelines (NSPs)	RFS			[1617]	[1718]	[1819]	[1920]	[2021]	[2122]
	37 8	Morongla NSP	Human Settlement	Hazard Reduction	236	Maintain fuels as per NSW RFS Guidelines (NSPs)	RFS			[1617]	[1718]	[1819]	[1920]	[2021]	[2122]
	37 9	Yuranigh Aboriginal Grave	Economic	Hazard Reduction	162	Conduct Hazard Reduction as necessary	OEH			[1617]	[1718]	[1819]	[1920]	[2021]	[2122]
		Merrigano			60	Deliver Gum Tree Meetings/Worksho ps	RFS			[1617]		[1819]		[2021]	
	49 3	wry Isolated Rural	Human Settlement	Community Education	135	Undertake targeted community engagemant activity	RFS			[1617]	[1718]	[1819]	[1920]	[2021]	[2122]

Priority (Risk Rating)	ID	Asset Name	Class	Strategy	Treat ment ID	Action Description	Responsible Agencies	Other RA	Support Agencies			Yea	ır		
					1	Undertake mosaic burning within LMZ	RFS		LGA;OEH; Private;R MS;DPI;F CNSW;Ot her	[1617]	[1718]	[1819]	[1920]	[2021]	[2122]
				Hazard Reduction	2	Maintain road side SFAZs	LGA		RFS	[1617]	[1718]	[1819]	[1920]	[2021]	[2122]
				Reduction	265	Undertake burning within SFAZ as required	Private		RFS	[1617]	[1718]	[1819]	[1920]	[2021]	[2122]
					270	Undertake Mosiac Burning within LMZ	TI CL			[1617]	[1718]	[1819]	[1920]	[2021]	[2122]
				Preparedness	272	Inspect and Maintain Strategic Fire Trails	OEH			[1617]	[1718]	[1819]	[1920]	[2021]	[2122]
				Community Education	135	Undertake targeted community engagemant activity	RFS			[1617]	[1718]	[1819]	[1920]	[2021]	[2122]
					266	Deliver Gumtree meetings / workshops	RFS				[1718]		[1920]	[2021]	
					1	Undertake mosaic burning within LMZ	RFS		LGA;OEH; Private;R MS;DPI;F CNSW;Ot her	[1617]	[1718]	[1819]	[1920]	[2021]	[2122]
		Magang		Hazard Reduction	2	Maintain road side SFAZs	LGA		RFS	[1617]	[1718]	[1819]	[1920]	[2021]	[2122]
	49 4	Mogong Isolated Rural	Human Settlement	Reduction	265	Undertake burning within SFAZ as required	Private		RFS	[1617]	[1718]	[1819]	[1920]	[2021]	[2122]
					269	Undertake Mosiac Burning within LMZ	OEH			[1617]	[1718]	[1819]	[1920]	[2021]	[2122]
					261	Activate no burn plan	OEH			[1617]	[1718]	[1819]	[1920]	[2021]	[2122]
				Ignition Management	290	Restrict access during BFDP as required	OEH			[1617]	[1718]	[1819]	[1920]	[2021]	[2122]
					291	Undertake patrols during BFDP as required	OEH			[1617]	[1718]	[1819]	[1920]	[2021]	[2122]
				Preparedness	264	Inspect and Maintain Strategic Fire Trails	RFS			[1617]	[1718]	[1819]	[1920]	[2021]	[2122]

Priority (Risk Rating)	ID	Asset Name	Class	Strategy	Treat ment ID	Action Description	Responsible Agencies	Other RA	Support Agencies			Yea	ır		
					268	Inspect and Maintain Strategic Fire Trails	TI CL			[1617]	[1718]	[1819]	[1920]	[2021]	[2122]
					272	Inspect and Maintain Strategic Fire Trails	OEH			[1617]	[1718]	[1819]	[1920]	[2021]	[2122]
					60	Deliver Gum Tree Meetings/Worksho ps	RFS			[1617]		[1819]		[2021]	
				Community Education	135	Undertake targeted community engagemant activity	RFS			[1617]	[1718]	[1819]	[1920]	[2021]	[2122]
					1	Undertake mosaic burning within LMZ	RFS		LGA;OEH; Private;R MS;DPI;F CNSW;Ot her	[1617]	[1718]	[1819]	[1920]	[2021]	[2122]
					2	Maintain road side SFAZs	LGA		RFS	[1617]	[1718]	[1819]	[1920]	[2021]	[2122]
	49 6	Manildra Rural	Human Settlement	Hazard Reduction	70	Maintain Rail Corridor	Other	John Hollan d Group		[1617]	[1718]	[1819]	[1920]	[2021]	[2122]
					260	Undertake burning within SFAZ as required	OEH			[1617]	[1718]	[1819]	[1920]	[2021]	[2122]
					269	Undertake Mosiac Burning within LMZ	OEH			[1617]	[1718]	[1819]	[1920]	[2021]	[2122]
					270	Undertake Mosiac Burning within LMZ	TI CL			[1617]	[1718]	[1819]	[1920]	[2021]	[2122]
					261	Activate no burn plan	OEH			[1617]	[1718]	[1819]	[1920]	[2021]	[2122]
				Ignition Management	290	Restrict access during BFDP as required	OEH			[1617]	[1718]	[1819]	[1920]	[2021]	[2122]
					291	Undertake patrols during BFDP as required	OEH			[1617]	[1718]	[1819]	[1920]	[2021]	[2122]
	49 9	Woodstock Rural	Human Settlement	Community Education	135	Undertake targeted community engagemant activity	RFS			[1617]	[1718]	[1819]	[1920]	[2021]	[2122]

Priority (Risk Rating)	ID	Asset Name	Class	Strategy	Treat ment ID	Action Description	Responsible Agencies	Other RA	Support Agencies			Yea	ar		
					276	Deliver Gumtree meetings/worksho ps	RFS			[1617]		[1819]	[1920]		
				Hazard	1	Undertake mosaic burning within LMZ	RFS		LGA;OEH; Private;R MS;DPI;F CNSW;Ot her	[1617]	[1718]	[1819]	[1920]	[2021]	[2122]
				Reduction	2	Maintain road side SFAZs	LGA		RFS	[1617]	[1718]	[1819]	[1920]	[2021]	[2122]
					270	Undertake Mosiac Burning within LMZ	TI CL			[1617]	[1718]	[1819]	[1920]	[2021]	[2122]
				Community Education	135	Undertake targeted community engagemant activity	RFS			[1617]	[1718]	[1819]	[1920]	[2021]	[2122]
					279	Deliver Gumtree meetings/worksho ps	RFS				[1718]		[1920]		[2122]
	50 3	Cargo Isolated	Human Settlement		1	Undertake mosaic burning within LMZ	RFS		LGA;OEH; Private;R MS;DPI;F CNSW;Ot her	[1617]	[1718]	[1819]	[1920]	[2021]	[2122]
		Rural		Hazard	2	Maintain road side SFAZs	LGA		RFS	[1617]	[1718]	[1819]	[1920]	[2021]	[2122]
				Reduction	265	Undertake burning within SFAZ as required	Private		RFS	[1617]	[1718]	[1819]	[1920]	[2021]	[2122]
					270	Undertake Mosiac Burning within LMZ	TI CL			[1617]	[1718]	[1819]	[1920]	[2021]	[2122]
				Preparedness	264	Inspect and Maintain Strategic Fire Trails	RFS			[1617]	[1718]	[1819]	[1920]	[2021]	[2122]
		Lidster			60	Deliver Gum Tree Meetings/Worksho ps	RFS			[1617]		[1819]		[2021]	
	50 4	Isolated Rural	Human Settlement	Community Education	135	Undertake targeted community engagemant activity	RFS			[1617]	[1718]	[1819]	[1920]	[2021]	[2122]

Priority (Risk Rating)	ID	Asset Name	Class	Strategy	Treat ment ID	Action Description	Responsible Agencies	Other RA	Support Agencies			Yea	ır		
					1	Undertake mosaic burning within LMZ	RFS		LGA;OEH; Private;R MS;DPI;F CNSW;Ot her	[1617]	[1718]	[1819]	[1920]	[2021]	[2122]
				Hazard	2	Maintain road side SFAZs	LGA		RFS	[1617]	[1718]	[1819]	[1920]	[2021]	[2122]
				Reduction	265	Undertake burning within SFAZ as required	Private		RFS	[1617]	[1718]	[1819]	[1920]	[2021]	[2122]
					269	Undertake Mosiac Burning within LMZ	OEH			[1617]	[1718]	[1819]	[1920]	[2021]	[2122]
				Ignition Management	291	Undertake patrols during BFDP as required	OEH			[1617]	[1718]	[1819]	[1920]	[2021]	[2122]
				Community Education	135	Undertake targeted community engagemant activity	RFS			[1617]	[1718]	[1819]	[1920]	[2021]	[2122]
	50 5	Springside Rural	Human Settlement		266	Deliver Gumtree meetings / workshops	RFS				[1718]		[1920]	[2021]	
	5	Rurai	Settlement	Hazard Reduction	1	Undertake mosaic burning within LMZ	RFS		LGA;OEH; Private;R MS;DPI;F CNSW;Ot her	[1617]	[1718]	[1819]	[1920]	[2021]	[2122]
					2	Maintain road side SFAZs	LGA		RFS	[1617]	[1718]	[1819]	[1920]	[2021]	[2122]
					60	Deliver Gum Tree Meetings/Worksho ps	RFS			[1617]		[1819]		[2021]	
	50 6	Yeoval Isolated	Human Settlement —	Community Education	135	Undertake targeted community engagemant activity	RFS			[1617]	[1718]	[1819]	[1920]	[2021]	[2122]
	б	Rural		Hazard Reduction	1	Undertake mosaic burning within LMZ	RFS		LGA;OEH; Private;R MS;DPI;F CNSW;Ot her	[1617]	[1718]	[1819]	[1920]	[2021]	[2122]
					2	Maintain road side SFAZs	LGA		RFS	[1617]	[1718]	[1819]	[1920]	[2021]	[2122]

Priority (Risk Rating)	ID	Asset Name	Class	Strategy	Treat ment ID	Action Description	Responsible Agencies	Other RA	Support Agencies			Yea	ır		
					270	Undertake Mosiac Burning within LMZ	TI CL			[1617]	[1718]	[1819]	[1920]	[2021]	[2122]
				Community Education	135	Undertake targeted community engagemant activity	RFS			[1617]	[1718]	[1819]	[1920]	[2021]	[2122]
		Qualat			279	Deliver Gumtree meetings/worksho ps	RFS				[1718]		[1920]		[2122]
	50 7	Cudal Isolated Rural	Human Settlement	Hazard	1	Undertake mosaic burning within LMZ	RFS		LGA;OEH; Private;R MS;DPI;F CNSW;Ot her	[1617]	[1718]	[1819]	[1920]	[2021]	[2122]
				Reduction	2	Maintain road side SFAZs	LGA		RFS	[1617]	[1718]	[1819]	[1920]	[2021]	[2122]
					270	Undertake Mosiac Burning within LMZ	TI CL			[1617]	[1718]	[1819]	[1920]	[2021]	[2122]
				Community Education	135	Undertake targeted community engagemant activity	RFS			[1617]	[1718]	[1819]	[1920]	[2021]	[2122]
		Wattamond			276	Deliver Gumtree meetings/worksho ps	RFS			[1617]		[1819]	[1920]		
	51 1	ara Isolated Rural	Human Settlement	Hazard	1	Undertake mosaic burning within LMZ	RFS		LGA;OEH; Private;R MS;DPI;F CNSW;Ot her	[1617]	[1718]	[1819]	[1920]	[2021]	[2122]
				Reduction	2	Maintain road side SFAZs	LGA		RFS	[1617]	[1718]	[1819]	[1920]	[2021]	[2122]
					270	Undertake Mosiac Burning within LMZ	TI CL			[1617]	[1718]	[1819]	[1920]	[2021]	[2122]
		Wyangolo			60	Deliver Gum Tree Meetings/Worksho ps	RFS			[1617]		[1819]		[2021]	
	51 9	Wyangala Isolated Rural	Human Settlement	Community Education	135	Undertake targeted community engagemant activity	RFS			[1617]	[1718]	[1819]	[1920]	[2021]	[2122]

Priority (Risk Rating)	ID	Asset Name	Class	Strategy	Treat ment ID	Action Description	Responsible Agencies	Other RA	Support Agencies			Yea	ır		
				Hazard	1	Undertake mosaic burning within LMZ	RFS		LGA;OEH; Private;R MS;DPI;F CNSW;Ot her	[1617]	[1718]	[1819]	[1920]	[2021]	[2122]
				Reduction	2	Maintain road side SFAZs	LGA		RFS	[1617]	[1718]	[1819]	[1920]	[2021]	[2122]
					284	Undertake Mosiac Burning within LMZ	Other	Wyan gala State Trust		[1617]	[1718]	[1819]	[1920]	[2021]	[2122]
				Preparedness	285	Inspect and Maintain Strategic Fire Trails	Other	Wyan gala State Trust		[1617]	[1718]	[1819]	[1920]	[2021]	[2122]
					60	Deliver Gum Tree Meetings/Worksho ps	RFS			[1617]		[1819]		[2021]	
				Community Education	135	Undertake targeted community engagemant activity	RFS			[1617]	[1718]	[1819]	[1920]	[2021]	[2122]
	52 3	Towac Isolated Rural	Human Settlement	Hazard	1	Undertake mosaic burning within LMZ	RFS		LGA;OEH; Private;R MS;DPI;F CNSW;Ot her	[1617]	[1718]	[1819]	[1920]	[2021]	[2122]
				Reduction	2	Maintain road side SFAZs	LGA		RFS	[1617]	[1718]	[1819]	[1920]	[2021]	[2122]
					70	Maintain Rail Corridor	Other	John Hollan d Group		[1617]	[1718]	[1819]	[1920]	[2021]	[2122]
	38 1	Gas Pipeline Pumping Station	Economic	Hazard Reduction	237	Conduct Mowing, Slashing, Trittering	Other	AGL		[1617]	[1718]	[1819]	[1920]	[2021]	[2122]
3C (High)	38 2	West Orange Telstra Communic ations Site	Economic	Hazard Reduction	238	Conduct Mowing, Slashing, Trittering	Other	Telstra		[1617]	[1718]	[1819]	[1920]	[2021]	[2122]
	38 3	Neslee Factory	Economic	Hazard Reduction	125	Undertake maintenance program around buildings	Private			[1617]	[1718]	[1819]	[1920]	[2021]	[2122]

Priority (Risk Rating)	ID	Asset Name	Class	Strategy	Treat ment ID	Action Description	Responsible Agencies	Other RA	Support Agencies			Yea	ar		
	38 5	Baldry NSP	Human Settlement	Hazard Reduction	236	Maintain fuels as per NSW RFS Guidelines (NSPs)	RFS			[1617]	[1718]	[1819]	[1920]	[2021]	[2122]
					60	Deliver Gum Tree Meetings/Worksho ps	RFS			[1617]		[1819]		[2021]	
3D (High)				Community Education	135	Undertake targeted community engagemant activity	RFS			[1617]	[1718]	[1819]	[1920]	[2021]	[2122]
	51 7	OMR Rural	Human Settlement	Hazard	1	Undertake mosaic burning within LMZ	RFS		LGA;OEH; Private;R MS;DPI;F CNSW;Ot her	[1617]	[1718]	[1819]	[1920]	[2021]	[2122]
				Reduction	2	Maintain road side SFAZs	LGA		RFS	[1617]	[1718]	[1819]	[1920]	[2021]	[2122]
					270	Undertake Mosiac Burning within LMZ	TI CL			[1617]	[1718]	[1819]	[1920]	[2021]	[2122]
	0	Ophir	Feenemie	Ignition	253	Manage camp fires	OEH		RFS	[1617]	[1718]	[1819]	[1920]	[2021]	[2122]
	0	Reserve	Economic	Management	287	Activate no burn plan	Other	Trusts		[1617]	[1718]	[1819]	[1920]	[2021]	[2122]
				Community Education	135	Undertake targeted community engagemant activity	RFS			[1617]	[1718]	[1819]	[1920]	[2021]	[2122]
4	45	Tallwood Isolated	Human		266	Deliver Gumtree meetings / workshops	RFS				[1718]		[1920]	[2021]	
4 (Medium)		Rural	Settlement	Hazard Reduction	1	Undertake mosaic burning within LMZ	RFS		LGA;OEH; Private;R MS;DPI;F CNSW;Ot her	[1617]	[1718]	[1819]	[1920]	[2021]	[2122]
					2	Maintain road side SFAZs	LGA		RFS	[1617]	[1718]	[1819]	[1920]	[2021]	[2122]
		Lyndhurst		Community Education	275	Carry out school visits	RFS				[1718]				[2122]
	55	Public School	Human Settlement	Hazard Reduction	104	Maintain APZ around buildings	Other	Dept of Educa tion		[1617]	[1718]	[1819]	[1920]	[2021]	[2122]

Priority (Risk Rating)	ID	Asset Name	Class	Strategy	Treat ment ID	Action Description	Responsible Agencies	Other RA	Support Agencies			Yea	ır		
				Property Planning	292	Develop & maintain emergency plan Dept Educ/Health	Other	Dept of Educa tion & Health		[1617]	[1718]	[1819]	[1920]	[2021]	[2122]
				Community Education	135	Undertake targeted community engagemant activity	RFS			[1617]	[1718]	[1819]	[1920]	[2021]	[2122]
	11	Morongla Creek	Human		276	Deliver Gumtree meetings/worksho ps	RFS			[1617]		[1819]	[1920]		
	5	Rural	Settlement	Hazard Reduction	1	Undertake mosaic burning within LMZ	RFS		LGA;OEH; Private;R MS;DPI;F CNSW;Ot her	[1617]	[1718]	[1819]	[1920]	[2021]	[2122]
					2	Maintain road side SFAZs	LGA		RFS	[1617]	[1718]	[1819]	[1920]	[2021]	[2122]
				Community Education	135	Undertake targeted community engagemant activity	RFS			[1617]	[1718]	[1819]	[1920]	[2021]	[2122]
	11	Nargong	Human		276	Deliver Gumtree meetings/worksho ps	RFS			[1617]		[1819]	[1920]		
	8	Rural	Settlement	Hazard Reduction	1	Undertake mosaic burning within LMZ	RFS		LGA;OEH; Private;R MS;DPI;F CNSW;Ot her	[1617]	[1718]	[1819]	[1920]	[2021]	[2122]
					2	Maintain road side SFAZs	LGA		RFS	[1617]	[1718]	[1819]	[1920]	[2021]	[2122]
				Community Education	135	Undertake targeted community engagemant activity	RFS			[1617]	[1718]	[1819]	[1920]	[2021]	[2122]
	12 1	Kings Plains Rural	Human Settlement		276	Deliver Gumtree meetings/worksho ps	RFS			[1617]		[1819]	[1920]		
				Hazard Reduction	1	Undertake mosaic burning within LMZ	RFS		LGA;OEH; Private;R MS;DPI;F CNSW;Ot her	[1617]	[1718]	[1819]	[1920]	[2021]	[2122]

Priority (Risk Rating)	ID	Asset Name	Class	Strategy	Treat ment ID	Action Description	Responsible Agencies	Other RA	Support Agencies			Yea	ır		
					2	Maintain road side SFAZs	LGA		RFS	[1617]	[1718]	[1819]	[1920]	[2021]	[2122]
					270	Undertake Mosiac Burning within LMZ	TI CL			[1617]	[1718]	[1819]	[1920]	[2021]	[2122]
				Community Education	135	Undertake targeted community engagemant activity	RFS			[1617]	[1718]	[1819]	[1920]	[2021]	[2122]
					276	Deliver Gumtree meetings/worksho ps	RFS			[1617]		[1819]	[1920]		
		Boomey Rural	Human Settlement	Langed	1	Undertake mosaic burning within LMZ	RFS		LGA;OEH; Private;R MS;DPI;F CNSW;Ot her	[1617]	[1718]	[1819]	[1920]	[2021]	[2122]
				Hazard Reduction	2	Maintain road side SFAZs	LGA		RFS	[1617]	[1718]	[1819]	[1920]	[2021]	[2122]
					70	Maintain Rail Corridor	Other	John Hollan d Group		[1617]	[1718]	[1819]	[1920]	[2021]	[2122]
					60	Deliver Gum Tree Meetings/Worksho ps	RFS			[1617]		[1819]		[2021]	
				Community Education	135	Undertake targeted community engagemant activity	RFS			[1617]	[1718]	[1819]	[1920]	[2021]	[2122]
		March Rural	Human Settlement		1	Undertake mosaic burning within LMZ	RFS		LGA;OEH; Private;R MS;DPI;F CNSW;Ot her	[1617]	[1718]	[1819]	[1920]	[2021]	[2122]
				Hazard	2	Maintain road side SFAZs	LGA		RFS	[1617]	[1718]	[1819]	[1920]	[2021]	[2122]
				Reduction	70	Maintain Rail Corridor	Other	John Hollan d Group		[1617]	[1718]	[1819]	[1920]	[2021]	[2122]
					260	Undertake burning within SFAZ as required	OEH			[1617]	[1718]	[1819]	[1920]	[2021]	[2122]

Priority (Risk Rating)	ID	Asset Name	Class	Strategy	Treat ment ID	Action Description	Responsible Agencies	Other RA	Support Agencies			Yea	ır		
					269	Undertake Mosiac Burning within LMZ	OEH			[1617]	[1718]	[1819]	[1920]	[2021]	[2122]
					261	Activate no burn plan	OEH			[1617]	[1718]	[1819]	[1920]	[2021]	[2122]
				Ignition Management	290	Restrict access during BFDP as required	OEH			[1617]	[1718]	[1819]	[1920]	[2021]	[2122]
					291	Undertake patrols during BFDP as required	OEH			[1617]	[1718]	[1819]	[1920]	[2021]	[2122]
				Community Education	135	Undertake targeted community engagemant activity	RFS			[1617]	[1718]	[1819]	[1920]	[2021]	[2122]
					276	Deliver Gumtree meetings/worksho ps	RFS			[1617]		[1819]	[1920]		
	13	Koorawath	Human	Hazard	1	Undertake mosaic burning within LMZ	RFS		LGA;OEH; Private;R MS;DPI;F CNSW;Ot her	[1617]	[1718]	[1819]	[1920]	[2021]	[2122]
	0	a Rural	Settlement	Reduction	2	Maintain road side SFAZs	LGA		RFS	[1617]	[1718]	[1819]	[1920]	[2021]	[2122]
					269	Undertake Mosiac Burning within LMZ	OEH			[1617]	[1718]	[1819]	[1920]	[2021]	[2122]
					261	Activate no burn plan	OEH			[1617]	[1718]	[1819]	[1920]	[2021]	[2122]
				Ignition Management	290	Restrict access during BFDP as required	OEH			[1617]	[1718]	[1819]	[1920]	[2021]	[2122]
			Human Settlement Education		291	Undertake patrols during BFDP as required	OEH			[1617]	[1718]	[1819]	[1920]	[2021]	[2122]
	13 1	Back Creek Rural		135	Undertake targeted community engagemant activity	RFS			[1617]	[1718]	[1819]	[1920]	[2021]	[2122]	
				Community Education	276	Deliver Gumtree meetings/worksho ps	RFS			[1617]		[1819]	[1920]		

Priority (Risk Rating)	ID	Asset Name	Class	Strategy	Treat ment ID	Action Description	Responsible Agencies	Other RA	Support Agencies			Yea	ar		
				Hazard Reduction	1	Undertake mosaic burning within LMZ	RFS		LGA;OEH; Private;R MS;DPI;F CNSW;Ot her	[1617]	[1718]	[1819]	[1920]	[2021]	[2122]
					2	Maintain road side SFAZs	LGA		RFS	[1617]	[1718]	[1819]	[1920]	[2021]	[2122]
				Preparedness	264	Inspect and Maintain Strategic Fire Trails	RFS			[1617]	[1718]	[1819]	[1920]	[2021]	[2122]
				Community Education	135	Undertake targeted community engagemant activity	RFS			[1617]	[1718]	[1819]	[1920]	[2021]	[2122]
					279	Deliver Gumtree meetings/worksho ps	RFS				[1718]		[1920]		[2122]
	13 2	Trajere	Human Settlement	Hazard	1	Undertake mosaic burning within LMZ	RFS		LGA;OEH; Private;R MS;DPI;F CNSW;Ot her	[1617]	[1718]	[1819]	[1920]	[2021]	[2122]
				Reduction	2	Maintain road side SFAZs	LGA		RFS	[1617]	[1718]	[1819]	[1920]	[2021]	[2122]
					270	Undertake Mosiac Burning within LMZ	TI CL			[1617]	[1718]	[1819]	[1920]	[2021]	[2122]
				Community Education	135	Undertake targeted community engagemant activity	RFS			[1617]	[1718]	[1819]	[1920]	[2021]	[2122]
					276	Deliver Gumtree meetings/worksho ps	RFS			[1617]		[1819]	[1920]		
	13 4	Garra Rural	Human Settlement	Hazard	1	Undertake mosaic burning within LMZ	RFS		LGA;OEH; Private;R MS;DPI;F CNSW;Ot her	[1617]	[1718]	[1819]	[1920]	[2021]	[2122]
				Reduction	2	Maintain road side SFAZs	LGA		RFS	[1617]	[1718]	[1819]	[1920]	[2021]	[2122]
					70	Maintain Rail Corridor	Other	John Hollan d Group		[1617]	[1718]	[1819]	[1920]	[2021]	[2122]

Priority (Risk Rating)	ID	Asset Name	Class	Strategy	Treat ment ID	Action Description	Responsible Agencies	Other RA	Support Agencies			Yea	ır		
					269	Undertake Mosiac Burning within LMZ	OEH			[1617]	[1718]	[1819]	[1920]	[2021]	[2122]
				Ignition	261	Activate no burn plan	OEH			[1617]	[1718]	[1819]	[1920]	[2021]	[2122]
				Management	291	Undertake patrols during BFDP as required	OEH			[1617]	[1718]	[1819]	[1920]	[2021]	[2122]
				Preparedness	264	Inspect and Maintain Strategic Fire Trails	RFS			[1617]	[1718]	[1819]	[1920]	[2021]	[2122]
				Property Planning	292	Develop & maintain emergency plan Dept Educ/Health	Other	Dept of Educa tion & Health		[1617]	[1718]	[1819]	[1920]	[2021]	[2122]
				Community Education	135	Undertake targeted community engagemant activity	RFS			[1617]	[1718]	[1819]	[1920]	[2021]	[2122]
					279	Deliver Gumtree meetings/worksho ps	RFS				[1718]		[1920]		[2122]
	37 6	Gamboola Rural	Human Settlement	Hazard	1	Undertake mosaic burning within LMZ	RFS		LGA;OEH; Private;R MS;DPI;F CNSW;Ot her	[1617]	[1718]	[1819]	[1920]	[2021]	[2122]
				Reduction	2	Maintain road side SFAZs	LGA		RFS	[1617]	[1718]	[1819]	[1920]	[2021]	[2122]
					70	Maintain Rail Corridor	Other	John Hollan d Group		[1617]	[1718]	[1819]	[1920]	[2021]	[2122]
				Preparedness	264	Inspect and Maintain Strategic Fire Trails	RFS			[1617]	[1718]	[1819]	[1920]	[2021]	[2122]
	38 4	Nyrang Creek Rural	Human Settlement	Community Education	135	Undertake targeted community engagemant activity	RFS			[1617]	[1718]	[1819]	[1920]	[2021]	[2122]
		Nuldi			266	Deliver Gumtree meetings / workshops	RFS				[1718]		[1920]	[2021]	

Priority (Risk Rating)	ID	Asset Name	Class	Strategy	Treat ment ID	Action Description	Responsible Agencies	Other RA	Support Agencies			Yea	ar		
				Hazard	1	Undertake mosaic burning within LMZ	RFS		LGA;OEH; Private;R MS;DPI;F CNSW;Ot her	[1617]	[1718]	[1819]	[1920]	[2021]	[2122]
				Reduction	2	Maintain road side SFAZs	LGA		RFS	[1617]	[1718]	[1819]	[1920]	[2021]	[2122]
					270	Undertake Mosiac Burning within LMZ	TI CL			[1617]	[1718]	[1819]	[1920]	[2021]	[2122]
				Community Education	135	Undertake targeted community engagemant activity	RFS			[1617]	[1718]	[1819]	[1920]	[2021]	[2122]
	38	Walli	Human		276	Deliver Gumtree meetings/worksho ps	RFS			[1617]		[1819]	[1920]		
	6	Islands	Settlement	Hazard Reduction	1	Undertake mosaic burning within LMZ	RFS		LGA;OEH; Private;R MS;DPI;F CNSW;Ot her	[1617]	[1718]	[1819]	[1920]	[2021]	[2122]
					2	Maintain road side SFAZs	LGA		RFS	[1617]	[1718]	[1819]	[1920]	[2021]	[2122]
				Community Education	135	Undertake targeted community engagemant activity	RFS			[1617]	[1718]	[1819]	[1920]	[2021]	[2122]
					279	Deliver Gumtree meetings/worksho ps	RFS				[1718]		[1920]		[2122]
	38 7	Bowen Park	Human Settlement	Hazard Reduction	1	Undertake mosaic burning within LMZ	RFS		LGA;OEH; Private;R MS;DPI;F CNSW;Ot her	[1617]	[1718]	[1819]	[1920]	[2021]	[2122]
					2	Maintain road side SFAZs	LGA		RFS	[1617]	[1718]	[1819]	[1920]	[2021]	[2122]
				Preparedness	264	Inspect and Maintain Strategic Fire Trails	RFS			[1617]	[1718]	[1819]	[1920]	[2021]	[2122]
	38 8	Borenore	Human Settlement	Community Education	60	Deliver Gum Tree Meetings/Worksho ps	RFS			[1617]		[1819]		[2021]	

Priority (Risk Rating)	ID	Asset Name	Class	Strategy	Treat ment ID	Action Description	Responsible Agencies	Other RA	Support Agencies			Yea	ır		
					135	Undertake targeted community engagemant activity	RFS			[1617]	[1718]	[1819]	[1920]	[2021]	[2122]
					1	Undertake mosaic burning within LMZ	RFS		LGA;OEH; Private;R MS;DPI;F CNSW;Ot her	[1617]	[1718]	[1819]	[1920]	[2021]	[2122]
					2	Maintain road side SFAZs	LGA		RFS	[1617]	[1718]	[1819]	[1920]	[2021]	[2122]
				Hazard Reduction	70	Maintain Rail Corridor	Other	John Hollan d Group		[1617]	[1718]	[1819]	[1920]	[2021]	[2122]
					269	Undertake Mosiac Burning within LMZ	OEH			[1617]	[1718]	[1819]	[1920]	[2021]	[2122]
					270	Undertake Mosiac Burning within LMZ	TI CL			[1617]	[1718]	[1819]	[1920]	[2021]	[2122]
					261	Activate no burn plan	OEH			[1617]	[1718]	[1819]	[1920]	[2021]	[2122]
				Ignition Management	290	Restrict access during BFDP as required	OEH			[1617]	[1718]	[1819]	[1920]	[2021]	[2122]
					291	Undertake patrols during BFDP as required	OEH			[1617]	[1718]	[1819]	[1920]	[2021]	[2122]
				Preparedness	272	Inspect and Maintain Strategic Fire Trails	OEH			[1617]	[1718]	[1819]	[1920]	[2021]	[2122]
				Community Education	135	Undertake targeted community engagemant activity	RFS			[1617]	[1718]	[1819]	[1920]	[2021]	[2122]
	38	Cheesema	Human		279	Deliver Gumtree meetings/worksho ps	RFS				[1718]		[1920]		[2122]
	9	ns Creek	Settlement	Hazard Reduction	1	Undertake mosaic burning within LMZ	RFS		LGA;OEH; Private;R MS;DPI;F CNSW;Ot her	[1617]	[1718]	[1819]	[1920]	[2021]	[2122]
					2	Maintain road side SFAZs	LGA		RFS	[1617]	[1718]	[1819]	[1920]	[2021]	[2122]

Priority (Risk Rating)	ID	Asset Name	Class	Strategy	Treat ment ID	Action Description	Responsible Agencies	Other RA	Support Agencies			Yea	ır		
					270	Undertake Mosiac Burning within LMZ	TI CL			[1617]	[1718]	[1819]	[1920]	[2021]	[2122]
				Community Education	135	Undertake targeted community engagemant activity	RFS			[1617]	[1718]	[1819]	[1920]	[2021]	[2122]
	39	Neila	Human		276	Deliver Gumtree meetings/worksho ps	RFS			[1617]		[1819]	[1920]		
	0		Settlement	Hazard Reduction	1	Undertake mosaic burning within LMZ	RFS		LGA;OEH; Private;R MS;DPI;F CNSW;Ot her	[1617]	[1718]	[1819]	[1920]	[2021]	[2122]
					2	Maintain road side SFAZs	LGA		RFS	[1617]	[1718]	[1819]	[1920]	[2021]	[2122]
				Community Education	135	Undertake targeted community engagemant activity	RFS			[1617]	[1718]	[1819]	[1920]	[2021]	[2122]
	39 1	Torrington - Isolated	Human		279	Deliver Gumtree meetings/worksho ps	RFS				[1718]		[1920]		[2122]
		Rural	Settlement	Hazard Reduction	1	Undertake mosaic burning within LMZ	RFS		LGA;OEH; Private;R MS;DPI;F CNSW;Ot her	[1617]	[1718]	[1819]	[1920]	[2021]	[2122]
					2	Maintain road side SFAZs	LGA		RFS	[1617]	[1718]	[1819]	[1920]	[2021]	[2122]
				Community Education	135	Undertake targeted community engagemant activity	RFS			[1617]	[1718]	[1819]	[1920]	[2021]	[2122]
		Warwick/Gl	Human		279	Deliver Gumtree meetings/worksho ps	RFS				[1718]		[1920]		[2122]
		enlogan	Settlement	Hazard Reduction	1	Undertake mosaic burning within LMZ	RFS		LGA;OEH; Private;R MS;DPI;F CNSW;Ot her	[1617]	[1718]	[1819]	[1920]	[2021]	[2122]
					2	Maintain road side SFAZs	LGA		RFS	[1617]	[1718]	[1819]	[1920]	[2021]	[2122]

Priority (Risk Rating)	ID	Asset Name	Class	Strategy	Treat ment ID	Action Description	Responsible Agencies	Other RA	Support Agencies			Yea	ır		
				Community Education	135	Undertake targeted community engagemant activity	RFS			[1617]	[1718]	[1819]	[1920]	[2021]	[2122]
	39	Rivers	Human		279	Deliver Gumtree meetings/worksho ps	RFS				[1718]		[1920]		[2122]
	3		Settlement	Hazard Reduction	1	Undertake mosaic burning within LMZ	RFS		LGA;OEH; Private;R MS;DPI;F CNSW;Ot her	[1617]	[1718]	[1819]	[1920]	[2021]	[2122]
					2	Maintain road side SFAZs	LGA		RFS	[1617]	[1718]	[1819]	[1920]	[2021]	[2122]
				Community Education	135	Undertake targeted community engagemant activity	RFS			[1617]	[1718]	[1819]	[1920]	[2021]	[2122]
	39 4	Lockwood	Human		266	Deliver Gumtree meetings / workshops	RFS				[1718]		[1920]	[2021]	
			Settlement	Hazard Reduction	1	Undertake mosaic burning within LMZ	RFS		LGA;OEH; Private;R MS;DPI;F CNSW;Ot her	[1617]	[1718]	[1819]	[1920]	[2021]	[2122]
					2	Maintain road side SFAZs	LGA		RFS	[1617]	[1718]	[1819]	[1920]	[2021]	[2122]
	39 5			Community Education	135	Undertake targeted community engagemant activity	RFS			[1617]	[1718]	[1819]	[1920]	[2021]	[2122]
		Gregra	Human		279	Deliver Gumtree meetings/worksho ps	RFS				[1718]		[1920]		[2122]
		U -	Settlement	Hazard Reduction	1	Undertake mosaic burning within LMZ	RFS		LGA;OEH; Private;R MS;DPI;F CNSW;Ot her	[1617]	[1718]	[1819]	[1920]	[2021]	[2122]
					2	Maintain road side SFAZs	LGA		RFS	[1617]	[1718]	[1819]	[1920]	[2021]	[2122]

Priority (Risk Rating)	ID	Asset Name	Class	Strategy	Treat ment ID	Action Description	Responsible Agencies	Other RA	Support Agencies			Yea	ır		
	39 6	Moody's Wines	Economic	Hazard Reduction	125	Undertake maintenance program around buildings	Private			[1617]	[1718]	[1819]	[1920]	[2021]	[2122]
	39 7	Orange Mountain Wines	Economic	Hazard Reduction	125	Undertake maintenance program around buildings	Private			[1617]	[1718]	[1819]	[1920]	[2021]	[2122]
	39 8	Belview Hill Communic ations	Economic	Hazard Reduction	29	Implement Communications site APZ program	RFS			[1617]	[1718]	[1819]	[1920]	[2021]	[2122]
		Orongo		Community Education	128	Carry out school visits	FRNSW			[1617]	[1718]	[1819]	[1920]	[2021]	[2122]
	39 9	Orange Christian School	Human Settlement	Hazard Reduction	104	Maintain APZ around buildings	Other	Dept of Educa tion		[1617]	[1718]	[1819]	[1920]	[2021]	[2122]
	40 1	Eugowra Memorial	Human Settlement	Hazard Reduction	6	Maintain APZ around building	Other	Depart ment of Health	RFS	[1617]	[1718]	[1819]	[1920]	[2021]	[2122]
	1	Hospital	Settlement	Ignition Management	11	Dept Health fire management plan to be followed	Other	Dept of Health	RFS	[1617]	[1718]	[1819]	[1920]	[2021]	[2122]
	40 2	Keronga Park Cottage	Human Settlement	Hazard Reduction	48	Maintain APZ around buildings	Private			[1617]	[1718]	[1819]	[1920]	[2021]	[2122]
	40 3	Ophir Gold B & B	Human Settlement	Hazard Reduction	48	Maintain APZ around buildings	Private			[1617]	[1718]	[1819]	[1920]	[2021]	[2122]
	40 4	Duck Pond B & B	Human Settlement	Hazard Reduction	48	Maintain APZ around buildings	Private			[1617]	[1718]	[1819]	[1920]	[2021]	[2122]
	40 5	Cowra Prisoner of War Camp	Economic	Hazard Reduction	251	Conduct Mowing, Slashing , Trittering	LGA			[1617]	[1718]	[1819]	[1920]	[2021]	[2122]
	40 7	Uralba Retirement Village	Human Settlement	Hazard Reduction	48	Maintain APZ around buildings	Private			[1617]	[1718]	[1819]	[1920]	[2021]	[2122]
	40 9	General Store (Former) & Residence	Cultural Heritage	Hazard Reduction	117	Conduct APZ Maintenance	Private			[1617]	[1718]	[1819]	[1920]	[2021]	[2122]
	41 0	Forest Reefs Tavern	Cultural Heritage	Hazard Reduction	117	Conduct APZ Maintenance	Private			[1617]	[1718]	[1819]	[1920]	[2021]	[2122]

Priority (Risk Rating)	ID	Asset Name	Class	Strategy	Treat ment ID	Action Description	Responsible Agencies	Other RA	Support Agencies			Yea	ır		
	41	Philotheca	Environme	Hazard Reduction	256	No slashing, trittering or tree removal	OEH		TI CL;LGA;Pr ivate;RFS; FCNSW;O ther	[1617]	[1718]	[1819]	[1920]	[2021]	[2122]
	1	ericifolia	ntal	Ignition Management	255	No fire more than once every 7 years	OEH		TI CL;LGA;Pr ivate;RFS; FCNSW;O ther	[1617]	[1718]	[1819]	[1920]	[2021]	[2122]
	41 2	Copper Hill Mine	Economic	Hazard Reduction	254	Mine Fire Management Plan	Private			[1617]	[1718]	[1819]	[1920]	[2021]	[2122]
	41 4	Homestead	Cultural Heritage	Hazard Reduction	117	Conduct APZ Maintenance	Private			[1617]	[1718]	[1819]	[1920]	[2021]	[2122]
	41 5	"Failford" Homestead	Cultural Heritage	Hazard Reduction	117	Conduct APZ Maintenance	Private			[1617]	[1718]	[1819]	[1920]	[2021]	[2122]
	41 8	"Luxultan" Dwelling	Cultural Heritage	Hazard Reduction	117	Conduct APZ Maintenance	Private			[1617]	[1718]	[1819]	[1920]	[2021]	[2122]
	41 9	"Colveath" Homestead & Buildings	Cultural Heritage	Hazard Reduction	117	Conduct APZ Maintenance	Private			[1617]	[1718]	[1819]	[1920]	[2021]	[2122]
	42 0	"Girraween " Dwelling	Cultural Heritage	Hazard Reduction	117	Conduct APZ Maintenance	Private			[1617]	[1718]	[1819]	[1920]	[2021]	[2122]
	42 1	"Glengarra " Homestead	Cultural Heritage	Hazard Reduction	117	Conduct APZ Maintenance	Private			[1617]	[1718]	[1819]	[1920]	[2021]	[2122]
	42 2	Brick Barn & Shed	Cultural Heritage	Hazard Reduction	117	Conduct APZ Maintenance	Private			[1617]	[1718]	[1819]	[1920]	[2021]	[2122]
	42 3	Cadia Valley Mines	Economic	Hazard Reduction	257	Mine Fire Management Plan	Private			[1617]	[1718]	[1819]	[1920]	[2021]	[2122]
	42 4	Barry NSP	Human Settlement	Hazard Reduction	236	Maintain fuels as per NSW RFS Guidelines (NSPs)	RFS			[1617]	[1718]	[1819]	[1920]	[2021]	[2122]
	42 5	Manduram a NSP	Human Settlement	Hazard Reduction	236	Maintain fuels as per NSW RFS Guidelines (NSPs)	RFS			[1617]	[1718]	[1819]	[1920]	[2021]	[2122]
	42 6	Billimari Hall NSP	Human Settlement	Hazard Reduction	236	Maintain fuels as per NSW RFS Guidelines (NSPs)	RFS			[1617]	[1718]	[1819]	[1920]	[2021]	[2122]
	49 8	Billimari Isolated Rural	Human Settlement	Community Education	135	Undertake targeted community engagemant activity	RFS			[1617]	[1718]	[1819]	[1920]	[2021]	[2122]
					279	Deliver Gumtree meetings/worksho ps	RFS				[1718]		[1920]		[2122]

Priority (Risk Rating)	ID	Asset Name	Class	Strategy	Treat ment ID	Action Description	Responsible Agencies	Other RA	Support Agencies			Yea	ar		
				Hazard Reduction	1	Undertake mosaic burning within LMZ	RFS		LGA;OEH; Private;R MS;DPI;F CNSW;Ot her	[1617]	[1718]	[1819]	[1920]	[2021]	[2122]
					2	Maintain road side SFAZs	LGA		RFS	[1617]	[1718]	[1819]	[1920]	[2021]	[2122]
				Community Education	135	Undertake targeted community engagemant activity	RFS			[1617]	[1718]	[1819]	[1920]	[2021]	[2122]
	50	Lyndhurst Isolated	Human		266	Deliver Gumtree meetings / workshops	RFS				[1718]		[1920]	[2021]	
	0	Rural	Settlement	Hazard Reduction	1	Undertake mosaic burning within LMZ	RFS		LGA;OEH; Private;R MS;DPI;F CNSW;Ot her	[1617]	[1718]	[1819]	[1920]	[2021]	[2122]
					2	Maintain road side SFAZs	LGA		RFS	[1617]	[1718]	[1819]	[1920]	[2021]	[2122]
				Community Education	135	Undertake targeted community engagemant activity	RFS			[1617]	[1718]	[1819]	[1920]	[2021]	[2122]
	50	Carcoar Isolated	Human		266	Deliver Gumtree meetings / workshops	RFS				[1718]		[1920]	[2021]	
	50 2	Rural	Settlement	Hazard Reduction	1	Undertake mosaic burning within LMZ	RFS		LGA;OEH; Private;R MS;DPI;F CNSW;Ot her	[1617]	[1718]	[1819]	[1920]	[2021]	[2122]
					2	Maintain road side SFAZs	LGA		RFS	[1617]	[1718]	[1819]	[1920]	[2021]	[2122]
		Caslaans			60	Deliver Gum Tree Meetings/Worksho ps	RFS			[1617]		[1819]		[2021]	
	51 0	Gooloogon g Rural Remote	Human Settlement	Community Education	135	Undertake targeted community engagemant activity	RFS			[1617]	[1718]	[1819]	[1920]	[2021]	[2122]

Priority (Risk Rating)	ID	Asset Name	Class	Strategy	Treat ment ID	Action Description	Responsible Agencies	Other RA	Support Agencies			Yea	ar		
				Hazard Reduction	1	Undertake mosaic burning within LMZ	RFS		LGA;OEH; Private;R MS;DPI;F CNSW;Ot her	[1617]	[1718]	[1819]	[1920]	[2021]	[2122]
					2	Maintain road side SFAZs	LGA		RFS	[1617]	[1718]	[1819]	[1920]	[2021]	[2122]
					60	Deliver Gum Tree Meetings/Worksho ps	RFS			[1617]		[1819]		[2021]	
	51	Darbys Falls	Human	Community Education	135	Undertake targeted community engagemant activity	RFS			[1617]	[1718]	[1819]	[1920]	[2021]	[2122]
	2	Isolated Rural	Settlement	Hazard Reduction	1	Undertake mosaic burning within LMZ	RFS		LGA;OEH; Private;R MS;DPI;F CNSW;Ot her	[1617]	[1718]	[1819]	[1920]	[2021]	[2122]
					2	Maintain road side SFAZs	LGA		RFS	[1617]	[1718]	[1819]	[1920]	[2021]	[2122]
				Community Education	135	Undertake targeted community engagemant activity	RFS			[1617]	[1718]	[1819]	[1920]	[2021]	[2122]
	51 3	Barry - Hobbys Yards	Human Settlement		266	Deliver Gumtree meetings / workshops	RFS				[1718]		[1920]	[2021]	
	3	Isolated Rural	Settlement	Hazard Reduction	1	Undertake mosaic burning within LMZ	RFS		LGA;OEH; Private;R MS;DPI;F CNSW;Ot her	[1617]	[1718]	[1819]	[1920]	[2021]	[2122]
					2	Maintain road side SFAZs	LGA		RFS	[1617]	[1718]	[1819]	[1920]	[2021]	[2122]
	51 4	Newbridge Isolated Rural	Human Settlement	Community Education	135	Undertake targeted community engagemant activity	RFS			[1617]	[1718]	[1819]	[1920]	[2021]	[2122]
		Nurai			276	Deliver Gumtree meetings/worksho ps	RFS			[1617]		[1819]	[1920]		

Priority (Risk Rating)	ID	Asset Name	Class	Strategy	Treat ment ID	Action Description	Responsible Agencies	Other RA	Support Agencies			Yea	ır		
				Hazard Reduction	1	Undertake mosaic burning within LMZ	RFS		LGA;OEH; Private;R MS;DPI;F CNSW;Ot her	[1617]	[1718]	[1819]	[1920]	[2021]	[2122]
					2	Maintain road side SFAZs	LGA		RFS	[1617]	[1718]	[1819]	[1920]	[2021]	[2122]
				Community Education	135	Undertake targeted community engagemant activity	RFS			[1617]	[1718]	[1819]	[1920]	[2021]	[2122]
	51	Millthorpe Isolated	Human		276	Deliver Gumtree meetings/worksho ps	RFS			[1617]		[1819]	[1920]		
	5	Rural	Settlement	Hazard Reduction	1	Undertake mosaic burning within LMZ	RFS		LGA;OEH; Private;R MS;DPI;F CNSW;Ot her	[1617]	[1718]	[1819]	[1920]	[2021]	[2122]
					2	Maintain road side SFAZs	LGA		RFS	[1617]	[1718]	[1819]	[1920]	[2021]	[2122]
				Community Education	135	Undertake targeted community engagemant activity	RFS			[1617]	[1718]	[1819]	[1920]	[2021]	[2122]
					266	Deliver Gumtree meetings / workshops	RFS				[1718]		[1920]	[2021]	
	51 6	Spring Hill Isolated Rural	Human Settlement	Hazard	1	Undertake mosaic burning within LMZ	RFS		LGA;OEH; Private;R MS;DPI;F CNSW;Ot her	[1617]	[1718]	[1819]	[1920]	[2021]	[2122]
				Reduction	2	Maintain road side SFAZs	LGA		RFS	[1617]	[1718]	[1819]	[1920]	[2021]	[2122]
					270	Undertake Mosiac Burning within LMZ	TI CL			[1617]	[1718]	[1819]	[1920]	[2021]	[2122]
	51 8	Blayney Rural	Human Settlement	Community Education	135	Undertake targeted community engagemant activity	RFS			[1617]	[1718]	[1819]	[1920]	[2021]	[2122]
					276	Deliver Gumtree meetings/worksho ps	RFS			[1617]		[1819]	[1920]		

Priority (Risk Rating)	ID	Asset Name	Class	Strategy	Treat ment ID	Action Description	Responsible Agencies	Other RA	Support Agencies			Yea	ır		
				Langed	1	Undertake mosaic burning within LMZ	RFS		LGA;OEH; Private;R MS;DPI;F CNSW;Ot her	[1617]	[1718]	[1819]	[1920]	[2021]	[2122]
				Hazard Reduction	2	Maintain road side SFAZs	LGA		RFS	[1617]	[1718]	[1819]	[1920]	[2021]	[2122]
					70	Maintain Rail Corridor	Other	John Hollan d Group		[1617]	[1718]	[1819]	[1920]	[2021]	[2122]
				Community Education	135	Undertake targeted community engagemant activity	RFS			[1617]	[1718]	[1819]	[1920]	[2021]	[2122]
		Mandunana			266	Deliver Gumtree meetings / workshops	RFS				[1718]		[1920]	[2021]	
	52 0	Manduram a Isolated Rural	Human Settlement	Hazard	1	Undertake mosaic burning within LMZ	RFS		LGA;OEH; Private;R MS;DPI;F CNSW;Ot her	[1617]	[1718]	[1819]	[1920]	[2021]	[2122]
				Reduction	2	Maintain road side SFAZs	LGA		RFS	[1617]	[1718]	[1819]	[1920]	[2021]	[2122]
					270	Undertake Mosiac Burning within LMZ	TI CL			[1617]	[1718]	[1819]	[1920]	[2021]	[2122]
	42 7	Neslee Factory	Human Settlement	Ignition Management	259	Inspect Annually all fuel levels kept below 50mm	Private			[1617]	[1718]	[1819]	[1920]	[2021]	[2122]
				Community Education	10	Carry out school visits	RFS					[1819]			
NA (Low)	43 0	Millthorpe Public	Human Settlement	Hazard Reduction	104	Maintain APZ around buildings	Other	Dept of Educa tion		[1617]	[1718]	[1819]	[1920]	[2021]	[2122]
	0	School	Settlement	Property Planning	292	Develop & maintain emergency plan Dept Educ/Health	Other	Dept of Educa tion & Health		[1617]	[1718]	[1819]	[1920]	[2021]	[2122]
	43 2	Carcoar Public	Human Settlement	Community Education	105	Conduct school education visit	RFS			[1617]				[2021]	

Priority (Risk Rating)	ID	Asset Name	Class	Strategy	Treat ment ID	Action Description	Responsible Agencies	Other RA	Support Agencies			Yea	ır		
		School		Hazard Reduction	104	Maintain APZ around buildings	Other	Dept of Educa tion		[1617]	[1718]	[1819]	[1920]	[2021]	[2122]
				Property Planning	292	Develop & maintain emergency plan Dept Educ/Health	Other	Dept of Educa tion & Health		[1617]	[1718]	[1819]	[1920]	[2021]	[2122]
				Community Education	275	Carry out school visits	RFS				[1718]				[2122]
	43 3	Woodstock Public	Human Settlement	Hazard Reduction	104	Maintain APZ around buildings	Other	Dept of Educa tion		[1617]	[1718]	[1819]	[1920]	[2021]	[2122]
	5	School	Settiement	Property Planning	292	Develop & maintain emergency plan Dept Educ/Health	Other	Dept of Educa tion & Health		[1617]	[1718]	[1819]	[1920]	[2021]	[2122]
				Community Education	47	Carry out school visits	RFS						[1920]		
	43 5	Cudal Public	Human	Hazard Reduction	104	Maintain APZ around buildings	Other	Dept of Educa tion		[1617]	[1718]	[1819]	[1920]	[2021]	[2122]
	5	School	Settlement	Property Planning	292	Develop & maintain emergency plan Dept Educ/Health	Other	Dept of Educa tion & Health		[1617]	[1718]	[1819]	[1920]	[2021]	[2122]
				Community Education	275	Carry out school visits	RFS				[1718]				[2122]
	43 8	Eugowra Public	Human Settlement	Hazard Reduction	104	Maintain APZ around buildings	Other	Dept of Educa tion		[1617]	[1718]	[1819]	[1920]	[2021]	[2122]
	0	School	Settlement	Property Planning	292	Develop & maintain emergency plan Dept Educ/Health	Other	Dept of Educa tion & Health		[1617]	[1718]	[1819]	[1920]	[2021]	[2122]
		St Josephs		Community Education	275	Carry out school visits	RFS				[1718]				[2122]
	43 9	School Eugowra	Human Settlement	Hazard Reduction	104	Maintain APZ around buildings	Other	Dept of Educa tion		[1617]	[1718]	[1819]	[1920]	[2021]	[2122]

Priority (Risk Rating)	ID	Asset Name	Class	Strategy	Treat ment ID	Action Description	Responsible Agencies	Other RA	Support Agencies	Year									
				Property Planning	292	Develop & maintain emergency plan Dept Educ/Health	Other	Dept of Educa tion & Health		[1617]	[1718]	[1819]	[1920]	[2021]	[2122]				
	44 0	Arancia B & B	Human Settlement	Hazard Reduction	48	Maintain APZ around buildings	Private			[1617]	[1718]	[1819]	[1920]	[2021]	[2122]				
	44 1	Borrodell Vineyard B & B	Human Settlement	Hazard Reduction	48	Maintain APZ around buildings	Private			[1617]	[1718]	[1819]	[1920]	[2021]	[2122]				
	44 2	The Grove B & B	Human Settlement	Hazard Reduction	48	Maintain APZ around buildings	Private			[1617]	[1718]	[1819]	[1920]	[2021]	[2122]				
	44 3	Cadia Valley Mine	Human Settlement	Ignition Management	258	CVO Sub fire management plan to be followed	Private			[1617]	[1718]	[1819]	[1920]	[2021]	[2122]				
	44 5	DPI Research Station	Human Settlement	Hazard Reduction	48	Maintain APZ around buildings	Private			[1617]	[1718]	[1819]	[1920]	[2021]	[2122]				
	44 6	Wangaran g Industries	Human Settlement	Hazard Reduction	48	Maintain APZ around buildings	Private			[1617]	[1718]	[1819]	[1920]	[2021]	[2122]				
				Community Education	10	Carry out school visits	RFS					[1819]							
							Hazard Reduction	104	Maintain APZ around buildings	Other	Dept of Educa tion		[1617]	[1718]	[1819]	[1920]	[2021]	[2122]	
						School Settern	School Selle	School S				Property Planning	292	Develop & maintain emergency plan Dept Educ/Health	Other	Dept of Educa tion & Health		[1617]	[1718]
	44 8	Blayney High NSP	Human Settlement	Hazard Reduction	236	Maintain fuels as per NSW RFS Guidelines (NSPs)	RFS			[1617]	[1718]	[1819]	[1920]	[2021]	[2122]				
	44 9	Blayney NSP Showgroun d	Human Settlement	Hazard Reduction	236	Maintain fuels as per NSW RFS Guidelines (NSPs)	RFS			[1617]	[1718]	[1819]	[1920]	[2021]	[2122]				
	45 0	Carcoar NSP	Human Settlement	Hazard Reduction	236	Maintain fuels as per NSW RFS Guidelines (NSPs)	RFS			[1617]	[1718]	[1819]	[1920]	[2021]	[2122]				
	45 1	CTLX Carcoar NSP	Human Settlement	Hazard Reduction	236	Maintain fuels as per NSW RFS Guidelines (NSPs)	RFS			[1617]	[1718]	[1819]	[1920]	[2021]	[2122]				
	45 3	Millthorpe NSP	Human Settlement	Hazard Reduction	236	Maintain fuels as per NSW RFS Guidelines (NSPs)	RFS			[1617]	[1718]	[1819]	[1920]	[2021]	[2122]				

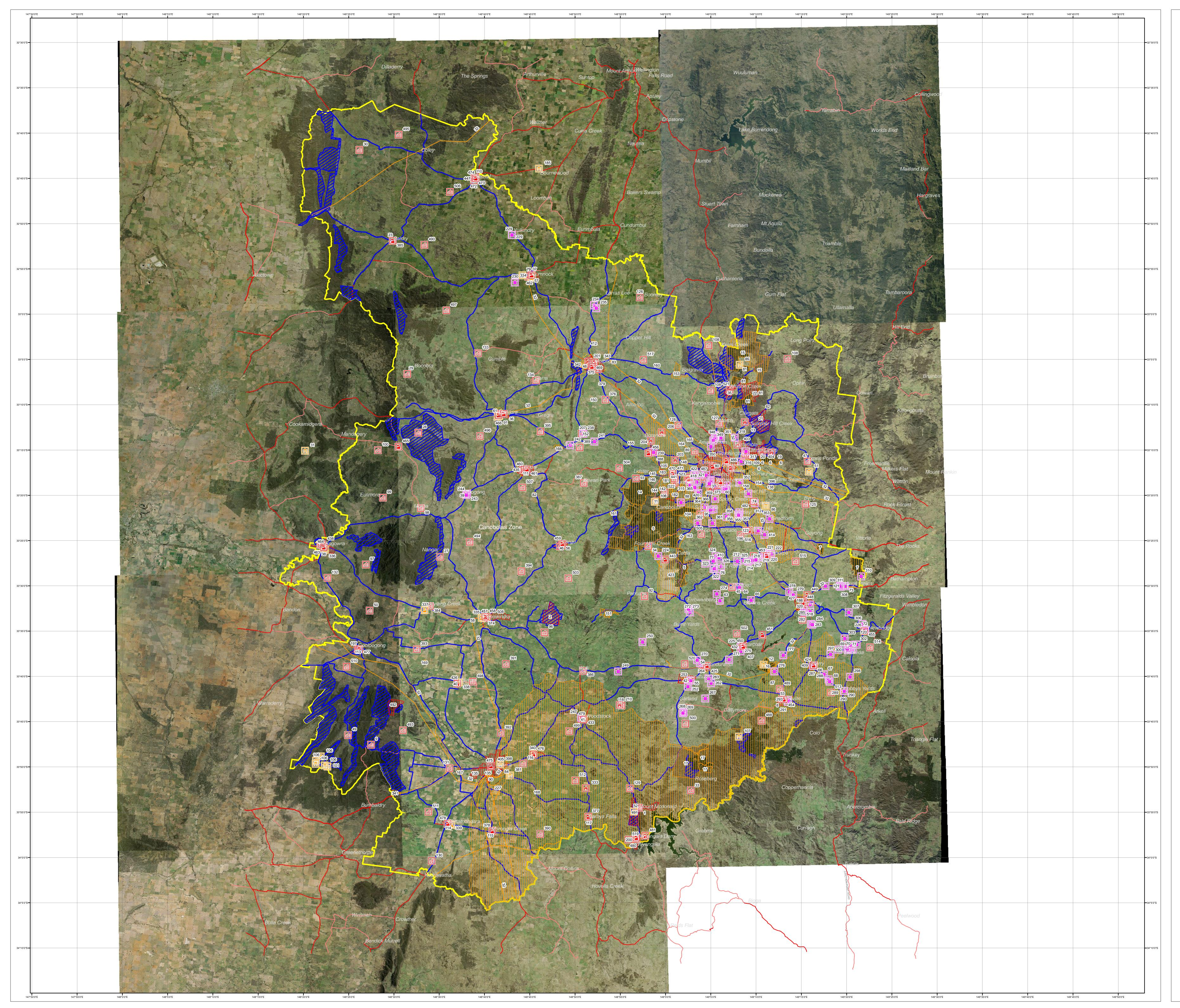
Priority (Risk Rating)	ID	Asset Name	Class	Strategy	Treat ment ID	Action Description	Responsible Agencies	Other RA	Support Agencies	Year					
	45 4	Neville NSP	Human Settlement	Hazard Reduction	236	Maintain fuels as per NSW RFS Guidelines (NSPs)	RFS			[1617]	[1718]	[1819]	[1920]	[2021]	[2122]
	45 5	Newbridge NSP	Human Settlement	Hazard Reduction	236	Maintain fuels as per NSW RFS Guidelines (NSPs)	RFS			[1617]	[1718]	[1819]	[1920]	[2021]	[2122]
	45 6	National Field Site NSP	Human Settlement	Hazard Reduction	236	Maintain fuels as per NSW RFS Guidelines (NSPs)	RFS			[1617]	[1718]	[1819]	[1920]	[2021]	[2122]
	45 7	Canowindr a High NSP	Human Settlement	Hazard Reduction	236	Maintain fuels as per NSW RFS Guidelines (NSPs)	RFS			[1617]	[1718]	[1819]	[1920]	[2021]	[2122]
	45 8	Canowindr a Recreation Ground NSP	Human Settlement	Hazard Reduction	236	Maintain fuels as per NSW RFS Guidelines (NSPs)	RFS			[1617]	[1718]	[1819]	[1920]	[2021]	[2122]
	45 9	Cargo NSP	Human Settlement	Hazard Reduction	236	Maintain fuels as per NSW RFS Guidelines (NSPs)	RFS			[1617]	[1718]	[1819]	[1920]	[2021]	[2122]
	46 0	Cudal NSP Community Hall	Human Settlement	Hazard Reduction	236	Maintain fuels as per NSW RFS Guidelines (NSPs)	RFS			[1617]	[1718]	[1819]	[1920]	[2021]	[2122]
	46 1	Cudal Health Centre NSP	Human Settlement	Hazard Reduction	236	Maintain fuels as per NSW RFS Guidelines (NSPs)	RFS			[1617]	[1718]	[1819]	[1920]	[2021]	[2122]
	46 2	Cumnock NSP	Human Settlement	Hazard Reduction	236	Maintain fuels as per NSW RFS Guidelines (NSPs)	RFS			[1617]	[1718]	[1819]	[1920]	[2021]	[2122]
	46 3	Eugowra Community Health NSP	Human Settlement	Hazard Reduction	236	Maintain fuels as per NSW RFS Guidelines (NSPs)	RFS			[1617]	[1718]	[1819]	[1920]	[2021]	[2122]
	46 4	Eugowra Rec Ground NSP	Human Settlement	Hazard Reduction	236	Maintain fuels as per NSW RFS Guidelines (NSPs)	RFS			[1617]	[1718]	[1819]	[1920]	[2021]	[2122]
	46 5	Reedy Ck NSP	Human Settlement	Hazard Reduction	236	Maintain fuels as per NSW RFS Guidelines (NSPs)	RFS			[1617]	[1718]	[1819]	[1920]	[2021]	[2122]
	46 6	Manildra Bowling Club NSP	Human Settlement	Hazard Reduction	236	Maintain fuels as per NSW RFS Guidelines (NSPs)	RFS			[1617]	[1718]	[1819]	[1920]	[2021]	[2122]
	46 7	Manildra Public School NSP	Human Settlement	Hazard Reduction	236	Maintain fuels as per NSW RFS Guidelines (NSPs)	RFS			[1617]	[1718]	[1819]	[1920]	[2021]	[2122]

Priority (Risk Rating)	ID	Asset Name	Class	Strategy	Treat ment ID	Action Description	Responsible Agencies	Other RA	Support Agencies			Yea	ar		
	46 8	Molong NSP	Human Settlement	Hazard Reduction	236	Maintain fuels as per NSW RFS Guidelines (NSPs)	RFS			[1617]	[1718]	[1819]	[1920]	[2021]	[2122]
	46 9	Molong Central School NSP	Human Settlement	Hazard Reduction	236	Maintain fuels as per NSW RFS Guidelines (NSPs)	RFS			[1617]	[1718]	[1819]	[1920]	[2021]	[2122]
	47 0	Nashdale Community Hall	Human Settlement	Hazard Reduction	236	Maintain fuels as per NSW RFS Guidelines (NSPs)	RFS			[1617]	[1718]	[1819]	[1920]	[2021]	[2122]
	47 1	Nashdale Public School NSP	Human Settlement	Hazard Reduction	236	Maintain fuels as per NSW RFS Guidelines (NSPs)	RFS			[1617]	[1718]	[1819]	[1920]	[2021]	[2122]
	47 2	Yeoval Recreation al Oval NSP	Human Settlement	Hazard Reduction	236	Maintain fuels as per NSW RFS Guidelines (NSPs)	RFS			[1617]	[1718]	[1819]	[1920]	[2021]	[2122]
	47 3	Yeoval Bowling Club NSP	Human Settlement	Hazard Reduction	236	Maintain fuels as per NSW RFS Guidelines (NSPs)	RFS			[1617]	[1718]	[1819]	[1920]	[2021]	[2122]
	47 4	Yeoval Health Centre	Human Settlement	Hazard Reduction	236	Maintain fuels as per NSW RFS Guidelines (NSPs)	RFS			[1617]	[1718]	[1819]	[1920]	[2021]	[2122]
	47 5	Cowra Showgroun d NSP	Human Settlement	Hazard Reduction	236	Maintain fuels as per NSW RFS Guidelines (NSPs)	RFS			[1617]	[1718]	[1819]	[1920]	[2021]	[2122]
	47 6	Holmwood School NSP	Human Settlement	Hazard Reduction	236	Maintain fuels as per NSW RFS Guidelines (NSPs)	RFS			[1617]	[1718]	[1819]	[1920]	[2021]	[2122]
	47 7	Gooloogon g NSP	Human Settlement	Hazard Reduction	236	Maintain fuels as per NSW RFS Guidelines (NSPs)	RFS			[1617]	[1718]	[1819]	[1920]	[2021]	[2122]
	47 8	Wattamond ara NSP	Human Settlement	Hazard Reduction	236	Maintain fuels as per NSW RFS Guidelines (NSPs)	RFS			[1617]	[1718]	[1819]	[1920]	[2021]	[2122]
	47 9	Woodstock NSP	Human Settlement	Hazard Reduction	236	Maintain fuels as per NSW RFS Guidelines (NSPs)	RFS			[1617]	[1718]	[1819]	[1920]	[2021]	[2122]
	48 0	Wyangala Country Club NSP	Human Settlement	Hazard Reduction	236	Maintain fuels as per NSW RFS Guidelines (NSPs)	RFS			[1617]	[1718]	[1819]	[1920]	[2021]	[2122]
	48 1	Wyangala Dam NSP	Human Settlement	Hazard Reduction	236	Maintain fuels as per NSW RFS Guidelines (NSPs)	RFS			[1617]	[1718]	[1819]	[1920]	[2021]	[2122]
	48 2	Lucknow NSP	Human Settlement	Hazard Reduction	236	Maintain fuels as per NSW RFS Guidelines (NSPs)	RFS			[1617]	[1718]	[1819]	[1920]	[2021]	[2122]

Priority (Risk Rating)	ID	Asset Name	Class	Strategy	Treat ment ID	Action Description	Responsible Agencies	Other RA	Support Agencies	Year					
	48 3	Spring Hill NSP	Human Settlement	Hazard Reduction	236	Maintain fuels as per NSW RFS Guidelines (NSPs)	RFS			[1617]	[1718]	[1819]	[1920]	[2021]	[2122]
	48 4	Jack Brabham Park Orange NSP	Human Settlement	Hazard Reduction	236	Maintain fuels as per NSW RFS Guidelines (NSPs)	RFS			[1617]	[1718]	[1819]	[1920]	[2021]	[2122]
	48 5	Anzac Park NSP	Human Settlement	Hazard Reduction	236	Maintain fuels as per NSW RFS Guidelines (NSPs)	RFS			[1617]	[1718]	[1819]	[1920]	[2021]	[2122]
	48 6	Orange Showgroun d NSP	Human Settlement	Hazard Reduction	236	Maintain fuels as per NSW RFS Guidelines (NSPs)	RFS			[1617]	[1718]	[1819]	[1920]	[2021]	[2122]
	48 7	Orange High School NSP	Human Settlement	Hazard Reduction	236	Maintain fuels as per NSW RFS Guidelines (NSPs)	RFS			[1617]	[1718]	[1819]	[1920]	[2021]	[2122]

### Appendix 4 Maps

- BFRMP Maps attached
- Canobolas Zone BFMC Fire Threshold Map attached



# **Canobolas BFMC Bush Fire Risk Management Plan 2016**

Canobolas Zone - Map Display Area Map of 1

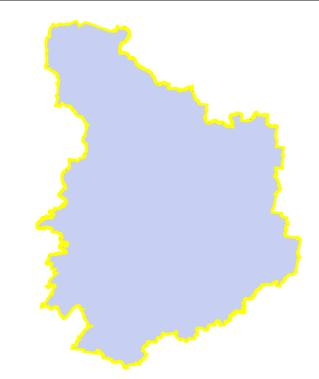
DRAFT

This Bush Fire Risk Management Plan (BFRMP) has been prepared by the Canobolas Bush Fire Management Committee (BFMC) pursuant to section 52 of the *Rural Fires Act 1997*.

The **aim** of this BFRMP is to reduce the adverse impact of bush fires on life, property and the environment.

The **objectives** of this BFRMP are to: reduce the number of human-induced bush fire ignitions that cause damage to life, property or the environment;
manage fuel to reduce the spread and intensity of bush fires while minimising environmental/ecological impacts;
reduce the community's vulnerability to bush fires by improving its preparedness; and
effectively contain fires with a potential to cause damage to life, property and the environment.

This map forms part of the BFRMP for the Canobolas BFMC, covering the local government area(s) of Blayney, Cabonne, Cowra and Orange. It should be viewed in conjunction with the accompanying BFRMP document which provides further details on the BFMC area, the assets assessed and the risk assessment process used.



Review Under the *Rural Fires Act 1997* this plan must be reviewed and updated within each successive five year period following the constitution of the BFMC. The Canobolas BFMC will also review this plan as necessary. This may be triggered by a range of circumstances, including but not limited to: - changes to the BFMC area, organisational reponsibilities or legislation; - changes to the bush fire risk in the area; or

- following a major fire event.

Assets This BFRMP identifies the assets that are considered by the Canobolas BFMC and community to be at risk from bush fires, assesses the bush fire risk to each asset and assigns treatments designed to mitigate the risk. Assets in the BFMC area identified as requiring treatments are listed in the assets table. Other assets within the BFMC area that were assessed as not requiring treatments within the life of this plan are listed in the appendix to the BFRMP document. The Map Ref number "NA" denotes non-spatial assets. Treatments

Specific treatments assigned to assets in the Canobolas area are listed in the treatments table and linked to the assets Specific treatments assigned to assets in the Canobolas area are listed in the treatments table and linked to the assets which they are designed to protect. Standard BFMC wide treatments (i.e. not linked to a specific asset) which occur on an ongoing basis within the BFMC area are:

reviewing the bush fire prone land map;
ensuring developments in the bush fire prone land comply with Planning for Bush Fire Protection;
using the Local Environment Plan/s (LEPs) to control development in areas with a bush fire risk;
varying the standard bush fire danger period as required;
requiring permits during bush fire danger periods
prosecution of arsonists/offenders
investigation of bush fire cause;

- investigation of bush fire cause;
   normal fire suppression activities;

assessing and managing compliance with strategic fire-fighting resource allocation management systems;
 preparation of a S52 Operations Coordination Plan;
 fire management plans or plans of management; and
 bush fire hazard complaints.

Note on LMZ: All areas not specifically mapped as an APZ, SFAZ or FEZ are considered as LMZ for this risk management plan. For areas identified by an LMZ polygon on the map, please refer to the BFRMP document for the specific land management objectives.

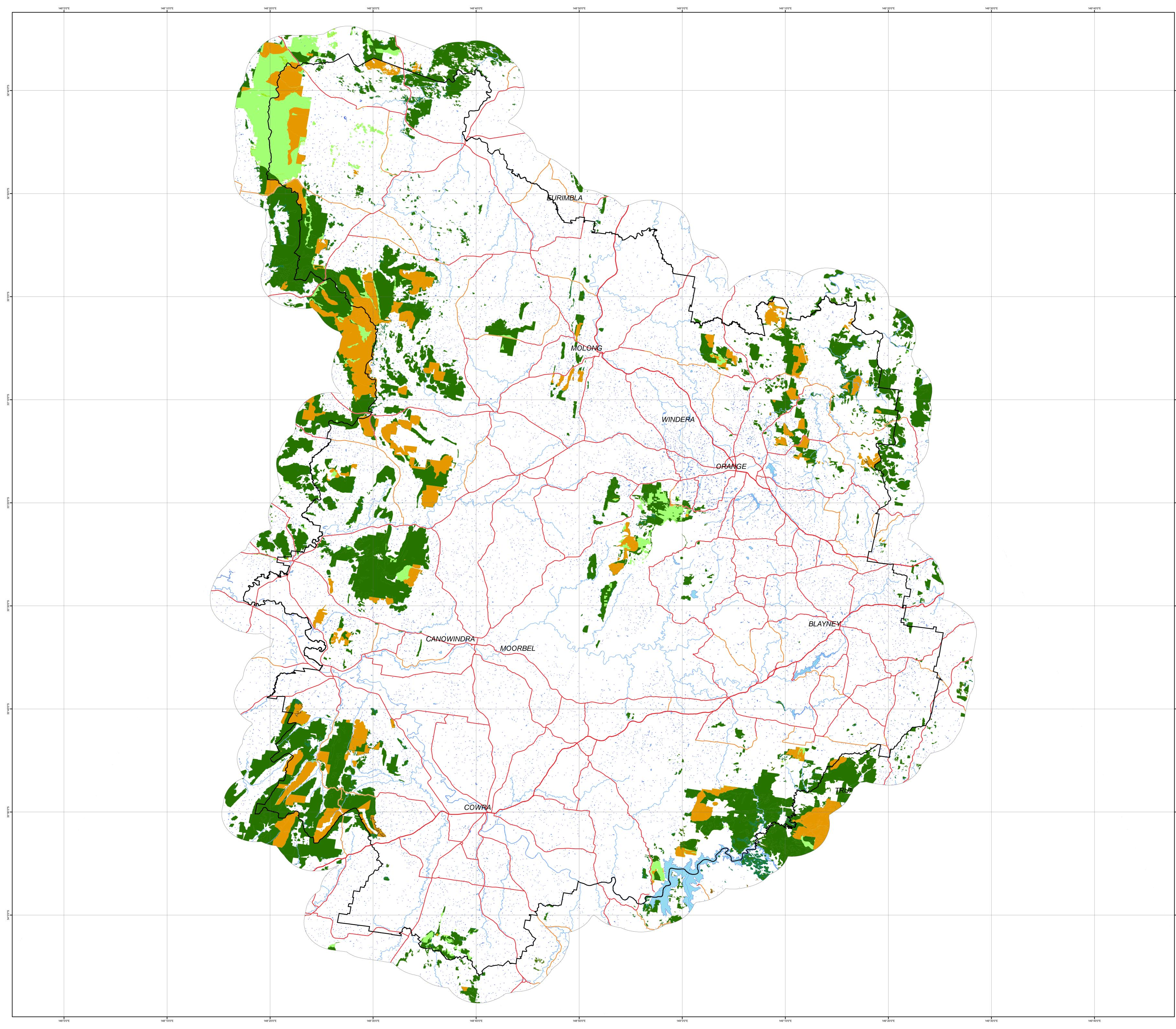
Zone	Purpose	Suppression Objective(s)	Zone characteristics
Asset Protection Zone	To protect human life, property and highly valued public	To enable the safe use of <b>Direct Attack</b> suppression strategies within the zone.	As per RFS document Standards for Asset Protection Zones.
	assets and values.	To minimise bush fire impacts on undefended assets.	
Strategic Fire Advantage Zone	To provide strategic areas of fire protection advantage which will reduce the	To improve the likelihood and safe use of: <b>Parallel Attack</b> suppression strategies within the zone.	Zone width related to suppression objectives and dependant upon: - Topography - Aspect - Spotting propensity
	speed and intensity of bush fires, and reduce the potential for spot fire development;	and/or Indirect Attack (back burning) in high to very high fire weather conditions within the zone.	<ul> <li>Location of adjacent firebreaks</li> <li>Mosaic pattern of treatment</li> <li>Assess Overall Fuel Hazard (OFH)</li> <li>once vegetation communities reach</li> <li>minimum fire thresholds within this</li> </ul>
	To aid containment of wildfires to existing management boundaries.	To reduce the likelihood of: Crown fire development within the zone. and/or Spot fire ignition potential from the zone.	plan. Management practices should aim to achieve mosaic fuel reduction patterns so that the majority of the SFAZ has an OFH of less than high.
Land Management Zone	To meet relevant land management objectives in areas where APZs or SFAZs are not appropriate.	As per the land management and fire protection objectives of the responsible land management agency. To reduce the likelihood of spread of fires. To undertake mosaic burning	As appropriate to achieve land management e.g. heritage and/or fire protection e.g. broad scale mosaic burning objectives.
Fire Exclusion Zone	To exclude bush fires.	N/A	Variable dependant on size of fire sensitive area requiring protection.
Assets		1	I
	Human - Residential	Comme Forests	
	Human - Other	Drinking Catchm	
	Special Fire Protection Economic -		nmental - Important
	Agricultural Economic -	Ullnera (Specie	
	Commercial	Enviror Endago (Specie	
III / 🤄	Economic - Infrastructure	Cultura Aborigi	nal
■/﴿	Economic - Tourism and Recreational	Culture	e al -Other
<b>III</b> /	Economic - Mines	Cultur.	al - digenous
Bush Fire Mana	agement Zones		
	Fire Exclusion Zone (FEZ)	Land Managemen Zone (LMZ)	t
	Asset Protection Zone (APZ)	Strategic Fire Advantage Zone (	SFAZ)
Base Data Lay	vers		
	lajor Roads Sealed	Drainage Perennial	
	lajor Roads Unsealed	Drainage Non Pere	
	econdary Road Sealed secondary Road Unsealed	Hydro-Line Perenr	80.5
	ocal Road Sealed	Contour (100m)	
L	ocal Road Unsealed	Contour (10m)	
	ocal Road Unspecified	Map Display Area	
	WD Track Unspecified	Local Governmen	t Area
F	Path	Crown Land	
	Heavy Rail	State Forests	
	_ight Rail		
	Heavy Rail Siding	National Park	
		not be displayed on map	
0 5	10 1	15 20	
		-	@ A0

# Disclaimer

The Canobolas BFMC makes every effort to ensure the quality of the information available on this map. Before relying on the information on this map, users should carefully evaluate its accuracy, completeness and relevance for their purposes, and should obtain any appropriate professional advice relevant to their particular circumstances. The Canobolas BFMC can not guarantee and assumes no legal liability or responsibility for the accuracy, currency or completeness of the information. Copyright: Canobolas BFMC 2016.

.. of Canobolas BFMC. Authorized by ..... Date created: Monday, 18 July 2016

BFRR version 2.1.24.0 +S



# Canobolas BFMC

# Fire Threshold (January 2017)\*

\*Calculated using Vegetation Formations of NSW (version 3.03)

Vegetation categories (Keith, D. 2004) and Time Since Fire datasets have been combined to produce this Fire Threshold map. Table 1 (interpretation of Kenny et al, 2004; NSW RFS, 2006) lists the Fire Threshold values used for each vegetation community to calculate the Fire Threshold categories.

Each vegetation community has a minimum and maximum fire regime threshold (Kenny et al, 2004). A fire interval between these thresholds (within threshold) is the time between fire events that a specific plant or vegetation community needs, to avoid being at risk from a decline in biodiversity. A decline in biodiversity usually occurs as a result of either too infrequent (above maximum threshold) or too frequent burning (below minimum threshold). Some vegetation formations are classified as fire intolerant and therefore do not have a fire threshold.

Fire frequency, fire intensity, season, extent (patchiness) and type of fire also influence whether or not a specific fire event has caused or is likely to cause a decline in biodiversity.

The map will be used to assist the BFMC in developing appropriate fire management strategies to reduce the risk of assets being affected by wildfire, and where possible, not impacting negatively on local biodiversity.

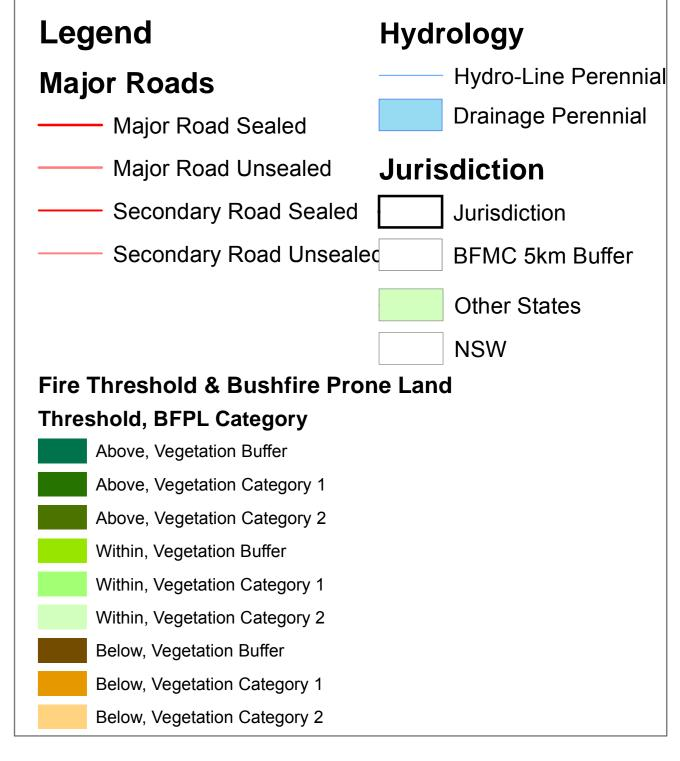
Additional information about the fire threshold map may be found in the document 'Bush Fire Risk Management Planning Guidelines for BFMCs'.

#### References:

Keith, D. (2004). Ocean Shores to Desert Dunes: The Native Vegetation of NSW and the ACT. Department of Environment and Conservation.
Kenny, B., Sutherland, E., Tasker, E., and Bradstock, B. (2004). Guidelines for Ecologically Sustainable Fire Management. NSW Biodiversity Strategy. NSW National Parks and Wildlife Service.

- NSW Rural Fire Service. (2006). Bush Fire Environmental Assessment Code

Vegetation Formation	Min. Threshold (LMZ)	Max. Threshold	
Rainforest	NA	NA	
Alpine Complex	NA	NA	
Wet Sclerophyll Forest (Shrubby)	30	60	
Wet Sclerophyll Forest (Grassy)	15	50	
Grassy Woodland	8	40	
Grassland	3	10	
Dry Sclerophyll Forest (Shrubby / Grassy)	8	50	
Dry Sclerophyll Forest (Shrubby)	10	30	
Heathlands	10	30	
Freshwater Wetlands	10	35	
Forested Wetlands	10	35	
Saline Wetlands	NA	NA	
Semi-arid Woodlands (Grassy)	9	No Max	
Semi-arid Woodlands (Shrubby)	15	No Max	
Arid Shrublands (Chenopod)	NA	NA	
Arid Shrublands (Acacia)	15	No Max	



#### Data Dictionary:

Data Type	Source	Date
BFMC Boundaries (incl 5km Buffer)	NSW RFS	January 2017
Towns or Locations	NSW LPI	January 2017
Road Network	NSW LPI	January 2017
Drainage	NSW LPI	January 2017
Fire Threshold	NSW RFS	January 2017
State Backdrop	NSW LPI	January 2017

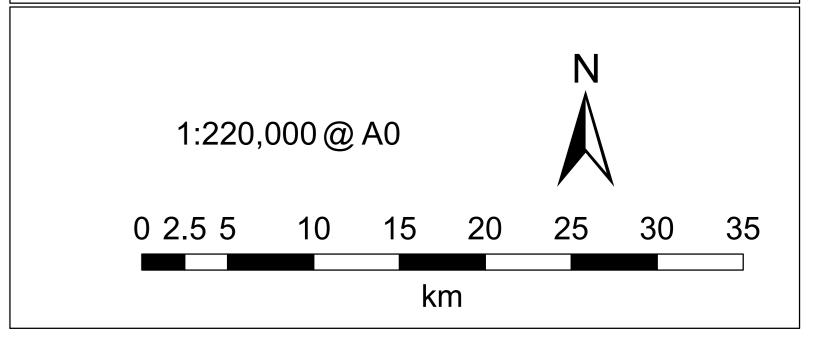
#### Disclaimer:

The NSW Rural Fire Service makes every effort to ensure the quality of the information available on this map. Before relying on the information on this map, users should carefully evaluate its accuracy, currency, completeness and relevance for their purposes, and should obtain any appropriate professional advice relevant to their particular circumstances.

The NSW Rural Fire Service can not guarantee and assumes no legal liability or responsibility for the accuracy, currency or completeness of the information.

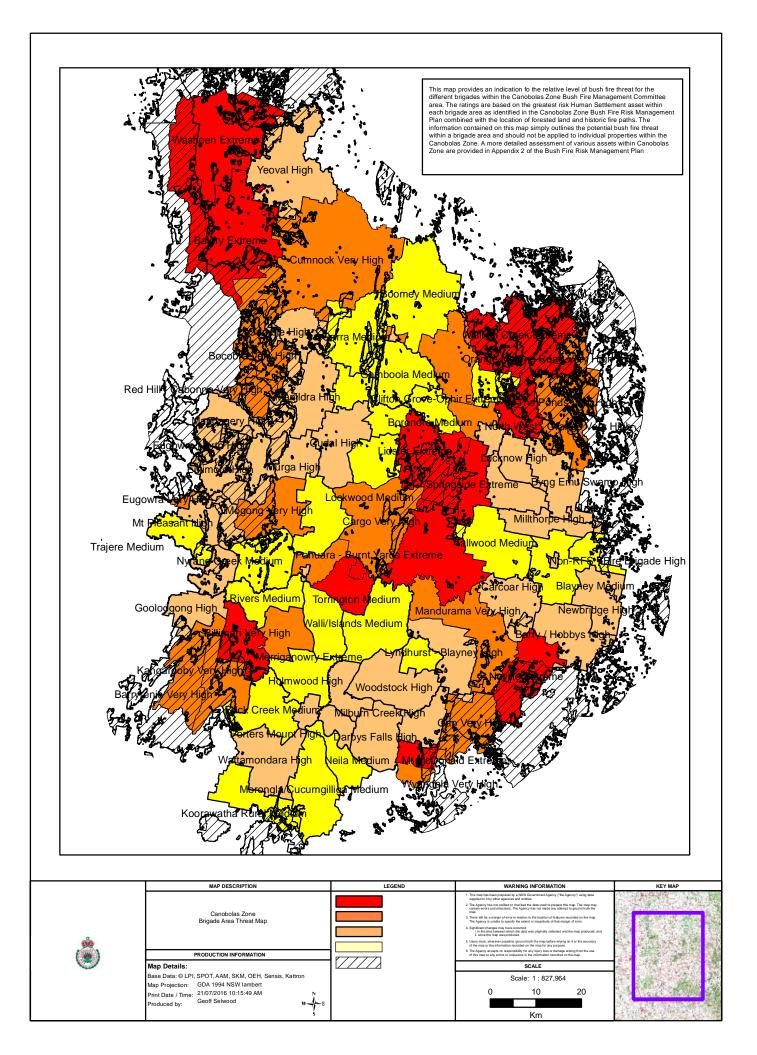
Date Created: 12/01/2017 Created By: GIS Support

2017 NSW Rural Fire Service



### **Appendix 5 Supporting Documents**

- Canobolas Zone Brigade Threat Areas Map
- Description of Bush Fire Management Zones in Canobolas Zone BFRMP



#### DESCRIPTION OF BUSH FIRE MANAGEMENT ZONES IN THE CANOBOLAS ZONE BFRMP

This document expands on the standard Bush Fire Coordinating Committee (BFCC) definitions for Bush Fire Management Zones and provides more detailed information on characteristics of the different Zones identified in the Canobolas Zone BFRMP. It is intended that the information provided will assist land managers and members of our community in better understanding the management approach associated with each Zone.

	A fuel reduced area surrounding an asset that creates a buffer from
Description	the bush fire prone vegetation and provides a defendable space for
	fire fighting operations.
	The main purpose of an APZ is to protect human life, (including
	residents, community members and fire fighters), property and
Purpose	highly valued public assets (such as human settlement, economic,
	environmental and cultural items) from the direct impacts of bush
	fire.
	Increase community awareness and understanding of bush fire risk
Community Education	as well as their vulnerability and the role of APZ's in mitigating the
Objectives	impacts of bush fire.
	APZs are generally implemented immediately adjacent assets at
Locations	risk of bush fire to provide separation from bush fire prone
	vegetation.
-	Undertake slashing, mowing, trittering and grading
	Herbicide application
Tactics	Grazing
	Implement frequent prescribed burning
	Carry out selective hand clearing
	Vegetation within the APZ is managed at a high intensity to
Management Intensity	minimise the fuel available to a bush fire.
-	As a minimum, APZs are to be treated on an annual basis.

#### 4.6 Asset Protection Zones (APZ)

 Impacts
 The intensive management of APZs has potential to have negative impacts on natural and cultural values. However, these impacts will be managed and addressed through the existing environmental assessment process with each situation assessed on its merits.

#### Strategic Fire Advantage Zones (SFAZ)

	An area mapped or described in the Bush Fire Risk Management Plan					
Description	that is managed to provide a strategic advantage for the management of bush fires.					
Purpose	<ul> <li>The main purposes of an SFAZ is to:</li> <li>Reduce the speed and intensity of bush fire.</li> <li>Reduce the spotting distance and potential for spot fire development which will assist in the strategic control and containment of bush fires.</li> <li>To reduce the likelihood of the development of landscape scale fires and limits the spread of bush fires across the landscape.</li> <li>To complement asset protection zones and strengthen existing fire control advantages, particularly along fire trails.</li> <li>To break up large continuous areas of high bush fire potential.</li> <li>To reduce the probability of bush fire starting in areas of high ignition probability.</li> </ul>					
Community Education Objectives	To increase community understanding of the benefits strategic hazard reduction burning for bush fire protection and environment processes.					

	SFAZs are generally located in the following areas:				
	• Within large continuous areas of high bush fire potential.				
	• In areas with that are historic fire paths or high probability of				
	bush fire ignitions, for example high use road corridors or rail				
	lines.				
Locations	Along the bush land interface and adjacent to asset protection				
	zones.				
	• To create a link between other fuel reduced areas which				
	together will assist in controlling the spread of bush fires.				
	The width of the SFAZ is variable depending on location of appropriated				
	containment lines (e.g. fire trail, roads and creeks).				
	Implement prescribed burning				
	Undertake slashing and mowing				
Tactics	Carryout vegetation under-scrubbing				
	Linear SFAZs located along road corridors and railway lines are managed				
	at a high intensity and are typically treated twice each year.				
	SFAZs located along the bush land interface or within the landscape are				
	managed in line with the biodiversity thresholds identified in Table 3.3 of				
	the Canobolas Zone BFRMP.				
Management Intensity	Management practices aim to achieve a mosaic fuel reduction pattern so				
	the majority of the SFAZ has an Overall Fuel Hazard of less than high (i.e.				
	approximately 10 ton per hectare). Fuel loads in forest vegetation				
	throughout the central west take approximately 10 year to accumulate to				
	this level. Therefore, SFAZs across the Canobolas Zone BFMC area are				
	typically treated on a 10 year cycle.				
	typically treated on a 10 year cycle. The strategies implemented for SFAZs have potential to cause minor impacts on broad natural and cultural values. However, these will impacts				
Impacts	The strategies implemented for SFAZs have potential to cause minor				

#### Land Management Zones

In the Canobolas Zone BFMC area, Land Management Zones have been classified into three separate categories which includes:

- 4. LMZ General
- 5. LMZ Agricultural
- 6. LMZ Pine

More information on the characteristic of each of the LMZs are outlined below.

#### LMZ General

	An area mapped or described in the Bush Fire Risk Management Plan that							
Definition	is managed to meet the land management objectives of the area.							
	The main purposes of LMZ General is to:							
	<ul> <li>Apply appropriate fire regimes will produce a mosaic,</li> </ul>							
	discontinuous fuel loads that reduce the likelihood of spread of							
	fires which will complement APZ's and SFAZ's							
Purpose	Utilise ecological sustainable development principles in managing							
	fire in the landscape							
	Maintain, and where possible enhance, natural and cultural values     of the landecase through the application of engrancing fire regimes							
	of the landscape through the application of appropriate fire regimes							
	Increase community awareness and understanding of appropriate fire							
Community Education Objectives	regimes along with the resulting environmental and community protection							
-	benefits.							
	LMZ General consists of timbered fire prone areas across the Canobolas							
Locations	Zone BFMC area that are not otherwise identified as another type of Bush							
	Fire Management Zone.							
	As appropriate to conserve biodiversity and cultural heritage and in line with							
Tactics	land owner / agency management guidelines. Tactics can generally include							
	mosaic prescribed burning and grazing practices.							
	The management intensity within LMZ General is typically low with							
	management practices designed to conserve environmental and cultural							
Management Intensity	values.							
	Treatment cycle of LMZ General is guided by the biodiversity thresholds							
	identified in Table 3.3 of the Canobolas Zone BFRMP.							
	The strategies implemented in this zone are designed to have minimal							
Impacts	impact on environmental and cultural values as well as complementing the							
	other management objectives of the land owner / agency							

# LMZ Agricultural

	Land across the Canobolas Zone BFMC area that is used for primary						
Definition	production and is not otherwise identified as an APZ or SFAZ.						
	The main purposes of LMZ Agricultural is to:						
	• Protect the economic values of agricultural land throughout the						
	BFMC area.						
Purpose	Incorporate suitable mitigation strategies that compliment the land						
	management objectives.						
	• Recognise the benefit of appropriately managed agricultural lands						
	in reducing the impacts of bush fire on the broader community.						
	Increase the awareness and knowledge of bush fire risk and the range of						
Community Education	suitable treatment options available to protect agricultural assets. Enhance						
Objectives	community understanding of the benefits of appropriately managed						
	agricultural lands in reducing the impacts of bush fire.						
Locations	All agricultural land that is not timbered and fire prone						
	Mitigation activities can be applied where they do not interfere with the						
Standards	primary objective						
	Fuel breaks						
	Fast initial attack on fire outbreaks						
	Prevention						
Tactics	APZ's around assets by spraying and mowing						
	Grazing						
	Mosaic agricultural practices (i.e. fallows, lucerne, vegetable crops,						
	spraying,						
Management Intensity	Low to moderate						
	The strategies implemented in this zone will not interfere with the primary						
Impacts	management objective						

Definition	Land throughout the Canobolas Zone BFMC area that is used for
	commercial pine plantations and is not otherwise identified as an APZ or
	SFAZ.
Purpose	The main purposes of LMZ Pine is to protect the economic values of
	commercial pine forests by:
	• Preventing the spread and impact of bush fire on cypress pine
	production forests within the Canobolas Zone BFMC area.
	• Preventing the spread and impact of bush fire on softwood pine
	plantations within the Canobolas Zone BFMC area.
Community Education Objectives	Increase the awareness and knowledge of bush fire risk as well as the
	importance of protecting the economic viability of the pine forest industry
	in Canobolas Zone BFMC area.
Locations	Land that is used for softwood pine plantations which occur in the eastern
	half of the Canobolas Zone BFMC area.
	Land that is used for cypress pine production forests which occur in the
	western half of the Canobolas Zone BFMC area.
Tactics	Maintenance of fuel breaks, APZs and SFAZs
	Extensive fire crew and equipment standby
	Fast initial attack on bush fire outbreaks
	Ignition management activities including the monitoring from fire tower
	network during the fire danger period
	Maintain access to water points
Management Intensity	Vegetation within close proximity to assets is generally managed at a high
	intensity to minimise the fuel availability and restrict the spread of bush
	fire. These areas a typically managed on an ongoing basis.

 The strategies implemented in this Zone are based on fire exclusion and cannot interfere with the land management objective (i.e. timber production).

 Impacts

 Areas that are intensely management have potential to impact on natural and cultural values. However, these impacts will be managed and addressed through the existing environmental assessment process.