Wollondilly/ Wingecarribee Bush Fire Management Committee

Bush Fire Risk Management Plan

Glossary

Assets: anything valued by the community which includes houses, crops, heritage buildings and places, infrastructure, the environment, businesses, and forests, that may be at risk from bush fire.

Bush Fire: a general term used to describe fire in vegetation, includes grass fire.

Bush Fire Hazard: the potential severity of a bush fire, which is determined by fuel load, fuel arrangement and topography under a given climatic condition.

Bush Fire Risk: the chance of a bush fire igniting, spreading and causing damage to the community or the assets they value.

Bush Fire Risk Management: a systematic process that provides a range of treatments which contribute to the well being of communities and the environment, which suffer the adverse effects of wildfire/bush fire.

Bush Fire Threat: potential bush fire exposure of an asset due to the proximity and type of a hazard and the slope on which the hazard is situated.

Consequence: outcome or impact of a bush fire event.

Fire Fighting Authorities: the NSW Rural Fire Service, NSW Fire Brigades, the National Parks and Wildlife Service and Forests NSW.

Likelihood: the chance of a bush fire igniting and spreading.

Major Bush Fire: A bush fire which requires the attendance of multiple brigades, or causes damage to property or injury to one or more persons.

Display area: geographic area determined by the Bush Fire Management Committee which is used to provide a suitable area and scale for community participation and mapping display purposes.

Recovery costs: the capacity of an asset to recover from the impacts of a bush fire.

Risk Acceptance: an informed decision to accept the consequences and the likelihood of a particular risk.

Risk Analysis: a systematic process to understand the nature of and to deduce the level of risk.

Risk Assessment: the overall process of risk identification, risk analysis and risk evaluation.

Risk Identification: the process of determining what, where, when, why, and how something could happen.

Risk Treatment: the process of selection and implementation of measures to modify risk.

Vulnerability: the susceptibility of an asset to the impacts of bush fire.

Table of Contents

Glossary	2
Chapter 1. Introduction	8
1.1 Background	8
1.2 Aim and Objectives	8
1.3 Description of the Wollondilly/ Wingecarribee BFMC area 1.3.1 Location and land tenure 1.3.2 Climate and bush fire season 1.3.3 Population and demographic information 1.3.4 History of bush fire frequency and ignition cause	9 9 9 9 10
Chapter 2. Identifying and assessing the bush fire risk	11
2.1 Process	11
2.2 Communication and consultation	11
2.3 Identifying the bush fire risk 2.3.1 Assets 2.3.2 Assessing the bush fire risk - consequence 2.3.3 Assessing the bush fire risk - likelihood 2.3.4 Identifying the level of risk 2.3.5 Evaluating the bush fire risk 2.3.6 Prioritising treatments 2.3.7 Risk acceptability	12 12 13 14 14 14 15
Chapter 3. Treating the risk	16
3.1 Bush Fire Management Zones	16
3.2 BFMC wide treatments	17
3.3 Asset specific treatments	19
3.4 Fire thresholds	20
3.5 Annual works programs	21
3.6 Implementation	21
Chapter 4. Performance monitoring and reviewing	22
4.1 Review	22
4.2 Monitoring	22
4.3 Reporting	22
4.4 Performance Measurements	22
Appendix 1 Community Participation Strategy	23
Appendix 2 Asset Register	23
Appendix 3 Treatment Register	45
Appendix 4 1-16 Maps	<i>79</i>
LEPPOINTE I I I LIEUPO	1)

<u>List of Tables</u>	
Table 1.1 Land tenure	9
Table 3.1 Bush Fire Management Zones: Purpose, objectives and characteristics	17
Table 3.2 Asset specific treatments used in the Wollondilly/Wingecarribee BFMC area	19
Table 3.3 Fire Thresholds for Vegetation Categories	20
List of Figures	
Figure 2.1 Overview of the risk assessment process	11

Authorisation

In accordance with Part 3 Division 4 of the Rural Fires Act 1997, this Plan has been prepared by the Wollondilly/ Wingecarribee Bush Fire Management Committee and has been endorsed at the BFMC meeting on 10 March 2016 for submission to the Bush Fire Coordinating Committee.

Recommended

Chairperson

Wollondilly/ Wingecarribee Bush Fire Management

Committee

Approved

On behalf of the

NSW Bush Fire Co-ordinating Committee

Amendment List

Amen	dment	Entered				
Number	Date	Signature	Date			
		_				

Chapter 1. Introduction

1.1 Background

Under the *Rural Fires Act 1997* the Bush Fire Coordinating Committee (BFCC) must constitute a Bush Fire Management Committee (BFMC) for each area in the State, which is subject to the risk of bush fires. Each BFMC is required to prepare and submit to the BFCC a draft Bush Fire Risk Management Plan (BFRMP).

A BFRMP is a strategic document that identifies community assets at risk and sets out a five-year program of coordinated multi-agency treatments to reduce the risk of bush fire to the assets. Treatments may include such things as hazard reduction burning, grazing, community education, fire trail maintenance, vegetation management, and establishing community fireguard groups.

Annual programs to implement the treatments identified in this plan will be undertaken by the relevant land managers and fire fighting authorities.

In exercising its functions under the *Rural Fires Act 1997*, including the preparation of a draft bush fire risk management plan, the Wollondilly/ Wingecarribee BFMC is required to have regard to the principles of ecologically sustainable development (ESD).

This document and the accompanying maps together form the BFRMP for the Wollondilly/ Wingecarribee BFMC area.

This BFRMP has been prepared by the Wollondilly/ Wingecarribee BFMC and covers both public and private lands. This BFRMP must be reviewed and updated within each successive five-year period from the constitution of the BFMC.

The BFCC recognises that climate change has the potential to increase bush fire risk. The risk assessment process applied in this BFRMP is based on current climatic conditions. The BFCC will monitor information on climate change and will modify the process when necessary.

1.2 Aim and Objectives

The **aim** of this BFRMP is to minimise the risk of adverse impact of bush fires on life, property and the environment.

The **objectives** of this BFRMP are to:

- reduce the number of human-induced bush fire ignitions that cause damage to life, property and the environment;
- manage fuel to reduce the rate of spread and intensity of bush fires, while minimising environmental/ecological impacts;
- reduce the community's vulnerability to bush fires by improving its preparedness; and

 effectively contain fires with a potential to cause damage to life, property and the environment.

1.3 Description of the Wollondilly/ Wingecarribee BFMC area

1.3.1 Location and land tenure

The Wollondilly/ Wingecarribee BFMC area is located south of Sydney in New South Wales between Campbelltown and Goulburn and includes the Local Government Areas of Wollondilly & Wingecarribee Shires. The area covered by the Wollondilly/ Wingecarribee BFMC is *525,700* hectares and includes the land tenures outlined in Table 1.1. Over 60% of this area is covered by forest with well over 60% classified as water catchment.

Land Manager*	% of BFMC area
DECC & SCA	61.5
LMPA	2
Local Government	1
Private	31
Forests NSW	3.5
All other	1

Table 1.1 Land tenure

1.3.2 Climate and bush fire season

The typical climate in the Wollondilly/ Wingecarribee BFMC area is variable due to topographical and altitudinal differences. The low altitudinal areas north of the highlands experience a warm temperate climate with peak rainfall in the summer and autumn months. The bush fire season in this area is generally from August to December but can extend to March depending on the onset of summer rainfall. South of the highlands is considerably higher in altitude and experience a relatively cool temperate climate with predominantly summer rainfall and the bush fire season generally runs from October to March.

Prevailing weather conditions associated with the bush fire season in the Wollondilly/ Wingecarribee BFMC area usually coincide with strong southwest to northwest winds and influenced by drought and rainfall conditions. There are also frequently dry lightning storms occurring during the bush fire season.

1.3.3 Population and demographic information

The population of the Wollondilly/ Wingecarribee BFMC area is approximately 90,000 people. The major population centres are *Bundanoon*, *Moss Vale, Bowral, Mittagong, Picton, The Oaks, Tahmoor, and Warragamba*. The following issues have been identified within the Wollondilly/ Wingecarribee BFMC area as potentially impacting on the ability of certain sections of the community to prepare themselves for bush fire:

Residents of non-English background form a small percentage of the population and are generally dispersed throughout the Local Government Areas.

There are eighteen (18) villages and four (4) large towns that form part of an extensive urban interface with considerable bushland. This is compounded by a major state highway and the Sydney to Melbourne rail line traversing parallel to adjacent bushland interface.

Tourism has a major effect on the local economy

Close proximity to major urban centres of south west Sydney and the Illawarra exposes the area to many land owners commuting in and out of the highlands. A significant number of land owners also do not reside within the boundaries of the BFMC area.

1.3.4 History of bush fire frequency and ignition cause

The Wollondilly/ Wingecarribee BFMC area has on average 400 bush and grass fires per year, of which a number can be considered to be major fires.

A number of major fires have started in the inhabited areas of the BFMC and travelled in an easterly direction impacting on catchments. Most other major fires have ignited in the west associated with storms and have coincided with extensive dry periods coupled with hot westerly winds.

The main sources of ignition in the Wollondilly/ Wingecarribee BFMC area are:

- <u>Lightning strikes</u> associated with typical summer storm weather patterns
- Arson including dumping of vehicles in bushland
- <u>Pile burns</u> escaping private residents properties

Chapter 2. Identifying and assessing the bush fire risk

2.1 Process

The Australia/New Zealand Standard *AS/NZS 4360: 2004 Risk Management* was used as the basis for the risk assessment process. See Figure 2.1 for the steps involved. For a detailed description of the process undertaken see the Bush Fire Risk Management Planning Guidelines for Bush Fire Management Committees on the RFS website: www.rfs.nsw.gov.au.

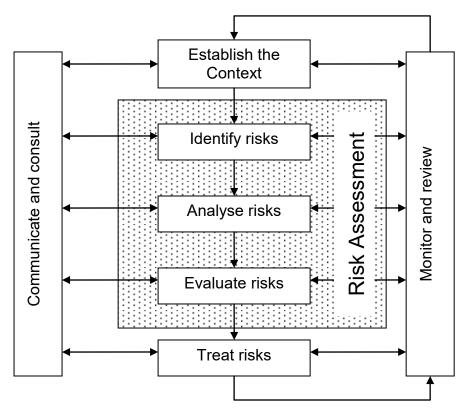


Figure 2.1 Overview of the risk assessment process

2.2 Communication and consultation

Community participation is an integral part of risk management. The Community Participation Strategy involved developing and implementing a process to address the needs, issues and concerns of stakeholders within the BFMC area in regards to the BFRMP. See Appendix 1 for the Community Participation Strategy used by the Wollondilly/ Wingecarribee BFMC in preparing this BFRMP.

2.3 Identifying the bush fire risk

Identifying the level of bush fire risk firstly involved identifying important community assets considered to be at risk from bush fire in the *Wollondilly/Wingecarribee* BFMC area, and then assessing the likelihood and consequence ratings.

2.3.1 Assets

BFMC members and the community, including RFS volunteers, identified assets within the Wollondilly/ Wingecarribee BFMC that they believed were at risk of bush fire.

The assets were divided into four asset types:

Human settlement

- Residential areas including urban bushland interface areas and rural properties;
- Special Fire Protection areas including schools, hospitals, nursing homes, and tourist facilities; and
- Other human settlement areas including commercial and industrial areas where distinct from major towns.

Economic

- Agricultural; e.g. major silos, regional saleyards, cropping/grazing land;
- Commercial/industrial e.g. major industries, waste treatment plants, sawmills;
- Infrastructure e.g. large power lines, gas and oil pipelines, railway lines, electricity substations, communication facilities;
- Tourist and recreational e.g. tourist sites and facilities, resorts, retreats;
- Mines:
- Commercial forests e.g. pine plantations, eucalypt plantations and commercial native forests; and
- Drinking water catchments.

Environmental

- Threatened species, populations and ecological communities and Ramsar wetlands;
- Locally important species and ecological communities, such as species and ecological communities especially sensitive to fire.

Cultural

- Aboriginal significance Aboriginal places and items of significance;
- Non-indigenous heritage places and items arising from the early occupation of NSW by European or other non-indigenous settlers; and
- Other cultural assets community halls, clubs and recreational facilities.

See *Appendix 2* for the full list of assets identified in the Wollondilly/ Wingecarribee BFMC area. See maps 1- 14 for the location of assets to be treated under this BFRMP.

2.3.2 Assessing the bush fire risk - consequence

Once the assets were identified, the consequence of a bush fire impacting on these assets was assessed.

See *Appendix 2* for the consequence ratings assigned to each asset identified in the Wollondilly/ Wingecarribee BFMC area.

The different asset types had different assessment processes used to determine the consequence. These processes are identified below.

Human settlement

A potential fire behaviour model using vegetation type, slope and separation distance was used to produce a threat rating for human settlement assets. The vulnerability of the asset to a bush fire was also assessed and a rating assigned. These ratings were then used to assess the consequence of a bush fire impacting upon a human settlement asset.

Special Fire Protection (SFP) assets were considered inherently more vulnerable to bush fire due to mobility capacity, knowledge or other issues relating to their inhabitants, (e.g. the elderly, infirm, children or tourists) and therefore stricter requirements for vulnerability assessment and rating were applied.

Economic

The level of economic impact e.g. local, regional or state, as well as the economic recovery costs (how long and complicated a financial recovery will be) of the asset were identified. These ratings were used to assess the consequence of a bush fire impacting upon an economic asset.

Environmental

Environmental assets with known minimum fire threshold were assessed to determine if they were at risk of a bush fire within the 5 year life of the BFRMP using fire history and fire threshold data. Those environmental assets which were within or above the fire threshold were not assessed in the BFRMP, as the negative impact of a fire within the 5 year period was determined as being low and may even be of benefit to the asset and surrounding habitat.

The vulnerability of an environmental asset was determined by its conservation status and its geographic extent (distribution across the landscape). Vulnerability and potential impact of bush fire were used to assess the consequence of a bush fire impacting upon an environmental asset.

Cultural

For non-indigenous historical, Aboriginal and other cultural assets a potential fire behaviour model using fuel load, slope and proximity was used to produce a threat rating. The physical vulnerability of the asset to a bush fire was also assessed. These ratings were then used to assess the consequence of a bush fire impacting upon a cultural asset.

2.3.3 Assessing the bush fire risk - likelihood

For all asset types the likelihood of a bush fire occurring was assessed. This involves considering fire history, including ignition cause and patterns, known fire paths, access, containment potential and potential fire run (size of the vegetated area). See *Appendix 2* for the likelihood ratings assigned to each asset identified in the Wollondilly/ Wingecarribee BFMC area.

2.3.4 Identifying the level of risk

The consequence and likelihood ratings were then used to identify the level of risk. See *Appendix 2* for the risk ratings assigned to each asset identified in the Wollondilly/ Wingecarribee BFMC area.

2.3.5 Evaluating the bush fire risk

Once the risk ratings for each asset were identified, they were evaluated to:

- a) confirm that risk levels identified in the risk analysis process are appropriate and reflect the relative seriousness of the bush fire risk;
- b) identify which assets require treatments; and
- c) identify treatment priorities.

2.3.6 Prioritising treatments

No organisation has limitless resources to deal with adverse risk. It is therefore necessary to define priorities. The bush fire risk ratings determined were used to prioritise the risk treatments, i.e. areas of extreme risk were considered first for treatment, then very high, then high then medium then low.

2.3.7 Risk acceptability

Risks below a certain level were assessed as not requiring treatment within the life of this plan. This is due to a combination of risk prioritisation and the capacity to undertake the work. Within the Wollondilly/ Wingecarribee BFMC area the level of acceptability is high for human settlement, economic and non- indigenous cultural assets. Areas of high, medium or low risk are likely to be managed by routine procedures and so do not require a specific application of resources. However, where practical and possible, the Wollondilly/ Wingecarribee BFMC will treat high, medium, and low risks.

For environmental and cultural assets the Wollondilly/ Wingecarribee BFMC has accepted the level of risk. In most cases it is not practical to apply specific treatments due to the isolated location and sensitive nature of these assets. The protection and management of the asset will be taken into account during bush fire and prescribed burning operations. The BFMC wide treatments are likely to contribute toward the reduction of risk to these assets

Chapter 3. Treating the risk

3.1 Bush Fire Management Zones

Bush Fire Management Zones were identified within the Wollondilly/ Wingecarribee BFMC area and mapped (see maps 1-14). These zones identify the fire management intent for a specific area. See *Table (3.1)* for descriptions of the zones and their purposes. The four categories of Bush Fire Management Zones are:

- Asset Protection Zone (APZ);
- Strategic Fire Advantage Zone (SFAZ);
- Land Management Zone (LMZ); and
- Fire Exclusion Zone (FEZ).

Some of these zones (usually Land Management Zones) may be further classified within this category by the land manager, e.g. LMZ -Heritage Management Zone (NPWS).

Zone	Purpose	Suppression Objective(s)	Zone characteristics
Asset Protection Zone	To protect human life, property and highly valued public assets and values.	To enable the safe use of Direct Attack suppression strategies within the zone. To minimise bush fire impacts on undefended assets.	As per RFS document Standards for Asset Protection Zones.
Strategic Fire Advantage Zone	To provide strategic areas of fire protection advantage which will reduce the speed and intensity of bush fires, and reduce the potential for spot fire development. To aid containment of wildfires to existing management boundaries.	To improve the likelihood and safe use of: Parallel Attack suppression strategies within the zone. and/or Indirect Attack (back burning) in high to very high fire weather conditions within the zone. To reduce the likelihood of: Crown fire development within the zone. and/or Spot fire ignition potential from the zone	Zone width related to suppression objectives and dependant upon:

Land Management Zone	To meet relevant land management objectives in areas where APZs or SFAZs are not appropriate.	As per the land management and fire protection objectives of the responsible land management agency. To reduce the likelihood of spread of fires. To undertake mosaic burning	As appropriate to achieve land management e.g. heritage and/or fire protection e.g. broad scale mosaic burning objectives.
Fire Exclusion Zone	To exclude bush fires.	N/A	Variable dependant on size of fire sensitive area requiring protection.

Table 3.1 Bush Fire Management Zones: Purpose, objectives and characteristics

Note: OFH refers the Overall Fuel Hazard Guide as described in the document published by (Dept. of Sustainability and Environment 3rd ed. 1999 & NPWS version); State-wide procedures for assessment of fuel hazard will be developed in conjunction with the BFCC.

All areas that are not mapped or described as APZ, SFAZ or FEZ are considered as LMZ.

3.2 BFMC wide treatments

BFMC wide treatments are activities which reduce the overall bush fire risk within the BFMC area and are undertaken on an ongoing basis as part of normal business. These treatments are not linked to specific assets in the BFRMP, rather they are applied across all or part of the BFMC area as designated by legislation or agency policy. BFMC wide treatments include the following:

Reviewing the bush fire prone land map

These maps identify bush fire prone land and are used to trigger whether a development application is assessed using *Planning for Bush Fire Protection*¹.

• Ensuring developments in bush fire prone land comply with Planning for Bush Fire Protection

This assessment process requires new applications for development to include bush fire protection measures.

 Using the Local Environment Plan/s (LEPs) to control developments in areas with a bush fire risk

LEPs can be used to exclude development in extreme bush fire risk areas or where bush fire protection measures cannot be incorporated.

¹ NSW Rural Fire Service 2006 *Planning for Bush Fire Protection: A guide for councils, planners, fire authorities and developers.*

Varying the standard bush fire danger period as required

In years where the weather is particularly adverse the bush fire danger period may be brought in early or extended. This is assessed every year by the BFMC.

Requiring permits during the bush fire danger period

In the bush fire danger period a fire safety permit is required to light a fire in the open. Permits specify conditions such as fire fighting equipment that must be on site, or restrict burns based on weather conditions.

Prosecution of arsonists/offenders

Under the *Rural Fires Act 1997* persons may be prosecuted for breaching the conditions on a fire permit, lighting a fire during a Total Fire Ban, allowing fire to escape their property, or other breaches of the Act.

Investigation of bush fire cause

All bush fires which do not have a known cause are investigated to identify how they started.

Normal fire suppression activities

Responding to bush fire is a normal business activity for the fire fighting authorities.

Assessing and managing compliance with strategic fire fighting resource allocation provisions

Strategic fire fighting resource allocation provisions is the process used to identify the number of stations, brigades and appliances required in an area, and considers members, training, assets and hazards.

Preparation of a S52 Operations Coordination Plan

The Operations Coordination Plan is prepared biannually and sets out how coordinated fire fighting will occur. It includes specific operational restrictions on fire fighting techniques in certain areas, where fires will be managed from, and how agencies involved can communicate during operations.

• Fire Management Plans or Plans of Management

Some land management agencies have developed fire management plans or plans of management with specific fire or fuel management strategies, for example a Forests NSW Regional Fuel Management Risk Plan, a NPWS Fire Management Strategy. These publicly exhibited plans form the basis for operational fire planning on public parks, reserves and forests.

• Bush Fire Hazard Complaints

If someone is concerned about possible bush fire hazards on a neighbouring property or any other land, then this can be reported to the RFS Commissioner or their local RFS Fire Control Centre. The complaint will be investigated and may result in a notice being issued to the landowner or manager to reduce the hazard.

3.3 Asset specific treatments

There are five broad strategy groups available to treat the bush fire risk to assets identified in the BFRMP.

The types of asset specific treatments in each strategy group used in the Wollondilly/ Wingecarribee BFMC area are listed below. A full list of the treatment strategies in the Wollondilly/ Wingecarribee BFMC area are in *Appendix 3*.

Strategy	Targeted treatments used in the Wollondilly/ Wingecarribee BFMC area
Ignition Management	Develop and implement fire tower rosterLock gates and perform regular patrols
Hazard Reduction	 Conduct Hazard Reduction Burning Inspect APZ annually and maintain as required
Community Education	Conduct community engagement activities
Property Planning	Develop community protection planConsult on bush fire preparedness
Preparedness	Maintain fire trails

Table 3.2 Asset specific treatments used in the Wollondilly/ Wingecarribee BFMC area

3.4 Fire thresholds

The vegetation in the Wollondilly/ Wingecarribee BFMC area was classified into fire threshold categories (Table 3.3).

Vegetation formation	Minimum SFAZ Threshold	Minimum LMZ Threshold	Maximum Threshold	Notes
Rainforest	NA	NA	NA	Fire should be avoided.
Alpine complex	NA	NA	NA	Fire should be avoided.
Wet Sclerophyll forest (shrubby subformation)	25	30	60	Crown fires should be avoided in the lower end of the interval range.
Wet Sclerophyll forest (grassy subformation)	10	15	50	Crown fires should be avoided in the lower end of the interval range.
Grassy woodland	5	8	40	Minimum interval of 10 years should apply in the southern Tablelands area. Occasional intervals greater then 15 years may be desirable.
Grassland	2	3	10	Occasional intervals greater than 7 years should be included in coastal areas. There was insufficient data to give a maximum interval; available evidence indicates maximum intervals should be approximately 10 years.
Dry sclerophyll forest (shrub/grass subformation)	5	8	50	Occasional intervals greater than 25 years may be desirable.
Dry sclerophyll forest (shrub subformation)	7	10	30	Occasional intervals greater than 25 years may be desirable.
Heathlands	7	10	30	Occasional intervals greater than 20 years may be desirable.
Freshwater wetlands	6	10	35	Occasional intervals greater than 30 years may be desirable.
Forested wetlands	7	10	35	Some intervals greater than 20 years may be desirable.
Saline wetlands	NA	NA	NA	Fire should be avoided.
Semi-arid woodlands (grassy subformation)	6	9	No max	Not enough data for a maximum fire interval.
Semi-arid woodlands (shrubby subformation)	10	15	No Max	Not enough data for a maximum fire interval.
Arid shrublands (chenopod subformation	NA	NA	NA	Fire should be avoided.
Arid shrublands (acacia subformation)	10	15	No Max	Not enough data for a maximum fire interval.

Table 3.3 Fire Thresholds for Vegetation Categories

3.5 Annual works programs

The land management agencies and fire fighting authorities responsible for implementing the treatments identified in this plan will include those treatments in their annual works programs detailing how, when, and where the required activities will be undertaken.

3.6 Implementation

When the treatments identified in this BFRMP are implemented there are a number of issues that need to be considered by the responsible agency including environmental assessments and approvals, smoke management and prescribed burn plans.

Smoke will be managed in accordance with BFCC *Policy 3-01 Bush Fire Smoke Management* by relevant land managers

Chapter 4. Performance monitoring and reviewing

4.1 Review

This BFRMP must be reviewed and updated within each successive five-year period from the constitution of the BFMC. The Wollondilly/ Wingecarribee BFMC will also review this plan as necessary to account for any changes in context or risk. This may be triggered by a range of circumstances, including but not limited to:

- changes to the BFMC area, organisational responsibilities or legislation;
- changes to the bush fire risk in the area; or
- following a major fire event.

4.2 Monitoring

The BFMC is required to monitor progress towards the completion of treatment works listed in the BFRMP, and the timeliness of the works.

4.3 Reporting

The BFMC is required to report annually to the BFCC on its progress in implementing the bush fire risk management activities identified in this plan.

4.4 Performance Measurements

State wide performance measurements which are linked to the BFRMP objectives have been identified within Appendix G of *BFCC Policy 03/2007*. All BFMCs must use these to monitor and report on their success in reducing the bush fire risk in their BFMC area.

Appendices

Appendix 1 Community Participation Strategy

Appendix 2 Asset Register

Appendix 3 Treatment Register

Appendix 4 Maps1-18

Appendix 1 Community Participation Strategy

Date	Target Method of Method of Key messages/purpose Audience communication notification		Resources required	Responsibility		
2/6/15	RFS Brigade Captains	Pre-planned meeting; discussion at Captains meeting	RFS correspondence	 identify the assets identify major areas of risk discuss likelihood/ consequence discuss treatment options 	presenter maps	Martin Surrey RFS
16/11/15	RFS members	Mail	Email	 asset identification risk assessment treatment options	draft plan maps	David Bartlett RFS
19/11/15 Bundanoon	General public	Pre-planned meeting; Bundanoon Community Association	Article in local newspaper; Council websites	 introduce BFRMPs community issues identify assets asset assessment discuss treatment options community responsibilities 	media article venue facilitator/s powerpoint presentation maps	David Bartlett RFS Damien Dubrowin NPWS
19/11/15 Silverdale	General public	Pre-planned meeting;	Article in local newspaper; Council websites	introduce BFRMPs community issues identify assets asset assessment discuss treatment options community responsibilities	media article venue facilitator/s powerpoint presentation maps	David Stimson RFS
26/11/15 Buxton	General public	Pre-planned meeting;	Article in local newspaper; Council websites	 introduce BFRMPs community issues identify assets asset assessment discuss treatment options community responsibilities 	media article venue facilitator/s powerpoint presentation maps	David Stimson RFS
4/12/15 High Range	General public	Pre-planned meeting;	Article in local newspaper; Council websites	 introduce BFRMPs community issues identify assets asset assessment discuss treatment options community responsibilities 	media article venue facilitator/s powerpoint presentation maps	David Bartlett RFS Damien Dubrowin NPWS
Ongoing	General public Contact number; email information line Advertised on notice boards, newspapers and council websites		 maintain community participation record & consider issues & comments provide feedback 	BFMC representative Number // email	David Bartlett RFS Councils	

Appendix 2 Wollondilly/ Wingecarribee Bush Fire Risk Management Plan Asset Register

Map Ref										
No.	Asset type	Asset sub type	Asset name	Asset Location	Display area	Likelihood	Consequence	Risk	Priority	Treatment number
1	Human Settlement	Residential	Yerranderie Historic Village	Yerranderie	Yerranderie	Almost certain	Catastrophic	Extreme	1A	1;2;3;13;15;29;30
- '	Human	Residential	Village	Terrandene	remandene	Aimost certain	Catastropriic	LXIIGIIIG	IA	1,2,3,13,13,29,30
2	Settlement	Residential	Nattai Village	Nattai	The Oaks	Almost certain	Catastrophic	Extreme	1A	5;7;17;24;31;35;21
3	Human Settlement	Residential	Warragamba Village	Warragamba	Werombi	Almost certain	Catastrophic	Extreme	1A	18:9:10:16:36
4	Human Settlement	Residential	Buxton Village	Buxton	Tahmoor	Almost certain	Catastrophic	Extreme	1A	6;8;15;19;25;27;28;32;35
·	Human		Isolated properties-	Buxton			·			
5	Settlement Human	Residential	Kings Tableland Isolated properties-		Burragorang	Almost certain	Catastrophic	Extreme	1A	4;11;12;15
6	Settlement	Residential	Oakdale	Off Burragorang Road	The Oaks	Almost certain	Catastrophic	Extreme	1A	20;21;5;35;23;33
7	Human Settlement	Residential	Rural properties- Couridiah		Tahmoor	Almost certain	Catastrophic	Extreme	1A	22:8:26:35
8	Economic	Drinking Water Catchment	Sydney Water Catchment		Alpine; Appin; Burragorang; Yerranderie	Almost sortain	Catastrophic	Evtrome	1A	3;14;4;34
8	Human	Catchment	Darkes Forest		Yerranderie	Almost certain	Catastrophic	Extreme	IA	3,14,4,34
9	Settlement	Residential	Residential	Darkes Forest	Appin	Likely	Catastrophic	Extreme	1B	39;37;38;4;35;65
10	Economic	Infrastructure	Mt Gibraltar Communication Towers	Mt Gibraltar	Bowral	Likely	Catastrophic	Extreme	1B	47;49
	Human	5							45	20 40 20 20 24
11	Settlement Human	Residential	Yerrinbool Village W	Yerrinbool	Alpine	Likely	Catastrophic	Extreme	1B	63;40;82;66;81
12	Settlement	Residential	Balmoral Village	Balmoral Village	Hill Top	Likely	Catastrophic	Extreme	1B	63;59;60;48;58;67;81
13	Human Settlement	Residential	Hill Top Village	Hill Top Village	Hill Top	Likely	Catastrophic	Extreme	1B	41;42;48;61;62;65;81;83
14	Human Settlement	Residential	Hill Top - Rural	Various Nth & Sth of Hill Top	Hill Top	Likely	Catastrophic	Extreme	1B	41;42;48;61
	Human			,			·			
15	Settlement Human	Residential	Colo Vale Village Crawfords Road Colo	Colo Vale Village	Hill Top	Likely	Catastrophic	Extreme	1B	43;44;41;62;68;81
16	Settlement	Residential	Vale - Rural	Colo Vale	Hill Top	Likely	Catastrophic	Extreme	1B	41;42
17	Human Settlement	Residential	Sunset Point Drive, Mittagong	Sunset Point Drive, Mittagong	Bowral	Likely	Catastrophic	Extreme	1B	46;75;73;74
18	Human Settlement	Residential	Welby/ Boxvale Residential	Welby	Bowral	Likely	Catastrophic	Extreme	1B	45;46;73;74;75
19	Human Settlement	Residential	Crags & Kells Creek - Woodlands	Crags & Kells Creek Rd	Bowral	Likely	Catastrophic	Extreme	1B	43;44;80;45
20	Economic	Infrastructure	Freestone Communications Towers	Hume Hwy, Paddys River	Bundanoon	Likely	Catastrophic	Extreme	1B	50;51;64
21	Human Settlement	Residential	Yanderra Village	Yanderra	Tahmoor	Likely	Catastrophic	Extreme	1B	52;53;6;56;69;70;35

Map Ref										
No.	Asset type	Asset sub type	Asset name	Asset Location	Display area	Likelihood	Consequence	Risk	Priority	Treatment number
22	Human Settlement	Residential	Silverdale Road, Silverdale	Warragamba/Silverdale	Werombi	Likely	Catastrophic	Extreme	1B	54;55;57;71
23	Human Settlement	Residential	New Jerusalem Rd- Oakdale	Oakdale	Werombi	Likely	Catastrophic	Extreme	1B	15;20;21;5;72
24	Human Settlement	Residential	Rural Properties Canyonleigh & Sth Tugalong Rds	Canyonleigh & Sth Tugalong Rd	Canyonleigh	Likely	Catastrophic	Extreme	1B	76;77
25	Economic	Commercial Forest	Moss Vale Management Area Plantation	Wingecarribee District	Berrima; Bundanoon	Almost certain	Major	Extreme	1C	84;85;93;94
26	Cultural	Non Indigenous	Windmill Hill Properties	Church Paddocks, Appin	Appin	Almost certain	Major	Extreme	1C	90
27	Economic	Drinking Water Catchment	Broughton Pass Weir	Broughton Pass	Appin	Almost certain	Major	Extreme	1C	89
28	Economic	Drinking Water Catchment	Warragamba Dam Precinct	Warragamba Dam	Werombi	Almost certain	Major	Extreme	1C	88
29	Economic	Drinking Water Catchment	Deep Water Pumping Station	Warragamba Dam	Werombi	Almost certain	Major	Extreme	1C	88
30	Human Settlement	Residential	Isolated properties Bindook Highlands	Bindook Highlands	Yerranderie	Almost certain	Major	Extreme	1C	11;12;4;15
31	Human Settlement	Residential	Isolated property The Den	End of Rockbarton Road, Lakesland	Tahmoor	Almost certain	Major	Extreme	1C	86;15;98
32	Human Settlement	Residential	Rural properties- Lakesland		Tahmoor	Almost certain	Major	Extreme	1C	87;6;92;95
33	Economic	Drinking Water Catchment	Nepean Precinct	Nepean	Alpine	Almost certain	Major	Extreme	1C	97
34	Economic	Drinking Water Catchment	Avon Dam Precinct		Alpine	Almost certain	Major	Extreme	1C	97
35	Economic	Infrastructure	B88 Picton Road	Picton Road from Mt Keira - Maldon	Appin	Almost certain	Major	Extreme	1C	96
36	Economic	Infrastructure	B69 Appin Road	Bulli Tops - Appin	Appin	Almost certain	Major	Extreme	1C	96
37	Economic	Infrastructure	330KV lines Wingecarribee	West of Hume Highway	Alpine; Canyonleigh; Robertson	Almost certain	Major	Extreme	1C	91
38	Environment	Endangered	Gyrostemon thesioides		Burragorang	Almost certain	Major	Extreme	1C	
39	Environment	Endangered	Solanum amourense		Yerranderie	Almost certain	Major	Extreme	1C	
40	Human Settlement	Residential	Mt Gibraltar Mittagong - residential	Mittagong	Bowral	Likely	Major	Very High	2A	137;47;99;49
41	Human Settlement	Residential	Yerrinbool Village N/E	Yerrinbool	Alpine	Likely	Major	Very High	2A	138;149;42;139;188
42	Human Settlement	Residential	Yerrinbool Village S/E	Yerrinbool	Alpine	Likely	Major	Very High	2A	139;149;42;186;187
43	Human Settlement	Residential	Buxton Village Sth	Buxton	Tahmoor	Likely	Major	Very High	2A	140;58;63;60;35
44	Economic	Tourist and	Southern Highlands	Wattle Ridge Rd, Hill	Hill Top	Likely	Major	Very High	2A	115;117;192

Map										
Ref No.	Asset type	Asset sub type	Asset name	Asset Location	Display area	Likelihood	Consequence	Risk	Priority	Treatment number
1101	7.000t typo	Recreational	Shooting Complex	Top	Diopidy diod	Lincomicou	Concoquence	Tuon	1 Honey	
45	Economic	Commercial	Braemar Industrial Area	Braemar Industrial Area	Alpine	Likely	Major	Very High	2A	151;180;75
46	Human Settlement	Residential	Mt Flora Rural- Colo Vale	Mt Flora	Hill Top	Likely	Major	Very High	2A	44;43;41
47	Human Settlement	Residential	Rural residential- Braemar	Drapers Rd, Braemar	Bowral	Likely	Major	Very High	2A	74:46:45:43
	Human		Willow Vale/Balaclava	,				, ,		, , ,
48	Settlement	Residential	Residential	Willow Vale & Balaclava	Bowral	Likely	Major	Very High	2A	74;45;46;73
49	Economic	Commercial	Mittagong Commercial Complex	Old Hume Hwy, Mittagong & Welby	Bowral	Likely	Major	Very High	2A	151;152;73;179;80
50	Human Settlement	Residential	North West Rural - Bullio	Nth of Wombeyan Caves Rd	High Range	Likely	Major	Very High	2A	141;41;42
51	Economic	Infrastructure	Tallygang Mountain Communication Tower	Tallygang Mountain	High Range	Likely	Major	Very High	2A	154
52	Economic	Tourist and Recreational	River Island Nature Retreat	Wombeyan Caves Rd	High Range	Likely	Major	Very High	2A	155
	Human	Special Fire				Lincoly	iviajoi	very riigir		
53	Settlement	Protection	Hill Top School	Hill Top	Hill Top	Likely	Major	Very High	2A	109;111
54	Human Settlement	Residential	Isolated Rural Properties- Bundanoon	Riverview/Coalmines Rds Bundanoon	Bundanoon	Likely	Major	Very High	2A	142;100;101
55	Human Settlement	Residential	Bundanoon Isolated Properties	Teudts Road, Bundanoon	Bundanoon	Likely	Major	Very High	2A	142;100;101
56	Economic	Tourist and Recreational	Sunnataram Teudts Rd Monastery	Teudts Road, Bundanoon	Bundanoon	Likely	Major	Very High	2A	120;156
57	Human Settlement	Residential	Penrose Rd Penrose Isolated Rural Properties	Penrose Rd between Teudts Rd & Penrose Village	Bundanoon	Likely	Major	Very High	2A	143;102;104
50	Human	Danidantial	Wingello Rd Wingello	Wingello Rd between Penrose Village and	Dundanasa	Lileabe	Maian) / a m . I limb	24	444445:440
58	Settlement Human	Residential Special Fire	Isolated Rural Properties	Camden St Wingello	Bundanoon	Likely	Major	Very High	2A	144;145;146
59	Settlement	Protection	Colo Vale School	Wattle St Colo Vale	Hill Top	Likely	Major	Very High	2A	109;111
00	Human	Danislandial	Wingello South Isolated	Along Forest and	Dundanaan	Lileabe	Maian	Mama I limb	24	4.4.4.4.5.4.40
60	Settlement Human	Residential Special Fire	Properties	Bumballa Rds, Wingello	Bundanoon	Likely	Major	Very High	2A	144;145;146
61	Settlement	Protection	Penrose Public School	Penrose Rd, Penrose	Bundanoon	Likely	Major	Very High	2A	109;111
62	Human Settlement	Special Fire Protection	Wingello Public School	Murrimba Rd, Wingello	Bundanoon	Likely	Major	Very High	2A	109;111
63	Human Settlement	Residential	Wingello Village	Wingello Village	Bundanoon	Likely	Major	Very High	2A	144;145;146;164
64	Human Settlement	Residential	Kareela Rd Wingello Isolated Properties	Kareela Rd Wingello & Penrose between Wingello Village and Westwood Track	Bundanoon	Likely	Major	Very High	2A	143;102;104
65	Economic	Commercial	Penrose Pine Products	Mill Rd, Penrose	Bundanoon	Likely	Major	Very High	2A	102;104;153

Map Ref										
No.	Asset type	Asset sub type	Asset name	Asset Location	Display area	Likelihood	Consequence	Risk	Priority	Treatment number
66	Human Settlement	Residential	Penrose Village	Penrose	Bundanoon	Likely	Major	Very High	2A	143;102;104
67	Human Settlement	Residential	Penrose Rd Penrose North Isolated Properties	North of Penrose Rd between Penrose Village to Quarry Rd Bundanoon	Bundanoon	Likely	Major	Very High	2A	143:102:104
68	Human Settlement	Special Fire Protection	Kirrikee School Camp	Kareela Rd Penrose	Bundanoon	Likely	Major	Very High	2A	111
69	Human Settlement	Special Fire Protection	Bundanoon Public School/Special Care	Bundanoon Village	Bundanoon	Likely	Major	Very High	2A	110
70	Human Settlement	Residential	Murrimba Rd Wingello Isolated Properties	Murrimba Rd, Wingello	Bundanoon	Likely	Major	Very High	2A	146;145;144
71	Human Settlement	Residential	Fitzroy Falls Village Residential	Fitzroy Falls	Robertson	Likely	Major	Very High	2A	105;106;147;122
72	Human Settlement	Residential	Fitzroy Falls Isolated Rural Residential	Fitzroy Falls	Robertson	Likely	Major	Very High	2A	105;106;147
73	Economic	Tourist and Recreational	Fitzroy Falls Visitor, Equestrian Centres/SCA Picnic Area	Nowra Rd Fitzroy Falls	Robertson	Likely	Major	Very High	2A	157
74	Economic	Infrastructure	NPWS Highlands Area Office	Nowra Rd Fitzroy Falls	Robertson	Likely	Major	Very High	2A	114;105
75	Human Settlement	Residential	Avoca- Isolated Residential	Manchester Square/Meryla RdAvoca	Robertson	Likely	Major	Very High	2A	148;105;106
76	Human Settlement	Special Fire Protection	Baha'i Centre of Learning School	Sierra St Yerrinbool	Alpine	Likely	Major	Very High	2A	112
77	Human Settlement	Residential	Diamond Fields Rd Mittagong Isolated properties	Diamond Fields Rd	Bowral	Likely	Major	Very High	2A	139;149;107;108
78	Human Settlement	Residential	Berrima Village		Berrima	Likely	Major	Very High	2A	125;127;189;73
79	Human Settlement	Residential	Bargo Village West	Bargo	Tahmoor	Likely	Major	Very High	2A	160;113;103;6;168
80	Human Settlement	Residential	Scotcheys Creek/ Silverdale Village	Silverdale	Werombi	Likely	Major	Very High	2A	158;116;159;165
81	Human Settlement	Special Fire Protection	Tahmoor Retirement Village	Tahmoor	Tahmoor	Likely	Major	Very High	2A	118
82	Economic	Infrastructure	Oakdale directional beacon SADA Wollondilly	Oakdale	The Oaks	Likely	Major	Very High	2A	129
83	Economic Human	Mines	Washery Rural properties-	Oakdale	The Oaks	Likely	Major	Very High	2A	119;121;15
84	Settlement Human	Residential	Silverdale Rural properties-		Werombi	Likely	Major	Very High	2A	161;124;128;6;170
85	Settlement	Residential	Werombi	Werombi	Werombi	Likely	Major	Very High	2A	123;126;6;161;171

Map Ref										
No.	Asset type	Asset sub type	Asset name	Asset Location	Display area	Likelihood	Consequence	Risk	Priority	Treatment number
86	Human Settlement	Residential	Rural Properties- Orangeville	Orangeville	Werombi	Likely	Major	Very High	2A	126;123;161;172
87	Economic	Mines	BHP West Cliff Colliery	Appin Rd, Appin	Appin	Likely	Major	Very High	2A	163;162
88	Environment	Locally Important	Rupicola sprengelioides	Burragorang Lookout	The Oaks	Likely	Major	Very High	2A	132
89	Human Settlement	Special Fire Protection	Buxton Primary School	Hassell Road, Buxton	Tahmoor	Likely	Major	Very High	2A	136
90	Human Settlement	Residential	Isolated Rural Properties - The Oaks	The Oaks	The Oaks	Likely	Major	Very High	2A	135;166;167
91	Economic	Commercial	Inghams Poultry Farms - Appin	Appin	Appin	Likely	Major	Very High	2A	133;134
92	Economic	Commercial	Poultry Farm - Yerrinbool	Yerrinbool	Alpine	Likely	Major	Very High	2A	40;150;52
93	Human Settlement	Residential	Broughton Pass Weir residential		Appin	Likely	Major	Very High	2A	169
94	Economic	Mines	Berrima Coal	Berrima	Berrima	Likely	Major	Very High	2A	173
95	Economic	Infrastructure	Hayters Saw Mill		Werombi	Likely	Major	Very High	2A	123
96	Human Settlement	Residential	Leopold St, Mittagong	Leopold St, Mittagong	Bowral	Likely	Major	Very High	2A	176;75;73;174;175;74
97	Human Settlement	Residential	Rural properties Canyonleigh-Tugalong Rd Sth	Tugalong Rd South	Canyonleigh	Likely	Major	Very High	2A	77;178;76
98	Economic	Mines	Appin Colliery	Colliery Road, Appin	Appin	Likely	Major	Very High	2A	181;182
99	Economic	Infrastructure	Jemena Gas Facility	Elladale Road, Appin	Appin	Likely	Major	Very High	2A	184
100	Economic	Mines	BHP - Appin 3 Shaft		Appin	Likely	Major	Very High	2A	183
101	Economic	Mines	BHP - Appin East Mine		Appin	Likely	Major	Very High	2A	183
102	Human Settlement	Special Fire Protection	Mittagong Caravan Park		Bowral	Likely	Major	Very High	2A	185
103	Human Settlement	Special Fire Protection	Gib Preschool		Bowral	Likely	Major	Very High	2A	109
104	Human Settlement	Special Fire Protection	Attunga Camp & Conference Centre	Tugalong Road, Canyonleigh	Canyonleigh	Likely	Major	Very High	2A	177;76
105	Human Settlement	Special Fire Protection	Tangara School	68 Bong Bong Road, Renwick	Bowral	Likely	Major	Very High	2A	109
106	Human Settlement	Special Fire Protection	Highlands School	Bong Bong Road Mittagong	Bowral	Likely	Major	Very High	2A	109
107	Human Settlement	Special Fire Protection	Mt Gibraltar Pre School	Oxley Drive, Bowral	Bowral	Likely	Major	Very High	2A	109
108	Human Settlement	Special Fire Protection	Theaslea Pre School	Drapers Road, Colo Vale	Hill Top	Likely	Major	Very High	2A	109
109	Economic	Commercial	Water Reservoirs	Wingecarribee	Bowral; Hill Top	Likely	Major	Very High	2A	190

Map Ref										
No.	Asset type	Asset sub type	Asset name	Asset Location	Display area	Likelihood	Consequence	Risk	Priority	Treatment number
110	Human Settlement	Other	NSP - Balmoral RFB Station		Hill Top	Likely	Major	Very High	2A	193
					Alpine; Berrima; Bowral; Bundanoon; Tahmoor; The		,			
111	Economic	Infrastructure	Southern Railway		Oaks	Likely	Major	Very High	2A	191
112	Environment	Endangered	Stuttering Frog		Bundanoon	Likely	Major	Very High	2A	
113	Environment	Endangered	Giant Dragonfly		Bundanoon	Likely	Major	Very High	2A	
114	Environment	Endangered	Eastern Bristlebird		Robertson	Likely	Major	Very High	2A	
115	Environment	Endangered	White-flowered Wax Plant		The Oaks	Likely	Major	Very High	2A	
116	Environment	Endangered	Magenta Lilly Pilly		Appin	Likely	Major	Very High	2A	
117	Environment	Endangered	Illawarra Irene		Robertson	Likely	Major	Very High	2A	
118	Environment	Endangered	Yellow Loosestrife		Robertson	Likely	Major	Very High	2A	
119	Environment	Vulnerable	Broad-leaved Sally		Bundanoon	Likely	Major	Very High	2A	
120	Environment	Vulnerable	Broad-leaved Sally		Bundanoon	Likely	Major	Very High	2A	
121	Environment	Endangered	Klaphake's Sedge		Bundanoon	Likely	Major	Very High	2A	
122	Environment	Endangered	Cotoneaster Pomaderris		Canyonleigh	Likely	Major	Very High	2A	
123	Economic	Drinking Water Catchment	Sydney Water Canal	Broughtons Pass to Prospect Reservior	Appin	Likely	Major	Very High	2A	131
124	Economic	Drinking Water Catchment	Warragamba Pipeline	From Warragamba Dam to Prospect Reservoir	Werombi	Likely	Major	Very High	2A	130
125	Human Settlement	Special Fire Protection	Oakdale Primary School	Oakdale	The Oaks	Likely	Major	Very High	2A	136
126	Human Settlement	Special Fire Protection	Frensham School		Bowral	Likely	Major	Very High	2A	109
127	Cultural	Non Indigenous	Pump House	Cnr Pump House Rd & Slades Rd, TLNP	Tahmoor	Almost certain	Moderate	Very High	2C	206
128	Economic	Drinking Water Catchment	Cataract Dam Facilities	Cataract Dam	Appin	Almost certain	Moderate	Very High	2C	200
129	Economic	Drinking Water Catchment	Cordeaux Dam Office	Cordeaux Dam	Appin	Almost certain	Moderate	Very High	2C	201;213
130	Economic	Drinking Water Catchment	Pheasants Nest Weir	Nepean River, Pheasants Nest	Appin	Almost certain	Moderate	Very High	2C	202
131	Human Settlement	Residential	Wilton Village	Wilton	Appin	Almost certain	Moderate	Very High	2C	196;207;210;214
132	Economic	Commercial	Econo Place Industrial Area	Warragamba/ Silverdale	Werombi	Almost certain	Moderate	Very High	2C	197;198;194

Map Ref										
No.	Asset type	Asset sub type	Asset name	Asset Location	Display area	Likelihood	Consequence	Risk	Priority	Treatment number
133	Economic	Drinking Water Catchment	Werriberri Creek Monitoring Site	Werriberri Creek	Werombi	Almost certain	Moderate	Very High	2C	203
134	Economic	Drinking Water Catchment	Nattai Camp & Gauging Station	Nattai River	Yerranderie	Almost certain	Moderate	Very High	2C	199
135	Human Settlement	Residential	Rural properties- Oakdale		The Oaks	Almost certain	Moderate	Very High	2C	21;5;23
136	Human Settlement	Residential	Rural properties Belimbla Park		The Oaks	Almost certain	Moderate	Very High	2C	209;195;208;211
137	Economic	Infrastructure	330Kv West NS		Tahmoor; The Oaks; Werombi	Almost certain	Moderate	Very High	2C	204
138	Economic	Infrastructure	330kv EW		Burragorang; Werombi	Almost certain	Moderate	Very High	2C	205
139	Cultural	Non Indigenous	Barrallier Post Office	Barrallier Road, (Wollondilly River & Muin Creek)	High Range	Almost certain	Moderate	Very High	2C	
140	Economic	Infrastructure	Sewer Treatment Plant Braemar		Hill Top	Almost certain	Moderate	Very High	2C	212
141	Economic	Infrastructure	132KV lines Wingecarribee		Berrima	Almost certain	Moderate	Very High	2C	91
142	Economic	Infrastructure	M31 Hume Highway	Menangle - Wingello	Tahmoor	Almost certain	Moderate	Very High	2C	96
143	Environment	Vulnerable	Kanangra Wattle		Burragorang	Almost certain	Moderate	Very High	2C	
144	Environment	Vulnerable	Kanangra Wattle		Yerranderie	Almost certain	Moderate	Very High	2C	
145	Environment	Endangered	Kowmung Hakea		Yerranderie	Almost certain	Moderate	Very High	2C	
146	Environment	Vulnerable	Few-seeded Bossiaea		Yerranderie	Almost certain	Moderate	Very High	2C	
147	Cultural	Aboriginal Significance	Cultural Asset	Wollondilly LGA	Yerranderie	Likely	Moderate	High	3A	
148	Human Settlement	Residential	Rural Properties- Balaclava	East of railway line, Balaclava	Bowral	Likely	Moderate	High	3A	46;73;43
149	Human Settlement	Residential	Aylmerton Village	Aylmerton Village	Alpine	Likely	Moderate	High	3A	236;218;219
150	Economic	Tourist and Recreational	Santi Forest Monastery	Coalmines Rd Bundanoon	Bundanoon	Likely	Moderate	High	3A	217
151	Human Settlement	Residential	Kells Ck Rd, Woodlands Rural	Woodlands	Bowral	Likely	Moderate	High	3A	176;220;221;167;80
152	Cultural	Non Indigenous	Joadja Township	Joadja	High Range	Likely	Moderate	High	3A	225;269
153	Human Settlement	Residential	Bundanoon Residential	Garland R Bundanoon	Bundanoon	Likely	Moderate	High	3A	237;101;142;272
154	Human Settlement	Residential	Isolated rural properties near Yuille Ave	Isolated rural properties near Yuille Ave	Bundanoon	Likely	Moderate	High	3A	237;101;142
155	Human Settlement	Residential	Bundanoon Isolated Properties	Ferndale Rd, Bundanoon	Bundanoon	Likely	Moderate	High	3A	237;222;101;142;273

Map Ref										
No.	Asset type	Asset sub type	Asset name	Asset Location	Display area	Likelihood	Consequence	Risk	Priority	Treatment number
156	Human Settlement	Residential	Bellmore Falls Area Isolated Rural Residential	Bellmore Falls Rd vicinity	Robertson	Likely	Moderate	High	3A	105;106
157	Human Settlement	Residential	Wallaby Hill Rd & Upper Kangaroo River Robertson Isolated	Wallaby Hill Rd Upper Kangaroo River Rd	Robertson	Likely	Moderate	High	3A	105;106;147
158	Human Settlement	Residential	Robertson Isolated Rural Residential	Robertson area	Robertson	Likely	Moderate	High	3A	106;147
159	Human Settlement	Residential	Throsby Park HS Residential	Throsby Park HS Precinct	Bowral	Likely	Moderate	High	3A	106
160	Human Settlement	Residential	Tourist Rd Kangaloon Isolated Properties	East Kangaloon	Robertson	Likely	Moderate	High	3A	223;147;224;245;239
161	Human Settlement	Residential	East Kangaloon Isolated Properties	Kirkland Rd & Moresby Hill Rd East Kangaloon	Robertson	Likely	Moderate	High	3A	105;224;147
162	Human Settlement	Residential	East Kangaloon Vill. & Isolated Properties	East Kangaloon	Robertson	Likely	Moderate	High	3A	147;239;223;224
163	Human Settlement	Residential	Mansfield Reserve Residential	East Bowral	Bowral	Likely	Moderate	High	3A	258
164	Human Settlement	Residential	Oakdale Village	Oakdale	The Oaks	Likely	Moderate	High	3A	5;21;246
165	Human Settlement	Residential	Rural Properties Pheasants Nest	Pheasants Nest	Tahmoor	Likely	Moderate	High	3A	230;242;247
166	Human Settlement	Residential	Douglas Pk Village	Douglas Park	Tahmoor	Likely	Moderate	High	3A	228;243;244;248;249
167	Human Settlement	Other	NSP - Buxton RFB Station		Tahmoor	Likely	Moderate	High	3A	275
168	Human Settlement	Residential	Brimstone properties - Oakdale	Ridge Rd, Oakdale	Werombi	Likely	Moderate	High	3A	5
169	Economic	Tourist and Recreational	Mowbray Park Farm Stay	Mowbray Pk	Tahmoor	Likely	Moderate	High	3A	87
170	Economic	Commercial	Inghams Poultry Farm - Tahmoor	Bargo	Tahmoor	Likely	Moderate	High	3A	226
171	Cultural	Non Indigenous	Jooriland Heritage Precinct	Wollondilly River	Yerranderie	Likely	Moderate	High	3A	227;229
172	Human Settlement	Special Fire Protection	Wollondilly Anglican College	Remembrance Drive, Tahmoor	Tahmoor	Likely	Moderate	High	3A	234
173	Human Settlement	Residential	Rural Properties Glenmore	Glenmore	The Oaks	Likely	Moderate	High	3A	232;250
174	Human Settlement	Residential	Rural Properties Cawdor		The Oaks	Likely	Moderate	High	3A	231;251
175	Human Settlement	Residential	Rural Properties Razorback	Razorback	Tahmoor	Likely	Moderate	High	3A	233;252
176	Human Settlement	Special Fire Protection	Burrawang Public School	Church Street, Burrawang	Robertson	Likely	Moderate	High	ЗА	109
177	Human	Special Fire	Avoca Public School	Sheepwash Road,	Robertson	Likely	Moderate	High	ЗА	109

Map										
Ref No.	Asset type	Asset sub type	Asset name	Asset Location	Display area	Likelihood	Consequence	Risk	Priority	Treatment number
	Settlement	Protection		Avoca	1					
				Cnr Egans Road &						
	Human		NSP - Oakdale	Burragorang Road,						
178	Settlement	Other	Community Hall	Oakdale	The Oaks	Likely	Moderate	High	3A	275
179	Human Settlement	Other	NSP - Hill Top RFB Station		Hill Top	Likely	Moderate	High	3A	193
170	Human	Otrici	NSP - Colo Vale	28 Railway Avenue,	Tim Top	Lincity	Wioderate	riigii	0/1	100
180	Settlement	Other	Community Hall	Colo Vale	Hill Top	Likely	Moderate	High	3A	193
	Human		NSP - Penrose RFB							
181	Settlement	Other	Station	Kareela Road, Penrose	Bundanoon	Likely	Moderate	High	3A	193
182	Human Settlement	Other	NSP - Yerrinbool RFB Station	Everest Street, Yerrinbool	Alpine	Likely	Moderate	High	3A	193
102	Human	Otriei	Nangarin Estate -	Terrinboor	Alpine	Likely	Woderate	riigii	57	190
183	Settlement	Residential	Mowbray Park	Mowbray Park	Tahmoor	Likely	Moderate	High	3A	87;92
184	Human Settlement	Residential	Rural Properties - Wilton		Appin	Likely	Moderate	High	3A	196;207;253
104	Human	Residential	Rufai Properties - Wilton		Appin	Likely	iviouerate	підіі	3A	190,207,255
185	Settlement	Residential	Rural Properties - Appin	Appin	Appin	Likely	Moderate	High	3A	133;134;254
400	-	0	Koorana Poultry Farm -	T-1	T. b	1.9	NA - d t -	1.0	0.4	005
186	Economic Human	Commercial	Tahmoor Rural Properties -	Tahmoor	Tahmoor	Likely	Moderate	High	3A	235
187	Settlement	Residential	Yanderra	Yanderra	Tahmoor	Likely	Moderate	High	3A	102;70
			Robertson area dairy							·
188	Economic	Agricultural	producers	Robertson & surrounds	Robertson	Likely	Moderate	High	3A	216
189	Economic	Agricultural	Agricultural properties - Sutton Forest	Sutton Forest & surrounds	Berrima	Likely	Moderate	High	3A	216
190	Human Settlement	Other	NSP - Warragamba Public School Hall	Weir Road, Warragamba	Werombi	Likely	Moderate	High	3A	275
				Warragamba				Ĭ		
191	Economic Human	Mines	Medway Colliery		Berrima	Likely	Moderate	High	3A	256
192	Settlement	Residential	Oxley Hill, Bowral		Bowral	Likely	Moderate	High	3A	99;271
193	Human Settlement	Residential	Gibbergunyah Reserve West Residential		Bowral	Likely	Moderate	High	3A	259;80;46
194	Human Settlement	Residential	Gibbergunyah Reserve North Residential		Bowral	Likely	Moderate	High	ЗА	259;80;46
195	Human Settlement	Residential	Gibbergunyah Reserve East Residential		Bowral	Likely	Moderate	High	3A	259;80;46
196	Human Settlement	Residential	Gibbergunyah Reserve South Residential		Bowral	Likely	Moderate	High	3A	259;80;46
197	Economic	Tourist and Recreational	Mt Gibraltar Lookout		Bowral	Likely	Moderate	High	3A	260
198	Economic	Infrastructure	Mt Gibraltar Water Assets		Bowral	Likely	Moderate	High	3A	47;49
199	Economic	Infrastructure	Oxley Hill		Bowral	Likely	Moderate	High	3A	264

Map Ref										
No.	Asset type	Asset sub type	Asset name	Asset Location	Display area	Likelihood	Consequence	Risk	Priority	Treatment number
	-		Communication Tower							
	Human									
200	Settlement	Other	Berrima RFB Station		Berrima	Likely	Moderate	High	3A	215
204	Human	Other	Cilvendele DED Otetion		\\/	Lileabe	Madanata	Liada	24	255
201	Settlement Human	Other	Silverdale RFB Station Canyonleigh RFB		Werombi	Likely	Moderate	High	3A	255
202	Settlement	Other	Station		Canyonleigh	Likely	Moderate	High	3A	215
				Hume Highway,						
203	Economic	Mines	Green Valley Sand Mine	Wingello	Bundanoon	Likely	Moderate	High	3A	261
		Drinking Water								
204	Economic	Catchment	Burrawang Precinct		Robertson	Likely	Moderate	High	3A	263
205	Economic	Tourist and Recreational	Christian Conference Centre	Fitzroy Falls	Robertson	Likely	Moderate	High	3A	112;238;268
200	Human	recicational	Rural- Tugalong Rd	T ItZTOY T AIIS	TODETISON	LIKOIY	Moderate	riigii	JA.	112,200,200
206	Settlement	Residential	Canyonleigh	Tugalong Rd Nth	Canyonleigh	Likely	Moderate	High	3A	178;257;76;77
		Aboriginal	- Curry crimeright	. agaiong rarrar	- carry crinergri		oudiuto	g	0,1	,201,1.0,1.1
207	Cultural	Significance	Cultural Asset	Wingecarribee LGA	Yerranderie	Likely	Moderate	High	3A	
	Human									
208	Settlement	Residential	Alpine Rural (Grass)	Alpine Rural area	Alpine	Likely	Moderate	High	3A	241;240;267
			B73 Mittagong to	Old Hume Hwy, Sheepwash Rd, Moss						
209	Economic	Infrastructure	Fitzroy Falls	Vale Road	Robertson	Likely	Moderate	High	3A	96
200	Locitornio	i i i i dotare	T ILETOY T UNIO	Robertson - Sutton	reperteen	Likely	Woderate	riigii	- O/ C	
210	Economic	Infrastructure	A48 Illawarra Highway	Forest	Robertson	Likely	Moderate	High	3A	96
			BHP - Appin 6 mine							
211	Economic	Mines	shaft		Tahmoor	Likely	Moderate	High	3A	183
212	Economic	Mines	BHP - Appin 1 & 2 Shafts		Appin	Likely	Moderate	High	3A	183
212	LCOHOITIC	Tourist and	Mittagong Swimming		Дррііі	Likely	Moderate	riigii	JA	100
213	Economic	Recreational	Pool & Rec Centre		Bowral	Likely	Moderate	High	3A	265
214	Faanamia	Commoraid	Walby Cardon Cantra		Doursel	Likoly	Madarata	Lliab	3A	151
214	Economic	Commercial	Welby Garden Centre		Bowral	Likely	Moderate	High	JA	151
215	Economic	Commercial	RMS Office		Bowral	Likely	Moderate	High	3A	
040		Tourist and								000
216	Economic	Recreational Tourist and	Peppers Craigieburn		Bowral	Likely	Moderate	High	3A	266
217	Economic	Recreational	Bowral Golf Course		Bowral	Likely	Moderate	High	3A	266
211	Human	Special Fire	Domai Con Course		25Widi	Linoiy	Moderate	1 11911	0/1	200
218	Settlement	Protection	Kazcare School Facility		Bowral	Likely	Moderate	High	3A	109
	Human	Special Fire								
219	Settlement	Protection	Mittagong Public School		Bowral	Likely	Moderate	High	3A	109
220	Human Settlement	Special Fire Protection	St Michaels School		Bowral	Likoly	Moderate	Lliah	3A	109
220	Human	FIOLECTION	St wichaels School		DOMINI	Likely	iviouerate	High	JA	109
221	Settlement	Residential	Renwick Estate		Bowral	Likely	Moderate	High	3A	151

Map Ref										
No.	Asset type	Asset sub type	Asset name	Asset Location	Display area	Likelihood	Consequence	Risk	Priority	Treatment number
000	Human	Special Fire	Tangara/ Highlands						0.4	400
222	Settlement Human	Protection Special Fire	School		Bowral	Likely	Moderate	High	3A	109
223	Settlement	Protection	Gib Gate		Bowral	Likely	Moderate	High	3A	109
	Human	Special Fire	Gibbergunyah Pre							
224	Settlement	Protection Drinking Water	School Fitzroy Falls Water		Bowral	Likely	Moderate	High	3A	109
225	Economic	Catchment	Canal	Fitzroy Falls	Robertson	Likely	Moderate	High	3A	262
226	Economic	Infrastructure	Sewer Treatment Plant - Bowral		Hill Top	Likely	Moderate	High	3A	212
227	Economic	Infrastructure	Sewer Treatment Plant - Berrima		Berrima	Likely	Moderate	High	3A	212
228	Economic	Infrastructure	Sewer Treatment Plant - Bundanoon		Bundanoon	Likely	Moderate	High	3A	212
229	Economic	Tourist and Recreational	Birrong Suri Alpaccas	Hawkeshill Road, Canyonleigh	Canyonleigh	Likely	Moderate	High	3A	77;76
230	Human Settlement	Other	Canyonleigh General Store	Tugalong Road, Canyonleigh	Canyonleigh	Likely	Moderate	High	3A	77
			Canyonleigh Community							
231	Economic	Commercial	Hall	Canyonleigh	Canyonleigh	Likely	Moderate	High	3A	189;270
232	Economic	Commercial	Winter Hill Tree Farm	Canyonleigh	Canyonleigh	Likely	Moderate	High	3A	77
233	Human Settlement	Other	Solar Springs Health Retreat	Bundanoon	Bundanoon	Likely	Moderate	High	3A	101
234	Economic	Commercial	Hill Top Shops		Hill Top	Likely	Moderate	High	3A	
235	Economic	Drinking Water Catchment	Water Reservoir - High	Various	Hill Top	Likely	Moderate	High	3А	
236	Human Settlement	Other	NSP - Wilton Community Centre	Broughton Street, Wilton	Appin	Likely	Moderate	High	3A	275
237	Human Settlement	Other	NSP- Bargo Showground Hall	Radnor Road, Bargo	Tahmoor	Likely	Moderate	High	3A	275
238	Human Settlement	Other	NSP - The Oaks Hall	Russell Street, The Oaks	The Oaks	Likely	Moderate	High	3A	275
239	Human Settlement	Other	NSP - Cawdor Public School	685 Cawdor Road, Cawdor	The Oaks	Likely	Moderate	High	3A	275
240	Human Settlement	Other	NSP - Thirlmere Shops	Oaks Street, Thirlmere	Tahmoor	Likely	Moderate	High	3A	275
241	Human Settlement	Other	NSP- Thirlmere Public School	Oaks Street, Thirlmere	Tahmoor	Likely	Moderate	High	3A	275
242	Human Settlement	Other	NSP- Gantry Place, Willow Vale	Gantry Place, Willow Vale	Alpine	Likely	Moderate	High	3A	193
243	Human Settlement	Other	NSP - Oakdale Shops	Burragorang Road, Oakdale	The Oaks	Likely	Moderate	High	3A	275

Map Ref										
No.	Asset type	Asset sub type	Asset name	Asset Location	Display area	Likelihood	Consequence	Risk	Priority	Treatment number
244	Human Settlement	Other	NSP- Wingello CBD	Railway Parade, Wingello	Bundanoon	Likely	Moderate	High	3A	193
245	Human Settlement	Other	NSP- New Berrima Sports Ground	Taylor Avenue, New Berrima	Berrima	Likely	Moderate	High	3A	193
246	Human Settlement	Other	NSP- Winfred Park	Regent Street, Mittagong	Bowral	Likely	Moderate	High	3A	193
247	Human Settlement	Other	NSP- Bundanoon Oval	Bundanoon	Bundanoon	Likely	Moderate	High	3A	193
248	Human Settlement	Other	NSP- Exeter Park	Exeter Street, Exeter	Berrima	Likely	Moderate	High	3A	193
249	Human Settlement	Other	NSP - The Oaks Public School	John Street, The Oaks	The Oaks	Likely	Moderate	High	3A	275
250	Human Settlement	Other	NSP- Welby Hall	Currockbilly Street, Welby	Bowral	Likely	Moderate	High	ЗА	193
251	Human Settlement	Other	NSP- St Mary's Towers	415 Douglas Park Drive Douglas Pk	Appin	Likely	Moderate	High	3A	275
252	Human Settlement	Other	NSP- Bargo Shops	Remembrance Drive, Bargo	Tahmoor	Likely	Moderate	High	3A	193
253	Human Settlement	Other	NSP- Bunnings Carpark	Tyree Place, Braemar	Alpine	Likely	Moderate	High	3A	193
254	Human Settlement	Other	NSP- Berrima Reserve	Cnr of Old Hume Highway & Market Place, Berrima	Berrima	Likely	Moderate	High	3A	193
255	Human Settlement	Other	NSP - Picton Bowling Club	55-56 Argyle Street, Picton	Tahmoor	Likely	Moderate	High	3A	275
256	Human Settlement	Other	NSP - Carpark behind Council	Margaret Street, Picton	Tahmoor	Likely	Moderate	High	3A	275
257	Human Settlement	Other	NSP - Picton High School	480 Argyle Street, Picton	Tahmoor	Likely	Moderate	High	3A	275
258	Human Settlement	Other	NSP- Loseby Pk, Bowral	Park Road, Bowral	Bowral	Likely	Moderate	High	3A	193
259	Human Settlement	Other	NSP- Lackey Oval Moss Vale	Baker Road, Moss Vale	Bowral	Likely	Moderate	High	3A	193
260	Human Settlement	Other	NSP- Bowral CBD	Bong Bong Road, Bowral	Bowral	Likely	Moderate	High	3A	193
261	Human Settlement	Other	NSP- Tahmoor Town Centre Carpark	Cnr Thirlmere Way & Remembrance Dr, Tahmoor	Tahmoor	Likely	Moderate	High	3A	275
262	Human Settlement	Other	NSP- Wollondilly Youth Hub/ Community Centre	Harper Close, Tahmoor	Tahmoor	Likely	Moderate	High	3A	275
263	Human Settlement	Other	NSP- Appin/ Main Street	Appin Road, Appin	Appin	Likely	Moderate	High	3A	275
264	Human Settlement	Other	NSP- Adjacent Bargo Hotel	225- 227 Great Southern Road, Bargo	Tahmoor	Likely	Moderate	High	3A	275

Мар										
Ref No.	Asset type	Asset sub type	Asset name	Asset Location	Display area	Likelihood	Consequence	Risk	Priority	Treatment number
265	Human Settlement	Other	NSP - Robertson Community Hall	Calong Street, Robertson	Robertson	Likely	Moderate	High	3A	193
266	Human Settlement	Other	NSP - Coles Express Service Station	Hume Highway Sutton Forest	Canyonleigh	Likely	Moderate	High	3A	193
267	Human Settlement	Other	NSP - Mt Hunter Community Hall	Burragorang Road, Mt Hunter	The Oaks	Likely	Moderate	High	3A	275
268	Economic	Agricultural	Winery - Tertini Wines	Kells Creek Road, Mittagong	Bowral	Likely	Moderate	High	3A	216
269	Economic	Agricultural	Winery - Joadja Vineyards	Greenhills Road, Joadja	Bowral	Likely	Moderate	High	3A	216
270	Economic	Agricultural	Winery - Artemis Wines	Charles Moses Ln, Mittagong	Bowral	Likely	Moderate	High	3A	216
271	Economic	Agricultural	Winery - Marist Wines	Old South Road, Mittagong	Bowral	Likely	Moderate	High	3A	216
272	Economic	Agricultural	Winery - Centennial Vineyards	Centennial Road, Bowral	Bowral	Likely	Moderate	High	3A	216
273	Economic	Agricultural	Winery - Meadowcroft Wines		Bowral	Likely	Moderate	High	3A	216
274	Economic	Agricultural	Winery - Bou-Saada	Kells Creek Road, Mittagong	Bowral	Likely	Moderate	High	3A	216
275	Economic	Agricultural	Winery - McVitty Grove	Wombeyan Caves Road, Mittagong	Bowral	Likely	Moderate	High	3A	216
276	Economic	Agricultural	Winery - Bendooley Estate	Old Hume Highway, Berrima	Bowral	Likely	Moderate	High	3A	216
277	Economic	Agricultural	Winery - Southern Highlands Wines	Oldbury Road, Sutton Forest	Berrima	Likely	Moderate	High	3A	216
278	Economic	Agricultural	Winery - Cherry Tree Hill	12324 Hume Hwy Sutton Forest	Berrima	Likely	Moderate	High	3A	216
279	Economic	Agricultural	Winery - Eling Forest Winery	12587 Hume Highway, Sutton Forest	Berrima	Likely	Moderate	High	3A	216
280	Economic	Agricultural	Winery - Cuttaway Hill Wines	12587 Hume Hwy Sutton Forest	Berrima	Likely	Moderate	High	3A	216
281	Economic	Agricultural	Winery - Sutton Forest Estate	21 Black Horse Ln, Sutton Forest	Canyonleigh	Likely	Moderate	High	3A	216
282	Economic	Agricultural	Winery - Banjos Run	212 Sallys Corner Rd, Sutton Forest	Berrima	Likely	Moderate	High	3A	216
283	Economic	Agricultural	Winery - Sallys Corner Wines		Berrima	Likely	Moderate	High	3A	216
284	Economic	Agricultural	Winery - St Maur Wines Moss Vale to Unanderra		Berrima	Likely	Moderate	High	3A	216
285	Economic	Infrastructure	train line		Robertson	Likely	Moderate	High	3A	191
286	Environment	Vulnerable	Acacia baueri subsp. aspera		Appin	Likely	Moderate	High	3A	
287	Environment	Vulnerable	Epacris purpurascens var. purpurascens		Appin	Likely	Moderate	High	3A	

Мар										
Ref No.	Asset type	Asset sub type	Asset name	Asset Location	Display area	Likelihood	Consequence	Risk	Priority	Treatment number
288	Environment	Vulnerable	Small-flower Grevillea		Tahmoor	Likely	Moderate	High	3A	
289	Environment	Vulnerable	Flockton Wattle		Alpine	Likely	Moderate	High	3A	
290	Environment	Vulnerable	Dwarf Phyllota		High Range	Likely	Moderate	High	3A	
291	Environment	Vulnerable	Cambage Kunzea		Berrima	Likely	Moderate	High	3A	
292	Environment	Vulnerable	Waterfall Greenhood		Robertson	Likely	Moderate	High	3A	
293	Environment	Vulnerable	Wingello Grevillea		Robertson	Likely	Moderate	High	3A	
294	Environment	Vulnerable	Wingello Grevillea		Robertson	Likely	Moderate	High	3A	
295	Environment	Vulnerable	Velvet Zieria		Bundanoon	Likely	Moderate	High	3A	
296	Environment	Vulnerable	Dwarf Phyllota		Bundanoon	Likely	Moderate	High	3A	
297	Environment	Vulnerable	Wingello Grevillea		Bundanoon	Likely	Moderate	High	3A	
298	Environment	Vulnerable	Velvet Zieria		Bundanoon	Likely	Moderate	High	3A	
299	Environment	Vulnerable	Dwarf Phyllota		Bundanoon	Likely	Moderate	High	3A	
300	Environment	Vulnerable	Dwarf Phyllota		Bundanoon	Likely	Moderate	High	3A	
301	Human Settlement	Special Fire Protection	Durham Green Retirement Village	Menangle	The Oaks	Likely	Moderate	High	3A	274
302	Human Settlement	Special Fire Protection	Sutton Forest Public School	Illawarra Highway, Sutton Forest	Berrima	Likely	Moderate	High	3A	109
303	Human Settlement	Special Fire Protection	Kangaloon Public School	Kangaloon	Robertson	Likely	Moderate	High	3A	109
304	Human Settlement	Special Fire Protection	Glenquarry Public School	35 Tourist Road, Glenquarry	Bowral	Likely	Moderate	High	3A	109
305	Economic	Infrastructure	Air Services Navigation Tower	Nyanga	Yerranderie	Possible	Major	High	3B	129
306	Economic	Infrastructure	Nattai Tower and Nattai Village water tank		The Oaks	Possible	Major	High	3B	277
307	Economic	Commercial	Poultry Farms Lakesland		Tahmoor	Possible	Major	High	3B	276
308	Human Settlement	Special Fire Protection	Yanderra Primary School	Yanderra	Tahmoor	Possible	Major	High	3B	136
309	Environment	Endangered	Robertson Basalt Rainforest EEC	Robertson Locale	Robertson	Unlikely	Catastrophic	High	3C	
310	Economic	Tourist and Recreational	Cataract Scout Camp	Baden Powell Drive, Appin	Appin	Almost certain	Minor	High	3D	280;282
311	Economic	Infrastructure	Lake Werri Berri Picnic facility	Slades Rd, Thirlmere Lakes NP	Tahmoor	Almost certain	Minor	High	3D	284
312	Economic	Infrastructure	Lake Couridjah Picnic Facility	Slades Road, TLNP	Tahmoor	Almost certain	Minor	High	3D	285

Map Ref										
No.	Asset type	Asset sub type	Asset name	Asset Location	Display area	Likelihood	Consequence	Risk	Priority	Treatment number
313	Economic	Infrastructure	Burragorang lookout Picnic Facility	Nattai Village	The Oaks	Almost certain	Minor	High	3D	286
314	Economic	Drinking Water Catchment	Letterbox fire tower	Appin	Appin	Almost certain	Minor	High	3D	283
315	Economic	Commercial	Wedderburn Airstrip	Wedderburn	Appin	Almost certain	Minor	High	3D	278;162
316	Economic	Drinking Water Catchment	Wollondilly Camp	Wollondilly River	Yerranderie	Almost certain	Minor	High	3D	281
317	Economic	Drinking Water Catchment	Cedar Ford Camp & Gauging Station	Kowmung River	Burragorang	Almost certain	Minor	High	3D	279
318	Economic	Drinking Water Catchment	Butchers Creek Camp	Butchers Creek	Burragorang	Almost certain	Minor	High	3D	262
319	Economic	Tourist and Recreational	Biloela Outdoor Education Group	Belanglo	Berrima	Almost certain	Minor	High	3D	177;84
320	Economic	Tourist and Recreational	Wooglemai Education Centre	Lakesland	Tahmoor	Almost certain	Minor	High	3D	177
321	Economic	Infrastructure	Sewer Pumping Stations - Hill Top		Hill Top	Almost certain	Minor	High	3D	212
322	Economic	Infrastructure	Sewer Pump Stations - Mittagong		Bowral	Almost certain	Minor	High	3D	212
323	Economic	Infrastructure	Sewer Pumping Station - Colo Vale		Hill Top	Almost certain	Minor	High	3D	212
324	Economic	Infrastructure	Sewer Pump Station - Bundanoon		Bundanoon	Almost certain	Minor	High	3D	212
325	Economic	Infrastructure	Water Pumping Station - Meryla		Robertson	Almost certain	Minor	High	3D	212
326	Economic	Infrastructure	Water Pumping Station - Medway		Berrima	Almost certain	Minor	High	3D	212
327	Human Settlement	Residential	Joadja Rural properties	Joadja	High Range	Almost certain	Minor	High	3D	289
328	Economic	Infrastructure	Pearce St, Elizabeth Way, Rocky Waterholes Rd - Hill Top	Pearce St, Elizabeth Way, Rocky Waterholes Rd - Hill Top	Hill Top	Almost certain	Minor	High	3D	287
329	Economic	Infrastructure	Wattle Ridge Road, West Parade - Hill Top	Wattle Ridge Road, West Parade - Hill Top	undefined	Almost certain	Minor	High	3D	287
330	Economic	Infrastructure	Wilson Drive	Colo Vale, Hill Top, Balmoral	Hill Top	Almost certain	Minor	High	3D	287
331	Economic	Infrastructure	APA Moomba-Sydney & Ethane High Pressure Gas Pipelines	Southern Highlands	Alpine; Appin; Berrima; Bowral; Bundanoon; Canyonleigh; Hill Top	Possible	Moderate	Medium	4	
332	Economic	Infrastructure	Mittagong Airstrip	Mittagong	Alpine	Unlikely	Major	Medium	4	292
333	Human Settlement	Residential	Yerrinbool Nth Rural	Yerrinbool	Alpine	Likely	Minor	Medium	4	42;139;149;290

Map										
Ref No.	Asset type	Asset sub type	Asset name	Asset Location	Display area	Likelihood	Consequence	Risk	Priority	Treatment number
334	Economic	Infrastructure	Elsmore Communications Tower	Canyonleigh	Canyonleigh	Unlikely	Major	Medium	4	300
335	Human Settlement	Residential	Rural Properties- Picton	Picton	Tahmoor	Likely	Minor	Medium	4	304;305
336	Economic	Tourist and Recreational	Goodmans Ford Tourist Facilities	Wombeyan Caves Rd Barillier	High Range	Likely	Minor	Medium	4	302
337	Cultural	Non Indigenous	Bowmans Historic site	Wollondilly Valley	High Range	Likely	Minor	Medium	4	302
338	Human Settlement	Residential	Alpine Rural (Forest)	Alpine	Alpine	Unlikely	Major	Medium	4	241;240;139
339	Economic	Infrastructure	Bundanoon Creek Dam Infrastructure	Green Hills Rd Werai	Berrima	Unlikely	Major	Medium	4	301
340	Human Settlement	Residential	Cecil Hoskins NR Burradoo - residential	Cecil Hoskins NR Precinct	Bowral	Likely	Minor	Medium	4	78;312
341	Human Settlement	Residential	Wingecarribee Reservoiur. Isolated properties	Burrawang/Kangaloon/G lennquarry	Robertson	Likely	Minor	Medium	4	291
342	Human Settlement	Residential	Isolated Rural Canyonleigh Nth Tugalong	Northern Tugalong Rd Canyonleigh	Canyonleigh	Unlikely	Major	Medium	4	77;76;257
343	Human Settlement	Residential	Rural Properties W of Tugalong Rd, Canyonleigh	Bangadilly, Wattle Flats & Nandi Rds	Canyonleigh	Unlikely	Major	Medium	4	77;178;76
344	Human Settlement	Residential	Isolated Rural _ Berrima	C Narial Nas	Berrima	Unlikely	Major	Medium	4	127;125;313;314
345	Human Settlement	Residential	Medway Village		Berrima	Unlikely	Major	Medium	4	125;127;299;315
346	Human Settlement	Residential	Isolated Rural Medway		Berrima	Unlikely	Major	Medium	4	127;125;299
347	Human Settlement	Residential	Appin Village	Appin	Appin	Possible	Moderate	Medium	4	133;134;303;307
348	Economic	Commercial Special Fire	Maldon Industrial Estate	Picton Rd, Maldon	Tahmoor	Unlikely	Major	Medium	4	295;308
349	Human Settlement	Protection	Queen Victoria Hospital	Thirlmere Way, Thirlmere	Tahmoor	Unlikely	Major	Medium	4	298
350	Economic	Infrastructure	Appin Sports Ground	Appin	Appin	Possible	Moderate	Medium	4	296
351	Economic	Commercial	Wonga Rd	Picton	Tahmoor	Likely	Minor	Medium	4	297;309
352	Human Settlement	Residential	Tahmoor West	Tahmoor	Tahmoor	Unlikely	Major	Medium	4	293
353	Economic	Mines	Tahmoor Xstrata Mine	Tahmoor	Tahmoor	Unlikely	Major	Medium	4	294;160
354	Human Settlement	Residential	Isolated properties Hatton's		Tahmoor	Unlikely	Major	Medium	4	5
355	Human Settlement	Residential	Rural Properties - Tahmoor	Tahmoor	Tahmoor	Likely	Minor	Medium	4	293;306
356	Economic	Tourist and	Berrima Scout Camp	Apple Street Berrima	Berrima	Likely	Minor	Medium	4	310

Map										
Ref No.	Asset type	Asset sub type	Asset name	Asset Location	Display area	Likelihood	Consequence	Risk	Priority	Treatment number
1101	7 locot type	Recreational	7.000t Humo	7,0001 20041011	Diopiny aron	Linomicou	Concoquence	HOR	1 Honey	Troutinone number
		Tourist and	Camp Wombaroo	Wombeyan Caves						
357	Economic	Recreational	Outdoor Education	Road, High Range	High Range	Likely	Minor	Medium	4	177
250		Drinking Water	Medway Dam Water		Damina	Lileabe	Minan	NA a alicensa	,	202
358	Economic	Catchment Tourist and	Supply Gibbergunyah		Berrima	Likely	Minor	Medium	4	262
359	Economic	Recreational	Recreation		Bowral	Likely	Minor	Medium	4	260
	Human	. 100.001.01.01	Orangeville/Werombi		20					
360	Settlement	Other	RFB Station		Werombi	Likely	Minor	Medium	4	255
	Human									
361	Settlement	Other	Oakdale RFB Station		The Oaks	Likely	Minor	Medium	4	255
362	Human Settlement	Other	Lakesland RFB Station		Tahmoor	Likely	Minor	Medium	4	255
- 002	Human	Guioi	Editoriana III B Ciation		Tariffee	Likoly	IVIIII OI	Wodiam		200
363	Settlement	Other	Yanderra RFB Station		Tahmoor	Likely	Minor	Medium	4	255
	Human									
364	Settlement	Other	Alpine RFB Station		Alpine	Likely	Minor	Medium	4	215
365	Human Settlement	Other	Woodlands RFB Station		Bowral	Likely	Minor	Medium	4	215
303	Human	Other	Woodiands IXI D Station		Dowiai	Likely	IVIIIIOI	Medium	4	213
366	Settlement	Other	Wollondilly RFB Station		High Range	Likely	Minor	Medium	4	215
	Human									
367	Settlement	Other	Mandemar RFB Station		High Range	Likely	Minor	Medium	4	215
368	Economic	Drinking Water Catchment	Wingecarribee Precinct	Sheepwash Road Kangaloon	Robertson	Unlikely	Major	Medium	4	262
300	Economic	Catchinient	Wingecambee Frecinci	Kangaloon	Robertson	Utilikely	iviajoi	Medium	4	202
369	Economic	Mines	BHP - Power substation		Appin	Likely	Minor	Medium	4	183
070	F	Tourist and	Mitter was a Coalf Olash		D	1.9	N. diamana	NA - diama	,	044
370	Economic	Recreational Tourist and	Mittagong Golf Club		Bowral	Likely	Minor	Medium	4	311
371	Economic	Recreational	Irons Mine Oval		Bowral	Likely	Minor	Medium	4	265
		Tourist and	Lake Alexandra Picnic							
372	Economic	Recreational	area		Bowral	Likely	Minor	Medium	4	265
373	Economic	Infrastructure	Berrima Road, Berrima	Berrima Road, Berrima	Berrima	Likely	Minor	Medium	4	287
3.0	Human								İ .	-
374	Settlement	Residential	Bowral North		Bowral	Unlikely	Major	Medium	4	80;179;79;180
		Tourist and	7 0 :							477
375	Economic	Recreational	Zen Oasis	Medway	Berrima	Likely	Minor	Medium	4	177
376	Economic	Agricultural	Arthursleigh	Big Hill	Canyonleigh	Likely	Minor	Medium	4	77
0.7-		Drinking Water	Water Reservoir -	., .						
377	Economic	Catchment Tourist and	Medium	Various	Bowral	Possible	Moderate	Medium	4	
378	Economic	Recreational	Bowral Pistol Club		Berrima	Likely	Minor	Medium	4	316
0,0	Human	1 toologional	Elizabeth Macarthur	Woodbridge Road	25mma	Linoiy	1,111101	modium	1	
379	Settlement	Other	Agriculture Institute	Menangle	The Oaks	Likely	Minor	Medium	4	317;318

Map										
Ref No.	Asset type	Asset sub type	Asset name	Asset Location	Display area	Likelihood	Consequence	Risk	Priority	Treatment number
000	F	lu for a torrest or a	Kells Creek Road,	Marada a	Danmal	Lillanda	N 45	NA - diam-		007
380	Economic	Infrastructure	Woodlands	Woodlands	Bowral	Likely	Minor	Medium	4	287
381	Economic	Infrastructure	Old Hume Highway - Alpine/Yerrinbool	Old Hume Highway - Alpine/Yerrinbool	Alpine	Likely	Minor	Medium	4	287
382	Economic	Infrastructure	Various Roads, Yerrinbool	Cascade Ave, Links Ave, Western Rd, Sierra St	Alpine	Likely	Minor	Medium	4	287
383	Economic	Infrastructure	Braemar Avenue, Braemar	Braemar Avenue, Braemar	Alpine	Likely	Minor	Medium	4	287
384	Economic	Infrastructure	Wombeyan Caves Road, High Range	Wombeyan Caves Road, High Range	High Range	Likely	Minor	Medium	4	287
385	Economic	Infrastructure	Oxley Drive, Mittagong	Oxley Drive, Mittagong	Bowral	Likely	Minor	Medium	4	49;47
386	Economic	Infrastructure	Diamond Fields Road, Mittagong	Diamond Fields Road, Mittagong	Bowral	Likely	Minor	Medium	4	287
387	Economic	Infrastructure	Teudts Road, Penrose	Teudts Road, Penrose	Bundanoon	Likely	Minor	Medium	4	287
388	Economic	Infrastructure	Kareela Road, Penrose Road, Penrose/Wingello	Kareela Road, Penrose Road, Penrose/Wingello	Bundanoon	Likely	Minor	Medium	4	287
389	Economic	Infrastructure	Murrimba Road, Bumballa Road, Wingello	Murrimba Road, Bumballa Road, Wingello	Bundanoon	Likely	Minor	Medium	4	287
390	Environment	Vulnerable	Deane's Paperbark		Appin	Likely	Minor	Medium	4	
391	Environment	Vulnerable	Epacris purpurascens var. purpurascens		Appin	Likely	Minor	Medium	4	
392	Environment	Vulnerable	Small-flower Grevillea		Tahmoor	Likely	Minor	Medium	4	
393	Environment	Vulnerable	Grevillea parviflora subsp. parviflora		Tahmoor	Likely	Minor	Medium	4	
394	Environment	Vulnerable	Black Gum		Berrima	Likely	Minor	Medium	4	
395	Economic	Tourist and Recreational	Tugalong Station	Northern end of Tugalong Rd Canyonleigh	Canyonleigh	Unlikely	Moderate	Low	NA	178;320
200	Human	Decidential	Rural Residential Foxgrove Rd	Foxgrove Rd	Conventaigh	Lindikaly	Moderate	Law	NA	77.470.76
396	Settlement Human	Residential	Canyonleigh	Canyonleigh	Canyonleigh	Unlikely	Moderate	Low	NA	77;178;76
397	Settlement	Residential	New Berrima		Berrima	Unlikely	Moderate	Low	NA	125;127;299;270;328;329
398	Human Settlement	Residential	The Oaks Village	The Oaks	The Oaks	Unlikely	Minor	Low	NA	135;327
399	Human Settlement	Residential	Thirlmere	Thirlmere	Tahmoor	Unlikely	Moderate	Low	NA	298;6;321;326
400	Human Settlement	Residential	Bargo East		Tahmoor	Unlikely	Minor	Low	NA	103;113;160;212

Map										
Ref No.	Asset type	Asset sub type	Asset name	Asset Location	Display area	Likelihood	Consequence	Risk	Priority	Treatment number
401	Human Settlement	Residential	Rural Properties Theresa Park		Werombi	Unlikely	Moderate	Low	NA	322
402	Human Settlement	Residential	Rural Properties Mount Hunter		The Oaks	Unlikely	Moderate	Low	NA	323
403	Human Settlement	Residential	Rural Properties Menangle		The Oaks	Unlikely	Moderate	Low	NA	274
404	Human Settlement	Residential	Camden Park Residential		The Oaks	Unlikely	Moderate	Low	NA	324
405	Human Settlement	Residential	Picton Residential	Picton	Tahmoor	Unlikely	Moderate	Low	NA	319
406	Economic	Infrastructure	330Kv East NS		Appin	Unlikely	Moderate	Low	NA	91
407	Human Settlement	Residential	Brownlow Hill		Werombi	Unlikely	Moderate	Low	NA	325
408	Human Settlement	Special Fire Protection	Douglas Pk Primary School	Douglas Park	Tahmoor	Unlikely	Moderate	Low	NA	136
409	Human Settlement	Special Fire Protection	Robertson Public School	47- 53 Hoddle Street, Robertson	Robertson	Unlikely	Moderate	Low	NA	109
410	Human Settlement	Special Fire Protection	Exeter Public School	School Lane, Exeter	Berrima	Unlikely	Moderate	Low	NA	109
411	Human Settlement	Special Fire Protection	Berrima Public School	Oxley Street, Berrima	Berrima	Unlikely	Moderate	Low	NA	109
412	Human Settlement	Other	Pheasants Nest RFB Station		Tahmoor	Unlikely	Minor	Low	NA	255
413	Human Settlement	Special Fire Protection	Chevalier College	Charlotte Street Bowral	Bowral	Unlikely	Moderate	Low	NA	109
414	Human Settlement	Special Fire Protection	Oxley College	Railway Parade, Bowral	Bowral	Unlikely	Moderate	Low	NA	109
415	Human Settlement	Special Fire Protection	Tudor House School	Illawarra Highway, Moss Vale	Bowral	Unlikely	Moderate	Low	NA	109
416	Human Settlement	Special Fire Protection	Mittagong Pre School		Bowral	Unlikely	Moderate	Low	NA	109
417	Economic	Drinking Water Catchment	Water Reservoir - Low	Various	Bowral; Robertson	Unlikely	Moderate	Low	NA	
418	Economic	Infrastructure	AGL Gas assets	Wollondilly LGA	The Oaks	Unlikely	Moderate	Low	NA	
0	Cultural	Aboriginal Significance	Cultural Asset	Wingecarribee LGA	undefined	Likely	Catastrophic	Extreme	1B	
0	Cultural	Aboriginal Significance	Cultural Asset	Wollondilly LGA	undefined	Likely	Catastrophic	Extreme	1B	
0	Cultural	Aboriginal Significance	Cultural Asset	Wingecarribee LGA	undefined	Likely	Catastrophic	Extreme	1B	
0	Cultural	Aboriginal Significance	Cultural Asset	Wollondilly LGA	undefined	Likely	Catastrophic	Extreme	1B	
0	Environment	Endangered	Shale Sandstone Transition Forest EEC		undefined	Likely	Major	Very High	2A	

Map Ref										
No.	Asset type	Asset sub type	Asset name	Asset Location	Display area	Likelihood	Consequence	Risk	Priority	Treatment number
0	Environment	Endangered	Cumberland Plain Woodland EEC		undefined	Likely	Major	Very High	2A	
0	Environment	Endangered	Robertson Basalt Tall Open Forest EEC		undefined	Likely	Major	Very High	2A	
0	Environment	Endangered	Southern Highlands Shale Woodlands EEC		undefined	Likely	Major	Very High	2A	
0	Environment	Endangered	Southern Highlands Shale Forest EEC		undefined	Likely	Major	Very High	2A	
0	Cultural	Aboriginal Significance	Cultural Asset	Wollondilly LGA	undefined	Likely	Major	Very High	2A	
0	Cultural	Aboriginal Significance	Cultural Asset	Wollondilly LGA	undefined	Likely	Moderate	High	3A	
0	Cultural	Aboriginal Significance	Cultural Asset	Wingecarribee LGA	undefined	Likely	Moderate	High	3A	
0	Cultural	Aboriginal Significance	Cultural Asset	Wollondilly LGA	undefined	Likely	Moderate	High	3A	
0	Cultural	Aboriginal Significance	Cultural Asset	Wollondilly LGA	undefined	Likely	Moderate	High	3A	
0	Environment	Endangered	Peatlands & Swamps of SE Highlands EEC		undefined	Unlikely	Catastrophic	High	3C	
0	Economic	Drinking Water Catchment	Rain Gauge Sites	Warragamba Catchment	Burragorang; Yerranderie	Almost certain	Minor	High	3D	262
0	Cultural	Non Indigenous	Wingecarribee Cemeteries	Wingecarribee	undefined	Almost certain	Minor	High	3D	288
0	Economic	Infrastructure	APA Group Assets	Various	undefined	Unlikely	Major	Medium	4	
0	Economic	Infrastructure	Meryla Road, Meryla	Meryla Road, Meryla	undefined	Likely	Minor	Medium	4	287
0	Economic	Infrastructure	Nowra Road, Fitzroy Falls	Nowra Road, Fitzroy Falls	undefined	Likely	Minor	Medium	4	287

Appendix 3 Wollondilly/ Wingecarribee Bush Fire Risk Management Plan Treatment Register

Priority (Risk Rating)	Ass et ID	Asset Name	Class	Strategy	Tr. ID	Action Description	Responsible Agencies	Other RA	Support Agencies	Other SA	1617	1718	1819	1920	2021	2122
				Community Education	2	Conduct Community Engagement	OEH		RFS			[1718]	[1819]	[1920]	[2021]	[2122]
					1	Inspect APZ annually and maintain as required	OEH		CA			[1718]	[1819]	[1920]	[2021]	[2122]
				Hazard Reduction	13	Conduct Hazard Reduction Burning	OEH					[1718]	[1819]	[1920]	[2021]	[2122]
	1	Yerranderie Historic Village	Human Settlement	reduction	30	Inspect APZ annually and maintain as required	LGA;Other	Wollondilly Council				[1718]	[1819]	[1920]	[2021]	[2122]
				Ignition Management	3	Lock gates and perform regular patrols	CA		OEH			[1718]	[1819]	[1920]	[2021]	[2122]
					15	Maintain fire trails	OEH		CA			[1718]	[1819]	[1920]	[2021]	[2122]
				Preparedness	29	Maintain fire trails	LGA;Other	Wollondilly Council				[1718]	[1819]	[1920]	[2021]	[2122]
				Community Education	5	Conduct Community Engagement	RFS					[1718]	[1819]	[1920]	[2021]	[2122]
					7	Conduct Hazard Reduction Burning	OEH		RFS			[1718]	[1819]	[1920]	[2021]	[2122]
				Hazard Reduction	21	Conduct Hazard Reduction Burning	RFS		Private				[1819]	[1920]	[2021]	[2122]
	2	Nattai Village	Human Settlement	Reduction	31	Inspect APZ annually and maintain as required	OEH		CA				[1819]	[1920]	[2021]	[2122]
				Duran and duran	17	Maintain fire trails	OEH) A (II I'II				[1718]	[1819]	[1920]	[2021]	[2122]
				Preparedness	35	Prepare evacuation plan	Police;Other	Wollondilly LEMC	RFS			[1718]	[1819]	[1920]	[2021]	[2122]
1A (Extreme)				Property Planning	24	Review Community Protection Plan	RFS		10.5				[1819]	[1920]		[2122]
(Extreme)				Community Education	9	Conduct Community Engagement	FRNSW					[1718]	[1819]	[1920]	[2021]	[2122]
		Marragamba	Human	Hazard Reduction	10	Conduct Hazard Reduction Burning	CA		FRNSW; RFS			[1718]	[1819]	[1920]	[2021]	[2122]
	3	Warragamba Village	Settlement	Preparedness	18	Maintain fire trails	LGA;Other	Wollondilly Council				[1718]	[1819]	[1920]	[2021]	[2122]
					36	Maintain fire trails	OEH					[1718]	[1819]	[1920]	[2021]	[2122]
				Property Planning	16	Establish & maintain NSWFB Community Fire Units	FRNSW					[1718]	[1819]	[1920]	[2021]	[2122]
				Community Education	8	Conduct Community Engagement	RFS					[1718]	[1819]	[1920]	[2021]	[2122]
					19	Conduct Hazard Reduction Burning	OEH		RFS			[1718]	[1819]	[1920]	[2021]	[2122]
				Hazard Reduction	28	Inspect APZ annually and maintain as required	LGA;Other	Wollondilly Council				[1718]	[1819]	[1920]	[2021]	[2122]
	4	Buxton Village	Human		32	Conduct Hazard Reduction Burning	LGA;Other	Wollondilly Council	RFS			[1718]	[1819]	[1920]	[2021]	[2122]
		Danton vinage	Settlement		6	Implement SWS and Blue Hydrant Marker programme	RFS		Other	Sydney Water		[1718]	[1819]	[1920]	[2021]	[2122]
				Dranaradnass	15	Maintain fire trails	OEH		CA			[1718]	[1819]	[1920]	[2021]	[2122]
				Preparedness	27	Maintain fire trails	LGA;Other	Wollondilly Council				[1718]	[1819]	[1920]	[2021]	[2122]
					35	Prepare evacuation plan	Police;Other	Wollondilly	RFS			[1718]	[1819]	[1920]	[2021]	[2122]

Priority (Risk Rating)	Ass et ID	Asset Name	Class	Strategy	Tr. ID	Action Description	Responsible Agencies	Other RA	Support Agencies	Other SA	1617	1718	1819	1920	2021	2122
								LEMC								
				Property Planning	25	Develop Community Protection Plan	RFS					[1718]		[1920]		[2122]
				Community Education	12	Conduct Community Engagement	OEH		RFS			[1718]	[1819]	[1920]	[2021]	[2122]
	5	Isolated properties-	Human	Hazard Reduction	11	Conduct Hazard Reduction Burning	OEH		RFS			[1718]	[1819]	[1920]	[2021]	[2122]
		Kings Tableland	Settlement	Ignition Management	4	Develop & Implement fire tower roster	CA		RFS			[1718]	[1819]	[1920]	[2021]	[2122]
				Preparedness	15	Maintain fire trails	OEH		CA			[1718]	[1819]	[1920]	[2021]	[2122]
				Community Education	5	Conduct Community Engagement	RFS					[1718]	[1819]	[1920]	[2021]	[2122]
					20	Conduct Hazard Reduction Burning	OEH		RFS			[1718]	[1819]	[1920]	[2021]	[2122]
		Isolated	Human	Hazard Reduction	21	Conduct Hazard Reduction Burning	RFS		Private				[1819]	[1920]	[2021]	[2122]
	6	properties- Oakdale	Settlement	Reduction	33	Conduct Hazard Reduction Burning	LGA;Other	Wollondilly Council	RFS				[1819]	[1920]	[2021]	[2122]
					23	Maintain fire trails	OEH						[1819]	[1920]	[2021]	[2122]
				Preparedness	35	Prepare evacuation plan	Police;Other	Wollondilly LEMC	RFS			[1718]	[1819]	[1920]	[2021]	[2122]
				Community Education	8	Conduct Community Engagement	RFS					[1718]	[1819]	[1920]	[2021]	[2122]
	7	Rural properties-	Human	Hazard	22	Inspect APZ annually and maintain as required	LGA;Other	Wollondilly Council				[1718]	[1819]	[1920]	[2021]	[2122]
	,	Couridjah	Settlement	Reduction	26	Conduct Hazard Reduction Burning	RFS					[1718]	[1819]	[1920]	[2021]	[2122]
				Preparedness	35	Prepare evacuation plan	Police;Other	Wollondilly LEMC	RFS			[1718]	[1819]	[1920]	[2021]	[2122]
				Ignition	3	Lock gates and perform regular patrols	CA		OEH			[1718]	[1819]	[1920]	[2021]	[2122]
	8	Sydney Water	Economic	Management	4	Develop & Implement fire tower roster	CA		RFS			[1718]	[1819]	[1920]	[2021]	[2122]
		Catchment		Preparedness	14	Maintain fire trails	CA		OEH				[1819]	[1920]	[2021]	[2122]
				Frepareuriess	34	Maintain fire trails	OEH		CA				[1819]	[1920]	[2021]	[2122]
			Cultural Heritage													
	0	Cultural Asset	Cultural Heritage													
				Community Education	38	Conduct Community Engagement	RFS		OEH			[1718]	[1819]	[1920]	[2021]	[2122]
1B (Extreme)				Hazard Reduction	37	Conduct Hazard Reduction Burning	OEH		CA;RFS			[1718]	[1819]	[1920]	[2021]	[2122]
	9	Darkes Forest Residential	Human Settlement	Ignition Management	4	Develop & Implement fire tower roster	CA		RFS			[1718]	[1819]	[1920]	[2021]	[2122]
				Preparedness	35	Prepare evacuation plan	Police;Other	Wollondilly LEMC	RFS			[1718]	[1819]	[1920]	[2021]	[2122]
				i repareuriess	39	Maintain fire trails	OEH		CA			[1718]	[1819]	[1920]	[2021]	[2122]

Priority (Risk Rating)	Ass et ID	Asset Name	Class	Strategy	Tr. ID	Action Description	Responsible Agencies	Other RA	Support Agencies	Other SA	1617	1718	1819	1920	2021	2122
				Property Planning	65	Review Community Protection Plan	RFS		RFS			[1718]	[1819]	[1920]	[2021]	[2122]
	10	Mt Gibraltar	Economic	Hazard	47	Conduct Hazard Reduction Burning	LGA;Other	Wingecarribee Council	FRNSW; RFS			[1718]	[1819]	[1920]	[2021]	[2122]
	10	Communicatio n Towers	Economic	Reduction	49	Inspect APZ annually and maintain as required	LGA;Other	Wingecarribee Council				[1718]	[1819]	[1920]	[2021]	[2122]
				Community Education	40	Conduct Community Engagement	RFS					[1718]	[1819]	[1920]	[2021]	[2122]
				Hazard	63	Conduct Hazard Reduction Burning	OEH		RFS			[1718]	[1819]	[1920]	[2021]	[2122]
	11	Yerrinbool Village W	Human Settlement	Reduction	82	Conduct Hazard Reduction Burning	LGA;Other	Wingecarribee LGA	RFS			[1718]	[1819]	[1920]	[2021]	[2122]
		3		Preparedness	81	Prepare evacuation plan	Police;Other	Wingecarribee LEMC	RFS			[1718]	[1819]	[1920]	[2021]	[2122]
				Property Planning	66	Develop Community Protection Plan	RFS					[1718]		[1920]	[2021]	
				Community Education	59	Conduct Community Engagement	RFS		CA;LGA; OEH; Private			[1718]	[1819]	[1920]	[2021]	[2122]
				Hazard	48	Inspect APZ annually and maintain as required	TICL;LGA; OEH;Other	Wingecarribee Council				[1718]	[1819]	[1920]	[2021]	[2122]
		Balmoral	Human	Reduction	63	Conduct Hazard Reduction Burning	OEH		RFS			[1718]	[1819]	[1920]	[2021]	[2122]
	12	Village	Settlement		58	Maintain fire trails	TI CL		RFS			[1718]	[1819]	[1920]	[2021]	[2122]
				Preparedness	60	Maintain fire trails	OEH		RFS			[1718]	[1819]	[1920]	[2021]	[2122]
					81	Prepare evacuation plan	Police;Other	Wingecarribee LEMC	RFS			[1718]	[1819]	[1920]	[2021]	[2122]
				Property Planning	67	Develop Community Protection Plan	RFS		RFS			[1718]	[1819]	[1920]	[2021]	[2122]
				Community Education	42	Conduct Community Engagement	RFS		LGA;OE H			[1718]	[1819]	[1920]	[2021]	[2122]
					41	Conduct Hazard Reduction Burning	OEH		RFS			[1718]	[1819]	[1920]	[2021]	[2122]
				Hazard	48	Inspect APZ annually and maintain as required	TICL;LGA; OEH;Other	Wingecarribee Council				[1718]	[1819]	[1920]	[2021]	[2122]
				Reduction	61	Conduct Hazard Reduction Burning	RFS		Private			[1718]	[1819]	[1920]	[2021]	[2122]
	13	Hill Top Village	Human Settlement		83	Conduct Hazard Reduction Burning	LGA;Other	Wingecarribee	RFS			[1718]	[1819]	[1920]	[2021]	[2122]
		-			62	Maintain fire trails	TI CL ;LGA;OEH; Private;Other	Wingecarribee Council	RFS			[1718]	[1819]	[1920]	[2021]	[2122]
					81	Prepare evacuation plan	Police;Other	Wingecarribee LEMC	RFS			[1718]	[1819]	[1920]	[2021]	[2122]
				Property Planning	65	Review Community Protection Plan	RFS		RFS			[1718]	[1819]	[1920]	[2021]	[2122]
		Hill Ton	Human	Community Education	42	Conduct Community Engagement	RFS		LGA; OEH			[1718]	[1819]	[1920]	[2021]	[2122]
	14	Hill Top - Rural	Human Settlement	Hazard	41	Conduct Hazard Reduction Burning	OEH		RFS			[1718]	[1819]	[1920]	[2021]	[2122]
				Reduction	48	Inspect APZ annually and maintain	TI	Wingecarribee				[1718]	[1819]	[1920]	[2021]	[2122]

Priority (Risk Rating)	Ass et ID	Asset Name	Class	Strategy	Tr. ID	Action Description	Responsible Agencies	Other RA	Support Agencies	Other SA	1617	1718	1819	1920	2021	2122
						as required	CL;LGA;OEH; Other	Council								
					61	Conduct Hazard Reduction Burning	RFS		Private			[1718]	[1819]	[1920]	[2021]	[2122]
				Community Education	44	Conduct Community Engagement	RFS		OEH; Private			[1718]	[1819]	[1920]	[2021]	[2122]
				Hazard	41	Conduct Hazard Reduction Burning	OEH		RFS			[1718]	[1819]	[1920]	[2021]	[2122]
		0.1.1/1	l	Reduction	43	Conduct Hazard Reduction Burning	RFS		Private; RFS			[1718]	[1819]	[1920]	[2021]	[2122]
	15	Colo Vale Village	Human Settlement	Preparedness	62	Maintain fire trails	TI CL;LGA;OEH; Private;Other	Wingecarribee Council	RFS			[1718]	[1819]	[1920]	[2021]	[2122]
					81	Prepare evacuation plan	Police;Other	Wingecarribee LEMC	RFS			[1718]	[1819]	[1920]	[2021]	[2122]
				Property Planning	68	Develop Community Protection Plan	RFS		RFS			[1718]	[1819]		[2021]	[2122]
	16	Crawfords Road Colo	Human	Community Education	42	Conduct Community Engagement	RFS		LGA; OEH			[1718]	[1819]	[1920]	[2021]	[2122]
	10	Vale - Rural	Settlement	Hazard Reduction	41	Conduct Hazard Reduction Burning	OEH		RFS			[1718]	[1819]	[1920]	[2021]	[2122]
				Community Education	46	Conduct Community Engagement	FRNSW		LGA			[1718]	[1819]	[1920]	[2021]	[2122]
	17	Sunset Point Drive.	Human	Hazard	73	Inspect APZ annually and maintain as required	LGA;Other	Wingecarribee Council				[1718]	[1819]	[1920]	[2021]	[2122]
	17	Mittagong	Settlement	Reduction	75	Conduct Hazard Reduction Burning	LGA;Other	Wingecarribee Council	FRNSW; RFS			[1718]	[1819]	[1920]	[2021]	[2122]
				Preparedness	74	Maintain fire trails	LGA;Other	Wingecarribee Council				[1718]	[1819]	[1920]	[2021]	[2122]
				Community Education	46	Conduct Community Engagement	FRNSW		LGA			[1718]	[1819]	[1920]	[2021]	[2122]
		Malley /			45	Conduct Hazard Reduction Burning	RFS		TI CL;LGA			[1718]	[1819]	[1920]	[2021]	[2122]
	18	Welby/ Boxvale Residential	Human Settlement	Hazard Reduction	73	Inspect APZ annually and maintain as required	LGA;Other	Wingecarribee Council				[1718]	[1819]	[1920]	[2021]	[2122]
		Residential			75	Conduct Hazard Reduction Burning	LGA;Other	Wingecarribee Council	FRNSW; RFS			[1718]	[1819]	[1920]	[2021]	[2122]
				Preparedness	74	Maintain fire trails	LGA;Other	Wingecarribee Council				[1718]	[1819]	[1920]	[2021]	[2122]
				Community Education	44	Conduct Community Engagement	RFS		OEH; Private			[1718]	[1819]	[1920]	[2021]	[2122]
	10	Crags & Kells	Human	Hazard	43	Conduct Hazard Reduction Burning	RFS		Private; RFS			[1718]	[1819]	[1920]	[2021]	[2122]
	19	Woodlands	Creek - Settlement Reduction	45	Conduct Hazard Reduction Burning	RFS		TI CL;LGA			[1718]	[1819]	[1920]	[2021]	[2122]	
	Preparedness	Preparedness	80	Maintain fire trails	LGA;Other	Wingecarribee Council				[1718]	[1819]	[1920]	[2021]	[2122]		
	00	Freestone	Foon	Hazard	50	Conduct Hazard Reduction Burning	TI CL		Private; RFS				[1819]	[1920]	[2021]	[2122]
	20	Communicatio ns Towers	Economic	Reduction	51	Inspect APZ annually and maintain as required	TI CL;Private		RFS				[1819]	[1920]	[2021]	[2122]

Priority (Risk Rating)	Ass et ID	Asset Name	Class	Strategy	Tr. ID	Action Description	Responsible Agencies	Other RA	Support Agencies	Other SA	1617	1718	1819	1920	2021	2122
				Preparedness	64	Maintain fire trails	Private		RFS				[1819]	[1920]	[2021]	[2122]
				Community Education	53	Conduct Community Engagement	RFS		Private			[1718]	[1819]	[1920]	[2021]	[2122]
				Hazard	52	Conduct Hazard Reduction Burning	TI CL		OEH; RFS			[1718]	[1819]	[1920]	[2021]	[2122]
				Reduction	70	Conduct Hazard Reduction Burning	RFS		Private			[1718]	[1819]	[1920]	[2021]	[2122]
	21	Yanderra Village	Human Settlement		6	Implement SWS and Blue Hydrant Marker programme	RFS		Other	Sydney Water		[1718]	[1819]	[1920]	[2021]	[2122]
				Preparedness	35	Prepare evacuation plan	Police;Other	Wollondilly LEMC	RFS			[1718]	[1819]	[1920]	[2021]	[2122]
					56	Maintain fire trails	TI CL					[1718]	[1819]	[1920]	[2021]	[2122]
				Property Planning	69	Develop Community Protection Plan	RFS		RFS			[1718]	[1819]	[1920]		[2122]
				Community Education	54	Conduct Community Engagement	RFS					[1718]	[1819]	[1920]	[2021]	[2122]
	22	Silverdale Road.	Human	Hazard	55	Conduct Hazard Reduction Burning	RFS		FRNSW; Private			[1718]	[1819]	[1920]	[2021]	[2122]
	22	Silverdale	Settlement	Reduction	71	Inspect APZ annually and maintain as required	LGA;Other	Wollondilly Council	CA;TI CL			[1718]	[1819]	[1920]	[2021]	[2122]
				Property Planning	57	Establish & maintain NSWFB Community Fire Units	FRNSW					[1718]	[1819]	[1920]	[2021]	[2122]
				Community Education	5	Conduct Community Engagement	RFS					[1718]	[1819]	[1920]	[2021]	[2122]
		New			20	Conduct Hazard Reduction Burning	OEH		RFS			[1718]	[1819]	[1920]	[2021]	[2122]
	23	Jerusalem Rd-	Human Settlement	Hazard Reduction	21	Conduct Hazard Reduction Burning	RFS		Private				[1819]	[1920]	[2021]	[2122]
		Oakdale		reduction	72	Inspect APZ annually and maintain as required	LGA;Other	Wollondilly Council				[1718]	[1819]	[1920]	[2021]	[2122]
				Preparedness	15	Maintain fire trails	OEH		CA			[1718]	[1819]	[1920]	[2021]	[2122]
		Rural Properties	Human	Community Education	77	Conduct Community Engagement	RFS		OEH			[1718]	[1819]	[1920]	[2021]	[2122]
	24	Canyonleigh & Sth Tugalong Rds	Settlement	Hazard Reduction	76	Conduct Hazard Reduction Burning	RFS		Private			[1718]	[1819]	[1920]	[2021]	[2122]
				Hazard	84	Conduct Hazard Reduction Burning	FCNSW						[1819]	[1920]	[2021]	[2122]
	25	Moss Vale Management	Economic	Reduction	85	Inspect APZ annually and maintain as required	FCNSW						[1819]	[1920]	[2021]	[2122]
	25	Area Plantation	LCOHOITIC	Ignition Management	94	Develop & Implement fire tower roster	FCNSW						[1819]	[1920]	[2021]	[2122]
1C (Extreme)				Preparedness	93	Maintain fire trails	FCNSW						[1819]	[1920]	[2021]	[2122]
(Extromo)	26	Windmill Hill Properties	Cultural Heritage	Hazard Reduction	90	Inspect APZ annually and maintain as required	CA		OEH				[1819]	[1920]	[2021]	[2122]
	27	Broughton Pass Weir	Economic	Hazard Reduction	89	Inspect APZ annually and maintain as required	CA						[1819]	[1920]	[2021]	[2122]
	28	Warragamba Dam Precinct	Economic	Hazard Reduction	88	Inspect APZ annually and maintain as required	CA						[1819]	[1920]	[2021]	[2122]

Priority (Risk Rating)	Ass et ID	Asset Name	Class	Strategy	Tr. ID	Action Description	Responsible Agencies	Other RA	Support Agencies	Other SA	1617	1718	1819	1920	2021	2122
	29	Deep Water Pumping Station	Economic	Hazard Reduction	88	Inspect APZ annually and maintain as required	CA						[1819]	[1920]	[2021]	[2122]
				Community Education	12	Conduct Community Engagement	OEH		RFS			[1718]	[1819]	[1920]	[2021]	[2122]
	30	Isolated properties	Human	Hazard Reduction	11	Conduct Hazard Reduction Burning	OEH		RFS			[1718]	[1819]	[1920]	[2021]	[2122]
	30	Bindook Highlands	Settlement	Ignition Management	4	Develop & Implement fire tower roster	CA		RFS			[1718]	[1819]	[1920]	[2021]	[2122]
				Preparedness	15	Maintain fire trails	OEH		CA			[1718]	[1819]	[1920]	[2021]	[2122]
		Isolated		Community Education	86	Conduct Community Engagement	OEH		RFS			[1718]	[1819]	[1920]		[2122]
	31	property The Den	Human Settlement	Hazard Reduction	98	Inspect SFAZ & maintain as required	RFS					[1718]	[1819]	[1920]	[2021]	[2122]
		Boil		Preparedness	15	Maintain fire trails	OEH		CA			[1718]	[1819]	[1920]	[2021]	[2122]
				Community Education	87	Conduct Community Engagement	RFS		Private			[1718]	[1819]	[1920]	[2021]	[2122]
	20	Rural	Human	Hazard	92	Conduct Hazard Reduction Burning	RFS		OEH; Private			[1718]	[1819]	[1920]	[2021]	[2122]
	32	properties- Lakesland	Settlement	Reduction	95	Inspect APZ annually and maintain as required	LGA;Other	Wollondilly Council				[1718]	[1819]	[1920]	[2021]	[2122]
				Preparedness	6	Implement SWS and Blue Hydrant Marker programme	RFS		Other	Sydney Water		[1718]	[1819]	[1920]	[2021]	[2122]
	33	Nepean Precinct	Economic	Hazard Reduction	97	Inspect APZ annually and maintain as required	CA		OEH				[1819]	[1920]	[2021]	[2122]
	34	Avon Dam Precinct	Economic	Hazard Reduction	97	Inspect APZ annually and maintain as required	CA		OEH				[1819]	[1920]	[2021]	[2122]
	35	B88 Picton Road	Economic	Hazard Reduction	96	Inspect APZ annually and maintain as required	RMS						[1819]	[1920]	[2021]	[2122]
	36	B69 Appin Road	Economic	Hazard Reduction	96	Inspect APZ annually and maintain as required	RMS						[1819]	[1920]	[2021]	[2122]
	37	330KV lines Wingecarribee	Economic	Hazard Reduction	91	Inspect APZ annually and maintain as required	Other	Integral, Endeavour, Transgrid					[1819]	[1920]	[2021]	[2122]
	38	Gyrostemon thesioides	Environmental													
	39	Solanum amourense	Environmental													
		Cultural Asset	Cultural Heritage													
2A (Very	0	Cumberland Plain Woodland EEC	Environmental													
High)		Robertson Basalt Tall Open Forest EEC	Environmental													
		Shale	Environmental													

Priority (Risk Rating)	Ass et ID	Asset Name	Class	Strategy	Tr. ID	Action Description	Responsible Agencies	Other RA	Support Agencies	Other SA	1617	1718	1819	1920	2021	2122
		Sandstone Transition Forest EEC														
		Southern Highlands Shale Forest EEC	Environmental													
		Southern Highlands Shale Woodlands EEC	Environmental													
				Community Education	99	Conduct Community Engagement	FRNSW		LGA			[1718]	[1819]	[1920]	[2021]	[2122]
	40	Mt Gibraltar Mittagong -	Human	Hazard	47	Conduct Hazard Reduction Burning	LGA;Other	Wingecarribee Council	FRNSW; RFS			[1718]	[1819]	[1920]	[2021]	[2122]
	40	residential	Settlement	Reduction	49	Inspect APZ annually and maintain as required	LGA;Other	Wingecarribee Council				[1718]	[1819]	[1920]	[2021]	[2122]
				Preparedness	137	Maintain fire trails	LGA;Other	Wingecarribee Council				[1718]	[1819]	[1920]	[2021]	[2122]
				Community Education	42	Conduct Community Engagement	RFS		LGA;OE H			[1718]	[1819]	[1920]	[2021]	[2122]
		Warmin basal	I I home and		138	Conduct Hazard Reduction Burning	LGA;Other	Wingecarribee Council	OEH;RF S			[1718]	[1819]	[1920]	[2021]	[2122]
	41	Yerrinbool Village N/E	Human Settlement	Hazard Reduction	139	Conduct Hazard Reduction Burning	OEH		RFS			[1718]	[1819]	[1920]	[2021]	[2122]
					188	Inspect APZ annually and maintain as required	LGA					[1718]	[1819]	[1920]	[2021]	[2122]
				Preparedness	149	Maintain fire trails	OEH					[1718]	[1819]	[1920]	[2021]	[2122]
				Community Education	42	Conduct Community Engagement	RFS		LGA;OE H			[1718]	[1819]	[1920]	[2021]	[2122]
					139	Conduct Hazard Reduction Burning	OEH		RFS			[1718]	[1819]	[1920]	[2021]	[2122]
	42	Yerrinbool Village S/E	Human Settlement	Hazard Reduction	186	Inspect APZ annually and maintain as required	LGA					[1718]	[1819]	[1920]	[2021]	[2122]
					187	Conduct Hazard Reduction Burning	LGA		RFS			[1718]	[1819]	[1920]	[2021]	[2122]
				Preparedness	149	Maintain fire trails	OEH					[1718]	[1819]	[1920]	[2021]	[2122]
				Community Education	140	Conduct Community Engagement	RFS		Private				[1819]	[1920]	[2021]	[2122]
				Hazard Reduction	63	Conduct Hazard Reduction Burning	OEH		RFS			[1718]	[1819]	[1920]	[2021]	[2122]
	43	Buxton Village Sth	Human Settlement		35	Prepare evacuation plan	Police;Other	Wollondilly LEMC	RFS			[1718]	[1819]	[1920]	[2021]	[2122]
				Preparedness	58	Maintain fire trails	TI CL		RFS			[1718]	[1819]	[1920]	[2021]	[2122]
					60	Maintain fire trails	OEH		RFS			[1718]	[1819]	[1920]	[2021]	[2122]
	44	Southern Highlands	Economic	Hazard	115	Conduct Hazard Reduction Burning	RFS		Private				[1819]	[1920]	[2021]	[2122]
	44	Shooting	ECOHOMIC	Reduction	192	Inspect APZ annually and maintain	RFS;Other	Dep Sport &					[1819]	[1920]	[2021]	[2122]

Priority (Risk Rating)	Ass et ID	Asset Name	Class	Strategy	Tr. ID	Action Description	Responsible Agencies	Other RA	Support Agencies	Other SA	1617	1718	1819	1920	2021	2122
		Complex				as required		Rec								
				Property Planning	117	Consult on Bush Fire Preparedness	Other	Shooting Complex Management Committee	RFS				[1819]	[1920]	[2021]	[2122]
				Community Education	151	Conduct Community Engagement	FRNSW		LGA; Private				[1819]	[1920]	[2021]	[2122]
	45	Braemar Industrial Area	Economic	Hazard	75	Conduct Hazard Reduction Burning	LGA;Other	Wingecarribee Council	FRNSW; RFS			[1718]	[1819]	[1920]	[2021]	[2122]
				Reduction	180	Inspect APZ annually and maintain as required	LGA;Other	Wingecarribee Council					[1819]	[1920]	[2021]	[2122]
		Mt Flora		Community Education	44	Conduct Community Engagement	RFS		OEH; Private			[1718]	[1819]	[1920]	[2021]	[2122]
	46	Rural- Colo	Human Settlement	Hazard	41	Conduct Hazard Reduction Burning	OEH		RFS			[1718]	[1819]	[1920]	[2021]	[2122]
		Vale		Reduction	43	Conduct Hazard Reduction Burning	RFS		Private; RFS			[1718]	[1819]	[1920]	[2021]	[2122]
				Community Education	46	Conduct Community Engagement	FRNSW		LGA			[1718]	[1819]	[1920]	[2021]	[2122]
	47	Rural	Human	Hazard	43	Conduct Hazard Reduction Burning	RFS		Private; RFS			[1718]	[1819]	[1920]	[2021]	[2122]
	47	residential- Braemar	Settlement	Reduction	45	Conduct Hazard Reduction Burning	RFS		TI CL;LGA			[1718]	[1819]	[1920]	[2021]	[2122]
				Preparedness	74	Maintain fire trails	LGA;Other	Wingecarribee Council				[1718]	[1819]	[1920]	[2021]	[2122]
				Community Education	46	Conduct Community Engagement	FRNSW		LGA			[1718]	[1819]	[1920]	[2021]	[2122]
	40	Willow	Human	Hazard	45	Conduct Hazard Reduction Burning	RFS		TI CL;LGA			[1718]	[1819]	[1920]	[2021]	[2122]
	48	Vale/Balaclava Residential	Settlement	Reduction	73	Inspect APZ annually and maintain as required	LGA;Other	Wingecarribee Council				[1718]	[1819]	[1920]	[2021]	[2122]
				Preparedness	74	Maintain fire trails	LGA;Other	Wingecarribee Council				[1718]	[1819]	[1920]	[2021]	[2122]
				Community Education	151	Conduct Community Engagement	FRNSW		LGA; Private				[1819]	[1920]	[2021]	[2122]
					73	Inspect APZ annually and maintain as required	LGA;Other	Wingecarribee Council				[1718]	[1819]	[1920]	[2021]	[2122]
	49	Mittagong Commercial Complex	Economic	Hazard Reduction	152	Conduct Hazard Reduction Burning	TI CL		FRNSW; Private; RFS				[1819]	[1920]	[2021]	[2122]
					179	Conduct Hazard Reduction Burning	LGA;Other	Wingecarribee Council	FRNSW; RFS				[1819]	[1920]	[2021]	[2122]
				Preparedness	80	Maintain fire trails	LGA;Other	Wingecarribee Council				[1718]	[1819]	[1920]	[2021]	[2122]
				Community Education	42	Conduct Community Engagement	RFS		LGA; OEH	_		[1718]	[1819]	[1920]	[2021]	[2122]
	50	North West Rural - Bullio	Human Settlement	Hazard Reduction	41	Conduct Hazard Reduction Burning	OEH		RFS			[1718]	[1819]	[1920]	[2021]	[2122]
				Preparedness	141	Maintain fire trails	OEH						[1819]	[1920]	[2021]	[2122]

Priority (Risk Rating)	Ass et ID	Asset Name	Class	Strategy	Tr. ID	Action Description	Responsible Agencies	Other RA	Support Agencies	Other SA	1617	1718	1819	1920	2021	2122
	51	Tallygang Mountain Communicatio n Tower	Economic	Hazard Reduction	154	Inspect APZ annually and maintain as required	Other	Telstra - CO Transgrid	RFS				[1819]	[1920]	[2021]	[2122]
	52	River Island Nature Retreat	Economic	Property Planning	155	Consult on Bush Fire Preparedness	RFS		Private				[1819]		[2021]	
	53	Hill Top	Human	Community Education	109	Conduct Community Engagement	FRNSW;RFS						[1819]	[1920]	[2021]	[2122]
	33	School	Settlement	Property Planning	111	Consult on Bush Fire Preparedness	RFS						[1819]	[1920]	[2021]	[2122]
		Isolated Rural		Community Education	101	Conduct Community Engagement	RFS		Private				[1819]	[1920]	[2021]	[2122]
	54	Properties- Bundanoon	Human Settlement	Hazard Reduction	100	Conduct Hazard Reduction Burning	OEH		RFS				[1819]	[1920]	[2021]	[2122]
		Bundanoon		Preparedness	142	Maintain fire trails	TI CL;LGA;OEH						[1819]	[1920]	[2021]	[2122]
		Bundanoon		Community Education	101	Conduct Community Engagement	RFS		Private				[1819]	[1920]	[2021]	[2122]
	55	Isolated Properties	Human Settlement	Hazard Reduction	100	Conduct Hazard Reduction Burning	OEH		RFS				[1819]	[1920]	[2021]	[2122]
		i roperties		Preparedness	142	Maintain fire trails	TI CL;LGA;OEH						[1819]	[1920]	[2021]	[2122]
	56	Sunnataram Teudts Rd	Economic	Hazard Reduction	156	Conduct Hazard Reduction Burning	RFS		Private				[1819]	[1920]	[2021]	[2122]
	30	Monastery	Loonomic	Property Planning	120	Consult on Bush Fire Preparedness	RFS		Private				[1819]		[2021]	
		Penrose Rd		Community Education	104	Conduct Community Engagement	RFS		Private; FCNSW				[1819]	[1920]	[2021]	[2122]
	57	Penrose Isolated Rural	Human Settlement	Hazard Reduction	102	Conduct Hazard Reduction Burning	RFS		Private				[1819]	[1920]	[2021]	[2122]
		Properties		Preparedness	143	Maintain fire trails	TICL;LGA;FC NSW		RFS				[1819]	[1920]	[2021]	[2122]
		Wingello Rd		Community Education	144	Conduct Community Engagement	RFS		Private; FCNSW				[1819]	[1920]	[2021]	[2122]
	58	Wingello Wingello Isolated Rural	Human Settlement	Hazard Reduction	145	Conduct Hazard Reduction Burning	RFS		TI CL; FCNSW				[1819]	[1920]	[2021]	[2122]
		Properties	Cottlement	Preparedness	146	Maintain fire trails	TI CL		Private; RFS; FCNSW				[1819]	[1920]	[2021]	[2122]
	59	Colo Vale	Human	Community Education	109	Conduct Community Engagement	FRNSW;RFS						[1819]	[1920]	[2021]	[2122]
		School	Settlement	Property Planning	111	Consult on Bush Fire Preparedness	RFS						[1819]	[1920]	[2021]	[2122]
				Community Education	144	Conduct Community Engagement	RFS		Private; FCNSW				[1819]	[1920]	[2021]	[2122]
	60	Wingello South Isolated	Human Settlement	Hazard Reduction	145	Conduct Hazard Reduction Burning	RFS		TI CL; FCNSW				[1819]	[1920]	[2021]	[2122]
		Properties	Semement	Preparedness	146	Maintain fire trails	TI CL		Private; RFS; FCNSW				[1819]	[1920]	[2021]	[2122]

Priority (Risk Rating)	Ass et ID	Asset Name	Class	Strategy	Tr. ID	Action Description	Responsible Agencies	Other RA	Support Agencies	Other SA	1617	1718	1819	1920	2021	2122
	61	Penrose	Human	Community Education	109	Conduct Community Engagement	FRNSW;RFS						[1819]	[1920]	[2021]	[2122]
	01	Public School	Settlement	Property Planning	111	Consult on Bush Fire Preparedness	RFS						[1819]	[1920]	[2021]	[2122]
	62	Wingello	Human	Community Education	109	Conduct Community Engagement	FRNSW;RFS						[1819]	[1920]	[2021]	[2122]
	- OZ	Public School	Settlement	Property Planning	111	Consult on Bush Fire Preparedness	RFS						[1819]	[1920]	[2021]	[2122]
				Community Education	144	Conduct Community Engagement	RFS		Private; FCNSW				[1819]	[1920]	[2021]	[2122]
	00	Wingello	Human	Hazard Reduction	145	Conduct Hazard Reduction Burning	RFS		TI CL; FCNSW				[1819]	[1920]	[2021]	[2122]
	63	Village	Settlement	Preparedness	146	Maintain fire trails	TI CL		Private; RFS; FCNSW				[1819]	[1920]	[2021]	[2122]
				Property Planning	164	Develop Community Protection Plan	RFS		RFS				[1819]	[1920]	[2021]	[2122]
		Kareela Rd		Community Education	104	Conduct Community Engagement	RFS		Private; FCNSW				[1819]	[1920]	[2021]	[2122]
	64	Wingello Isolated	Human Settlement	Hazard Reduction	102	Conduct Hazard Reduction Burning	RFS		Private				[1819]	[1920]	[2021]	[2122]
		Properties		Preparedness	143	Maintain fire trails	TI CL;LGA; FCNSW		RFS				[1819]	[1920]	[2021]	[2122]
		Penrose Pine		Community	104	Conduct Community Engagement	RFS		Private; FCNSW				[1819]	[1920]	[2021]	[2122]
	65	Penrose Pine Products	Economic	Education	153	Consult on Bush Fire Preparedness	RFS						[1819]	[1920]	[2021]	[2122]
				Hazard Reduction	102	Conduct Hazard Reduction Burning	RFS		Private				[1819]	[1920]	[2021]	[2122]
				Community Education	104	Conduct Community Engagement	RFS		Private; FCNSW				[1819]	[1920]	[2021]	[2122]
	66	Penrose Village	Human Settlement	Hazard Reduction	102	Conduct Hazard Reduction Burning	RFS		Private				[1819]	[1920]	[2021]	[2122]
				Preparedness	143	Maintain fire trails	TI CL;LGA; FCNSW		RFS				[1819]	[1920]	[2021]	[2122]
		Penrose Rd		Community Education	104	Conduct Community Engagement	RFS		Private; FCNSW				[1819]	[1920]	[2021]	[2122]
	67	Penrose North Isolated	Human Settlement	Hazard Reduction	102	Conduct Hazard Reduction Burning	RFS		Private				[1819]	[1920]	[2021]	[2122]
		Properties		Preparedness	143	Maintain fire trails	TI CL;LGA; FCNSW		RFS				[1819]	[1920]	[2021]	[2122]
	68	Kirrikee School Camp	Human Settlement	Property Planning	111	Consult on Bush Fire Preparedness	RFS						[1819]	[1920]	[2021]	[2122]
	69	Bundanoon Public School/Special Care	Human Settlement	Community Education	110	Conduct Community Engagement	FRNSW						[1819]	[1920]	[2021]	[2122]
	70	Murrimba Rd Wingello	Human	Community Education	144	Conduct Community Engagement	RFS		Private; FCNSW				[1819]	[1920]	[2021]	[2122]
	10	Isolated Properties	Settlement	Hazard Reduction	145	Conduct Hazard Reduction Burning	RFS		TI CL; FCNSW			_	[1819]	[1920]	[2021]	[2122]

Priority (Risk Rating)	Ass et ID	Asset Name	Class	Strategy	Tr. ID	Action Description	Responsible Agencies	Other RA	Support Agencies	Other SA	1617	1718	1819	1920	2021	2122
				Preparedness	146	Maintain fire trails	TI CL		Private; RFS; FCNSW				[1819]	[1920]	[2021]	[2122]
				Community Education	106	Conduct Community Engagement	RFS		OEH; Private				[1819]	[1920]	[2021]	[2122]
	71	Fitzroy Falls	Human	Hazard	105	Conduct Hazard Reduction Burning	OEH		RFS				[1819]	[1920]	[2021]	[2122]
	/ 1	Village Residential	Settlement	Reduction	122	Inspect APZ annually and maintain as required	OEH						[1819]	[1920]	[2021]	[2122]
				Preparedness	147	Maintain fire trails	OEH		Private				[1819]	[1920]	[2021]	[2122]
		Fitzroy Falls		Community Education	106	Conduct Community Engagement	RFS		OEH; Private				[1819]	[1920]	[2021]	[2122]
	72	Isolated Rural Residential	Human Settlement	Hazard Reduction	105	Conduct Hazard Reduction Burning	OEH		RFS				[1819]	[1920]	[2021]	[2122]
				Preparedness	147	Maintain fire trails	OEH		Private				[1819]	[1920]	[2021]	[2122]
	73	Fitzroy Falls Visitor, Equestrian Centres/SCA Picnic Area	Economic	Hazard Reduction	157	Inspect APZ annually and maintain as required	CA						[1819]	[1920]	[2021]	[2122]
		NPWS		Hazard	105	Conduct Hazard Reduction Burning	OEH		RFS				[1819]	[1920]	[2021]	[2122]
	74	Highlands Area Office	Economic	Reduction	114	Inspect APZ annually and maintain as required	OEH						[1819]	[1920]	[2021]	[2122]
		Avoca-		Community Education	106	Conduct Community Engagement	RFS		OEH; Private				[1819]	[1920]	[2021]	[2122]
	75	Isolated Residential	Human Settlement	Hazard Reduction	105	Conduct Hazard Reduction Burning	OEH		RFS				[1819]	[1920]	[2021]	[2122]
		Residential		Preparedness	148	Maintain fire trails	OEH;FCNSW		Private; RFS				[1819]	[1920]	[2021]	[2122]
	76	Baha'i Centre of Learning School	Human Settlement	Property Planning	112	Consult on Bush Fire Preparedness	RFS						[1819]	[1920]	[2021]	[2122]
		Diamond		Community Education	108	Conduct Community Engagement	RFS		Private				[1819]		[2021]	
	77	Fields Rd Mittagong	Human	Hazard	107	Conduct Hazard Reduction Burning	Private		RFS				[1819]	[1920]	[2021]	[2122]
	''	Isolated	Settlement	Reduction	139	Conduct Hazard Reduction Burning	OEH		RFS			[1718]	[1819]	[1920]	[2021]	[2122]
		properties		Preparedness	149	Maintain fire trails	OEH					[1718]	[1819]	[1920]	[2021]	[2122]
				Community Education	127	Conduct Community Engagement	RFS		Private				[1819]	[1920]	[2021]	[2122]
	78	Berrima	Human Settlement	Hazard	73	Inspect APZ annually and maintain as required	LGA;Other	Wingecarribee Council				[1718]	[1819]	[1920]	[2021]	[2122]
		Village	Semement	Reduction	125	Conduct Hazard Reduction Burning	TI CL		RFS				[1819]	[1920]	[2021]	[2122]
					189	Conduct Hazard Reduction Burning	LGA		RFS				[1819]	[1920]	[2021]	[2122]

Priority (Risk Rating)	Ass et ID	Asset Name	Class	Strategy	Tr. ID	Action Description	Responsible Agencies	Other RA	Support Agencies	Other SA	1617	1718	1819	1920	2021	2122
				Community Education	113	Conduct Community Engagement	RFS		Private; Other	Mine Lease Holders (Xstrata)			[1819]	[1920]	[2021]	[2122]
		Bargo Village	Human	Hazard	103	Conduct Hazard Reduction Burning	TI CL		RFS				[1819]	[1920]	[2021]	[2122]
	79	West	Settlement	Reduction	168	Inspect APZ annually and maintain as required	OEH		CA				[1819]	[1920]	[2021]	[2122]
				Preparedness	6	Implement SWS and Blue Hydrant Marker programme	RFS		Other	Sydney Water		[1718]	[1819]	[1920]	[2021]	[2122]
					160	Maintain fire trails	TI CL		Other	X Strata			[1819]	[1920]	[2021]	[2122]
				Community Education	158	Conduct Community Engagement	FRNSW		LGA; Private				[1819]	[1920]	[2021]	[2122]
	80	Scotcheys Creek/	Human	Hazard Reduction	116	Conduct Hazard Reduction Burning	LGA;Other	Wollondilly Council	FRNSW; RFS				[1819]	[1920]	[2021]	[2122]
	00	Silverdale Village	Settlement	Preparedness	159	Maintain fire trails	LGA;Other	Wollondilly Council					[1819]	[1920]	[2021]	[2122]
				Property Planning	165	Develop Community Protection Plan	RFS		RFS				[1819]	[1920]	[2021]	[2122]
	81	Tahmoor Retirement Village	Human Settlement	Property Planning	118	Consult on Bush Fire Preparedness	RFS						[1819]		[2021]	
	82	Oakdale directional beacon	Economic	Hazard Reduction	129	Inspect APZ annually and maintain as required	Private		RFS				[1819]	[1920]	[2021]	[2122]
		SADA		Hazard Reduction	119	Conduct Hazard Reduction Burning	RFS		CA;OEH				[1819]	[1920]	[2021]	[2122]
	83	Wollondilly	Economic	Preparedness	15	Maintain fire trails	OEH		CA			[1718]	[1819]	[1920]	[2021]	[2122]
		Washery		Property Planning	121	Consult on Bush Fire Preparedness	RFS						[1819]		[2021]	
				Community Education	124	Conduct Community Engagement	RFS		Private		[1617]	[1718]	[1819]	[1920]		
					128	Conduct Hazard Reduction Burning	RFS		Private				[1819]	[1920]	[2021]	[2122]
	84	Rural properties-	Human	Hazard Reduction	161	Conduct Hazard Reduction Burning	OEH		RFS				[1819]	[1920]	[2021]	[2122]
		Silverdale	Settlement	reduction	170	Conduct Hazard Reduction Burning	LGA;Other	Wollondilly Council	RFS				[1819]	[1920]	[2021]	[2122]
				Preparedness	6	Implement SWS and Blue Hydrant Marker programme	RFS		Other	Sydney Water		[1718]	[1819]	[1920]	[2021]	[2122]
				Community Education	123	Conduct Community Engagement	RFS		Private			[1718]	[1819]	[1920]	[2021]	[2122]
	85	Rural properties-	Human		126	Conduct Hazard Reduction Burning	RFS		Private				[1819]	[1920]	[2021]	[2122]
	00	Werombi	Settlement	Hazard Reduction	161	Conduct Hazard Reduction Burning	OEH		RFS				[1819]	[1920]	[2021]	[2122]
				Accusion	171	Conduct Hazard Reduction Burning	LGA;Other	Wollondilly Council	RFS				[1819]	[1920]	[2021]	[2122]

Priority (Risk Rating)	Ass et ID	Asset Name	Class	Strategy	Tr. ID	Action Description	Responsible Agencies	Other RA	Support Agencies	Other SA	1617	1718	1819	1920	2021	2122
				Preparedness	6	Implement SWS and Blue Hydrant Marker programme	RFS		Other	Sydney Water		[1718]	[1819]	[1920]	[2021]	[2122]
				Community Education	123	Conduct Community Engagement	RFS		Private			[1718]	[1819]	[1920]	[2021]	[2122]
	06	Rural	Human		126	Conduct Hazard Reduction Burning	RFS		Private				[1819]	[1920]	[2021]	[2122]
	86	Properties- Orangeville	Settlement	Hazard Reduction	161	Conduct Hazard Reduction Burning	OEH		RFS				[1819]	[1920]	[2021]	[2122]
				reduction	172	Inspect APZ annually and maintain as required	LGA;Other	Wollondilly Council					[1819]	[1920]	[2021]	[2122]
	0.7	BHP West Cliff		Preparedness	162	Maintain fire trails	TI CL						[1819]	[1920]	[2021]	[2122]
	87	Colliery	Economic	Property Planning	163	Consult on Bush Fire Preparedness	RFS		Private					[1920]		[2122]
	88	Rupicola sprengelioides	Environmental	Hazard Reduction	132	Undertake hazard reduction around populations	OEH		CA;RFS				[1819]	[1920]	[2021]	[2122]
	89	Buxton Primary School	Human Settlement	Community Education	136	Conduct Community Engagement	RFS		Private		[1617]	[1718]	[1819]	[1920]		
		Isolated Rural		Community Education	135	Conduct Community Engagement	RFS		Private				[1819]	[1920]	[2021]	[2122]
	90	Properties - The Oaks	Human Settlement	Hazard Reduction	167	Conduct Hazard Reduction Burning	RFS		Private				[1819]	[1920]	[2021]	[2122]
				Preparedness	166	Maintain fire trails	RFS		Private				[1819]	[1920]	[2021]	[2122]
	91	Inghams Poultry Farms	Economic	Community Education	133	Conduct Community Engagement	RFS		Private				[1819]	[1920]	[2021]	[2122]
	J1	- Appin	Leonomic	Hazard Reduction	134	Conduct Hazard Reduction Burning	TI CL		RFS				[1819]	[1920]	[2021]	[2122]
		Davite Fam.		Community Education	40	Conduct Community Engagement	RFS					[1718]	[1819]	[1920]	[2021]	[2122]
	92	Poultry Farm - Yerrinbool	Economic	Hazard	52	Conduct Hazard Reduction Burning	TI CL		OEH; RFS			[1718]	[1819]	[1920]	[2021]	[2122]
				Reduction	150	Conduct Hazard Reduction Burning	OEH		RFS				[1819]	[1920]	[2021]	[2122]
	93	Broughton Pass Weir residential	Human Settlement	Hazard Reduction	169	Inspect APZ annually and maintain as required	LGA;Other	Wollondilly Council					[1819]	[1920]	[2021]	[2122]
	94	Berrima Coal	Economic	Property Planning	173	Consult on Bush Fire Preparedness	RFS		Private					[1920]		[2122]
	95	Hayters Saw Mill	Economic	Community Education	123	Conduct Community Engagement	RFS		Private			[1718]	[1819]	[1920]	[2021]	[2122]
				Community Education	175	Conduct Community Engagement	FRNSW		Private				[1819]	[1920]	[2021]	[2122]
					73	Inspect APZ annually and maintain as required	LGA;Other	Wingecarribee Council				[1718]	[1819]	[1920]	[2021]	[2122]
	96	Leopold St, Mittagong	Human Settlement	Hazard Reduction	75	Conduct Hazard Reduction Burning	LGA;Other	Wingecarribee Council	FRNSW; RFS			[1718]	[1819]	[1920]	[2021]	[2122]
					174	Conduct Hazard Reduction Burning	FRNSW		Private; RFS				[1819]	[1920]	[2021]	[2122]
				Preparedness	74	Maintain fire trails	LGA;Other	Wingecarribee Council				[1718]	[1819]	[1920]	[2021]	[2122]

Priority (Risk Rating)	Ass et ID	Asset Name	Class	Strategy	Tr. ID	Action Description	Responsible Agencies	Other RA	Support Agencies	Other SA	1617	1718	1819	1920	2021	2122
					176	Maintain fire trails	Private		RFS				[1819]	[1920]	[2021]	[2122]
		Rural properties		Community Education	77	Conduct Community Engagement	RFS		OEH			[1718]	[1819]	[1920]	[2021]	[2122]
	97	Canyonleigh- Tugalong Rd	Human Settlement	Hazard Reduction	76	Conduct Hazard Reduction Burning	RFS		Private			[1718]	[1819]	[1920]	[2021]	[2122]
		Sth		Preparedness	178	Maintain fire trails	RFS						[1819]	[1920]	[2021]	[2122]
	98	Appin Colliery	Economic	Hazard	181	Conduct Hazard Reduction Burning	RFS		CA				[1819]	[1920]	[2021]	[2122]
	90	Applit Collery	Economic	Reduction	182	Conduct Hazard Reduction Burning	CA		RFS				[1819]	[1920]	[2021]	[2122]
	99	Jemena Gas Facility	Economic	Hazard Reduction	184	Inspect APZ annually and maintain as required	Private;Other	Wollondilly Council	RFS				[1819]	[1920]	[2021]	[2122]
	100	BHP - Appin 3 Shaft	Economic	Hazard Reduction	183	Inspect APZ annually and maintain as required	Private;Other	Wollondilly Council	RFS				[1819]	[1920]	[2021]	[2122]
	101	BHP - Appin East Mine	Economic	Hazard Reduction	183	Inspect APZ annually and maintain as required	Private;Other	Wollondilly Council	RFS				[1819]	[1920]	[2021]	[2122]
	102	Mittagong Caravan Park	Human Settlement	Community Education	185	Conduct Community Engagement	FRNSW					[1718]	[1819]	[1920]	[2021]	[2122]
	103	Gib Preschool	Human Settlement	Community Education	109	Conduct Community Engagement	FRNSW;RFS						[1819]	[1920]	[2021]	[2122]
	104	Attunga Camp & Conference	Human	Hazard Reduction	76	Conduct Hazard Reduction Burning	RFS		Private			[1718]	[1819]	[1920]	[2021]	[2122]
	104	Centre	Settlement	Property Planning	177	Consult on Bush Fire Preparedness	RFS						[1819]	[1920]	[2021]	[2122]
	105	Tangara School	Human Settlement	Community Education	109	Conduct Community Engagement	FRNSW;RFS						[1819]	[1920]	[2021]	[2122]
	106	Highlands School	Human Settlement	Community Education	109	Conduct Community Engagement	FRNSW;RFS						[1819]	[1920]	[2021]	[2122]
	107	Mt Gibraltar Pre School	Human Settlement	Community Education	109	Conduct Community Engagement	FRNSW;RFS						[1819]	[1920]	[2021]	[2122]
	108	Theaslea Pre School	Human Settlement	Community Education	109	Conduct Community Engagement	FRNSW;RFS						[1819]	[1920]	[2021]	[2122]
	109	Water Reservoirs	Economic	Hazard Reduction	190	Inspect APZ annually and maintain as required	LGA						[1819]	[1920]	[2021]	[2122]
	110	NSP - Balmoral RFB Station	Human Settlement	Hazard Reduction	193	Maintain fuels in accordance with Guidelines	LGA;RFS; Other	Wingecarribee Council				[1718]	[1819]	[1920]	[2021]	[2122]
	111	Southern Railway	Economic	Ignition Management	191	Report all Fires to 000	ARTC						[1819]	[1920]	[2021]	[2122]
	112	Stuttering Frog	Environmental													
	113	Giant Dragonfly	Environmental													
	114	Eastern Bristlebird	Environmental													
	115	Plant	Environmental													
	116	Magenta Lilly Pilly	Environmental													

Priority (Risk Rating)	Ass et ID	Asset Name	Class	Strategy	Tr. ID	Action Description	Responsible Agencies	Other RA	Support Agencies	Other SA	1617	1718	1819	1920	2021	2122
	117		Environmental													
	118	Yellow Loosestrife	Environmental													
	119	Broad-leaved Sally	Environmental													
	120	Broad-leaved Sally	Environmental													
	121	Klaphake's Sedge	Environmental													
	122	Cotoneaster Pomaderris	Environmental													
	123	Sydney Water Canal	Economic	Hazard Reduction	131	Inspect APZ annually and maintain as required	CA						[1819]	[1920]	[2021]	[2122]
	124	Warragamba Pipeline	Economic	Hazard Reduction	130	Inspect APZ annually and maintain as required	CA						[1819]	[1920]	[2021]	[2122]
	125	Oakdale Primary School	Human Settlement	Community Education	136	Conduct Community Engagement	RFS		Private		[1617]	[1718]	[1819]	[1920]		
	126	Frensham School	Human Settlement	Community Education	109	Conduct Community Engagement	FRNSW;RFS						[1819]	[1920]	[2021]	[2122]
	127	Pump House	Cultural Heritage	Hazard Reduction	206	Inspect APZ annually and maintain as required	OEH						[1819]	[1920]	[2021]	[2122]
	128	Cataract Dam Facilities	Economic	Hazard Reduction	200	Inspect APZ annually and maintain as required	CA		OEH				[1819]	[1920]	[2021]	[2122]
	129	Cordeaux	Economic	Hazard	201	Inspect APZ annually and maintain as required	CA		OEH				[1819]	[1920]	[2021]	[2122]
	125	Dam Office	Leonomic	Reduction	213	Conduct Hazard Reduction Burning	CA		OEH; RFS				[1819]	[1920]	[2021]	[2122]
	130	Pheasants Nest Weir	Economic	Hazard Reduction	202	Inspect APZ annually and maintain as required	CA						[1819]	[1920]	[2021]	[2122]
				Community Education	196	Conduct Community Engagement	RFS		Private				[1819]	[1920]	[2021]	[2122]
	404	MCH ACH	Human		207	Conduct Hazard Reduction Burning	RFS						[1819]	[1920]	[2021]	[2122]
2C (Very High)	131	Wilton Village	Settlement	Hazard Reduction	210	Inspect APZ annually and maintain as required	LGA;Other	Wollondilly Council					[1819]	[1920]	[2021]	[2122]
					214	Inspect APZ annually and maintain as required	TI CL						[1819]	[1920]	[2021]	[2122]
				Community Education	198	Conduct Community Engagement	FRNSW		LGA				[1819]	[1920]	[2021]	[2122]
	132	Econo Place Industrial Area	Economic	Hazard Reduction	197	Inspect APZ annually and maintain as required	LGA;Other	Wollondilly Council	FRNSW				[1819]	[1920]	[2021]	[2122]
				Preparedness	194	Maintain fire trails	LGA;Other	Wollondilly Council					[1819]	[1920]	[2021]	[2122]
	133	Werriberri Creek Monitoring Site	Economic	Hazard Reduction	203	Inspect APZ annually and maintain as required	CA		OEH				[1819]	[1920]	[2021]	[2122]
	134	Nattai Camp & Gauging	Economic	Hazard Reduction	199	Inspect APZ annually and maintain as required	CA		OEH				[1819]	[1920]	[2021]	[2122]

Priority (Risk Rating)	Ass et ID	Asset Name	Class	Strategy	Tr. ID	Action Description	Responsible Agencies	Other RA	Support Agencies	Other SA	1617	1718	1819	1920	2021	2122
		Station														
		Rural		Community Education	5	Conduct Community Engagement	RFS					[1718]	[1819]	[1920]	[2021]	[2122]
	135	properties- Oakdale	Human Settlement	Hazard Reduction	21	Conduct Hazard Reduction Burning	RFS		Private				[1819]	[1920]	[2021]	[2122]
				Preparedness	23	Maintain fire trails	OEH						[1819]	[1920]	[2021]	[2122]
				Community Education	195	Conduct Community Engagement	RFS		Private		[1617]	[1718]	[1819]	[1920]		
	136	Rural properties	Human	Hazard	209	Conduct Hazard Reduction Burning	RFS		Private				[1819]	[1920]	[2021]	[2122]
	130	Belimbla Park	Settlement	Reduction	211	Inspect APZ annually and maintain as required	LGA;Other	Wollondilly Council					[1819]	[1920]	[2021]	[2122]
				Preparedness	208	Maintain fire trails	TI CL		Private				[1819]	[1920]	[2021]	[2122]
	137	330Kv West NS	Economic	Hazard Reduction	204	Inspect APZ annually and maintain as required	Other	Integral/ Endeavour, Transgrid					[1819]	[1920]	[2021]	[2122]
	138	330kv EW	Economic	Hazard Reduction	205	Inspect APZ annually and maintain as required	Other	Integral/ Endeavour/ Transgrid					[1819]	[1920]	[2021]	[2122]
	139	Barrallier Post Office	Cultural Heritage													
	140	Sewer Treatment Plant Braemar	Economic	Hazard Reduction	212	Inspect APZ annually and maintain as required	LGA;Other	Wollondilly Council					[1819]	[1920]	[2021]	[2122]
	141	132KV lines Wingecarribee	Economic	Hazard Reduction	91	Inspect APZ annually and maintain as required	Other	Integral, Endeavour, Transgrid					[1819]	[1920]	[2021]	[2122]
	142	M31 Hume Highway	Economic	Hazard Reduction	96	Inspect APZ annually and maintain as required	RMS						[1819]	[1920]	[2021]	[2122]
	143	Kanangra Wattle	Environmental													
	144	Kanangra Wattle	Environmental													
	145	Kowmung Hakea	Environmental													
	146	Few-seeded Bossiaea	Environmental													
			Cultural Heritage													
	0	Cultural Asset	Cultural Heritage													
2A (Lliab)	147	Cultural Asset	Cultural Heritage													
3A (High)		Rural		Community Education	46	Conduct Community Engagement	FRNSW		LGA			[1718]	[1819]	[1920]	[2021]	[2122]
	148	Properties- Balaclava	Human Settlement	Hazard	43	Conduct Hazard Reduction Burning	RFS		Private; RFS			[1718]	[1819]	[1920]	[2021]	[2122]
		Dalaolava		Reduction	73	Inspect APZ annually and maintain as required	LGA;Other	Wingecarribee Council				[1718]	[1819]	[1920]	[2021]	[2122]

Priority (Risk Rating)	Ass et ID	Asset Name	Class	Strategy	Tr. ID	Action Description	Responsible Agencies	Other RA	Support Agencies	Other SA	1617	1718	1819	1920	2021	2122
				Community Education	219	Conduct Community Engagement	RFS		Private				[1819]		[2021]	
	149	Aylmerton Village	Human Settlement	Hazard	218	Inspect APZ annually and maintain as required	RMS						[1819]	[1920]	[2021]	[2122]
				Reduction	236	Conduct Hazard Reduction Burning	Private		FRNSW; RFS				[1819]	[1920]	[2021]	[2122]
	150	Santi Forest Monastery	Economic	Property Planning	217	Consult on Bush Fire Preparedness	RFS		OEH				[1819]	[1920]	[2021]	[2122]
				Community Education	221	Conduct Community Engagement	RFS		Private				[1819]		[2021]	[2122]
		Kells Ck Rd,	I book and	Hazard	167	Conduct Hazard Reduction Burning	RFS		Private				[1819]	[1920]	[2021]	[2122]
	151	Woodlands Rural	Human Settlement	Reduction	220	Conduct Hazard Reduction Burning	Private		RFS				[1819]	[1920]	[2021]	[2122]
		Nulai		Preparedness	80	Maintain fire trails	LGA;Other	Wingecarribee Council				[1718]	[1819]	[1920]	[2021]	[2122]
					176	Maintain fire trails	Private		RFS				[1819]	[1920]	[2021]	[2122]
	152	_Joadja	Cultural	Community Education	225	Conduct Community Engagement	RFS						[1819]	[1920]	[2021]	[2122]
	.02	Township	Heritage	Preparedness	269	Maintain fire trails	TI CL;OEH		RFS				[1819]	[1920]	[2021]	[2122]
				Community Education	101	Conduct Community Engagement	RFS		Private				[1819]	[1920]	[2021]	[2122]
	450	Bundanoon	Human	Hazard	237	Conduct Hazard Reduction Burning	RFS		Private				[1819]	[1920]	[2021]	[2122]
	153	Residential	Settlement	Reduction	272	Inspect APZ annually and maintain as required	LGA;Other	Wingecarribee					[1819]	[1920]	[2021]	[2122]
				Preparedness	142	Maintain fire trails	TI CL; LGA;OEH						[1819]	[1920]	[2021]	[2122]
		Isolated rural		Community Education	101	Conduct Community Engagement	RFS		Private				[1819]	[1920]	[2021]	[2122]
	154	properties near Yuille	Human Settlement	Hazard Reduction	237	Conduct Hazard Reduction Burning	RFS		Private				[1819]	[1920]	[2021]	[2122]
		Ave		Preparedness	142	Maintain fire trails	TI CL; LGA;OEH						[1819]	[1920]	[2021]	[2122]
				Community	101	Conduct Community Engagement	RFS		Private				[1819]	[1920]	[2021]	[2122]
		Bundanoon		Education	222	Conduct Community Engagement	RFS		OEH; Private				[1819]	[1920]	[2021]	[2122]
	155	Isolated	Human Settlement	Hazard	237	Conduct Hazard Reduction Burning	RFS		Private				[1819]	[1920]	[2021]	[2122]
		Properties		Reduction	273	Conduct Hazard Reduction Burning	LGA;Other	Wingecarribee					[1819]	[1920]	[2021]	[2122]
				Preparedness	142	Maintain fire trails	TI CL; LGA;OEH						[1819]	[1920]	[2021]	[2122]
	156	Bellmore Falls Area Isolated	Human	Community Education	106	Conduct Community Engagement	RFS		OEH; Private				[1819]	[1920]	[2021]	[2122]
	100	Rural Residential	Settlement	Hazard Reduction	105	Conduct Hazard Reduction Burning	OEH		RFS				[1819]	[1920]	[2021]	[2122]
	157	Wallaby Hill Rd & Upper	Human	Community Education	106	Conduct Community Engagement	RFS		OEH; Private				[1819]	[1920]	[2021]	[2122]
		Kangaroo	Settlement	Hazard	105	Conduct Hazard Reduction Burning	OEH		RFS				[1819]	[1920]	[2021]	[2122]

Priority (Risk Rating)	Ass et ID	Asset Name	Class	Strategy	Tr. ID	Action Description	Responsible Agencies	Other RA	Support Agencies	Other SA	1617	1718	1819	1920	2021	2122
		River Robertson		Reduction												
		Isolated		Preparedness	147	Maintain fire trails	OEH		Private				[1819]	[1920]	[2021]	[2122]
	158	Robertson Isolated Rural	Human	Community Education	106	Conduct Community Engagement	RFS		OEH; Private				[1819]	[1920]	[2021]	[2122]
	130	Residential	Settlement	Preparedness	147	Maintain fire trails	OEH		Private				[1819]	[1920]	[2021]	[2122]
	159	Throsby Park HS Residential	Human Settlement	Community Education	106	Conduct Community Engagement	RFS		OEH; Private				[1819]	[1920]	[2021]	[2122]
				Community Education	224	Conduct Community Engagement	RFS		OEH				[1819]	[1920]	[2021]	[2122]
		Tourist Rd			223	Conduct Hazard Reduction Burning	CA		RFS				[1819]	[1920]	[2021]	[2122]
	160	Kangaloon Isolated	Human Settlement	Hazard Reduction	239	Conduct Hazard Reduction Burning	RFS		Private				[1819]	[1920]	[2021]	[2122]
		Properties			245	Conduct Hazard Reduction Burning	OEH		RFS				[1819]	[1920]	[2021]	[2122]
				Preparedness	147	Maintain fire trails	OEH		Private				[1819]	[1920]	[2021]	[2122]
		East		Community Education	224	Conduct Community Engagement	RFS		OEH				[1819]	[1920]	[2021]	[2122]
	161	Kangaloon Isolated	Human Settlement	Hazard Reduction	105	Conduct Hazard Reduction Burning	OEH		RFS				[1819]	[1920]	[2021]	[2122]
		Properties		Preparedness	147	Maintain fire trails	OEH		Private				[1819]	[1920]	[2021]	[2122]
		East		Community Education	224	Conduct Community Engagement	RFS		OEH				[1819]	[1920]	[2021]	[2122]
	162	Kangaloon	Human	Hazard	223	Conduct Hazard Reduction Burning	CA		RFS				[1819]	[1920]	[2021]	[2122]
	102	Vill. & Isolated Properties	Settlement	Reduction	239	Conduct Hazard Reduction Burning	RFS		Private				[1819]	[1920]	[2021]	[2122]
		'		Preparedness	147	Maintain fire trails	OEH		Private				[1819]	[1920]	[2021]	[2122]
	163	Mansfield Reserve Residential	Human Settlement	Hazard Reduction	258	Inspect APZ annually and maintain as required	LGA;Other	Wingecarribee Council					[1819]	[1920]	[2021]	[2122]
				Community Education	5	Conduct Community Engagement	RFS					[1718]	[1819]	[1920]	[2021]	[2122]
	164	Oakdale Village	Human Settlement	Hazard	21	Conduct Hazard Reduction Burning	RFS		Private				[1819]	[1920]	[2021]	[2122]
		g-		Reduction	246	Inspect APZ annually and maintain as required	OEH		CA				[1819]	[1920]	[2021]	[2122]
		Rural		Community Education	230	Conduct Community Engagement	RFS		Private				[1819]	[1920]	[2021]	[2122]
	165	Properties Pheasants	Human Settlement	Hazard	242	Conduct Hazard Reduction Burning	RFS		Private				[1819]	[1920]	[2021]	[2122]
		Nest		Reduction	247	Inspect APZ annually and maintain as required	LGA;Other	Wollondilly Council					[1819]	[1920]	[2021]	[2122]
	166	_		Community Education	228	Conduct Community Engagement	RFS		Private				[1819]	[1920]	[2021]	[2122]
		Douglas Pk Village	Human Settlement	Hazard	243	Conduct Hazard Reduction Burning	RFS		Private				[1819]	[1920]	[2021]	[2122]
		Village	Cottomont	Reduction	248	Inspect APZ annually and maintain as required	LGA;Other	Wollondilly Council					[1819]	[1920]	[2021]	[2122]

Priority (Risk Rating)	Ass et ID	Asset Name	Class	Strategy	Tr. ID	Action Description	Responsible Agencies	Other RA	Support Agencies	Other SA	1617	1718	1819	1920	2021	2122
					244	Maintain fire trails	TI CL		Private				[1819]	[1920]	[2021]	[2122]
				Preparedness	249	Maintain fire trails	LGA;Other	Wollondilly Council					[1819]	[1920]	[2021]	[2122]
	167	NSP - Buxton RFB Station	Human Settlement	Hazard Reduction	275	Maintain fuels in accordance with Guidelines	LGA;RFS; Other	Wollondilly Council				[1718]	[1819]	[1920]	[2021]	[2122]
	168	Brimstone properties - Oakdale	Human Settlement	Community Education	5	Conduct Community Engagement	RFS	000.101.				[1718]	[1819]	[1920]	[2021]	[2122]
	169	Mowbray Park Farm Stay	Economic	Community Education	87	Conduct Community Engagement	RFS		Private			[1718]	[1819]	[1920]	[2021]	[2122]
	170	Inghams Poultry Farm - Tahmoor	Economic	Hazard Reduction	226	Conduct Hazard Reduction Burning	RFS		TI CL Private			[1718]	[1819]	[1920]	[2021]	[2122]
	171	Jooriland Heritage	Cultural	Hazard	227	Inspect APZ annually and maintain as required	OEH		RFS				[1819]	[1920]	[2021]	[2122]
	.,,	Precinct	Heritage	Reduction	229	Conduct Hazard Reduction Burning	OEH						[1819]	[1920]	[2021]	[2122]
	172	Wollondilly Anglican College	Human Settlement	Community Education	234	Conduct Community Engagement	RFS				[1617]	[1718]	[1819]	[1920]		
	173	Rural	Human	Community Education	232	Conduct Community Engagement	RFS				[1617]	[1718]	[1819]	[1920]		
	173	Properties Glenmore	Settlement	Hazard Reduction	250	Inspect APZ annually and maintain as required	LGA;Other	Wollondilly Council					[1819]	[1920]		
	474	Rural	Human	Community Education	231	Conduct Community Engagement	RFS				[1617]	[1718]	[1819]	[1920]		
	174	Properties Cawdor	Settlement	Hazard Reduction	251	Inspect APZ annually and maintain as required	LGA;Other	Wollondilly Council					[1819]	[1920]	[2021]	[2122]
	475	Rural	Human	Community Education	233	Conduct Community Engagement	RFS				[1617]	[1718]	[1819]	[1920]		
	175	Properties Razorback	Settlement	Hazard Reduction	252	Inspect APZ annually and maintain as required	LGA						[1819]	[1920]	[2021]	[2122]
	176	Burrawang Public School	Human Settlement	Community Education	109	Conduct Community Engagement	FRNSW;RFS						[1819]	[1920]	[2021]	[2122]
	177	Avoca Public School	Human Settlement	Community Education	109	Conduct Community Engagement	FRNSW;RFS						[1819]	[1920]	[2021]	[2122]
	178	NSP - Oakdale Community Hall	Human Settlement	Hazard Reduction	275	Maintain fuels in accordance with Guidelines	LGA;RFS; Other	Wollondilly Council				[1718]	[1819]	[1920]	[2021]	[2122]
	179	NSP - Hill Top RFB Station	Human Settlement	Hazard Reduction	193	Maintain fuels in accordance with Guidelines	LGA;RFS; Other	Wingecarribee Council				[1718]	[1819]	[1920]	[2021]	[2122]
	180	NSP - Colo Vale Community Hall	Human Settlement	Hazard Reduction	193	Maintain fuels in accordance with Guidelines	LGA;RFS; Other	Wingecarribee Council				[1718]	[1819]	[1920]	[2021]	[2122]
	181	NSP - Penrose RFB Station	Human Settlement	Hazard Reduction	193	Maintain fuels in accordance with Guidelines	LGA;RFS; Other	Wingecarribee Council				[1718]	[1819]	[1920]	[2021]	[2122]
	182	NSP -	Human	Hazard	193	Maintain fuels in accordance with	LGA;RFS;	Wingecarribee				[1718]	[1819]	[1920]	[2021]	[2122]

Priority (Risk Rating)	Ass et ID	Asset Name	Class	Strategy	Tr. ID	Action Description	Responsible Agencies	Other RA	Support Agencies	Other SA	1617	1718	1819	1920	2021	2122
		Yerrinbool RFB Station	Settlement	Reduction		Guidelines	Other	Council								
	183	Nangarin Estate -	Human	Community Education	87	Conduct Community Engagement	RFS		Private			[1718]	[1819]	[1920]	[2021]	[2122]
		Mowbray Park	Settlement	Hazard Reduction	92	Conduct Hazard Reduction Burning	RFS		OEH; Private			[1718]	[1819]	[1920]	[2021]	[2122]
		Rural	Human	Community Education	196	Conduct Community Engagement	RFS		Private				[1819]	[1920]	[2021]	[2122]
	184	Properties - Wilton	Settlement	Hazard	207	Conduct Hazard Reduction Burning	RFS						[1819]	[1920]	[2021]	[2122]
		VVIIIOTT		Reduction	253	Inspect APZ annually and maintain as required	LGA;Other	Wollondilly Council					[1819]	[1920]	[2021]	[2122]
		Rural	Lluman	Community Education	133	Conduct Community Engagement	RFS		Private				[1819]	[1920]	[2021]	[2122]
	185	Properties -	Human Settlement	Hazard	134	Conduct Hazard Reduction Burning	TI CL		RFS				[1819]	[1920]	[2021]	[2122]
		Appin		Reduction	254	Inspect APZ annually and maintain as required	LGA;Other	Wollondilly Council				[1718]	[1819]	[1920]	[2021]	[2122]
	186	Koorana Poultry Farm - Tahmoor	Economic	Hazard Reduction	235	Inspect APZ annually and maintain as required	RFS		Private				[1819]	[1920]	[2021]	[2122]
	187	Rural Properties -	Human	Hazard	70	Conduct Hazard Reduction Burning	RFS		Private			[1718]	[1819]	[1920]	[2021]	[2122]
	107	Yanderra	Settlement	Reduction	102	Conduct Hazard Reduction Burning	RFS		Private				[1819]	[1920]	[2021]	[2122]
	188	Robertson area dairy producers	Economic	Community Education	216	Conduct Community Engagement	RFS		Private; DPI		[1617]	[1718]	[1819]	[1920]		
	189	Agricultural properties - Sutton Forest	Economic	Community Education	216	Conduct Community Engagement	RFS		Private; DPI		[1617]	[1718]	[1819]	[1920]		
	190	NSP - Warragamba Public School Hall	Human Settlement	Hazard Reduction	275	Maintain fuels in accordance with Guidelines	LGA;RFS; Other	Wollondilly Council				[1718]	[1819]	[1920]	[2021]	[2122]
	191	Medway Colliery	Economic	Property Planning	256	Consult on Bush Fire Preparedness	RFS							[1920]		[2122]
	192	Oxley Hill,	Human	Community Education	99	Conduct Community Engagement	FRNSW		LGA			[1718]	[1819]	[1920]	[2021]	[2122]
	102	Bowral	Settlement	Hazard Reduction	271	Inspect APZ annually and maintain as required	LGA;Other	Wingecarribee					[1819]	[1920]	[2021]	[2122]
		Gibbergunyah		Community Education	46	Conduct Community Engagement	FRNSW		LGA			[1718]	[1819]	[1920]	[2021]	[2122]
	193	Reserve West Residential	Human Settlement	Hazard Reduction	259	Conduct Hazard Reduction Burning	LGA;Other	Wingecarribee Council	RFS				[1819]	[1920]	[2021]	[2122]
		. tooldorida		Preparedness	80	Maintain fire trails	LGA;Other	Wingecarribee Council				[1718]	[1819]	[1920]	[2021]	[2122]
	194	Gibbergunyah Reserve North	Human	Community Education	46	Conduct Community Engagement	FRNSW		LGA			[1718]	[1819]	[1920]	[2021]	[2122]
		Residential	Settlement	Hazard Reduction	259	Conduct Hazard Reduction Burning	LGA;Other	Wingecarribee Council	RFS				[1819]	[1920]	[2021]	[2122]

Priority (Risk Rating)	Ass et ID	Asset Name	Class	Strategy	Tr. ID	Action Description	Responsible Agencies	Other RA	Support Agencies	Other SA	1617	1718	1819	1920	2021	2122
				Preparedness	80	Maintain fire trails	LGA;Other	Wingecarribee Council				[1718]	[1819]	[1920]	[2021]	[2122]
		Oile beautiful a		Community Education	46	Conduct Community Engagement	FRNSW		LGA			[1718]	[1819]	[1920]	[2021]	[2122]
	195	Gibbergunyah Reserve East Residential	Human Settlement	Hazard Reduction	259	Conduct Hazard Reduction Burning	LGA;Other	Wingecarribee Council	RFS				[1819]	[1920]	[2021]	[2122]
		Residential		Preparedness	80	Maintain fire trails	LGA;Other	Wingecarribee Council				[1718]	[1819]	[1920]	[2021]	[2122]
		Cibb a manufactura b		Community Education	46	Conduct Community Engagement	FRNSW		LGA			[1718]	[1819]	[1920]	[2021]	[2122]
	196	Gibbergunyah Reserve South Residential	Human Settlement	Hazard Reduction	259	Conduct Hazard Reduction Burning	LGA;Other	Wingecarribee Council	RFS				[1819]	[1920]	[2021]	[2122]
		Residential		Preparedness	80	Maintain fire trails	LGA;Other	Wingecarribee Council				[1718]	[1819]	[1920]	[2021]	[2122]
	197	Mt Gibraltar Lookout	Economic	Ignition Management	260	Lock gates and perform regular patrols	LGA;Other	Wingecarribee Council				[1718]	[1819]	[1920]	[2021]	[2122]
	198	Mt Gibraltar	Faanania	Hazard	47	Conduct Hazard Reduction Burning	LGA;Other	Wingecarribee Council	FRNSW; RFS			[1718]	[1819]	[1920]	[2021]	[2122]
	198	Water Assets	Economic	Reduction	49	Inspect APZ annually and maintain as required	LGA;Other	Wingecarribee Council				[1718]	[1819]	[1920]	[2021]	[2122]
	199	Oxley Hill Communicatio n Tower	Economic	Hazard Reduction	264	Inspect APZ annually and maintain as required	Private		RFS				[1819]	[1920]	[2021]	[2122]
	200	Berrima RFB Station	Human Settlement	Hazard Reduction	215	Inspect APZ annually and maintain as required	LGA;Other	Wingecarribee Council	RFS				[1819]	[1920]	[2021]	[2122]
	201	Silverdale RFB Station	Human Settlement	Hazard Reduction	255	Inspect APZ annually and maintain as required	LGA;Other	Wollondilly Council	RFS				[1819]	[1920]	[2021]	[2122]
	202	Canyonleigh RFB Station	Human Settlement	Hazard Reduction	215	Inspect APZ annually and maintain as required	LGA;Other	Wingecarribee Council	RFS				[1819]	[1920]	[2021]	[2122]
	203	Green Valley Sand Mine	Economic	Hazard Reduction	261	Conduct Hazard Reduction Burning	RFS		TI CL; Private; RFS				[1819]	[1920]	[2021]	[2122]
	204	Burrawang Precinct	Economic	Hazard Reduction	263	Inspect APZ annually and maintain as required	CA						[1819]	[1920]	[2021]	[2122]
		Christian		Hazard	238	Conduct Hazard Reduction Burning	OEH		RFS				[1819]	[1920]	[2021]	[2122]
	205	Conference Centre	Economic	Reduction Property	268	Conduct Hazard Reduction Burning	RFS						[1819]	[1920]	[2021]	[2122]
		Contro		Planning	112	Consult on Bush Fire Preparedness	RFS						[1819]	[1920]	[2021]	[2122]
		5 .		Community Education	77	Conduct Community Engagement	RFS		OEH			[1718]	[1819]	[1920]	[2021]	[2122]
	206	Rural- Tugalong Rd	Human Settlement	Hazard Reduction	76	Conduct Hazard Reduction Burning	RFS		Private			[1718]	[1819]	[1920]	[2021]	[2122]
		Canyonleigh	Octionich		257	Conduct Hazard Reduction Burning	OEH		RFS				[1819]	[1920]	[2021]	[2122]
	<u> </u>		Cultural	Preparedness	178	Maintain fire trails	RFS						[1819]	[1920]	[2021]	[2122]
	207	Cultural Asset	Cultural Heritage												<u> </u>	
	208	Alpine Rural (Grass)	Human Settlement	Community Education	241	Conduct Community Engagement	RFS		Private				[1819]	[1920]	[2021]	[2122]

Priority (Risk Rating)	Ass et ID	Asset Name	Class	Strategy	Tr. ID	Action Description	Responsible Agencies	Other RA	Support Agencies	Other SA	1617	1718	1819	1920	2021	2122
				Hazard	240	Conduct Hazard Reduction Burning	RFS		Private				[1819]	[1920]	[2021]	[2122]
				Reduction	267	Inspect SFAZ & maintain as required	OEH						[1819]	[1920]	[2021]	[2122]
	209	B73 Mittagong to Fitzroy Falls	Economic	Hazard Reduction	96	Inspect APZ annually and maintain as required	RMS						[1819]	[1920]	[2021]	[2122]
	210	A48 Illawarra Highway	Economic	Hazard Reduction	96	Inspect APZ annually and maintain as required	RMS						[1819]	[1920]	[2021]	[2122]
	211	BHP - Appin 6 mine shaft	Economic	Hazard Reduction	183	Inspect APZ annually and maintain as required	Private;Other	Wollondilly Council	RFS				[1819]	[1920]	[2021]	[2122]
	212	BHP - Appin 1 & 2 Shafts	Economic	Hazard Reduction	183	Inspect APZ annually and maintain as required	Private;Other	Wollondilly Council	RFS				[1819]	[1920]	[2021]	[2122]
	213	Mittagong Swimming Pool & Rec Centre	Economic	Hazard Reduction	265	Inspect APZ annually and maintain as required	LGA;Other	Wingecarribee Council					[1819]	[1920]	[2021]	[2122]
	214	Welby Garden Centre	Economic	Community Education	151	Conduct Community Engagement	FRNSW		LGA; Private				[1819]	[1920]	[2021]	[2122]
	215	RMS Office	Economic													ĺ
	216	Peppers Craigieburn	Economic	Community Education	266	Conduct Community Engagement	FRNSW		Private; RFS				[1819]	[1920]	[2021]	[2122]
	217	Bowral Golf Course	Economic	Community Education	266	Conduct Community Engagement	FRNSW		Private; RFS				[1819]	[1920]	[2021]	[2122]
	218	Kazcare School Facility	Human Settlement	Community Education	109	Conduct Community Engagement	FRNSW;RFS						[1819]	[1920]	[2021]	[2122]
	219	Mittagong Public School	Human Settlement	Community Education	109	Conduct Community Engagement	FRNSW;RFS						[1819]	[1920]	[2021]	[2122]
	220	St Michaels School	Human Settlement	Community Education	109	Conduct Community Engagement	FRNSW;RFS						[1819]	[1920]	[2021]	[2122]
	221	Renwick Estate	Human Settlement	Community Education	151	Conduct Community Engagement	FRNSW		LGA; Private				[1819]	[1920]	[2021]	[2122]
	222	Tangara/ Highlands School	Human Settlement	Community Education	109	Conduct Community Engagement	FRNSW;RFS						[1819]	[1920]	[2021]	[2122]
	223	Gib Gate	Human Settlement	Community Education	109	Conduct Community Engagement	FRNSW;RFS						[1819]	[1920]	[2021]	[2122]
	224	Gibbergunyah Pre School	Human Settlement	Community Education	109	Conduct Community Engagement	FRNSW;RFS						[1819]	[1920]	[2021]	[2122]
	225	Fitzroy Falls Water Canal	Economic	Hazard Reduction	262	Inspect APZ annually and maintain as required	CA						[1819]	[1920]	[2021]	[2122]
	226	Sewer Treatment Plant - Bowral	Economic	Hazard Reduction	212	Inspect APZ annually and maintain as required	LGA;Other	Wollondilly Council					[1819]	[1920]	[2021]	[2122]
	227	Sewer Treatment Plant - Berrima	Economic	Hazard Reduction	212	Inspect APZ annually and maintain as required	LGA;Other	Wollondilly Council					[1819]	[1920]	[2021]	[2122]
	228	Sewer Treatment Plant -	Economic	Hazard Reduction	212	Inspect APZ annually and maintain as required	LGA;Other	Wollondilly Council					[1819]	[1920]	[2021]	[2122]

Priority (Risk Rating)	Ass et ID	Asset Name	Class	Strategy	Tr. ID	Action Description	Responsible Agencies	Other RA	Support Agencies	Other SA	1617	1718	1819	1920	2021	2122
		Bundanoon														
	229	Birrong Suri	Economic	Community Education	77	Conduct Community Engagement	RFS		OEH			[1718]	[1819]	[1920]	[2021]	[2122]
		Alpaccas		Hazard Reduction	76	Conduct Hazard Reduction Burning	RFS		Private			[1718]	[1819]	[1920]	[2021]	[2122]
	230	Canyonleigh General Store	Human Settlement	Community Education	77	Conduct Community Engagement	RFS		OEH			[1718]	[1819]	[1920]	[2021]	[2122]
	231	Canyonleigh Community	Economic	Hazard	189	Conduct Hazard Reduction Burning	LGA		RFS				[1819]	[1920]	[2021]	[2122]
	231	Hall	Economic	Reduction	270	Inspect APZ annually and maintain as required	LGA						[1819]	[1920]	[2021]	[2122]
	232	Winter Hill Tree Farm	Economic	Community Education	77	Conduct Community Engagement	RFS		OEH			[1718]	[1819]	[1920]	[2021]	[2122]
	233	Solar Springs Health Retreat	Human Settlement	Community Education	101	Conduct Community Engagement	RFS		Private				[1819]	[1920]	[2021]	[2122]
	234	Hill Top Shops	Economic													
	235	Water Reservoir - High	Economic													
	236	NSP - Wilton Community Centre	Human Settlement	Hazard Reduction	275	Maintain fuels in accordance with Guidelines	LGA;RFS; Other	Wollondilly Council				[1718]	[1819]	[1920]	[2021]	[2122]
	237	NSP- Bargo Showground Hall	Human Settlement	Hazard Reduction	275	Maintain fuels in accordance with Guidelines	LGA;RFS; Other	Wollondilly Council				[1718]	[1819]	[1920]	[2021]	[2122]
	238	NSP - The Oaks Hall	Human Settlement	Hazard Reduction	275	Maintain fuels in accordance with Guidelines	LGA;RFS; Other	Wollondilly Council				[1718]	[1819]	[1920]	[2021]	[2122]
	239	NSP - Cawdor Public School	Human Settlement	Hazard Reduction	275	Maintain fuels in accordance with Guidelines	LGA;RFS; Other	Wollondilly Council				[1718]	[1819]	[1920]	[2021]	[2122]
	240	NSP - Thirlmere Shops	Human Settlement	Hazard Reduction	275	Maintain fuels in accordance with Guidelines	LGA;RFS; Other	Wollondilly Council				[1718]	[1819]	[1920]	[2021]	[2122]
	241	NSP- Thirlmere Public School	Human Settlement	Hazard Reduction	275	Maintain fuels in accordance with Guidelines	LGA;RFS; Other	Wollondilly Council				[1718]	[1819]	[1920]	[2021]	[2122]
	242	NSP- Gantry Place, Willow Vale	Human Settlement	Hazard Reduction	193	Maintain fuels in accordance with Guidelines	LGA;RFS; Other	Wingecarribee Council				[1718]	[1819]	[1920]	[2021]	[2122]
	243	NSP - Oakdale Shops	Human Settlement	Hazard Reduction	275	Maintain fuels in accordance with Guidelines	LGA;RFS; Other	Wollondilly Council				[1718]	[1819]	[1920]	[2021]	[2122]
	244	NSP- Wingello CBD	Human Settlement	Hazard Reduction	193	Maintain fuels in accordance with Guidelines	LGA;RFS; Other	Wingecarribee Council				[1718]	[1819]	[1920]	[2021]	[2122]
	245	NSP- New Berrima Sports Ground	Human Settlement	Hazard Reduction	193	Maintain fuels in accordance with Guidelines	LGA;RFS; Other	Wingecarribee Council				[1718]	[1819]	[1920]	[2021]	[2122]
	246	NSP- Winfred Park	Human Settlement	Hazard Reduction	193	Maintain fuels in accordance with Guidelines	LGA;RFS; Other	Wingecarribee Council				[1718]	[1819]	[1920]	[2021]	[2122]
	247	NSP- Bundanoon	Human Settlement	Hazard Reduction	193	Maintain fuels in accordance with Guidelines	LGA;RFS; Other	Wingecarribee Council				[1718]	[1819]	[1920]	[2021]	[2122]

Priority (Risk Rating)	Ass et ID	Asset Name	Class	Strategy	Tr. ID	Action Description	Responsible Agencies	Other RA	Support Agencies	Other SA	1617	1718	1819	1920	2021	2122
		Oval														
	248	NSP- Exeter Park	Human Settlement	Hazard Reduction	193	Maintain fuels in accordance with Guidelines	LGA;RFS; Other	Wingecarribee Council				[1718]	[1819]	[1920]	[2021]	[2122]
	249	NSP - The Oaks Public School	Human Settlement	Hazard Reduction	275	Maintain fuels in accordance with Guidelines	LGA;RFS; Other	Wollondilly Council				[1718]	[1819]	[1920]	[2021]	[2122]
	250	NSP- Welby Hall	Human Settlement	Hazard Reduction	193	Maintain fuels in accordance with Guidelines	LGA;RFS; Other	Wingecarribee Council				[1718]	[1819]	[1920]	[2021]	[2122]
	251	NSP- St Mary's Towers	Human Settlement	Hazard Reduction	275	Maintain fuels in accordance with Guidelines	LGA;RFS; Other	Wollondilly Council				[1718]	[1819]	[1920]	[2021]	[2122]
	252	NSP- Bargo Shops	Human Settlement	Hazard Reduction	193	Maintain fuels in accordance with Guidelines	LGA;RFS; Other	Wingecarribee Council				[1718]	[1819]	[1920]	[2021]	[2122]
	253	NSP- Bunnings Carpark	Human Settlement	Hazard Reduction	193	Maintain fuels in accordance with Guidelines	LGA;RFS; Other	Wingecarribee Council				[1718]	[1819]	[1920]	[2021]	[2122]
	254	NSP- Berrima Reserve	Human Settlement	Hazard Reduction	193	Maintain fuels in accordance with Guidelines	LGA;RFS; Other	Wingecarribee Council				[1718]	[1819]	[1920]	[2021]	[2122]
	255	NSP - Picton Bowling Club	Human Settlement	Hazard Reduction	275	Maintain fuels in accordance with Guidelines	LGA;RFS; Other	Wollondilly Council				[1718]	[1819]	[1920]	[2021]	[2122]
	256	NSP - Carpark behind Council	Human Settlement	Hazard Reduction	275	Maintain fuels in accordance with Guidelines	LGA;RFS; Other	Wollondilly Council				[1718]	[1819]	[1920]	[2021]	[2122]
	257	NSP - Picton High School	Human Settlement	Hazard Reduction	275	Maintain fuels in accordance with Guidelines	LGA;RFS; Other	Wollondilly Council				[1718]	[1819]	[1920]	[2021]	[2122]
	258	NSP- Loseby Pk, Bowral	Human Settlement	Hazard Reduction	193	Maintain fuels in accordance with Guidelines	LGA;RFS; Other	Wingecarribee Council				[1718]	[1819]	[1920]	[2021]	[2122]
	259	NSP- Lackey Oval Moss Vale	Human Settlement	Hazard Reduction	193	Maintain fuels in accordance with Guidelines	LGA;RFS ;Other	Wingecarribee Council				[1718]	[1819]	[1920]	[2021]	[2122]
	260	NSP- Bowral CBD	Human Settlement	Hazard Reduction	193	Maintain fuels in accordance with Guidelines	LGA;RFS; Other	Wingecarribee Council				[1718]	[1819]	[1920]	[2021]	[2122]
	261	NSP- Tahmoor Town Centre Carpark	Human Settlement	Hazard Reduction	275	Maintain fuels in accordance with Guidelines	LGA;RFS;Oth er	Wollondilly Council				[1718]	[1819]	[1920]	[2021]	[2122]
	262	NSP- Wollondilly Youth Hub/ Community Centre	Human Settlement	Hazard Reduction	275	Maintain fuels in accordance with Guidelines	LGA;RFS; Other	Wollondilly Council				[1718]	[1819]	[1920]	[2021]	[2122]
	263	NSP- Appin/ Main Street	Human Settlement	Hazard Reduction	275	Maintain fuels in accordance with Guidelines	LGA;RFS; Other	Wollondilly Council				[1718]	[1819]	[1920]	[2021]	[2122]
	264	NSP- Adjacent Bargo Hotel	Human Settlement	Hazard Reduction	275	Maintain fuels in accordance with Guidelines	LGA;RFS; Other	Wollondilly Council				[1718]	[1819]	[1920]	[2021]	[2122]
	265	NSP - Robertson Community Hall	Human Settlement	Hazard Reduction	193	Maintain fuels in accordance with Guidelines	LGA;RFS; Other	Wingecarribee Council				[1718]	[1819]	[1920]	[2021]	[2122]
	266	NSP - Coles Express Service	Human Settlement	Hazard Reduction	193	Maintain fuels in accordance with Guidelines	LGA;RFS; Other	Wingecarribee Council				[1718]	[1819]	[1920]	[2021]	[2122]

Priority (Risk Rating)	Ass et ID	Asset Name	Class	Strategy	Tr. ID	Action Description	Responsible Agencies	Other RA	Support Agencies	Other SA	1617	1718	1819	1920	2021	2122
		Station														
	267	NSP - Mt Hunter Community Hall	Human Settlement	Hazard Reduction	275	Maintain fuels in accordance with Guidelines	LGA;RFS; Other	Wollondilly Council				[1718]	[1819]	[1920]	[2021]	[2122]
	268	Winery - Tertini Wines	Economic	Community Education	216	Conduct Community Engagement	RFS		Private; DPI		[1617]	[1718]	[1819]	[1920]		
	269	Winery - Joadja Vineyards	Economic	Community Education	216	Conduct Community Engagement	RFS		Private; DPI		[1617]	[1718]	[1819]	[1920]		
	270	Winery - Artemis Wines	Economic	Community Education	216	Conduct Community Engagement	RFS		Private; DPI		[1617]	[1718]	[1819]	[1920]		
	271	Winery - Marist Wines	Economic	Community Education	216	Conduct Community Engagement	RFS		Private; DPI		[1617]	[1718]	[1819]	[1920]		
	272	Winery - Centennial Vineyards	Economic	Community Education	216	Conduct Community Engagement	RFS		Private; DPI		[1617]	[1718]	[1819]	[1920]		
	273	Winery - Meadowcroft Wines	Economic	Community Education	216	Conduct Community Engagement	RFS		Private; DPI		[1617]	[1718]	[1819]	[1920]		
	274	Winery - Bou- Saada	Economic	Community Education	216	Conduct Community Engagement	RFS		Private; DPI		[1617]	[1718]	[1819]	[1920]		
	275	Winery - McVitty Grove	Economic	Community Education	216	Conduct Community Engagement	RFS		Private; DPI		[1617]	[1718]	[1819]	[1920]		
	276	Winery - Bendooley Estate	Economic	Community Education	216	Conduct Community Engagement	RFS		Private; DPI		[1617]	[1718]	[1819]	[1920]		
	277	Winery - Southern Highlands Wines	Economic	Community Education	216	Conduct Community Engagement	RFS		Private; DPI		[1617]	[1718]	[1819]	[1920]		
	278	Winery - Cherry Tree Hill	Economic	Community Education	216	Conduct Community Engagement	RFS		Private; DPI		[1617]	[1718]	[1819]	[1920]		
	279	Winery - Eling Forest Winery	Economic	Community Education	216	Conduct Community Engagement	RFS		Private; DPI		[1617]	[1718]	[1819]	[1920]		
	280	Winery - Cuttaway Hill Wines	Economic	Community Education	216	Conduct Community Engagement	RFS		Private; DPI		[1617]	[1718]	[1819]	[1920]		
	281	Winery - Sutton Forest Estate	Economic	Community Education	216	Conduct Community Engagement	RFS		Private; DPI		[1617]	[1718]	[1819]	[1920]		
	282	Winery - Banjos Run	Economic	Community Education	216	Conduct Community Engagement	RFS		Private; DPI		[1617]	[1718]	[1819]	[1920]		
	283	Winery - Sallys Corner Wines	Economic	Community Education	216	Conduct Community Engagement	RFS		Private; DPI		[1617]	[1718]	[1819]	[1920]		
	284	Winery - St Maur Wines	Economic	Community Education	216	Conduct Community Engagement	RFS		Private; DPI		[1617]	[1718]	[1819]	[1920]		

Priority (Risk Rating)	Ass et ID	Asset Name	Class	Strategy	Tr. ID	Action Description	Responsible Agencies	Other RA	Support Agencies	Other SA	1617	1718	1819	1920	2021	2122
	285	Moss Vale to Unanderra train line	Economic	Ignition Management	191	Report all Fires to 000	ARTC						[1819]	[1920]	[2021]	[2122]
	286	Acacia baueri subsp. aspera	Environmental													
	287	Epacris purpurascens var. purpurascens	Environmental													
	288	Small-flower	Environmental													
	289	Flockton Wattle	Environmental													
	290	,	Environmental													
	291	Kunzea	Environmental													
	292	Waterfall Greenhood	Environmental													
	293	Grevillea	Environmental													
	294	Wingello Grevillea	Environmental													
	295	Velvet Zieria	Environmental													
	296	-	Environmental													
	297	Wingello Grevillea	Environmental													
	298	Velvet Zieria	Environmental													
	299	Dwarf Phyllota	Environmental													
	300	Dwarf Phyllota	Environmental													
	301	Durham Green Retirement Village	Human Settlement	Community Education	274	Conduct Community Engagement	RFS				[1617]	[1718]	[1819]	[1920]		
	302	Sutton Forest Public School	Human Settlement	Community Education	109	Conduct Community Engagement	FRNSW;RFS						[1819]	[1920]	[2021]	[2122]
	303	Kangaloon Public School	Human Settlement	Community Education	109	Conduct Community Engagement	FRNSW;RFS						[1819]	[1920]	[2021]	[2122]
	304	Glenquarry Public School	Human Settlement	Community Education	109	Conduct Community Engagement	FRNSW;RFS						[1819]	[1920]	[2021]	[2122]
	305	Air Services Navigation Tower	Economic	Hazard Reduction	129	Inspect APZ annually and maintain as required	Private		RFS				[1819]	[1920]	[2021]	[2122]
3B (High)	306	Nattai Tower and Nattai Village water tank	Economic	Hazard Reduction	277	Inspect APZ annually and maintain as required	CA		OEH				[1819]	[1920]	[2021]	[2122]
	307	Poultry Farms Lakesland	Economic	Hazard Reduction	276	Conduct Hazard Reduction Burning	RFS		OEH; Private				[1819]	[1920]	[2021]	[2122]

Priority (Risk Rating)	Ass et ID	Asset Name	Class	Strategy	Tr. ID	Action Description	Responsible Agencies	Other RA	Support Agencies	Other SA	1617	1718	1819	1920	2021	2122
	308	Yanderra Primary School	Human Settlement	Community Education	136	Conduct Community Engagement	RFS		Private		[1617]	[1718]	[1819]	[1920]		
3C (High)	0	Peatlands & Swamps of SE Highlands EEC	Environmental													
3C (Flight)	309	Robertson Basalt Rainforest EEC	Environmental													
	0	Rain Gauge Sites	Economic	Hazard Reduction	262	Inspect APZ annually and maintain as required	CA						[1819]	[1920]	[2021]	[2122]
		Wingecarribee Cemeteries	Cultural Heritage	Hazard Reduction	288	Inspect APZ annually and maintain as required	LGA						[1819]	[1920]	[2021]	[2122]
	310	Cataract Scout	Economic	Hazard Reduction	280	Conduct Hazard Reduction Burning	RFS		CA; TI CL				[1819]	[1920]	[2021]	[2122]
	0.0	Camp	Locitornio	Preparedness	282	Maintain fire trails	CA						[1819]	[1920]	[2021]	[2122]
	311	Lake Werri Berri Picnic facility	Economic	Hazard Reduction	284	Inspect APZ annually and maintain as required	OEH						[1819]	[1920]	[2021]	[2122]
	312	Lake Couridjah Picnic Facility	Economic	Hazard Reduction	285	Inspect APZ annually and maintain as required	OEH						[1819]	[1920]	[2021]	[2122]
	313	Burragorang lookout Picnic Facility	Economic	Hazard Reduction	286	Inspect APZ annually and maintain as required	OEH						[1819]	[1920]	[2021]	[2122]
	314	Letterbox fire tower	Economic	Hazard Reduction	283	Inspect APZ annually and maintain as required	CA						[1819]	[1920]	[2021]	[2122]
3D (High)	315	Wedderburn	Economic	Hazard Reduction	278	Conduct Hazard Reduction Burning	TI CL		Private; RFS				[1819]	[1920]	[2021]	[2122]
	0.10	Airstrip	20011011110	Preparedness	162	Maintain fire trails	TI CL						[1819]	[1920]	[2021]	[2122]
	316	Wollondilly Camp	Economic	Hazard Reduction	281	Inspect APZ annually and maintain as required	CA		OEH				[1819]	[1920]	[2021]	[2122]
	317	Cedar Ford Camp & Gauging Station	Economic	Hazard Reduction	279	Inspect APZ annually and maintain as required	CA		OEH				[1819]	[1920]	[2021]	[2122]
	318	Butchers Creek Camp	Economic	Hazard Reduction	262	Inspect APZ annually and maintain as required	CA						[1819]	[1920]	[2021]	[2122]
	040	Biloela Outdoor	F	Hazard Reduction	84	Conduct Hazard Reduction Burning	FCNSW						[1819]	[1920]	[2021]	[2122]
	319	Education Group	Economic	Property Planning	177	Consult on Bush Fire Preparedness	RFS						[1819]	[1920]	[2021]	[2122]
	320	Wooglemai Education Centre	Economic	Property Planning	177	Consult on Bush Fire Preparedness	RFS						[1819]	[1920]	[2021]	[2122]
	321	Sewer Pumping	Economic	Hazard Reduction	212	Inspect APZ annually and maintain as required	LGA;Other	Wollondilly Council					[1819]	[1920]	[2021]	[2122]

Priority (Risk Rating)	Ass et ID	Asset Name	Class	Strategy	Tr. ID	Action Description	Responsible Agencies	Other RA	Support Agencies	Other SA	1617	1718	1819	1920	2021	2122
		Stations - Hill Top														
	322	Sewer Pump Stations - Mittagong	Economic	Hazard Reduction	212	Inspect APZ annually and maintain as required	LGA;Other	Wollondilly Council					[1819]	[1920]	[2021]	[2122]
	323	Sewer Pumping Station - Colo Vale	Economic	Hazard Reduction	212	Inspect APZ annually and maintain as required	LGA;Other	Wollondilly Council					[1819]	[1920]	[2021]	[2122]
	324	Sewer Pump Station - Bundanoon	Economic	Hazard Reduction	212	Inspect APZ annually and maintain as required	LGA;Other	Wollondilly Council					[1819]	[1920]	[2021]	[2122]
	325	Water Pumping Station - Meryla	Economic	Hazard Reduction	212	Inspect APZ annually and maintain as required	LGA;Other	Wollondilly Council					[1819]	[1920]	[2021]	[2122]
	326	Water Pumping Station - Medway	Economic	Hazard Reduction	212	Inspect APZ annually and maintain as required	LGA;Other	Wollondilly Council					[1819]	[1920]	[2021]	[2122]
	327	Joadja Rural properties	Human Settlement	Hazard Reduction	289	Conduct Hazard Reduction Burning	RFS		TI CL				[1819]	[1920]	[2021]	[2122]
	328	Pearce St, Elizabeth Way, Rocky Waterholes Rd - Hill Top	Economic	Hazard Reduction	287	Inspect APZ annually and maintain as required	LGA;Other	Wingecarribee Council				[1718]	[1819]	[1920]	[2021]	[2122]
	329	Wattle Ridge Road, West Parade - Hill Top	Economic	Hazard Reduction	287	Inspect APZ annually and maintain as required	LGA;Other	Wingecarribee Council				[1718]	[1819]	[1920]	[2021]	[2122]
	330	Wilson Drive	Economic	Hazard Reduction	287	Inspect APZ annually and maintain as required	LGA;Other	Wingecarribee Council				[1718]	[1819]	[1920]	[2021]	[2122]
		APA Group Assets	Economic													
	0	Meryla Road, Meryla	Economic	Hazard Reduction	287	Inspect APZ annually and maintain as required	LGA;Other	Wingecarribee Council				[1718]	[1819]	[1920]	[2021]	[2122]
		Nowra Road, Fitzroy Falls	Economic	Hazard Reduction	287	Inspect APZ annually and maintain as required	LGA;Other	Wingecarribee Council				[1718]	[1819]	[1920]	[2021]	[2122]
4 (Medium)	331	APA Moomba- Sydney & Ethane High Pressure Gas Pipelines	Economic			·										
	332	Mittagong Airstrip	Economic	Hazard Reduction	292	Inspect APZ annually and maintain as required	Private		RFS				[1819]	[1920]	[2021]	[2122]
				Community Education	42	Conduct Community Engagement	RFS		LGA; OEH			[1718]	[1819]	[1920]	[2021]	[2122]
	333	Yerrinbool Nth Rural	Human Settlement	Hazard	139	Conduct Hazard Reduction Burning	OEH		RFS			[1718]	[1819]	[1920]	[2021]	[2122]
				Reduction	290	Conduct Hazard Reduction Burning	LGA;Other	Wingecarribee	OEH;				[1819]	[1920]	[2021]	[2122]

Priority (Risk Rating)	Ass et ID	Asset Name	Class	Strategy	Tr. ID	Action Description	Responsible Agencies	Other RA	Support Agencies	Other SA	1617	1718	1819	1920	2021	2122
								Council	RFS							
				Preparedness	149	Maintain fire trails	OEH					[1718]	[1819]	[1920]	[2021]	[2122]
	334	Elsmore Communicatio ns Tower	Economic	Hazard Reduction	300	Inspect APZ annually and maintain as required	FCNSW		RFS				[1819]	[1920]	[2021]	[2122]
	335	Rural Properties-	Human	Community Education	305	Conduct Community Engagement	RFS		Private				[1819]	[1920]	[2021]	[2122]
	333	Picton	Settlement	Hazard Reduction	304	Conduct Hazard Reduction Burning	RFS		Private				[1819]	[1920]	[2021]	[2122]
	336	Goodmans Ford Tourist Facilities	Economic	Property Planning	302	Consult on Bush Fire Preparedness	RFS		Private					[1920]		[2122]
	337	Bowmans Historic site	Cultural Heritage													
				Community Education	241	Conduct Community Engagement	RFS		Private				[1819]	[1920]	[2021]	[2122]
	338	Alpine Rural (Forest)	Human Settlement	Hazard	139	Conduct Hazard Reduction Burning	OEH		RFS			[1718]	[1819]	[1920]	[2021]	[2122]
				Reduction	240	Conduct Hazard Reduction Burning	RFS		Private				[1819]	[1920]	[2021]	[2122]
	339	Bundanoon Creek Dam Infrastructure	Economic	Hazard Reduction	301	Inspect APZ annually and maintain as required	LGA;Other	Wingecarribee Council					[1819]	[1920]	[2021]	[2122]
	0.40	Cecil Hoskins	Human	Community Education	78	Conduct Community Engagement	FRNSW		LGA			[1718]	[1819]	[1920]	[2021]	[2122]
	340	NR Burradoo - residential	Settlement	Hazard Reduction	312	Inspect SFAZ & maintain as required	OEH						[1819]	[1920]	[2021]	[2122]
	341	Wingecarribee Reservoiur. Isolated properties	Human Settlement	Community Education	291	Conduct Community Engagement	RFS		CA				[1819]	[1920]	[2021]	[2122]
		Isolated Rural		Community Education	77	Conduct Community Engagement	RFS		OEH			[1718]	[1819]	[1920]	[2021]	[2122]
	342	Canyonleigh Nth Tugalong	Human Settlement	Hazard	76	Conduct Hazard Reduction Burning	RFS		Private			[1718]	[1819]	[1920]	[2021]	[2122]
		Null rugalong		Reduction	257	Conduct Hazard Reduction Burning	OEH		RFS				[1819]	[1920]	[2021]	[2122]
		Rural Properties W		Community Education	77	Conduct Community Engagement	RFS		OEH			[1718]	[1819]	[1920]	[2021]	[2122]
	343	of Tugalong Rd.	Human Settlement	Hazard Reduction	76	Conduct Hazard Reduction Burning	RFS		Private			[1718]	[1819]	[1920]	[2021]	[2122]
		Canyonleigh		Preparedness	178	Maintain fire trails	RFS						[1819]	[1920]	[2021]	[2122]
				Community Education	127	Conduct Community Engagement	RFS		Private				[1819]	[1920]	[2021]	[2122]
	344	Isolated Rural	Human	Hazard	125	Conduct Hazard Reduction Burning	TI CL		RFS				[1819]	[1920]	[2021]	[2122]
	044	_ Berrima	Settlement	Reduction	313	Inspect APZ annually and maintain as required	LGA;Other	Wingecarribee					[1819]	[1920]	[2021]	[2122]
				Preparedness	314	Maintain fire trails	LGA;Other	Wingecarribee					[1819]	[1920]	[2021]	[2122]

Priority (Risk Rating)	Ass et ID	Asset Name	Class	Strategy	Tr. ID	Action Description	Responsible Agencies	Other RA	Support Agencies	Other SA	1617	1718	1819	1920	2021	2122
				Community Education	127	Conduct Community Engagement	RFS		Private				[1819]	[1920]	[2021]	[2122]
	345	Medway	Human	Hazard Reduction	125	Conduct Hazard Reduction Burning	TI CL		RFS				[1819]	[1920]	[2021]	[2122]
		Village	Settlement	Preparedness	299	Maintain fire trails	TI CL		RFS				[1819]	[1920]	[2021]	[2122]
				1 reparedness	315	Maintain fire trails	LGA;Other	Wingecarribee					[1819]	[1920]	[2021]	[2122]
				Community Education	127	Conduct Community Engagement	RFS		Private				[1819]	[1920]	[2021]	[2122]
	346	Isolated Rural Medway	Human Settlement	Hazard Reduction	125	Conduct Hazard Reduction Burning	TI CL		RFS				[1819]	[1920]	[2021]	[2122]
				Preparedness	299	Maintain fire trails	TI CL		RFS				[1819]	[1920]	[2021]	[2122]
				Community Education	133	Conduct Community Engagement	RFS		Private				[1819]	[1920]	[2021]	[2122]
	347	Appin Village	Human	Hazard	134	Conduct Hazard Reduction Burning	TI CL		RFS				[1819]	[1920]	[2021]	[2122]
	347	Applit Village	Settlement	Reduction	307	Inspect APZ annually and maintain as required	OEH		CA				[1819]	[1920]	[2021]	[2122]
				Preparedness	303	Maintain fire trails	TI CL						[1819]	[1920]	[2021]	[2122]
	348	Maldon Industrial	Economic	Hazard Reduction	308	Inspect APZ annually and maintain as required	LGA;Other	Wollondilly Council					[1819]	[1920]	[2021]	[2122]
	040	Estate	Loonomic	Property Planning	295	Consult on Bush Fire Preparedness	RFS		Private					[1920]		[2122]
	349	Queen Victoria Hospital	Human Settlement	Community Education	298	Conduct Community Engagement	RFS						[1819]	[1920]	[2021]	[2122]
	350	Appin Sports Ground	Economic	Hazard Reduction	296	Inspect APZ annually and maintain as required	LGA;Other	Wollondilly Council					[1819]	[1920]	[2021]	[2122]
	251	Wanga Dd	Cooperaio	Hazard	297	Inspect APZ annually and maintain as required	Private						[1819]	[1920]	[2021]	[2122]
	351	Wonga Rd	Economic	Reduction	309	Inspect APZ annually and maintain as required	LGA;Other	Wollondilly Council					[1819]	[1920]	[2021]	[2122]
	352	Tahmoor West	Human Settlement	Community Education	293	Conduct Community Engagement	RFS		Private			[1718]	[1819]	[1920]	[2021]	[2122]
	353	Tahmoor	Economic	Hazard Reduction	294	Conduct Hazard Reduction Burning	RFS		TI CL; Private				[1819]	[1920]	[2021]	[2122]
	333	Xstrata Mine	Economic	Preparedness	160	Maintain fire trails	TI CL		Other	X Strata			[1819]	[1920]	[2021]	[2122]
	354	Isolated properties Hatton's	Human Settlement	Community Education	5	Conduct Community Engagement	RFS					[1718]	[1819]	[1920]	[2021]	[2122]
	255	Rural	Human	Community Education	293	Conduct Community Engagement	RFS		Private			[1718]	[1819]	[1920]	[2021]	[2122]
	355	Properties - Tahmoor	Settlement	Hazard Reduction	306	Conduct Hazard Reduction Burning	RFS		Private; RFS				[1819]	[1920]	[2021]	[2122]
	356	Berrima Scout Camp	Economic	Property Planning	310	Consult on Bush Fire Preparedness	RFS						[1819]	[1920]	[2021]	[2122]
	357	Camp Wombaroo Outdoor Education	Economic	Property Planning	177	Consult on Bush Fire Preparedness	RFS						[1819]	[1920]	[2021]	[2122]

Priority (Risk Rating)	Ass et ID	Asset Name	Class	Strategy	Tr. ID	Action Description	Responsible Agencies	Other RA	Support Agencies	Other SA	1617	1718	1819	1920	2021	2122
	358	Medway Dam Water Supply	Economic	Hazard Reduction	262	Inspect APZ annually and maintain as required	CA						[1819]	[1920]	[2021]	[2122]
	359	Gibbergunyah Recreation	Economic	Ignition Management	260	Lock gates and perform regular patrols	LGA;Other	Wingecarribee Council				[1718]	[1819]	[1920]	[2021]	[2122]
	360	Orangeville/W erombi RFB Station	Human Settlement	Hazard Reduction	255	Inspect APZ annually and maintain as required	LGA;Other	Wollondilly Council	RFS				[1819]	[1920]	[2021]	[2122]
	361	Oakdale RFB Station	Human Settlement	Hazard Reduction	255	Inspect APZ annually and maintain as required	LGA;Other	Wollondilly Council	RFS				[1819]	[1920]	[2021]	[2122]
	362	Lakesland RFB Station	Human Settlement	Hazard Reduction	255	Inspect APZ annually and maintain as required	LGA;Other	Wollondilly Council	RFS				[1819]	[1920]	[2021]	[2122]
	363	Yanderra RFB Station	Human Settlement	Hazard Reduction	255	Inspect APZ annually and maintain as required	LGA;Other	Wollondilly Council	RFS				[1819]	[1920]	[2021]	[2122]
	364	Alpine RFB Station	Human Settlement	Hazard Reduction	215	Inspect APZ annually and maintain as required	LGA;Other	Wingecarribee Council	RFS				[1819]	[1920]	[2021]	[2122]
	365	Woodlands RFB Station	Human Settlement	Hazard Reduction	215	Inspect APZ annually and maintain as required	LGA;Other	Wingecarribee Council	RFS				[1819]	[1920]	[2021]	[2122]
	366	Wollondilly RFB Station	Human Settlement	Hazard Reduction	215	Inspect APZ annually and maintain as required	LGA;Other	Wingecarribee Council	RFS				[1819]	[1920]	[2021]	[2122]
	367	Mandemar RFB Station	Human Settlement	Hazard Reduction	215	Inspect APZ annually and maintain as required	LGA;Other	Wingecarribee Council	RFS				[1819]	[1920]	[2021]	[2122]
	368	Wingecarribee Precinct	Economic	Hazard Reduction	262	Inspect APZ annually and maintain as required	CA						[1819]	[1920]	[2021]	[2122]
	369	BHP - Power substation	Economic	Hazard Reduction	183	Inspect APZ annually and maintain as required	Private;Other	Wollondilly Council	RFS				[1819]	[1920]	[2021]	[2122]
	370	Mittagong Golf Club	Economic	Community Education	311	Conduct Community Engagement	FRNSW		Private		[1617]	[1718]	[1819]	[1920]		
	371	Irons Mine Oval	Economic	Hazard Reduction	265	Inspect APZ annually and maintain as required	LGA;Other	Wingecarribee Council					[1819]	[1920]	[2021]	[2122]
	372	Lake Alexandra Picnic area	Economic	Hazard Reduction	265	Inspect APZ annually and maintain as required	LGA;Other	Wingecarribee Council					[1819]	[1920]	[2021]	[2122]
	373	Berrima Road, Berrima	Economic	Hazard Reduction	287	Inspect APZ annually and maintain as required	LGA;Other	Wingecarribee Council				[1718]	[1819]	[1920]	[2021]	[2122]
				Community Education	79	Conduct Community Engagement	FRNSW		LGA			[1718]	[1819]	[1920]	[2021]	[2122]
	374	Bowral North	Human	Hazard	179	Conduct Hazard Reduction Burning	LGA;Other	Wingecarribee Council	FRNSW; RFS				[1819]	[1920]	[2021]	[2122]
	374	Downal North	Settlement	Reduction	180	Inspect APZ annually and maintain as required	LGA;Other	Wingecarribee Council					[1819]	[1920]	[2021]	[2122]
				Preparedness	80	Maintain fire trails	LGA;Other	Wingecarribee Council				[1718]	[1819]	[1920]	[2021]	[2122]
	375	Zen Oasis	Economic	Property Planning	177	Consult on Bush Fire Preparedness	RFS						[1819]	[1920]	[2021]	[2122]
	376	Arthursleigh	Economic	Community Education	77	Conduct Community Engagement	RFS		OEH			[1718]	[1819]	[1920]	[2021]	[2122]
	377	Water Reservoir - Medium	Economic													
	378	Bowral Pistol Club	Economic	Property Planning	316	Consult on Bush Fire Preparedness	RFS		Private				_	[1920]		[2122]

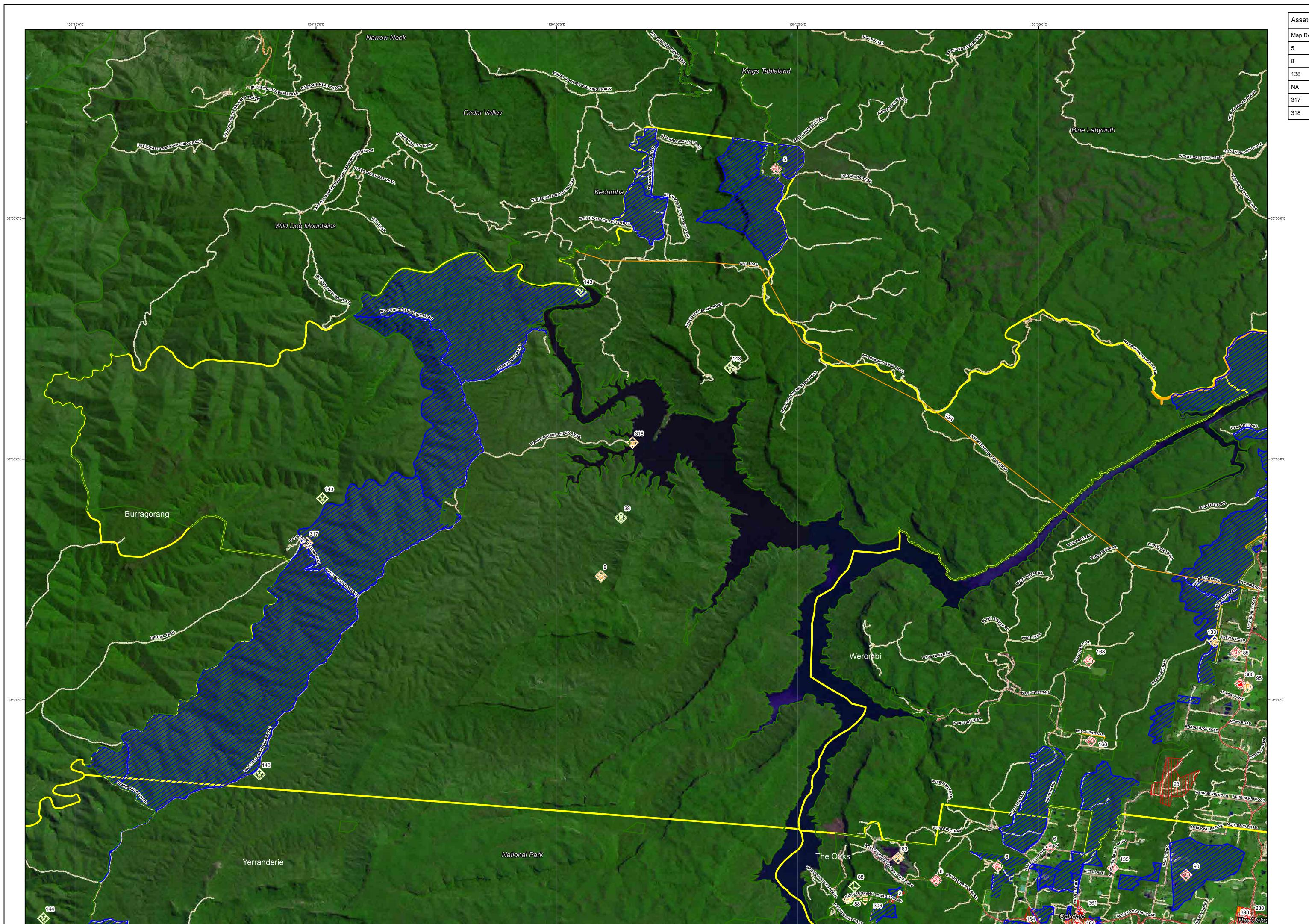
Priority (Risk Rating)	Ass et ID	Asset Name	Class	Strategy	Tr.	Action Description	Responsible Agencies	Other RA	Support Agencies	Other SA	1617	1718	1819	1920	2021	2122
	379	Elizabeth Macarthur	Human	Hazard Reduction	317	Inspect APZ annually and maintain as required	Other	EMAI					[1819]	[1920]	[2021]	[2122]
	070	Agriculture Institute	Settlement	Property Planning	318	Consult on Bush Fire Preparedness	RFS							[1920]		[2122]
	380	Kells Creek Road, Woodlands	Economic	Hazard Reduction	287	Inspect APZ annually and maintain as required	LGA;Other	Wingecarribee Council				[1718]	[1819]	[1920]	[2021]	[2122]
	381	Old Hume Highway - Alpine/Yerrinb ool	Economic	Hazard Reduction	287	Inspect APZ annually and maintain as required	LGA;Other	Wingecarribee Council				[1718]	[1819]	[1920]	[2021]	[2122]
	382	Various Roads, Yerrinbool	Economic	Hazard Reduction	287	Inspect APZ annually and maintain as required	LGA;Other	Wingecarribee Council				[1718]	[1819]	[1920]	[2021]	[2122]
	383	Braemar Avenue, Braemar	Economic	Hazard Reduction	287	Inspect APZ annually and maintain as required	LGA;Other	Wingecarribee Council				[1718]	[1819]	[1920]	[2021]	[2122]
	384	Wombeyan Caves Road, High Range	Economic	Hazard Reduction	287	Inspect APZ annually and maintain as required	LGA;Other	Wingecarribee Council				[1718]	[1819]	[1920]	[2021]	[2122]
	385	Oxley Drive,	Economic	Hazard	47	Conduct Hazard Reduction Burning	LGA;Other	Wingecarribee Council	FRNSW; RFS			[1718]	[1819]	[1920]	[2021]	[2122]
	303	Mittagong	LCOHOITIC	Reduction	49	Inspect APZ annually and maintain as required	LGA;Other	Wingecarribee Council				[1718]	[1819]	[1920]	[2021]	[2122]
	386	Diamond Fields Road, Mittagong	Economic	Hazard Reduction	287	Inspect APZ annually and maintain as required	LGA;Other	Wingecarribee Council				[1718]	[1819]	[1920]	[2021]	[2122]
	387	Teudts Road, Penrose	Economic	Hazard Reduction	287	Inspect APZ annually and maintain as required	LGA;Other	Wingecarribee Council				[1718]	[1819]	[1920]	[2021]	[2122]
	388	Kareela Road, Penrose Road, Penrose/Wing ello	Economic	Hazard Reduction	287	Inspect APZ annually and maintain as required	LGA;Other	Wingecarribee Council				[1718]	[1819]	[1920]	[2021]	[2122]
	389	Murrimba Road, Bumballa Road, Wingello	Economic	Hazard Reduction	287	Inspect APZ annually and maintain as required	LGA;Other	Wingecarribee Council				[1718]	[1819]	[1920]	[2021]	[2122]
	390	Deane's Paperbark	Environmental							_						
	391	Epacris purpurascens var. purpurascens	Environmental													
	392	Small-flower Grevillea	Environmental													
	393	Grevillea parviflora subsp. parviflora	Environmental													

Priority (Risk Rating)	Ass et ID	Asset Name	Class	Strategy	Tr. ID	Action Description	Responsible Agencies	Other RA	Support Agencies	Other SA	1617	1718	1819	1920	2021	2122
	394	Black Gum	Environmental													
		Tugalong		Preparedness	178	Maintain fire trails	RFS						[1819]	[1920]	[2021]	[2122]
	395	Station	Economic	Property Planning	320	Consult on Bush Fire Preparedness	RFS		Private					[1920]		[2122]
		Rural		Community Education	77	Conduct Community Engagement	RFS		OEH			[1718]	[1819]	[1920]	[2021]	[2122]
	396	Residential Foxgrove Rd	Human Settlement	Hazard Reduction	76	Conduct Hazard Reduction Burning	RFS		Private			[1718]	[1819]	[1920]	[2021]	[2122]
		Canyonleigh		Preparedness	178	Maintain fire trails	RFS						[1819]	[1920]	[2021]	[2122]
				Community Education	127	Conduct Community Engagement	RFS		Private				[1819]	[1920]	[2021]	[2122]
					125	Conduct Hazard Reduction Burning	TI CL		RFS				[1819]	[1920]	[2021]	[2122]
	397	New Berrima	Human	Hazard Reduction	270	Inspect APZ annually and maintain as required	LGA						[1819]	[1920]	[2021]	[2122]
			Settlement		329	Conduct Hazard Reduction Burning	LGA;Other	Wingecarribee					[1819]	[1920]	[2021]	[2122]
				Droporodpoo	299	Maintain fire trails	TI CL		RFS				[1819]	[1920]	[2021]	[2122]
				Preparedness	328	Maintain fire trails	LGA;Other	Wingecarribee					[1819]	[1920]	[2021]	[2122]
	398	The Oaks	Human	Community Education	135	Conduct Community Engagement	RFS		Private				[1819]	[1920]	[2021]	[2122]
	398	Village	Settlement	Hazard Reduction	327	Inspect APZ annually and maintain as required	LGA;Other	Wingecarribee Council					[1819]	[1920]	[2021]	[2122]
NA (Low)				Community Education	298	Conduct Community Engagement	RFS						[1819]	[1920]	[2021]	[2122]
			Library and	Hazard	321	Conduct Hazard Reduction Burning	RFS		Private				[1819]	[1920]	[2021]	[2122]
	399	Thirlmere	Human Settlement	Reduction	326	Inspect APZ annually and maintain as required	LGA;Other	Wollondilly Council					[1819]	[1920]	[2021]	[2122]
				Preparedness	6	Implement SWS and Blue Hydrant Marker programme	RFS		Other	Sydney Water		[1718]	[1819]	[1920]	[2021]	[2122]
	400		Human	Community Education	113	Conduct Community Engagement	RFS		Private; Other	Mine Lease Holders (Xstrata			[1819]	[1920]	[2021]	[2122]
	400	Bargo East	Settlement	Hazard	103	Conduct Hazard Reduction Burning	TI CL		RFS				[1819]	[1920]	[2021]	[2122]
				Reduction	212	Inspect APZ annually and maintain as required	LGA;Other	Wollondilly Council					[1819]	[1920]	[2021]	[2122]
				Preparedness	160	Maintain fire trails	TI CL		Other	X Strata			[1819]	[1920]	[2021]	[2122]
	401	Rural Properties Theresa Park	Human Settlement	Community Education	322	Conduct Community Engagement	RFS				[1617]	[1718]	[1819]	[1920]		
	402	Rural Properties Mount Hunter	Human Settlement	Community Education	323	Conduct Community Engagement	RFS				[1617]	[1718]	[1819]	[1920]		

Priority (Risk Rating)	Ass et ID	Asset Name	Class	Strategy	Tr. ID	Action Description	Responsible Agencies	Other RA	Support Agencies	Other SA	1617	1718	1819	1920	2021	2122
	403	Rural Properties Menangle	Human Settlement	Community Education	274	Conduct Community Engagement	RFS				[1617]	[1718]	[1819]	[1920]		
	404	Camden Park Residential	Human Settlement	Community Education	324	Conduct Community Engagement	RFS				[1617]	[1718]	[1819]	[1920]		
	405	Picton Residential	Human Settlement	Community Education	319	Conduct Community Engagement	FRNSW		Private		[1617]	[1718]	[1819]	[1920]		
	406	330Kv East NS	Economic	Hazard Reduction	91	Inspect APZ annually and maintain as required	Other	Integral, Endeavour, Transgrid					[1819]	[1920]	[2021]	[2122]
	407	Brownlow Hill	Human Settlement	Community Education	325	Conduct Community Engagement	RFS				[1617]	[1718]	[1819]	[1920]		
	408	Douglas Pk Primary School	Human Settlement	Community Education	136	Conduct Community Engagement	RFS		Private		[1617]	[1718]	[1819]	[1920]		
	409	Robertson Public School	Human Settlement	Community Education	109	Conduct Community Engagement	FRNSW;RFS						[1819]	[1920]	[2021]	[2122]
	410	Exeter Public School	Human Settlement	Community Education	109	Conduct Community Engagement	FRNSW;RFS						[1819]	[1920]	[2021]	[2122]
	411	Berrima Public School	Human Settlement	Community Education	109	Conduct Community Engagement	FRNSW;RFS						[1819]	[1920]	[2021]	[2122]
	412	Pheasants Nest RFB Station	Human Settlement	Hazard Reduction	255	Inspect APZ annually and maintain as required	LGA;Other	Wollondilly Council	RFS				[1819]	[1920]	[2021]	[2122]
	413	Chevalier College	Human Settlement	Community Education	109	Conduct Community Engagement	FRNSW;RFS						[1819]	[1920]	[2021]	[2122]
	414	Oxley College	Human Settlement	Community Education	109	Conduct Community Engagement	FRNSW;RFS						[1819]	[1920]	[2021]	[2122]
	415	Tudor House School	Human Settlement	Community Education	109	Conduct Community Engagement	FRNSW;RFS						[1819]	[1920]	[2021]	[2122]
	416	Mittagong Pre School	Human Settlement	Community Education	109	Conduct Community Engagement	FRNSW;RFS						[1819]	[1920]	[2021]	[2122]
	417	Water Reservoir - Low	Economic													
	418	AGL Gas assets	Economic													

Appendix 4 Maps 1 – 18

- 1. Burragorang
- 2. Werombi
- 3. The Oaks
- 4. Yerranderie
- 5. Tahmoor
- 6. Appin
- 7. Bundanoon
- 8. Hill Top
- 9. High Range
- 10. Canyonleigh
- 11. Berrima
- 12. Bowral
- 13. Alpine
- 14. Robertson
- 15. Vegetation Categories
- 16. Time Since Fire
- 17. Fire Frequency
- 18. Fire Threshold



Agencies (Support)

CA (OEH)

CA (RFS)

OEH (RFS)

OEH (RFS)

CA (OEH)

OEH (CA)

OEH (CA)

Inspect APZ annually and maintain as required Integral/ Endeavour/ Transgrid

Inspect APZ annually and maintain as required CA

Inspect APZ annually and maintain as required CA (OEH)

Lock gates and perform regular patrols

Develop & Implement fire tower roster

Conduct Hazard Reduction Burning

Conduct Community Engagement

Maintain fire trails

Maintain fire trails

Treatment strategy

Ignition Management

Ignition Management

Hazard Reduction

Preparedness

Preparedness

Preparedness

Hazard Reduction

T205 Hazard Reduction

T279 Hazard Reduction

Environmental -Locally Important

Cultural -Other

Cultural -Non Indigenous

Drainage Perennial

Hydro-Line Perennial

Contour (100m)

Contour (10m)

---- Hydro-Line Non Perennial

Map Display Area

Crown Land

National Park

Drainage Non Perennial

Cultural -Aboriginal Heritage

Special Fire Protection

Commercial

Economic - Mines

Bush Fire Management Zones

Major Roads Sealed

Major Roads Unsealed

Local Road Sealed

Heavy Rail

Light Rail

Heavy Rail Siding

Local Road Unsealed

Local Road Unspecified

4WD Track Unspecified

*Note – Some base data layers may not be displayed on map

Secondary Road Sealed

Secondary Road Unsealed

Base Data Layers

Agricultural

Infrastructure

Economic -Tourism and Recreational

Community Education

Map Ref Asset name Isolated properties- Kings Tableland Sydney Water Catchment 330kv EW nfrastructure | Very High | 2C Rain Gauge Sites Cedar Ford Camp & Gauging Station Butchers Creek Camp

Burragorang - Map Display Area

Map 1 of 14

This Bush Fire Risk Management Plan (BFRMP) has been prepared by the Wingecarribee/Wollondilly Bush Fire Management Committee (BFMC) pursuant to section 52 of the *Rural Fires Act 1997*.

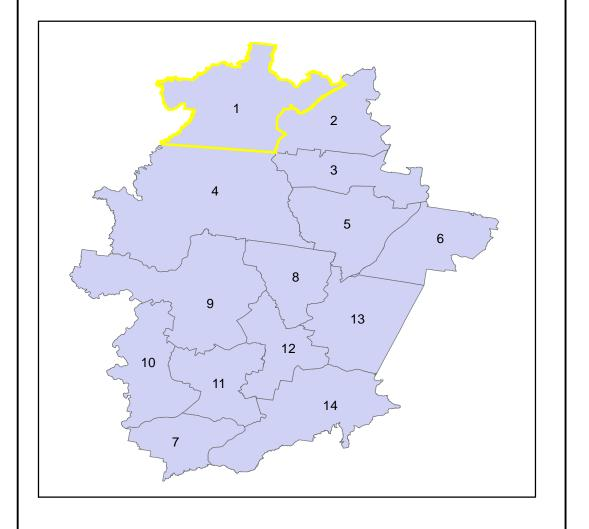
The aim of this BFRMP is to reduce the adverse impact of bush fires on life, property and the environment.

The **objectives** of this BFRMP are to:

- reduce the number of human-induced bush fire ignitions that cause damage to life, property or the environment; manage fuel to reduce the spread and intensity of bush fires while minimising environmental/ecological impacts; reduce the community's vulnerability to bush fires by improving its preparedness;

effectively contain fires with a potential to cause damage to life, property and the

This map forms part of the BFRMP for the Wingecarribee/Wollondilly BFMC, covering the local government area(s) of Wingecarribee and Wollondilly. It should be viewed in conjunction with the accompanying BFRMP document which provides further details on the BFMC area, the assets assessed and the risk assessment process used.



Under the Rural Fires Act 1997 this plan must be reviewed and updated within each successive five year period following the constitution of the BFMC. The Wingecarribee/Wollondilly BFMC will also review this plan as necessary. This may be triggered by a range of circumstances, including but not limited to: - changes to the BFMC area, organisational reponsibilities or legislation; - changes to the bush fire risk in the area; or - following a major fire event.

This BFRMP identifies the assets that are considered by the Wingecarribee/Wollondilly BFMC and community to be at risk from bush fires, assesses the bush fire risk to each asset and assigns treatments designed to mitigate the risk. Assets in the BFMC area identified as requiring treatments are listed in the assets table. Other assets within the BFMC area that were assessed as not requiring treatments within the life of this plan are listed in the appendix to the BFRMP document. The Map Ref number "NA" denotes non-spatial assets.

Specific treatments assigned to assets in the Wingecarribee/Wollondilly area are listed in the treatments table and linked to the assets which they are designed to protect. Standard BFMC wide treatments (i.e. not linked to a specific asset) which occur on an ongoing basis within the BFMC area are: - reviewing the bush fire prone land map; - ensuring developments in the bush fire prone land comply with Planning for Bush

- using the Local Environment Plan/s (LEPs) to control development in areas with a bush fire risk; varying the standard bush fire danger period as required; - requiring permits during bush fire danger periods

- prosecution of arsonists/offenders - investigation of bush fire cause;

- normal fire suppression activities;

- assessing and managing compliance with strategic fire-fighting resource allocation management systems; - preparation of a S52 Operations Coordination Plan;

Note on LMZ: All areas not specifically mapped as an APZ, SFAZ or FEZ are considered as LMZ for this risk management plan. For areas identified by an LMZ polygon on the map, please refer to the BFRMP document for the specific land management objectives.

Zone	Purpose	Suppression	Zone
Asset Protection Zone	To protect human life, property and highly valued public assets and values.	To enable the safe use of Direct Attack supression strategies within the zone. To minimise bush fire impacts on undefended assets.	As per RFS document Standards for Asset Protection Zones.
Strategic Fire Advantage Zone	To provide strategic areas of fire protection advantage which will reduce the speed and intensity of bush fires, and reduce the potential for spot fire development. To aid containment of wildfires to existing management boudnaries.	To improve the likelihood and safe use of: Parallel Attack suppression strategies within the zone. and/or Indirect Attack (back burning) in high to very high fire weather conditions within the zone. To reduce the likelihood of: Crown fire development within the zone. and/or Spot fire ignition potential from the zone.	Zone width related to suppression objectives and dependant upon: - Topography - Aspect - Spotting propensity - Location of adjacent fire breaks - Mosaic pattern of treatment Assess Overall Fuel Hazard (OFH) once vegetation communities reach minimum fire thresholds within this plan. Management practices should aim to achieve mosaic fuel reduction patterns so that the majority of the SFAZ has an OFH of less than high
Land Management Zone	To meet relevant land management objectives in area where APZs or SFAZs are not appropriate.	As per the land management and fire protection objectives of the responsible land management agency. To reduce the likelihood of spread of fires. To undertake mosaic burning.	As appropriate to achieve land management, e.g. heritage and/or fire protection e.g. broad scale mosaic burning objectives.
Fire Exclusion Zone	To exclude bush fires.	N/A	Variable dependant on size of fire sensitive area requiring protection.

The Wingecarribee/Wollondilly BFMC makes every effort to ensure the quality of the information available on this map. Before relying on the information on this map, users should carefully evaluate its accuracy, completeness and relevance for their purposes, and should obtain any appropriate professional advice relevant to their particular

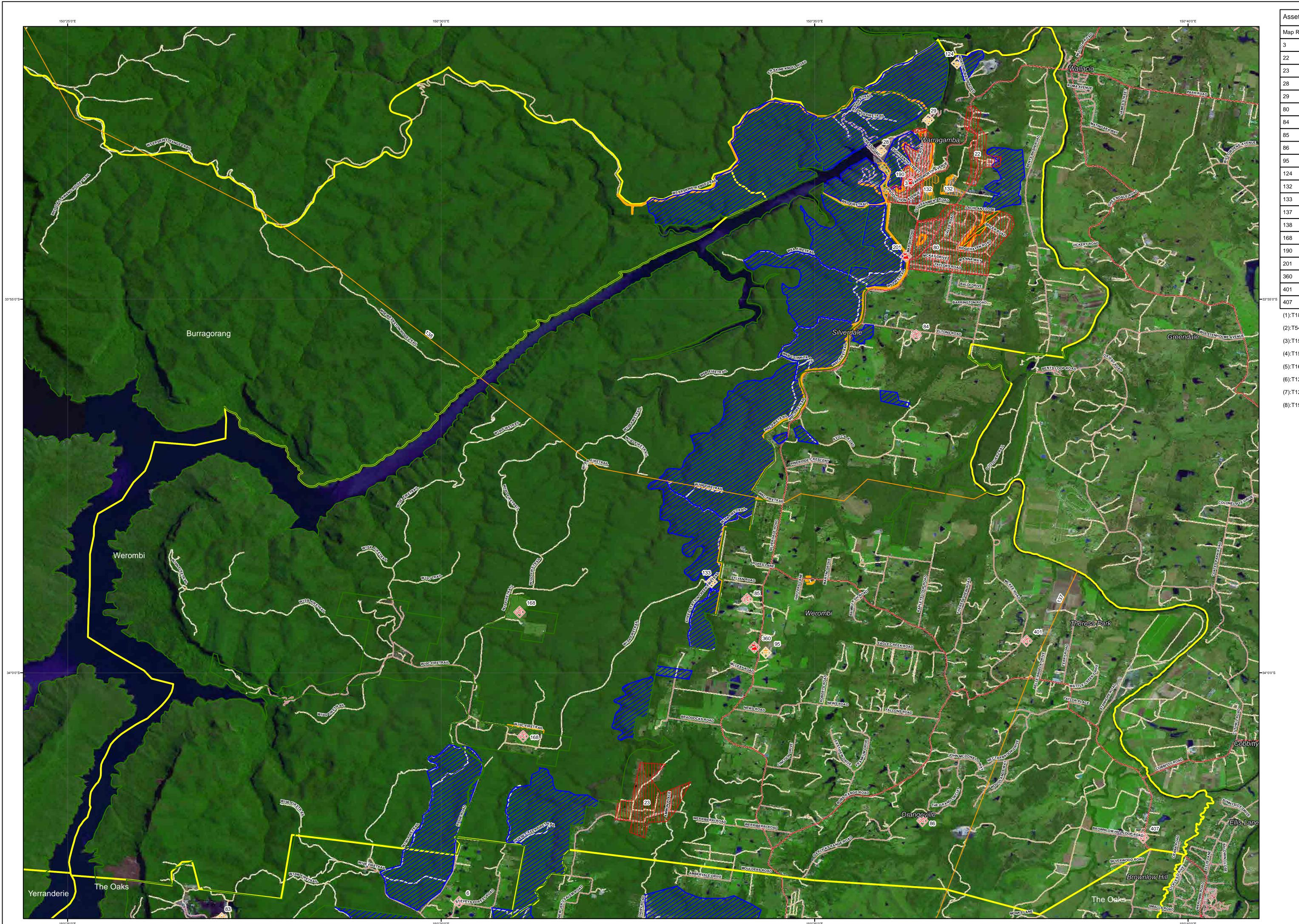
The Wingecarribee/Wollondilly BFMC can not guarantee and assumes no legal liability or responsibility for the accuracy, currency or completeness of the information. Copyright: Wingecarribee/Wollondilly BFMC 2017.

Date created: Friday, 28 April 2017

BFRR version 2.1.26.0

circumstances.

Authorized by of Wingecarribee/Wollondilly



Assets						
Map Ref	Asset name	Asset type	Subtype	Risk level	Priority	Treatmen
3	Warragamba Village	Human	Residential	Extreme	1A	(1)
22	Silverdale Road, Silverdale	Human	Residential	Extreme	1B	(2)
23	New Jerusalem Rd- Oakdale	Human	Residential	Extreme	1B	(3)
28	Warragamba Dam Precinct	Economic	Drinking	Extreme	1C	T88
29	Deep Water Pumping Station	Economic	Drinking	Extreme	1C	T88
80	Scotcheys Creek/ Silverdale Village	Human	Residential	Very High	2A	(4)
84	Rural properties- Silverdale	Human	Residential	Very High	2A	(5)
85	Rural properties- Werombi	Human	Residential	Very High	2A	(6)
86	Rural Properties- Orangeville	Human	Residential	Very High	2A	(7)
95	Hayters Saw Mill	Economic	Infrastructure	Very High	2A	T123
124	Warragamba Pipeline	Economic	Drinking	Very High	2A	T130
132	Econo Place Industrial Area	Economic	Commercial	Very High	2C	(8)
133	Werriberri Creek Monitoring Site	Economic	Drinking	Very High	2C	T203
137	330Kv West NS	Economic	Infrastructure	Very High	2C	T204
138	330kv EW	Economic	Infrastructure	Very High	2C	T205
168	Brimstone properties - Oakdale	Human	Residential	High	3A	T5
190	NSP - Warragamba Public School Hall	Human	Other	High	3A	T275
201	Silverdale RFB Station	Human	Other	High	3A	T255
360	Orangeville/Werombi RFB Station	Human	Other	Medium	4	T255
401	Rural Properties Theresa Park	Human	Residential	Low	NA	T322
407	Brownlow Hill	Human	Residential	Low	NA	T325

(1):T18;9;10;16;36 (2):T54;55;57;71

(3):T15;20;21;5;72

(4):T158;116;159;165 (5):T161;124;128;6;170

(6):T123;126;6;161;171

(7):T126;123;161;172

(8):T197;198;194

Werombi - Map Display Area

Map 2 of 14

This Bush Fire Risk Management Plan (BFRMP) has been prepared by the Wingecarribee/Wollondilly Bush Fire Management Committee (BFMC) pursuant to section 52 of the Rural Fires Act 1997.

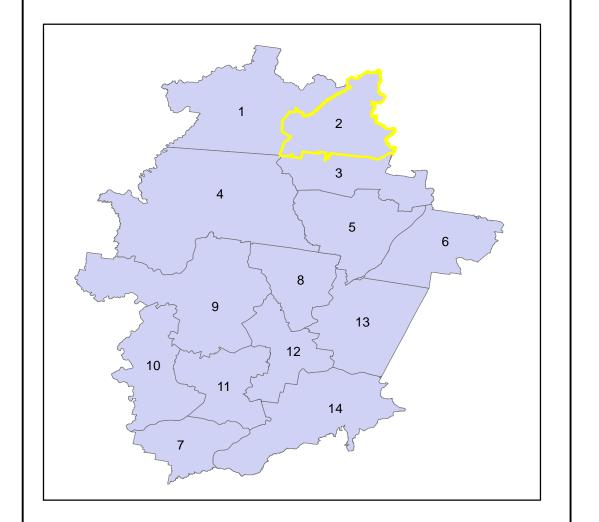
The aim of this BFRMP is to reduce the adverse impact of bush fires on life, property and the environment.

The **objectives** of this BFRMP are to: reduce the number of human-induced bush fire ignitions that cause damage to life,

property or the environment; manage fuel to reduce the spread and intensity of bush fires while minimising environmental/ecological impacts; reduce the community's vulnerability to bush fires by improving its preparedness;

effectively contain fires with a potential to cause damage to life, property and the

This map forms part of the BFRMP for the Wingecarribee/Wollondilly BFMC, covering the local government area(s) of Wingecarribee and Wollondilly. It should be viewed in conjunction with the accompanying BFRMP document which provides further details on the BFMC area, the assets assessed and the risk assessment process used.



Under the Rural Fires Act 1997 this plan must be reviewed and updated within each successive five year period following the constitution of the BFMC. The Wingecarribee/Wollondilly BFMC will also review this plan as necessary. This may be triggered by a range of circumstances, including but not limited to: - changes to the BFMC area, organisational reponsibilities or legislation; - changes to the bush fire risk in the area; or

This BFRMP identifies the assets that are considered by the Wingecarribee/Wollondilly BFMC and community to be at risk from bush fires, assesses the bush fire risk to each asset and assigns treatments designed to mitigate the risk. Assets in the BFMC area identified as requiring treatments are listed in the assets table. Other assets within the BFMC area that were assessed as not requiring treatments within the life of this plan are listed in the appendix to the BFRMP document. The Map Ref number "NA" denotes non-spatial assets.

Specific treatments assigned to assets in the Wingecarribee/Wollondilly area are listed in the treatments table and linked to the assets which they are designed to protect. Standard BFMC wide treatments (i.e. not linked to a specific asset) which occur on an ongoing basis within the BFMC area are: - reviewing the bush fire prone land map; ensuring developments in the bush fire prone land comply with Planning for Bush

- using the Local Environment Plan/s (LEPs) to control development in areas with a bush fire risk; varying the standard bush fire danger period as required;

- requiring permits during bush fire danger periods - prosecution of arsonists/offenders

- investigation of bush fire cause; - normal fire suppression activities;

- following a major fire event.

- assessing and managing compliance with strategic fire-fighting resource allocation management systems; - preparation of a S52 Operations Coordination Plan;

Note on LMZ: All areas not specifically mapped as an APZ, SFAZ or FEZ are considered as LMZ for this risk management plan. For areas identified by an LMZ polygon on the map, please refer to the BFRMP document for the specific land management objectives.

Zone	Purpose	Suppression	Zone
Asset Protection Zone	To protect human life, property and highly valued public assets and values.	To enable the safe use of Direct Attack supression strategies within the zone. To minimise bush fire impacts on undefended assets.	As per RFS document Standards for Asset Protection Zones.
Strategic Fire Advantage Zone	To provide strategic areas of fire protection advantage which will reduce the speed and intensity of bush fires, and reduce the potential for spot fire development. To aid containment of wildfires to existing management boudnaries.	To improve the likelihood and safe use of: Parallel Attack suppression strategies within the zone. and/or Indirect Attack (back burning) in high to very high fire weather conditions within the zone. To reduce the likelihood of: Crown fire development within the zone. and/or Spot fire ignition potential from the zone.	Zone width related to suppression objectives and dependant upon: - Topography - Aspect - Spotting propensity - Location of adjacent fire breaks - Mosaic pattern of treatment Assess Overall Fuel Hazard (OFH) once vegetation communities reach minimum fire thresholds within this plan. Management practices should aim to achieve mosaic fuel reduction patterns so that the majority of the SFAZ has an OFH of less than high
Land Management Zone	To meet relevant land management objectives in area where APZs or SFAZs are not appropriate.	As per the land management and fire protection objectives of the responsible land management agency. To reduce the likelihood of spread of fires. To undertake mosaic burning.	As appropriate to achieve land management, e.g. heritage and/or fire protection e.g. broad scale mosaic burning objectives.
Fire Exclusion Zone	To exclude bush fires.	N/A	Variable dependant on size of fire sensitive area requiring protection.

information available on this map. Before relying on the information on this map, users should carefully evaluate its accuracy, completeness and relevance for their purposes, and should obtain any appropriate professional advice relevant to their particular

.... of Wingecarribee/Wollondilly

The Wingecarribee/Wollondilly BFMC can not guarantee and assumes no legal liability or responsibility for the accuracy, currency or completeness of the information. Copyright: Wingecarribee/Wollondilly BFMC 2017.

Date created: Friday, 28 April 2017

Authorized by ..

BFRR version 2.1.26.0

Hazard Reduction Conduct Hazard Reduction Burning Drainage Perennial Conduct Community Engagement Community Education Drainage Non Perennial 124 Community Education Conduct Community Engagement Hydro-Line Perennial Conduct Hazard Reduction Burning T126 Hazard Reduction ---- Hydro-Line Non Perennial Contour (100m) T128 Hazard Reduction Conduct Hazard Reduction Burning Contour (10m) T130 Hazard Reduction Inspect APZ annually and maintain as required CA Map Display Area T158 Community Education Conduct Community Engagement Local Government Area T159 Preparedness Maintain fire trails Crown Land T161 Hazard Reduction Conduct Hazard Reduction burning State Forests T165 Property Planning Develop Community Protection Plan National Park

Treatments

Environmental -Locally Important

Cultural -Aboriginal Heritage

Vulnerable (Species)

Cultural -Other

Cultural - Non Indigenous

Zone (LMZ)

Strategic Fire Advantage Zone (SFAZ)

Special Fire Protection

Agricultural

Commercial

Infrastructure

Economic -Tourism and

Recreational

Economic - Mines

Bush Fire Management Zones

Major Roads Sealed

Major Roads Unsealed

Secondary Road Sealed

Local Road Unspecified

Local Road Sealed

Heavy Rail

Light Rail

Heavy Rail Siding

Secondary Road Unsealed

Local Road Unsealed

4WD Track Unspecified

*Note – Some base data layers may not be displayed on map

Base Data Layers

Agencies (Support) Treatment strategy Treatment strategy T170 Hazard Reduction Community Education Conduct Community Engagement RFS (Sydney Water) Implement SWS and Blue Hydrant Marker Community Education Conduct Community Engagement Conduct Hazard Reduction Burning CA (FRNSW, RFS) Hazard Reduction OEH (CA) Preparedness Maintain fire trails Establish & maintain NSWFB Community Fire FRNSW Property Planning LGA, Wollondilly Counci Preparedness Maintain fire trails Hazard Reduction Conduct Hazard Reduction burning OEH (RFS) RFS (Private) Hazard Reduction Conduct Hazard Reduction burning OEH Preparedness Maintain fire trails RFS T54 Community Education Conduct Community Engagement Hazard Reduction Conduct Hazard Reduction Burning RFS (FRNSW, Private) Property Planning Establish & maintain NSWFB Community Fire Inspect APZ annually and maintain as required LGA, Wollondilly Counci Hazard Reduction Hazard Reduction Inspect APZ annually and maintain as required LGA, Wollondilly Counci Hazard Reduction Inspect APZ annually and maintain as required CA LGA, Wollondilly Counci

RFS (Private)

RFS (Private)

RFS (Private)

RFS (Private)

OEH (RFS)

RFS (RFS)

FRNSW (LGA, Private)

LGA, Wollondilly Council

	T170	Hazard Reduction	Conduct Hazard Reduction Burning	LGA, Wollondilly Council (RFS)
	T171	Hazard Reduction	Conduct Hazard Reduction Burning	LGA, Wollondilly Council (RFS)
	T172	Hazard Reduction	Inspect APZ annually and maintain as required	LGA, Wollondilly Council
	T194	Preparedness	Maintain fire trails	LGA, Wollondilly Council
	T197	Hazard Reduction	Inspect APZ annually and maintain as required	LGA, Wollondilly Council (FRNSW)
	T198	Community Education	Conduct Community Engagement	FRNSW (LGA)
ncil	T203	Hazard Reduction	Inspect APZ annually and maintain as required	CA (OEH)
	T204	Hazard Reduction	Inspect APZ annually and maintain as required	Integral/ Endeavour, Transgrid
	T205	Hazard Reduction	Inspect APZ annually and maintain as required	Integral/ Endeavour/ Transgrid
	T255	Hazard Reduction	Inspect APZ annually and maintain as required	LGA, Wollondilly Council (RFS)
	T275	Hazard Reduction	Maintain fuels in accordance with Guidelines	LGA, RFS, Wollondilly Council
e)	T322	Community Education	Conduct Community Engagement	RFS
	T325	Community Education	Conduct Community Engagement	RFS
ncil (CA, TI		•		
ncil				
ncil (FRNSW,				

Agencies (Support)

Treatments



	Assets						
Y	Map Ref	Asset name	Asset type	Subtype	Risk level	Priority	Treatment
	2	Nattai Village	Human	Residential	Extreme	1A	(1)
	6	Isolated properties- Oakdale	Human	Residential	Extreme	1A	(2)
	82	Oakdale directional beacon	Economic	Infrastructure	Very High	2A	T129
•	83	SADA Wollondilly Washery	Economic	Mines	Very High	2A	T119;121;15
	88	Rupicola sprengelioides	Environment	Locally	Very High	2A	T132
	90	Isolated Rural Properties - The Oaks	Human	Residential	Very High	2A	(3)
− 34°0'0"S	111	Southern Railway	Economic	Infrastructure	Very High	2A	T191
	125	Oakdale Primary School	Human	Special Fire	Very High	2A	T136
	135	Rural properties- Oakdale	Human	Residential	Very High	2C	T21;5;23
(136	Rural properties Belimbla Park	Human	Residential	Very High	2C	(4)
	137	330Kv West NS	Economic	Infrastructure	Very High	2C	T204
	164	Oakdale Village	Human	Residential	High	ЗА	T5;21;246
	173	Rural Properties Glenmore	Human	Residential	High	ЗА	T232;250
	174	Rural Properties Cawdor	Human	Residential	High	ЗА	T231;251
	178	NSP - Oakdale Community Hall	Human	Other	High	ЗА	T275
	238	NSP - The Oaks Hall	Human	Other	High	ЗА	T275
	239	NSP - Cawdor Public School	Human	Other	High	ЗА	T275
	243	NSP - Oakdale Shops	Human	Other	High	ЗА	T275
	249	NSP - The Oaks Public School	Human	Other	High	ЗА	T275
	267	NSP - Mt Hunter Community Hall	Human	Other	High	ЗА	T275
	301	Durham Green Retirement Village	Human	Special Fire	High	ЗА	T274
	306	Nattai Tower and Nattai Village water	Economic	Infrastructure	High	3B	T277
	313	Burragorang lookout Picnic Facility	Economic	Infrastructure	High	3D	T286
	361	Oakdale RFB Station	Human	Other	Medium	4	T255
	379	Elizabeth Macarthur Agriculture Institute	Human	Other	Medium	4	T317;318
	398	The Oaks Village	Human	Residential	Low	NA	T135;327
	402	Rural Properties Mount Hunter	Human	Residential	Low	NA	T323

(1):T5;7;17;24;31;35;21

Rural Properties Menangle

(3):T135;166;167

(4):T209;195;208;211

The Oaks - Map Display Area

Map 3 of 14

This Bush Fire Risk Management Plan (BFRMP) has been prepared by the Wingecarribee/Wollondilly Bush Fire Management Committee (BFMC) pursuant to section 52 of the *Rural Fires Act 1997*.

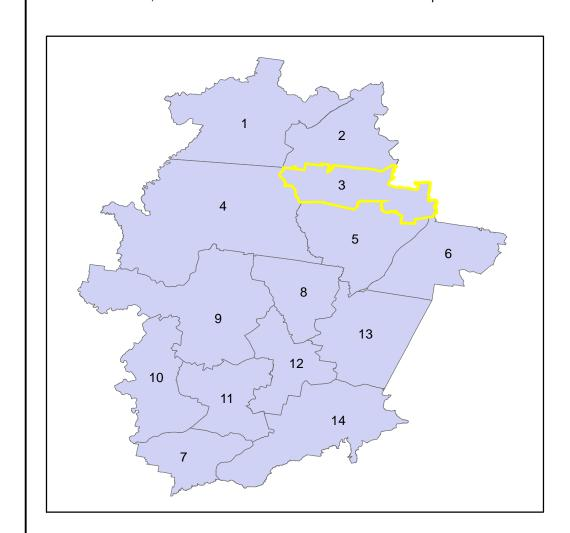
The aim of this BFRMP is to reduce the adverse impact of bush fires on life, property and the environment.

The **objectives** of this BFRMP are to:

- reduce the number of human-induced bush fire ignitions that cause damage to life, property or the environment; manage fuel to reduce the spread and intensity of bush fires while minimising environmental/ecological impacts; reduce the community's vulnerability to bush fires by improving its preparedness;

effectively contain fires with a potential to cause damage to life, property and the

This map forms part of the BFRMP for the Wingecarribee/Wollondilly BFMC, covering the local government area(s) of Wingecarribee and Wollondilly. It should be viewed in conjunction with the accompanying BFRMP document which provides further details on the BFMC area, the assets assessed and the risk assessment process used.



Under the Rural Fires Act 1997 this plan must be reviewed and updated within each successive five year period following the constitution of the BFMC. The Wingecarribee/Wollondilly BFMC will also review this plan as necessary. This may be triggered by a range of circumstances, including but not limited to: - changes to the BFMC area, organisational reponsibilities or legislation; - changes to the bush fire risk in the area; or - following a major fire event.

This BFRMP identifies the assets that are considered by the Wingecarribee/Wollondilly BFMC and community to be at risk from bush fires, assesses the bush fire risk to each asset and assigns treatments designed to mitigate the risk. Assets in the BFMC area identified as requiring treatments are listed in the assets table. Other assets within the BFMC area that were assessed as not requiring treatments within the life of this plan are listed in the appendix to the BFRMP document. The Map Ref number "NA"

denotes non-spatial assets.

Specific treatments assigned to assets in the Wingecarribee/Wollondilly area are listed in the treatments table and linked to the assets which they are designed to protect. Standard BFMC wide treatments (i.e. not linked to a specific asset) which occur on an ongoing basis within the BFMC area are: - reviewing the bush fire prone land map;

ensuring developments in the bush fire prone land comply with Planning for Bush - using the Local Environment Plan/s (LEPs) to control development in areas with a bush fire risk;

- varying the standard bush fire danger period as required; - requiring permits during bush fire danger periods

- prosecution of arsonists/offenders - investigation of bush fire cause;

- normal fire suppression activities; - assessing and managing compliance with strategic fire-fighting resource allocation management systems;

- preparation of a S52 Operations Coordination Plan;

Note on LMZ: All areas not specifically mapped as an APZ, SFAZ or FEZ are considered as LMZ for this risk management plan. For areas identified by an LMZ polygon on the map, please refer to the BFRMP document for the specific land management objectives.

Zone	Purpose	Suppression	Zone
Asset Protection Zone	To protect human life, property and highly valued public assets and values.	To enable the safe use of Direct Attack supression strategies within the zone. To minimise bush fire impacts on undefended assets.	As per RFS document Standards for Asset Protection Zones.
Strategic Fire Advantage Zone	To provide strategic areas of fire protection advantage which will reduce the speed and intensity of bush fires, and reduce the potential for spot fire development. To aid containment of wildfires to existing management boudnaries.	To improve the likelihood and safe use of: Parallel Attack suppression strategies within the zone. and/or Indirect Attack (back burning) in high to very high fire weather conditions within the zone. To reduce the likelihood of: Crown fire development within the zone. and/or Spot fire ignition potential from the zone.	Zone width related to suppression objectives and dependant upon: - Topography - Aspect - Spotting propensity - Location of adjacent fire breaks - Mosaic pattern of treatment Assess Overall Fuel Hazard (OFH) once vegetation communities reach minimum fire thresholds within this plan. Management practices should aim to achieve mosaic fuel reduction patterns so that the majority of the SFAZ has an OFH of less than high
Land Management Zone	To meet relevant land management objectives in area where APZs or SFAZs are not appropriate.	As per the land management and fire protection objectives of the responsible land management agency. To reduce the likelihood of spread of fires. To undertake mosaic burning.	As appropriate to achieve land management, e.g. heritage and/or fire protection e.g. broad scale mosaic burning objectives.
Fire Exclusion Zone	To exclude bush fires.	N/A	Variable dependant on size of fire sensitive area requiring protection.

The Wingecarribee/Wollondilly BFMC makes every effort to ensure the quality of the information available on this map. Before relying on the information on this map, users should carefully evaluate its accuracy, completeness and relevance for their purposes, and should obtain any appropriate professional advice relevant to their particular

.... of Wingecarribee/Wollondilly

The Wingecarribee/Wollondilly BFMC can not guarantee and assumes no legal liability or responsibility for the accuracy, currency or completeness of the information. Copyright: Wingecarribee/Wollondilly BFMC 2017.

BFRR version 2.1.26.0

Authorized by ..

Date created: Friday, 28 April 2017

*Note – Some base data layers may not be displayed on map

Special Fire Protection

Agricultural

Commercial

Infrastructure

Economic -Tourism and

Recreational

Economic - Mines

Bush Fire Management Zones

Major Roads Sealed

Major Roads Unsealed

Secondary Road Sealed

Local Road Unspecified

Local Road Sealed

Heavy Rail

Light Rail

Secondary Road Unsealed

Local Road Unsealed

4WD Track Unspecified

Base Data Layers

Inspect APZ annually and maintain as required Private (RFS) T129 Hazard Reduction T132 Hazard Reduction Undertake hazard reduction around populations | OEH (CA, RFS) Strategic Fire Advantage Zone (SFAZ) 135 Community Education RFS (Private) Conduct Community Engagement T136 Community Education RFS (Private) Conduct Community Engagement Drainage Perennial RFS (Private) Maintain fire trails Preparedness Drainage Non Perennial Hazard Reduction Conduct Hazard Reduction Burning RFS (Private) Hydro-Line Perennial T191 Ignition Management Report all Fires to 000 ---- Hydro-Line Non Perennial Contour (100m) T195 Community Education RFS (Private) Conduct Community Engagement Contour (10m) Hazard Reduction Inspect APZ annually and maintain as required Integral/ Endeavour, Transgrid Map Display Area T208 Preparedness Local Government Area T209 Hazard Reduction Conduct Hazard Reduction burning RFS (Private) Crown Land

Conduct Community Engagement

Maintain fire trails

Maintain fire trails

Maintain fire trails

Conduct Hazard Reduction Burning

Conduct Hazard Reduction burning

Conduct Hazard Reduction burning

Review Community Protection Plan

Conduct Hazard Reduction Burning

Conduct Hazard Reduction Burning

Consult on Bush Fire Preparedness

Conduct Community Engagement

Prepare evacuation plan

Inspect APZ annually and maintain as required

Inspect APZ annually and maintain as required LGA, Wollondilly Council

RFS

Treatment strategy

Community Education

Hazard Reduction

Preparedness

Preparedness

Preparedness

Property Planning

Hazard Reduction

Property Planning

Hazard Reduction

Community Education

Preparedness

119 Hazard Reduction

Hazard Reduction

Hazard Reduction

Hazard Reduction

Environmental -Locally Important

Cultural -Aboriginal Heritage

Vulnerable (Species)

Cultural -Other

Cultural -Non Indigenous

National Park

Agencies (Support)

OEH (RFS)

OEH (CA)

OEH (RFS)

RFS (RFS)

RFS (CA, OEH)

LGA, Wollondilly Council (RFS)

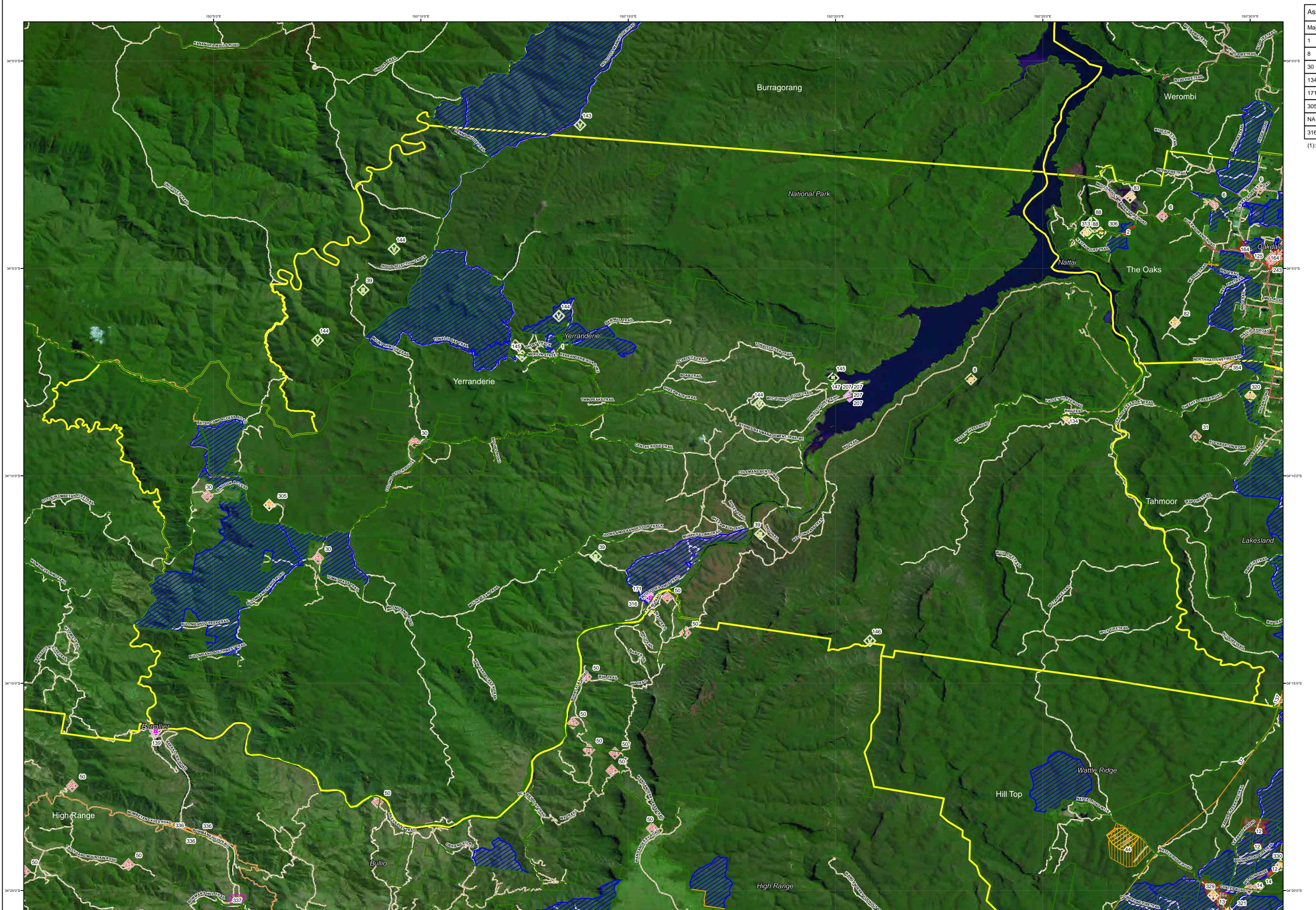
Police, Wollondilly LEMC (RFS)

OEH

OEH (CA)

RFS (Private)

	Treatn	nents			
	ID	Treatment stra	tegy	Action	Agencies (Support)
	T232	Community Ed	ucation	Conduct Community Engagement	RFS
\Box	T246	Hazard Reduct	tion	Inspect APZ annually and maintain as required	OEH (CA)
	T250	Hazard Reduct	tion	Inspect APZ annually and maintain as required	LGA, Wollondilly Council
	T251	Hazard Reduct	tion	Inspect APZ annually and maintain as required	LGA, Wollondilly Council
	T255	Hazard Reduct	tion	Inspect APZ annually and maintain as required	LGA, Wollondilly Council (RFS)
	T274	Community Ed	ucation	Conduct Community Engagement	RFS
	T275	Hazard Reduct	tion	Maintain fuels in accordance with Guidelines	LGA, RFS, Wollondilly Council
	T277	Hazard Reduct	tion	Inspect APZ annually and maintain as required	CA (OEH)
	T286	Hazard Reduct	tion	Inspect APZ annually and maintain as required	OEH
	T317	Hazard Reduct	tion	Inspect APZ annually and maintain as required	EMAI
	T318	Property Plann	ing	Consult on Bush Fire Preparedness	RFS
	T323	Community Ed	ucation	Conduct Community Engagement	RFS
	T324	Community Ed	ucation	Conduct Community Engagement	RFS
	T327	Hazard Reduct	tion	Inspect APZ annually and maintain as required	LGA, Wingecarribee Council



Treatment strategy

Hazard Reduction

Community Education

Ignition Management

Ignition Management

Hazard Reduction

Community Education

Hazard Reduction

Preparedness

T29 Preparedness

T30 Hazard Reduction

Preparedness

T199 Hazard Reduction

T227 Hazard Reduction

T262 Hazard Reduction

Hazard Reduction

Hazard Reduction

Hazard Reduction

Preparedness

Environmental -Locally Important

Cultural -Other

Cultural - Non Indigenous

Strategic Fire Advantage Zone (SFAZ)

Drainage Perennial

Hydro-Line Perennial

Map Display Area

Crown Land

National Park

---- Hydro-Line Non Perennial

Contour (100m)

Contour (10m)

Drainage Non Perennial

Cultural -Aboriginal Heritage

Special Fire Protection

Agricultural

Commercial

Infrastructure

Economic -Tourism and Recreational

Economic - Mines

Bush Fire Management Zones

Major Roads Sealed

Major Roads Unsealed

Secondary Road Sealed

Local Road Sealed

Heavy Rail

Light Rail

Heavy Rail Siding

Local Road Unsealed

Local Road Unspecified

4WD Track Unspecified

*Note – Some base data layers may not be displayed on map

Secondary Road Unsealed

Base Data Layers

Agencies (Support)

OEH (RFS)

CA (RFS)

OEH (RFS)

OEH (RFS)

CA (OEH)

OEH (CA)

OEH (CA)

LGA, Wollondilly Council

OEH

Inspect APZ annually and maintain as required OEH (CA)

Inspect APZ annually and maintain as required LGA, Wollondilly Council

Inspect APZ annually and maintain as required Private (RFS)

Inspect APZ annually and maintain as required CA (OEH)

Inspect APZ annually and maintain as required OEH (RFS)

Inspect APZ annually and maintain as required CA (OEH)

Inspect APZ annually and maintain as required CA

Conduct Community Engagement

Lock gates and perform regular patrols

Develop & Implement fire tower roster

Conduct Hazard Reduction Burning

Conduct Hazard Reduction Burning

Conduct Hazard Reduction Burning

Conduct Community Engagement

Maintain fire trails

Maintain fire trails

Maintain fire trails

Maintain fire trails

Map Ref	Asset name	Asset type	Subtype	Risk level	Priority	Treatment
1	Yerranderie Historic Village	Human	Residential	Extreme	1A	(1)
8	Sydney Water Catchment	Economic	Drinking	Extreme	1A	T3;14;4;34
30	Isolated properties Bindook Highlands	Human	Residential	Extreme	1C	T11;12;4;15
134	Nattai Camp & Gauging Station	Economic	Drinking	Very High	2C	T199
171	Jooriland Heritage Precinct	Cultural	Non	High	ЗА	T227;229
305	Air Services Navigation Tower	Economic	Infrastructure	High	3B	T129
NA	Rain Gauge Sites	Economic	Drinking	High	3D	T262
316	Wollondilly Camp	Economic	Drinking	High	3D	T281

(1):T1;2;3;13;15;29;30

Yerranderie - Map Display Area

Map 4 of 14

This Bush Fire Risk Management Plan (BFRMP) has been prepared by the Wingecarribee/Wollondilly Bush Fire Management Committee (BFMC) pursuant to section 52 of the *Rural Fires Act 1997*.

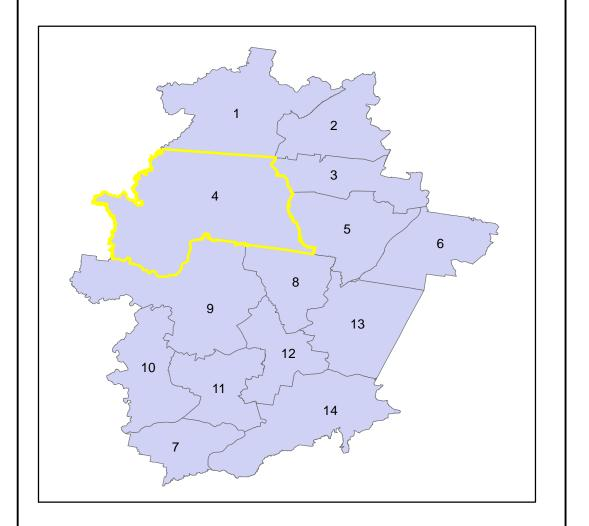
The aim of this BFRMP is to reduce the adverse impact of bush fires on life, property and the environment.

The **objectives** of this BFRMP are to:

- reduce the number of human-induced bush fire ignitions that cause damage to life, property or the environment; manage fuel to reduce the spread and intensity of bush fires while minimising environmental/ecological impacts; reduce the community's vulnerability to bush fires by improving its preparedness;

effectively contain fires with a potential to cause damage to life, property and the

This map forms part of the BFRMP for the Wingecarribee/Wollondilly BFMC, covering the local government area(s) of Wingecarribee and Wollondilly. It should be viewed in conjunction with the accompanying BFRMP document which provides further details on the BFMC area, the assets assessed and the risk assessment process used.



Under the Rural Fires Act 1997 this plan must be reviewed and updated within each successive five year period following the constitution of the BFMC. The Wingecarribee/Wollondilly BFMC will also review this plan as necessary. This may be triggered by a range of circumstances, including but not limited to: - changes to the BFMC area, organisational reponsibilities or legislation; - changes to the bush fire risk in the area; or - following a major fire event.

Assets
This BFRMP identifies the assets that are considered by the Wingecarribee/Wollondilly BFMC and community to be at risk from bush fires, assesses the bush fire risk to each asset and assigns treatments designed to mitigate the risk. Assets in the BFMC area identified as requiring treatments are listed in the assets table. Other assets within the BFMC area that were assessed as not requiring treatments within the life of this plan are listed in the appendix to the BFRMP document. The Map Ref number "NA" denotes non-spatial assets.

Specific treatments assigned to assets in the Wingecarribee/Wollondilly area are listed in the treatments table and linked to the assets which they are designed to protect. Standard BFMC wide treatments (i.e. not linked to a specific asset) which occur on an ongoing basis within the BFMC area are: - reviewing the bush fire prone land map; - ensuring developments in the bush fire prone land comply with Planning for Bush

- using the Local Environment Plan/s (LEPs) to control development in areas with a bush fire risk;

varying the standard bush fire danger period as required;
requiring permits during bush fire danger periods - prosecution of arsonists/offenders

- investigation of bush fire cause; - normal fire suppression activities;

assessing and managing compliance with strategic fire-fighting resource allocation management systems; - preparation of a S52 Operations Coordination Plan;

Note on LMZ: All areas not specifically mapped as an APZ, SFAZ or FEZ are considered as LMZ for this risk management plan. For areas identified by an LMZ polygon on the map, please refer to the BFRMP document for the specific land management objectives.

Zone	Purpose	Suppression	Zone	
Asset Protection Zone	To protect human life, property and highly valued public assets and values.	To enable the safe use of Direct Attack supression strategies within the zone. To minimise bush fire impacts on undefended assets.	As per RFS document Standards for Asset Protection Zones.	
Strategic Fire Advantage Zone	To provide strategic areas of fire protection advantage which will reduce the speed and intensity of bush fires, and reduce the potential for spot fire development. To aid containment of wildfires to existing management boudnaries.	To improve the likelihood and safe use of: Parallel Attack suppression strategies within the zone. and/or Indirect Attack (back burning) in high to very high fire weather conditions within the zone. To reduce the likelihood of: Crown fire development within the zone. and/or Spot fire ignition potential from the zone.	Zone width related to suppression objectives and dependant upon: - Topography - Aspect - Spotting propensity - Location of adjacent fire breaks - Mosaic pattern of treatment Assess Overall Fuel Hazard (OFH) once vegetation communities reach minimum fire thresholds within this plan. Management practices should aim to achieve mosaic fuel reduction patterns so that the majority of the SFAZ has an OFH of less than high	
Land Management Zone	To meet relevant land management objectives in area where APZs or SFAZs are not appropriate.	As per the land management and fire protection objectives of the responsible land management agency. To reduce the likelihood of spread of fires. To undertake mosaic burning.	As appropriate to achieve land management, e.g. heritage and/or fire protection e.g. broad scale mosaic burning objectives.	
Fire Exclusion Zone	To exclude bush fires.	N/A	Variable dependant on size of fire sensitive area requiring protection.	

information available on this map. Before relying on the information on this map, users should carefully evaluate its accuracy, completeness and relevance for their purposes, and should obtain any appropriate professional advice relevant to their particular

circumstances. The Wingecarribee/Wollondilly BFMC can not guarantee and assumes no legal liability or responsibility for the accuracy, currency or completeness of the information. Copyright: Wingecarribee/Wollondilly BFMC 2017.

Authorized by of Wingecarribee/Wollondilly

BFRR version 2.1.26.0

Date created: Friday, 28 April 2017



T247 Hazard Reduction

T248 Hazard Reduction

Inspect APZ annually and maintain as required LGA, Wollondilly Council

Inspect APZ annually and maintain as required LGA, Wollondilly Council

	Assets							
	Map Ref	Asset name		Asset type	Subtype	Risk level	Priority	Treatment
	4	Buxton Villag	е	Human	Residential	Extreme	1A	(1)
	7	Rural propert	ies- Couridjah	Human	Residential	Extreme	1A	T22;8;26;35
	21	Yanderra Villa	age	Human	Residential	Extreme	1B	(2)
	31	Isolated prop	erty The Den	Human	Residential	Extreme	1C	T86;15;98
	32	Rural propert	ies- Lakesland	Human	Residential	Extreme	1C	T87;6;92;95
	43	Buxton Villag	e Sth	Human	Residential	Very High	2A	(3)
	79	Bargo Village	West	Human	Residential	Very High	2A	(4)
	81	Tahmoor Reti	irement Village	Human	Special Fire	Very High	2A	T118
	89	Buxton Prima	ary School	Human	Special Fire	Very High	2A	T136
	111	Southern Rai	lway	Economic	Infrastructure	Very High	2A	T191
	127	Pump House		Cultural	Non	Very High	2C	T206
	137	330Kv West I	NS	Economic	Infrastructure	Very High	2C	T204
	142	M31 Hume H	lighway	Economic	Infrastructure	Very High	2C	T96
	165	Rural Propert	ties Pheasants Nest	Human	Residential	High	ЗА	(5)
	166	Douglas Pk V	/illage	Human	Residential	High	ЗА	(6)
0'0"S	167	NSP - Buxtor	n RFB Station	Human	Other	High	ЗА	T275
	169	Mowbray Par	k Farm Stay	Economic	Tourist and	High	ЗА	T87
	170	Inghams Pou	ıltry Farm - Tahmoor	Economic	Commercial	High	ЗА	T226
	172	Wollondilly Ar	nglican College	Human	Special Fire	High	ЗА	T234
	175	Rural Propert	ties Razorback	Human	Residential	High	ЗА	T233;252
	183	Nangarin Est	ate - Mowbray Park	Human	Residential	High	ЗА	T87;92
	186	Koorana Pou	ltry Farm - Tahmoor	Economic	Commercial	High	3A	T235
	187	Rural Propert	ties - Yanderra	Human	Residential	High	3A	T102;70
	211	BHP - Appin (6 mine shaft	Economic	Mines	High	3A	T183
	237	NSP- Bargo S	Showground Hall	Human	Other	High	3A	T275
	240	NSP - Thirlme	ere Shops	Human	Other	High	3A	T275
	241	NSP- Thirlme	ere Public School	Human	Other	High	ЗА	T275
	252	NSP- Bargo S	Shops	Human	Other	High	3A	T193
	255	NSP - Picton	Bowling Club	Human	Other	High	ЗА	T275
	256	NSP - Carpai	rk behind Council	Human	Other	High	3A	T275
	257	NSP - Picton	High School	Human	Other	High	3A	T275
	261	NSP- Tahmoo	or Town Centre Carpark	Human	Other	High	3A	T275
	262		dilly Youth Hub/ Community	Human	Other	High	3A	T275
	264		nt Bargo Hotel	Human	Other	High	3A	T275
	307	Poultry Farms		Economic	Commercial	High	3B	T276
	308	Yanderra Prir		Human	Special Fire	High	3B	T136
	311		erri Picnic facility	Economic	Infrastructure	High	3D	T284
	312		ah Picnic Facility	Economic	Infrastructure	High	3D	T285
	320		ducation Centre	Economic	Tourist and	High	3D	T177
	335	Rural Propert		Human	Residential	Medium	4	T304;305
	348	Maldon Indus		Economic	Commercial	Medium	4	T295;308
	349	Queen Victor		Human	Special Fire	Medium	4	T298
5'0"S	351	Wonga Rd		Economic	Commercial	Medium	4	T297;309
	352	Tahmoor Wes	st	Human	Residential	Medium	4	T293
	353	Tahmoor Xstr		Economic	Mines	Medium	4	T294;160
	354		erties Hatton's	Human	Residential	Medium	4	T5
	355		ties - Tahmoor	Human	Residential	Medium	4	T293;306
	362	Lakesland RF		Human	Other	Medium	4	T255
	363	Yanderra RFI		Human	Other	Medium	4	T255
	399	Thirlmere	D GIGHOTT	Human	Residential	Low	NA	(7)
	400	Bargo East		Human	Residential	Low	NA NA	(8)
	400		ontial				NA NA	(8) T319
		Picton Reside		Human	Residential	Low		
	408		Primary School	Human	Special Fire	Low	NA	T136
	412	rneasants N	est RFB Station	Human	Other	Low	NA	T255

(1):T6;8;15;19;25;27;28;32;35 (2):T52;53;6;56;69;70;35

(3):T140;58;63;60;35

(4):T160;113;103;6;168

(5):T230;242;247 (6):T228;243;244;248;249

(7):T298;6;321;326 (8):T103;113;160;212

		Treatr	ments			Treatr	ments		
km @ A0		ID	Treatment strategy	Action	Agencies (Support)] ID	Treatment strategy	Action	Agencies (Support)
Assets	The state of the s	T5	Community Education	Conduct Community Engagement	RFS	T102	Hazard Reduction	Conduct Hazard Reduction Burning	RFS (Private)
Human - Residential	Commercial Forests	T6	Preparedness	Implement SWS and Blue Hydrant Marker	RFS (Sydney Water)	T103	Hazard Reduction	Conduct Hazard Reduction Burning	TI CL (RFS)
Human - Other	Drinking Water Catchments	Т8	Community Education	Conduct Community Engagement	RFS	T113	Community Education	Conduct Community Engagement	RFS (Private, Mine Lease Holders
Special Fire	Environmental -	T15	Preparedness	Maintain fire trails	OEH (CA)	T118	Property Planning	Consult on Bush Fire Preparedness	RFS
Protection	Locally Important	T19	Hazard Reduction	Conduct Hazard Reduction Burning	OEH (RFS)	T136	Community Education	Conduct Community Engagement	RFS (Private)
Economic - Agricultural	Environmental - Vulnerable	T22	Hazard Reduction	Inspect APZ annually and maintain as required	LGA, Wollondilly Council	T140	Community Education	Conduct Community Engagement	RFS (Private)
Economic - Commercial	(Species) Environmental -	T25	Property Planning	Develop Community Protection Plan	RFS	T160	Preparedness	Maintain fire trails	TI CL (X Strata)
Economic -	Endagered (Species)	T26	Hazard Reduction	Conduct Hazard Reduction Burning	RFS	T168	Hazard Reduction	Inspect APZ annually and maintain as required	OEH (CA)
Infrastructure Economic -	Cultural - Aboriginal Heritage	T27	Preparedness	Maintain fire trails	LGA, Wollondilly Council	T177	Property Planning	Consult on Bush Fire Preparedness	RFS
Tourism and Recreational	Cultural -Other	T28	Hazard Reduction	Inspect APZ annually and maintain as required	LGA, Wollondilly Council	T183	Hazard Reduction	Inspect APZ annually and maintain as required	Private, Wollondilly Council (RFS)
Economic - Mines	Cultural -	T32	Hazard Reduction	Conduct Hazard Reduction Burning	LGA, Wollondilly Council (RFS)	T191	Ignition Management	Report all Fires to 000	ARTC
	Non Indigenous	T35	Preparedness	Prepare evacuation plan	Police, Wollondilly LEMC (RFS)	T193	Hazard Reduction	Maintain fuels in accordance with Guidelines	LGA, RFS, Wingecarribee Counci
Bush Fire Management Zones		T52	Hazard Reduction	Conduct Hazard Reduction Burning	TI CL (OEH, RFS)	T204	Hazard Reduction	Inspect APZ annually and maintain as required	Integral/ Endeavour, Transgrid
Fire Exclusion Zone (FEZ)	Land Management Zone (LMZ)	T53	Community Education	Conduct Community Engagement	RFS (Private)	T206	Hazard Reduction	Inspect APZ annually and maintain as required	OEH
Asset Protection Zone	Strategic Fire	T56	Preparedness	Maintain fire trails	TI CL	T212	Hazard Reduction	Inspect APZ annually and maintain as required	LGA, Wollondilly Council
(APZ)	Advantage Zone (SFAZ)	T58	Preparedness	Maintain fire trails	TI CL (RFS)	T226	Hazard Reduction	Conduct Hazard Reduction Burning	RFS (TI CL, Private)
Base Data Layers	_	T60	Preparedness	Maintain fire trails	OEH (RFS)	T228	Community Education	Conduct Community Engagement	RFS (Private)
Major Roads Sealed	Drainage Perennial Drainage Non Perennial	T63	Hazard Reduction	Conduct Hazard Reduction Burning	OEH (RFS)	T230	Community Education	Conduct Community Engagement	RFS (Private)
Major Roads Unsealed Secondary Road Sealed	Hydro-Line Perennial	T69	Property Planning	Develop Community Protection Plan	RFS (RFS)	T233	Community Education	Conduct Community Engagement	RFS
Secondary Road Unsealed	Hydro-Line Non Perennial	T70	Hazard Reduction	Conduct Hazard Reduction Burning	RFS (Private)	T234	Community Education	Conduct Community Engagement	RFS
Local Road Sealed	Contour (100m)	T86	Community Education	Conduct Community Engagement	OEH (RFS)	T235	Hazard Reduction	Inspect APZ annually and maintain as required	RFS (Private)
Local Road Unsealed Local Road Unspecified	Contour (10m)	T87	Community Education	Conduct Community Engagement	RFS (Private)	T242	Hazard Reduction	Conduct Hazard Reduction burning	RFS (Private)
4WD Track Unspecified	Map Display Area Local Government Area	T92	Hazard Reduction	Conduct Hazard Reduction Burning	RFS (OEH, Private)	T243	Hazard Reduction	Conduct Hazard Reduction burning	RFS (Private)
Path	Crown Land	T95	Hazard Reduction	Inspect APZ annually and maintain as required	LGA, Wollondilly Council	T244	Preparedness	Maintain fire trails	TI CL (Private)
Heavy Rail		TOC	Hozard Dadiistias	Lancat ABZ annually and maintain as assuing d	DMC	T247	Uses and Deducation	Inchest ADZ annually and maintain as assuits d	LCA Waller dilly Cavrail

Inspect APZ annually and maintain as required RMS

Inspect SFAZ & maintain as required

Heavy Rail

Light Rail

Heavy Rail Siding

*Note – Some base data layers may not be displayed on map

State Forests

National Park

T96 Hazard Reduction

T98 Hazard Reduction

ID	Treatment strate	gy Action		Agencies (Support)
T249	Preparedness	Maintain fire	e trails	LGA, Wollondilly Council
T252	Hazard Reduction	n Inspect AP2	Z annually and maintain as required	d LGA
T255	Hazard Reduction	n Inspect AP2	Z annually and maintain as required	d LGA, Wollondilly Council (RFS)
T275	Hazard Reduction	n Maintain fue	els in accordance with Guidelines	LGA, RFS, Wollondilly Council
T276	Hazard Reduction	n Conduct Ha	azard Reduction Burning	RFS (OEH, Private)
T284	Hazard Reduction	n Inspect APZ	Z annually and maintain as required	d OEH
T285	Hazard Reduction	n Inspect APZ	Z annually and maintain as required	d OEH
T293	Community Edu	ation Conduct Co	ommunity Engagement	RFS (Private)
T294	Hazard Reduction	n Conduct Ha	azard Reduction Burning	RFS (TI CL, Private)
T295	Property Plannin	g Consult on	Bush Fire Preparedness	RFS (Private)
T297	Hazard Reduction	n Inspect AP2	Z annually and maintain as required	d Private
T298	Community Edu	ation Conduct Co	ommunity Engagement	RFS
T304	Hazard Reduction	n Conduct Ha	azard Reduction burning	RFS (Private)
T305	Community Edu	ation Conduct Co	ommunity Engagement	RFS (Private)
T306	Hazard Reduction	n Conduct Ha	azard Reduction Burning	RFS (Private, RFS)
T308	Hazard Reduction	n Inspect AP2	Z annually and maintain as require	d LGA, Wollondilly Council
T309	Hazard Reduction	n Inspect AP2	Z annually and maintain as require	d LGA, Wollondilly Council
T319	Community Edu	ation Conduct Co	ommunity Engagement	FRNSW (Private)
T321	Hazard Reduction	n Conduct Ha	azard Reduction burning	RFS (Private)
T326	Hazard Reduction	n Inspect AP2	Z annually and maintain as require	d LGA, Wollondilly Council

Tahmoor - Map Display Area

Map 5 of 14

This Bush Fire Risk Management Plan (BFRMP) has been prepared by the Wingecarribee/Wollondilly Bush Fire Management Committee (BFMC) pursuant to section 52 of the *Rural Fires Act 1997*.

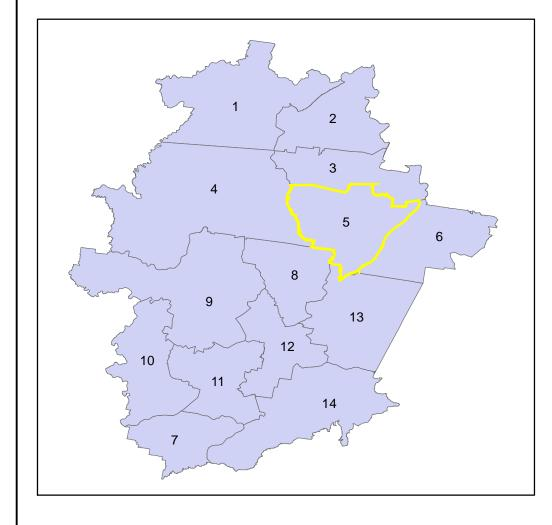
The aim of this BFRMP is to reduce the adverse impact of bush fires on life, property and the environment.

The **objectives** of this BFRMP are to:

- reduce the number of human-induced bush fire ignitions that cause damage to life, property or the environment; manage fuel to reduce the spread and intensity of bush fires while minimising environmental/ecological impacts; reduce the community's vulnerability to bush fires by improving its preparedness;

effectively contain fires with a potential to cause damage to life, property and the

This map forms part of the BFRMP for the Wingecarribee/Wollondilly BFMC, covering the local government area(s) of Wingecarribee and Wollondilly. It should be viewed in conjunction with the accompanying BFRMP document which provides further details on the BFMC area, the assets assessed and the risk assessment process used.



Under the Rural Fires Act 1997 this plan must be reviewed and updated within each successive five year period following the constitution of the BFMC. The Wingecarribee/Wollondilly BFMC will also review this plan as necessary. This may be triggered by a range of circumstances, including but not limited to: changes to the BFMC area, organisational reponsibilities or legislation;
changes to the bush fire risk in the area; or following a major fire event.

This BFRMP identifies the assets that are considered by the Wingecarribee/Wollondilly BFMC and community to be at risk from bush fires, assesses the bush fire risk to each asset and assigns treatments designed to mitigate the risk. Assets in the BFMC area identified as requiring treatments are listed in the assets table. Other assets within the BFMC area that were assessed as not requiring treatments within the life of this plan are listed in the appendix to the BFRMP document. The Map Ref number "NA" denotes non-spatial assets.

Specific treatments assigned to assets in the Wingecarribee/Wollondilly area are listed in the treatments table and linked to the assets which they are designed to protect. Standard BFMC wide treatments (i.e. not linked to a specific asset) which occur on an ongoing basis within the BFMC area are: - reviewing the bush fire prone land map;

ensuring developments in the bush fire prone land comply with Planning for Bush - using the Local Environment Plan/s (LEPs) to control development in areas with a bush fire risk;

varying the standard bush fire danger period as required;requiring permits during bush fire danger periods

- prosecution of arsonists/offenders - investigation of bush fire cause;

- normal fire suppression activities;

assessing and managing compliance with strategic fire-fighting resource allocation management systems; - preparation of a S52 Operations Coordination Plan;

Note on LMZ: All areas not specifically mapped as an APZ, SFAZ or FEZ are considered as LMZ for this risk management plan. For areas identified by an LMZ polygon on the map, please refer to the BFRMP document for the specific land management objectives.

Zone	Purpose	Suppression	Zone
Asset Protection Zone	To protect human life, property and highly valued public assets and values.	To enable the safe use of Direct Attack supression strategies within the zone. To minimise bush fire impacts on undefended assets.	As per RFS document Standards for Asset Protection Zones.
Strategic Fire Advantage Zone	To provide strategic areas of fire protection advantage which will reduce the speed and intensity of bush fires, and reduce the potential for spot fire development. To aid containment of wildfires to existing management boudnaries.	To improve the likelihood and safe use of: Parallel Attack suppression strategies within the zone. and/or Indirect Attack (back burning) in high to very high fire weather conditions within the zone. To reduce the likelihood of: Crown fire development within the zone. and/or Spot fire ignition potential from the zone.	Zone width related to suppression objectives and dependant upon: - Topography - Aspect - Spotting propensity - Location of adjacent fire breaks - Mosaic pattern of treatment Assess Overall Fuel Hazard (OFH) once vegetation communities reach minimum fire thresholds within this plan. Management practices should aim to achieve mosaic fuel reduction patterns so that the majority of the SFAZ has an OFH of less than high
Land Management Zone	To meet relevant land management objectives in area where APZs or SFAZs are not appropriate.	As per the land management and fire protection objectives of the responsible land management agency. To reduce the likelihood of spread of fires. To undertake mosaic burning.	As appropriate to achieve land management, e.g. heritage and/or fire protection e.g. broad scale mosaic burning objectives.
Fire Exclusion Zone	To exclude bush fires.	N/A	Variable dependant on size of fire sensitive area requiring protection.

The Wingecarribee/Wollondilly BFMC makes every effort to ensure the quality of the information available on this map. Before relying on the information on this map, users should carefully evaluate its accuracy, completeness and relevance for their purposes, and should obtain any appropriate professional advice relevant to their particular circumstances.

The Wingecarribee/Wollondilly BFMC can not guarantee and assumes no legal liability or responsibility for the accuracy, currency or completeness of the information. Copyright: Wingecarribee/Wollondilly BFMC 2017.

Authorized by of Wingecarribee/Wollondilly Date created: Friday, 28 April 2017



	Map Ref	Asset name	Asset type	Subtype	Risk level	Priority	Treatment
	8	Sydney Water Catchment	Economic	Drinking	Extreme	1A	T3;14;4;34
	9	Darkes Forest Residential	Human	Residential	Extreme	1B	(1)
	26	Windmill Hill Properties	Cultural	Non	Extreme	1C	T90
	27	Broughton Pass Weir	Economic	Drinking	Extreme	1C	T89
	35	B88 Picton Road	Economic	Infrastructure	Extreme	1C	T96
	36	B69 Appin Road	Economic	Infrastructure	Extreme	1C	T96
	87	BHP West Cliff Colliery	Economic	Mines	Very High	2A	T163;162
	91	Inghams Poultry Farms - Appin	Economic	Commercial	Very High	2A	T133;134
	93	Broughton Pass Weir residential	Human	Residential	Very High	2A	T169
	98	Appin Colliery	Economic	Mines	Very High	2A	T181;182
	99	Jemena Gas Facility	Economic	Infrastructure	Very High	2A	T184
34°10'0"S	100	BHP - Appin 3 Shaft	Economic	Mines	Very High	2A	T183
	101	BHP - Appin East Mine	Economic	Mines	Very High	2A	T183
	123	Sydney Water Canal	Economic	Drinking	Very High	2A	T131
	128	Cataract Dam Facilities	Economic	Drinking	Very High	2C	T200
	129	Cordeaux Dam Office	Economic	Drinking	Very High	2C	T201;213
	130	Pheasants Nest Weir	Economic	Drinking	Very High	2C	T202
	131	Wilton Village	Human	Residential	Very High	2C	(2)
	184	Rural Properties - Wilton	Human	Residential	High	3A	(3)
	185	Rural Properties - Appin	Human	Residential	High	3A	(4)
	212	BHP - Appin 1 & 2 Shafts	Economic	Mines	High	3A	T183
	236	NSP - Wilton Community Centre	Human	Other	High	ЗА	T275
	251	NSP- St Mary's Towers	Human	Other	High	3A	T275
	263	NSP- Appin/ Main Street	Human	Other	High	3A	T275
	310	Cataract Scout Camp	Economic	Tourist and	High	3D	T280;282
	314	Letterbox fire tower	Economic	Drinking	High	3D	T283
	315	Wedderburn Airstrip	Economic	Commercial	High	3D	T278;162
	347	Appin Village	Human	Residential	Medium	4	(5)
	350	Appin Sports Ground	Economic	Infrastructure	Medium	4	T296
	369	BHP - Power substation	Economic	Mines	Medium	4	T183
	406	330Kv East NS	Economic	Infrastructure	Low	NA	T91

(3):T196;207;253

(4):T133;134;254

Map 6 of 14

Appin - Map Display Area

This Bush Fire Risk Management Plan (BFRMP) has been prepared by the Wingecarribee/Wollondilly Bush Fire Management Committee (BFMC) pursuant to section 52 of the *Rural Fires Act 1997*.

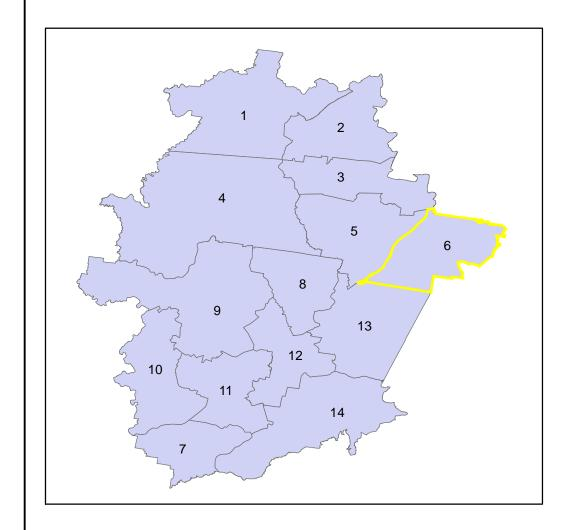
The aim of this BFRMP is to reduce the adverse impact of bush fires on life, property and the environment.

The **objectives** of this BFRMP are to:

- reduce the number of human-induced bush fire ignitions that cause damage to life, property or the environment; manage fuel to reduce the spread and intensity of bush fires while minimising environmental/ecological impacts; reduce the community's vulnerability to bush fires by improving its preparedness;

effectively contain fires with a potential to cause damage to life, property and the

This map forms part of the BFRMP for the Wingecarribee/Wollondilly BFMC, covering the local government area(s) of Wingecarribee and Wollondilly. It should be viewed in conjunction with the accompanying BFRMP document which provides further details on the BFMC area, the assets assessed and the risk assessment process used.



Under the Rural Fires Act 1997 this plan must be reviewed and updated within each successive five year period following the constitution of the BFMC. The Wingecarribee/Wollondilly BFMC will also review this plan as necessary. This may be triggered by a range of circumstances, including but not limited to: - changes to the BFMC area, organisational reponsibilities or legislation; - changes to the bush fire risk in the area; or following a major fire event.

This BFRMP identifies the assets that are considered by the Wingecarribee/Wollondilly BFMC and community to be at risk from bush fires, assesses the bush fire risk to each asset and assigns treatments designed to mitigate the risk. Assets in the BFMC area identified as requiring treatments are listed in the assets table. Other assets within the BFMC area that were assessed as not requiring treatments within the life of this plan are listed in the appendix to the BFRMP document. The Map Ref number "NA" denotes non-spatial assets.

Specific treatments assigned to assets in the Wingecarribee/Wollondilly area are listed in the treatments table and linked to the assets which they are designed to protect. Standard BFMC wide treatments (i.e. not linked to a specific asset) which occur on an ongoing basis within the BFMC area are: - reviewing the bush fire prone land map; ensuring developments in the bush fire prone land comply with Planning for Bush

- using the Local Environment Plan/s (LEPs) to control development in areas with a bush fire risk; varying the standard bush fire danger period as required; - requiring permits during bush fire danger periods

- prosecution of arsonists/offenders - investigation of bush fire cause;

- normal fire suppression activities;

- assessing and managing compliance with strategic fire-fighting resource allocation management systems; - preparation of a S52 Operations Coordination Plan;

Note on LMZ: All areas not specifically mapped as an APZ, SFAZ or FEZ are considered as LMZ for this risk management plan. For areas identified by an LMZ polygon on the map, please refer to the BFRMP document for the specific land management objectives.

Zone	Purpose	Suppression	Zone		
Asset Protection Zone	To protect human life, property and highly valued public assets and values.	To enable the safe use of Direct Attack supression strategies within the zone. To minimise bush fire impacts on undefended assets.	As per RFS document Standards for Asset Protection Zones.		
Strategic Fire Advantage Zone	To provide strategic areas of fire protection advantage which will reduce the speed and intensity of bush fires, and reduce the potential for spot fire development. To aid containment of wildfires to existing management boudnaries.	To improve the likelihood and safe use of: Parallel Attack suppression strategies within the zone. and/or Indirect Attack (back burning) in high to very high fire weather conditions within the zone. To reduce the likelihood of: Crown fire development within the zone. and/or Spot fire ignition potential from the zone.	Zone width related to suppression objectives and dependant upon: - Topography - Aspect - Spotting propensity - Location of adjacent fire breaks - Mosaic pattern of treatment Assess Overall Fuel Hazard (OFH) once vegetation communities reach minimum fire thresholds within this plan. Management practices should aim to achieve mosaic fuel reduction patterns so that the majority of the SFAZ has an OFH of less than high		
Land Management Zone	To meet relevant land management objectives in area where APZs or SFAZs are not appropriate.	As per the land management and fire protection objectives of the responsible land management agency. To reduce the likelihood of spread of fires. To undertake mosaic burning.	As appropriate to achieve land management, e.g. heritage and/or fire protection e.g. broad scale mosaic burning objectives.		
Fire Exclusion Zone	To exclude bush fires.	N/A	Variable dependant on size of fire sensitive area requiring protection.		

The Wingecarribee/Wollondilly BFMC makes every effort to ensure the quality of the information available on this map. Before relying on the information on this map, users should carefully evaluate its accuracy, completeness and relevance for their purposes, and should obtain any appropriate professional advice relevant to their particular

.... of Wingecarribee/Wollondilly

The Wingecarribee/Wollondilly BFMC can not guarantee and assumes no legal liability or responsibility for the accuracy, currency or completeness of the information. Copyright: Wingecarribee/Wollondilly BFMC 2017.

Date created: Wednesday, 26 April 2017

Authorized by ..

BFRR version 2.1.26.0

0 0.65 1.3 1.95 2.6 Agencies (Support) Treatment strategy Lock gates and perform regular patrols CA (OEH) Ignition Management CA (RFS) Ignition Management Develop & Implement fire tower roster Maintain fire trails CA (OEH) Preparedness OEH (CA) Preparedness Maintain fire trails Special Fire Protection Environmental -Locally Important Police, Wollondilly LEMC (RFS) Preparedness Prepare evacuation plan Environmental -Vulnerable (Species) OEH (CA, RFS) Agricultural Hazard Reduction Conduct Hazard Reduction Burning RFS (OEH) Community Education Conduct Community Engagement Commercial Endagered (Species) Preparedness Maintain fire trails OEH (CA) Cultural -Aboriginal Heritage Infrastructure RFS (RFS) Review Community Protection Plan Property Planning Economic -Tourism and Cultural -Other Hazard Reduction Inspect APZ annually and maintain as required CA Recreational T90 Hazard Reduction Inspect APZ annually and maintain as required CA (OEH) Economic - Mines Cultural - Non Indigenous Hazard Reduction Inspect APZ annually and maintain as required Integral, Endeavour, Transgrid **Bush Fire Management Zones** Hazard Reduction Inspect APZ annually and maintain as required RMS Hazard Reduction Inspect APZ annually and maintain as required CA T133 Community Education Conduct Community Engagement RFS (Private) Strategic Fire Advantage Zone (SFAZ) Hazard Reduction Conduct Hazard Reduction Burning TI CL (RFS) **Base Data Layers** 162 Preparedness Maintain fire trails Drainage Perennial Major Roads Sealed Property Planning Consult on Bush Fire Preparedness Drainage Non Perennial Major Roads Unsealed 69 Hazard Reduction Inspect APZ annually and maintain as required LGA, Wollondilly Council Hydro-Line Perennial Secondary Road Sealed T181 Hazard Reduction Conduct Hazard Reduction burning RFS (CA) ---- Hydro-Line Non Perennial Secondary Road Unsealed Local Road Sealed Contour (100m) T182 Hazard Reduction Conduct Hazard Reduction burning Contour (10m) Local Road Unsealed Inspect APZ annually and maintain as required Private, Wollondilly Council (RFS) T183 Hazard Reduction Local Road Unspecified Map Display Area 184 Hazard Reduction Inspect APZ annually and maintain as required Private, Wollondilly Council (RFS) 4WD Track Unspecified Local Government Area T196 Community Education Conduct Community Engagement Crown Land Heavy Rail T200 Hazard Reduction Inspect APZ annually and maintain as required CA (OEH)

Hazard Reduction

National Park

Inspect APZ annually and maintain as required CA (OEH)

Light Rail

*Note – Some base data layers may not be displayed on map

Treatment strategy Action Agencies (Support) Table Hazard Reduction Inspect APZ annually and maintain as required CA Table Hazard Reduction Conduct Hazard Reduction burning RFS Table Hazard Reduction Inspect APZ annually and maintain as required LGA, Wollondilly Council Lable Hazard Reduction Conduct Hazard Reduction Burning CA (OEH, RFS) Table Hazard Reduction Inspect APZ annually and maintain as required TI CL Table Hazard Reduction Inspect APZ annually and maintain as required LGA, Wollondilly Council LGA, W		Treatm	nents			
T207 Hazard Reduction Conduct Hazard Reduction burning RFS T210 Hazard Reduction Inspect APZ annually and maintain as required LGA, Wollondilly Council T213 Hazard Reduction Conduct Hazard Reduction Burning CA (OEH, RFS) T214 Hazard Reduction Inspect APZ annually and maintain as required TI CL T253 Hazard Reduction Inspect APZ annually and maintain as required LGA, Wollondilly Council T254 Hazard Reduction Inspect APZ annually and maintain as required LGA, Wollondilly Council T275 Hazard Reduction Maintain fuels in accordance with Guidelines LGA, RFS, Wollondilly Council T278 Hazard Reduction Conduct Hazard Reduction Burning TI CL (Private, RFS) T280 Hazard Reduction Conduct Hazard Reduction Burning RFS (CA, TI CL) T282 Preparedness Maintain fire trails CA T296 Hazard Reduction Inspect APZ annually and maintain as required CA T296 Hazard Reduction Inspect APZ annually and maintain as required LGA, Wollondilly Council T303 Preparedness Maintain fire trails TI CL		ID	Treatment stra	tegy	Action	Agencies (Support)
T210 Hazard Reduction Inspect APZ annually and maintain as required LGA, Wollondilly Council T213 Hazard Reduction Conduct Hazard Reduction Burning CA (OEH, RFS) T214 Hazard Reduction Inspect APZ annually and maintain as required TI CL T253 Hazard Reduction Inspect APZ annually and maintain as required LGA, Wollondilly Council T254 Hazard Reduction Inspect APZ annually and maintain as required LGA, Wollondilly Council T275 Hazard Reduction Maintain fuels in accordance with Guidelines LGA, RFS, Wollondilly Council T278 Hazard Reduction Conduct Hazard Reduction Burning TI CL (Private, RFS) T280 Hazard Reduction Conduct Hazard Reduction Burning RFS (CA, TI CL) T282 Preparedness Maintain fire trails CA T283 Hazard Reduction Inspect APZ annually and maintain as required CA T296 Hazard Reduction Inspect APZ annually and maintain as required LGA, Wollondilly Council T303 Preparedness Maintain fire trails TI CL	٦	T202	Hazard Reduct	tion	Inspect APZ annually and maintain as required	CA
T213 Hazard Reduction Conduct Hazard Reduction Burning CA (OEH, RFS) T214 Hazard Reduction Inspect APZ annually and maintain as required LGA, Wollondilly Council T253 Hazard Reduction Inspect APZ annually and maintain as required LGA, Wollondilly Council T254 Hazard Reduction Inspect APZ annually and maintain as required LGA, Wollondilly Council T275 Hazard Reduction Maintain fuels in accordance with Guidelines LGA, RFS, Wollondilly Council T278 Hazard Reduction Conduct Hazard Reduction Burning TI CL (Private, RFS) T280 Hazard Reduction Conduct Hazard Reduction Burning RFS (CA, TI CL) T282 Preparedness Maintain fire trails CA T283 Hazard Reduction Inspect APZ annually and maintain as required CA T296 Hazard Reduction Inspect APZ annually and maintain as required LGA, Wollondilly Council T303 Preparedness Maintain fire trails TI CL	7	T207	Hazard Reduct	tion	Conduct Hazard Reduction burning	RFS
T214 Hazard Reduction Inspect APZ annually and maintain as required TI CL T253 Hazard Reduction Inspect APZ annually and maintain as required LGA, Wollondilly Council T254 Hazard Reduction Inspect APZ annually and maintain as required LGA, Wollondilly Council T275 Hazard Reduction Maintain fuels in accordance with Guidelines LGA, RFS, Wollondilly Council T278 Hazard Reduction Conduct Hazard Reduction Burning TI CL (Private, RFS) T280 Hazard Reduction Conduct Hazard Reduction Burning RFS (CA, TI CL) T282 Preparedness Maintain fire trails CA T283 Hazard Reduction Inspect APZ annually and maintain as required CA T296 Hazard Reduction Inspect APZ annually and maintain as required LGA, Wollondilly Council T303 Preparedness Maintain fire trails TI CL	7	T210	Hazard Reduct	tion	Inspect APZ annually and maintain as required	LGA, Wollondilly Council
T253 Hazard Reduction Inspect APZ annually and maintain as required LGA, Wollondilly Council T254 Hazard Reduction Inspect APZ annually and maintain as required LGA, Wollondilly Council T275 Hazard Reduction Maintain fuels in accordance with Guidelines LGA, RFS, Wollondilly Council T278 Hazard Reduction Conduct Hazard Reduction Burning TI CL (Private, RFS) T280 Hazard Reduction Conduct Hazard Reduction Burning RFS (CA, TI CL) T282 Preparedness Maintain fire trails CA T283 Hazard Reduction Inspect APZ annually and maintain as required CA T296 Hazard Reduction Inspect APZ annually and maintain as required LGA, Wollondilly Council T303 Preparedness Maintain fire trails TI CL		T213	Hazard Reduct	tion	Conduct Hazard Reduction Burning	CA (OEH, RFS)
T254 Hazard Reduction Inspect APZ annually and maintain as required LGA, Wollondilly Council T275 Hazard Reduction Maintain fuels in accordance with Guidelines LGA, RFS, Wollondilly Council T278 Hazard Reduction Conduct Hazard Reduction Burning TI CL (Private, RFS) T280 Hazard Reduction Conduct Hazard Reduction Burning RFS (CA, TI CL) T282 Preparedness Maintain fire trails CA T283 Hazard Reduction Inspect APZ annually and maintain as required CA T296 Hazard Reduction Inspect APZ annually and maintain as required LGA, Wollondilly Council T303 Preparedness Maintain fire trails TI CL		T214	Hazard Reduct	tion	Inspect APZ annually and maintain as required	TI CL
T275 Hazard Reduction Maintain fuels in accordance with Guidelines LGA, RFS, Wollondilly Council T278 Hazard Reduction Conduct Hazard Reduction Burning TI CL (Private, RFS) T280 Hazard Reduction Conduct Hazard Reduction Burning RFS (CA, TI CL) T282 Preparedness Maintain fire trails CA T283 Hazard Reduction Inspect APZ annually and maintain as required CA T296 Hazard Reduction Inspect APZ annually and maintain as required LGA, Wollondilly Council T303 Preparedness Maintain fire trails TI CL		T253	Hazard Reduct	tion	Inspect APZ annually and maintain as required	LGA, Wollondilly Council
T278 Hazard Reduction Conduct Hazard Reduction Burning TI CL (Private, RFS) T280 Hazard Reduction Conduct Hazard Reduction Burning RFS (CA, TI CL) T282 Preparedness Maintain fire trails CA T283 Hazard Reduction Inspect APZ annually and maintain as required CA T296 Hazard Reduction Inspect APZ annually and maintain as required LGA, Wollondilly Council T303 Preparedness Maintain fire trails TI CL		T254	Hazard Reduct	tion	Inspect APZ annually and maintain as required	LGA, Wollondilly Council
T280 Hazard Reduction Conduct Hazard Reduction Burning RFS (CA, TI CL) T282 Preparedness Maintain fire trails CA T283 Hazard Reduction Inspect APZ annually and maintain as required CA T296 Hazard Reduction Inspect APZ annually and maintain as required LGA, Wollondilly Council T303 Preparedness Maintain fire trails TI CL		T275	Hazard Reduct	tion	Maintain fuels in accordance with Guidelines	LGA, RFS, Wollondilly Council
T282 Preparedness Maintain fire trails CA T283 Hazard Reduction Inspect APZ annually and maintain as required CA T296 Hazard Reduction Inspect APZ annually and maintain as required LGA, Wollondilly Council T303 Preparedness Maintain fire trails TI CL		T278	Hazard Reduct	tion	Conduct Hazard Reduction Burning	TI CL (Private, RFS)
T283 Hazard Reduction Inspect APZ annually and maintain as required CA T296 Hazard Reduction Inspect APZ annually and maintain as required LGA, Wollondilly Council T303 Preparedness Maintain fire trails TI CL		T280	Hazard Reduct	tion	Conduct Hazard Reduction Burning	RFS (CA, TI CL)
T296 Hazard Reduction Inspect APZ annually and maintain as required LGA, Wollondilly Council T303 Preparedness Maintain fire trails TI CL		T282	Preparedness		Maintain fire trails	CA
T303 Preparedness Maintain fire trails TI CL		T283	Hazard Reduct	tion	Inspect APZ annually and maintain as required	CA
		T296	Hazard Reduct	tion	Inspect APZ annually and maintain as required	LGA, Wollondilly Council
T307 Hazard Reduction Inspect APZ annually and maintain as required OEH (CA)		T303	Preparedness		Maintain fire trails	TI CL
		T307	Hazard Reduct	tion	Inspect APZ annually and maintain as required	OEH (CA)



Assets						
Map Ref	Asset name	Asset type	Subtype	Risk level	Priority	Treatmer
20	Freestone Communications Towers	Economic	Infrastructure	Extreme	1B	T50;51;6
25	Moss Vale Management Area Plantation	Economic	Commercial	Extreme	1C	(1)
54	Isolated Rural Properties- Bundanoon	Human	Residential	Very High	2A	(2)
55	Bundanoon Isolated Properties	Human	Residential	Very High	2A	(3)
56	Sunnataram Teudts Rd Monastery	Economic	Tourist and	Very High	2A	T120;150
57	Penrose Rd Penrose Isolated Rural	Human	Residential	Very High	2A	(4)
58	Wingello Rd Wingello Isolated Rural	Human	Residential	Very High	2A	(5)
60	Wingello South Isolated Properties	Human	Residential	Very High	2A	(6)
61	Penrose Public School	Human	Special Fire	Very High	2A	T109;11
62	Wingello Public School	Human	Special Fire	Very High	2A	T109;11
63	Wingello Village	Human	Residential	Very High	2A	(7)
64	Kareela Rd Wingello Isolated Properties	Human	Residential	Very High	2A	(8)
65	Penrose Pine Products	Economic	Commercial	Very High	2A	(9)
66	Penrose Village	Human	Residential	Very High	2A	(10)
67	Penrose Rd Penrose North Isolated	Human	Residential	Very High	2A	(11)
68	Kirrikee School Camp	Human	Special Fire	Very High	2A	T111
69	Bundanoon Public School/Special Care	Human	Special Fire	Very High	2A	T110
70	Murrimba Rd Wingello Isolated	Human	Residential	Very High	2A	(12)
111	Southern Railway	Economic	Infrastructure	Very High	2A	T191
150	Santi Forest Monastery	Economic	Tourist and	High	3A	T217
153	Bundanoon Residential	Human	Residential	High	3A	(13)
154	Isolated rural properties near Yuille Ave	Human	Residential	High	3A	(14)
155	Bundanoon Isolated Properties	Human	Residential	High	3A	(15)
181	NSP - Penrose RFB Station	Human	Other	High	3A	T193
203	Green Valley Sand Mine	Economic	Mines	High	3A	T261
228	Sewer Treatment Plant - Bundanoon	Economic	Infrastructure	High	3A	T212
233	Solar Springs Health Retreat	Human	Other	High	3A	T101
244	NSP- Wingello CBD	Human	Other	High	3A	T193
247	NSP- Bundanoon Oval	Human	Other	High	3A	T193
324	Sewer Pump Station - Bundanoon	Economic	Infrastructure	High	3D	T212
387	Teudts Road, Penrose	Economic	Infrastructure	Medium	4	T287
388	Kareela Road, Penrose Road,	Economic	Infrastructure	Medium	4	T287
389	Murrimba Road, Bumballa Road,	Economic	Infrastructure	Medium	4	T287

(1):T84;85;93;94

(2):T142;100;101

(3):T142;100;101 (4):T143;102;104

(5):T144;145;146

(6):T144;145;146

(7):T144;145;146;164

(8):T143;102;104 (9):T102;104;153

(10):T143;102;104 (11):T143;102;104

(12):T146;145;144

(13):T237;101;142;272 (14):T237;101;142

(15):T237;222;101;142;273

Bundanoon - Map Display Area

Map 7 of 14

This Bush Fire Risk Management Plan (BFRMP) has been prepared by the Wingecarribee/Wollondilly Bush Fire Management Committee (BFMC) pursuant to section 52 of the *Rural Fires Act 1997*.

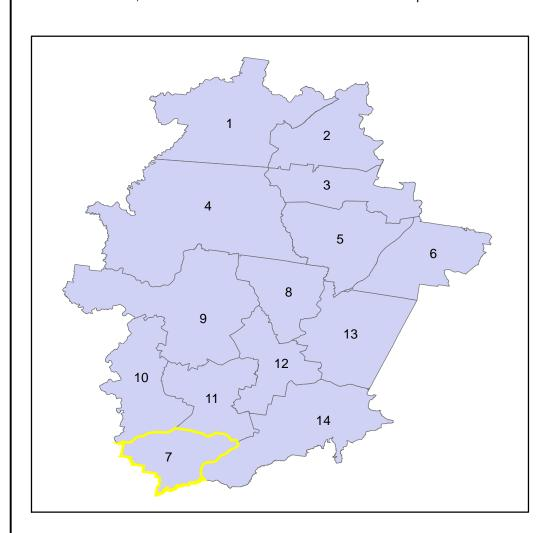
The aim of this BFRMP is to reduce the adverse impact of bush fires on life, property and the environment.

The **objectives** of this BFRMP are to:

reduce the number of human-induced bush fire ignitions that cause damage to life, property or the environment; manage fuel to reduce the spread and intensity of bush fires while minimising environmental/ecological impacts; reduce the community's vulnerability to bush fires by improving its preparedness;

effectively contain fires with a potential to cause damage to life, property and the

This map forms part of the BFRMP for the Wingecarribee/Wollondilly BFMC, covering the local government area(s) of Wingecarribee and Wollondilly. It should be viewed in conjunction with the accompanying BFRMP document which provides further details on the BFMC area, the assets assessed and the risk assessment process used.



Under the Rural Fires Act 1997 this plan must be reviewed and updated within each successive five year period following the constitution of the BFMC. The Wingecarribee/Wollondilly BFMC will also review this plan as necessary. This may be triggered by a range of circumstances, including but not limited to: - changes to the BFMC area, organisational reponsibilities or legislation; - changes to the bush fire risk in the area; or - following a major fire event.

This BFRMP identifies the assets that are considered by the Wingecarribee/Wollondilly BFMC and community to be at risk from bush fires, assesses the bush fire risk to each asset and assigns treatments designed to mitigate the risk. Assets in the BFMC area identified as requiring treatments are listed in the assets table. Other assets within the BFMC area that were assessed as not requiring treatments within the life of this plan are listed in the appendix to the BFRMP document. The Map Ref number "NA" denotes non-spatial assets.

Specific treatments assigned to assets in the Wingecarribee/Wollondilly area are listed in the treatments table and linked to the assets which they are designed to protect. Standard BFMC wide treatments (i.e. not linked to a specific asset) which occur on an ongoing basis within the BFMC area are: - reviewing the bush fire prone land map;

ensuring developments in the bush fire prone land comply with Planning for Bush - using the Local Environment Plan/s (LEPs) to control development in areas with a bush fire risk;

 varying the standard bush fire danger period as required; - requiring permits during bush fire danger periods - prosecution of arsonists/offenders

- investigation of bush fire cause; - normal fire suppression activities;

- assessing and managing compliance with strategic fire-fighting resource allocation management systems; - preparation of a S52 Operations Coordination Plan;

Note on LMZ: All areas not specifically mapped as an APZ, SFAZ or FEZ are considered as LMZ for this risk management plan. For areas identified by an LMZ polygon on the map, please refer to the BFRMP document for the specific land management objectives.

)	Purpose	Suppression	Zone
et ection	To protect human life, property and highly valued public assets and values.	To enable the safe use of Direct Attack supression strategies within the zone. To minimise bush fire impacts on undefended assets.	As per RFS document Standards for Asset Protection Zones.
tegic antage	To provide strategic areas of fire protection advantage which will reduce the speed and intensity of bush fires, and reduce the potential for spot fire development. To aid containment of wildfires to existing management boudnaries.	To improve the likelihood and safe use of: Parallel Attack suppression strategies within the zone. and/or Indirect Attack (back burning) in high to very high fire weather conditions within the zone. To reduce the likelihood of: Crown fire development within the zone. and/or Spot fire ignition potential from the zone.	Zone width related to suppression objectives and dependant upon: - Topography - Aspect - Spotting propensity - Location of adjacent fire breaks - Mosaic pattern of treatment Assess Overall Fuel Hazard (OFH) once vegetation communities reach minimum fire thresholds within this plan. Management practices should aim to achieve mosaic fuel reduction patterns so that the majority of the SFAZ has an OFH of less than high
d agement e	To meet relevant land management objectives in area where APZs or SFAZs are not appropriate.	As per the land management and fire protection objectives of the responsible land management agency. To reduce the likelihood of spread of fires. To undertake mosaic burning.	As appropriate to achieve land management, e.g. heritage and/or fire protection e.g. broad scale mosaic burning objectives.
usion e	To exclude bush fires.	N/A	Variable dependant on size of fire sensitive area requiring protection.

The Wingecarribee/Wollondilly BFMC makes every effort to ensure the quality of the information available on this map. Before relying on the information on this map, users should carefully evaluate its accuracy, completeness and relevance for their purposes, and should obtain any appropriate professional advice relevant to their particular

.... of Wingecarribee/Wollondilly

The Wingecarribee/Wollondilly BFMC can not guarantee and assumes no legal liability or responsibility for the accuracy, currency or completeness of the information. Copyright: Wingecarribee/Wollondilly BFMC 2017.

Date created: Friday, 28 April 2017 BFRR version 2.1.26.0

Authorized by ..

Special Fire Protection Environmental -Locally Important Hazard Reduction Inspect APZ annually and maintain as required FCNSW Vulnerable (Species) Agricultural Preparedness FCNSW FCNSW Ignition Management Develop & Implement fire tower roster Commercial Conduct Hazard Reduction Burning T100 Hazard Reduction OEH (RFS) Cultural -Aboriginal Heritage Infrastructure RFS (Private) Community Education Conduct Community Engagement Economic -Tourism and Cultural -Other T102 Hazard Reduction Conduct Hazard Reduction Burning RFS (Private) Recreational Conduct Community Engagement T104 Community Education RFS (Private, FCNSW) Economic - Mines Cultural -Non Indigenous T109 Community Education FRNSW, RFS Conduct Community Engagement **Bush Fire Management Zones** Community Education Conduct Community Engagement FRNSW Property Planning Consult on Bush Fire Preparedness T120 Property Planning Consult on Bush Fire Preparedness RFS (Private) Strategic Fire Advantage Zone (SFAZ) TI CL, LGA, OEH Preparedness Maintain fire trails **Base Data Layers** 143 Preparedness Maintain fire trails TI CL, LGA, FCNSW (RFS) Drainage Perennial Major Roads Sealed RFS (Private, FCNSW) Community Education Conduct Community Engagement Drainage Non Perennial Major Roads Unsealed Hazard Reduction Conduct Hazard Reduction Burning RFS (TI CL, FCNSW) Hydro-Line Perennial Secondary Road Sealed TI CL (Private, RFS, FCNSW) T146 Preparedness Maintain fire trails ---- Hydro-Line Non Perennial Secondary Road Unsealed Local Road Sealed Contour (100m) T153 Community Education Consult on Bush Fire Preparedness RFS Contour (10m)

Hazard Reduction

164 Property Planning

T191 Ignition Management

T193 Hazard Reduction

T212 Hazard Reduction

Map Display Area

Crown Land

National Park

Local Government Area

Local Road Unsealed

Local Road Unspecified

4WD Track Unspecified

*Note – Some base data layers may not be displayed on map

Heavy Rail

Light Rail

Treatment strategy

Hazard Reduction

Hazard Reduction

Preparedness

Hazard Reduction

Conduct Hazard Reduction Burning

Conduct Hazard Reduction Burning

Conduct Hazard Reduction Burning

Develop Community Protection Plan

Maintain fuels in accordance with Guidelines

Inspect APZ annually and maintain as required LGA, Wollondilly Council

Report all Fires to 000

Inspect APZ annually and maintain as required TI CL, Private (RFS)

Treatments

Agencies (Support)

TI CL (Private, RFS)

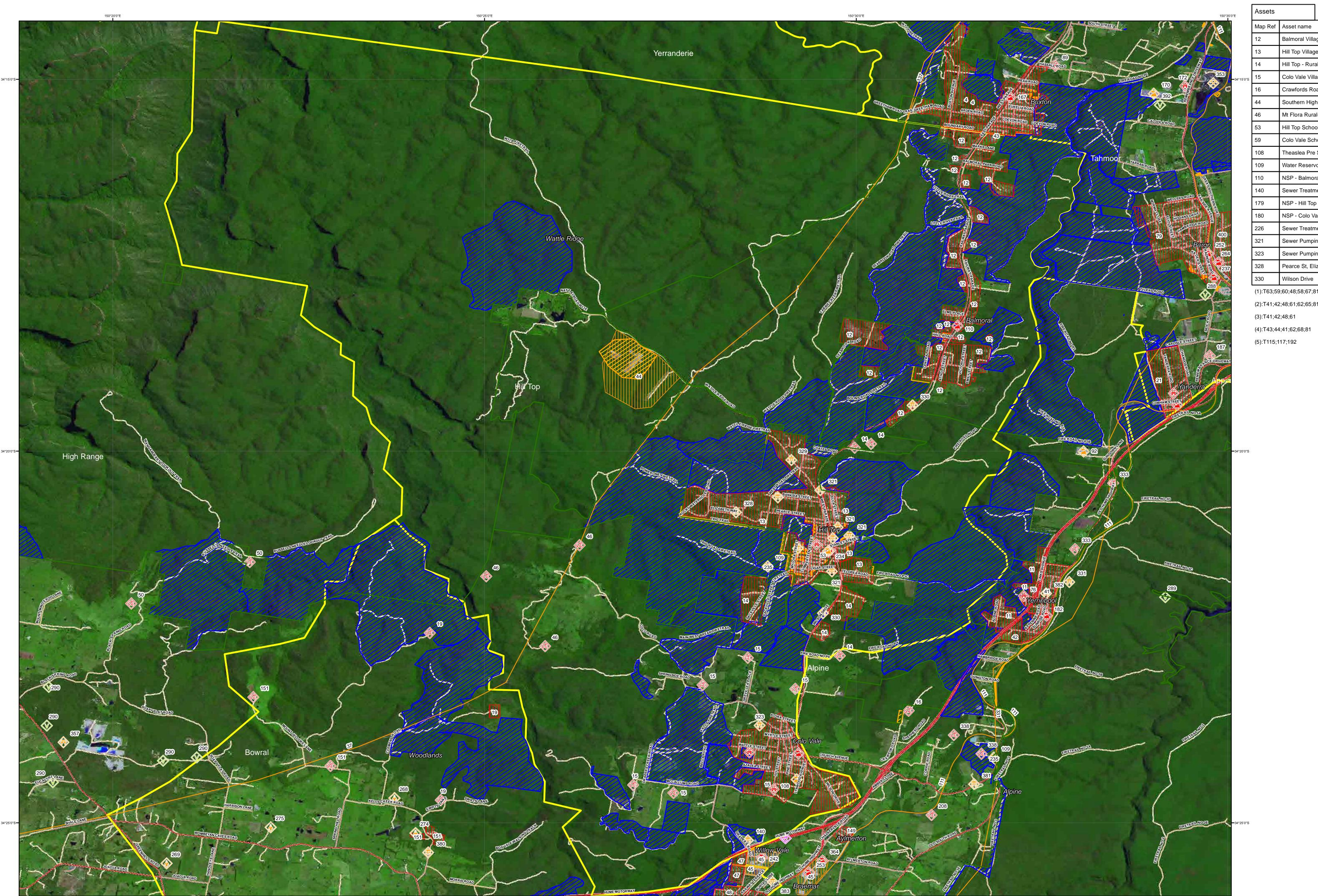
Private (RFS)

RFS (Private)

LGA, RFS, Wingecarribee Council

RFS (RFS)

ID	Treatment stra	tegy	Action	Agencies (Support)	
T217	Property Plann	ning	Consult on Bush Fire Preparedness	RFS (OEH)	
T222	Community Ed	lucation	Conduct Community Engagement	RFS (OEH, Private)	
T237	Hazard Reduc	tion	Conduct Hazard Reduction Burning	RFS (Private)	
T261	Hazard Reduc	tion	Conduct Hazard Reduction Burning	RFS (TI CL, Private, RFS)	
T272	Hazard Reduc	tion	Inspect APZ annually and maintain as required	LGA, Wingecarribee	
T273	Hazard Reduc	tion	Conduct hazard reduction burning	LGA, Wingecarribee	
T287	Hazard Reduc	tion	Inspect APZ annually and maintain as required	LGA, Wingecarribee Council	



Agencies (Support)

RFS (LGA, OEH)

RFS (Private, RFS)

RFS (OEH, Private)

RFS (CA, LGA, OEH, Private)

TI CL, LGA, OEH, Private,

Police, Wingecarribee LEMC (RFS)

Shooting Complex Management

LGA, RFS, Wingecarribee Council

LGA, Wingecarribee (RFS)

TI CL (RFS)

OEH (RFS)

RFS (Private)

OEH (RFS)

RFS (RFS)

RFS (RFS)

RFS (RFS)

FRNSW, RFS

RFS (Private)

OEH (RFS)

Inspect APZ annually and maintain as required TI CL, LGA, OEH, Wingecarribee

	Assets							
	Map Ref	Asset name		Asset type	Subtype	Risk level	Priority	Treatment
	12	Balmoral Villa	age	Human	Residential	Extreme	1B	(1)
	13	Hill Top Villag	je	Human	Residential	Extreme	1B	(2)
	14	Hill Top - Rur	al	Human	Residential	Extreme	1B	(3)
4°15'0"S	15	Colo Vale Vill	age	Human	Residential	Extreme	1B	(4)
	16	Crawfords Road Colo Vale - Rural Southern Highlands Shooting Complex		Human	Residential	Extreme	1B	T41;42 (5)
	44			Economic	Tourist and	Very High	2A	
	46	Mt Flora Rura	al- Colo Vale	Human	Residential	Very High	2A	T44;43;41
	53	Hill Top Scho	ol	Human	Special Fire	Very High	2A	T109;111
	59	Colo Vale Sc	hool	Human	Special Fire	Very High	2A	T109;111
	108	Theaslea Pre	School	Human	Special Fire	Very High	2A	T109
	109	Water Reserv	oirs .	Economic	Commercial	Very High	2A	T190
	110	NSP - Balmo	ral RFB Station	Human	Other	Very High	2A	T193
	140	Sewer Treatn	nent Plant Braemar	Economic	Infrastructure	Very High	2C	T212
	179	NSP - Hill Top	RFB Station	Human	Other	High	3A	T193
	180	NSP - Colo V	ale Community Hall	Human	Other	High	3A	T193
	226	Sewer Treatn	nent Plant - Bowral	Economic	Infrastructure	High	ЗА	T212
	321	Sewer Pump	ing Stations - Hill Top	Economic	Infrastructure	High	3D	T212
	323	Sewer Pump	ing Station - Colo Vale	Economic	Infrastructure	High	3D	T212
	328	Pearce St, El	izabeth Way, Rocky	Economic	Infrastructure	High	3D	T287
							T	

Infrastructure High 3D T287

(1):T63;59;60;48;58;67;81

(2):T41;42;48;61;62;65;81;83

(3):T41;42;48;61

(4):T43;44;41;62;68;81

(5):T115;117;192

Hill Top - Map Display Area

Map 8 of 14

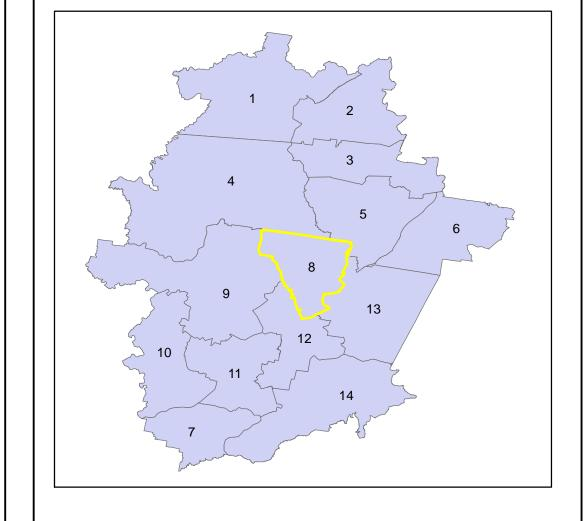
This Bush Fire Risk Management Plan (BFRMP) has been prepared by the Wingecarribee/Wollondilly Bush Fire Management Committee (BFMC) pursuant to section 52 of the *Rural Fires Act 1997*.

The aim of this BFRMP is to reduce the adverse impact of bush fires on life, property and the environment.

The **objectives** of this BFRMP are to:

reduce the number of human-induced bush fire ignitions that cause damage to life, property or the environment; manage fuel to reduce the spread and intensity of bush fires while minimising environmental/ecological impacts; reduce the community's vulnerability to bush fires by improving its preparedness; effectively contain fires with a potential to cause damage to life, property and the

This map forms part of the BFRMP for the Wingecarribee/Wollondilly BFMC, covering the local government area(s) of Wingecarribee and Wollondilly. It should be viewed in conjunction with the accompanying BFRMP document which provides further details on the BFMC area, the assets assessed and the risk assessment process used.



Under the Rural Fires Act 1997 this plan must be reviewed and updated within each successive five year period following the constitution of the BFMC. The Wingecarribee/Wollondilly BFMC will also review this plan as necessary. This may be triggered by a range of circumstances, including but not limited to: - changes to the BFMC area, organisational reponsibilities or legislation; - changes to the bush fire risk in the area; or

This BFRMP identifies the assets that are considered by the Wingecarribee/Wollondilly BFMC and community to be at risk from bush fires, assesses the bush fire risk to each asset and assigns treatments designed to mitigate the risk. Assets in the BFMC area identified as requiring treatments are listed in the assets table. Other assets within the BFMC area that were assessed as not requiring treatments within the life of this plan are listed in the appendix to the BFRMP document. The Map Ref number "NA"

following a major fire event.

denotes non-spatial assets.

Specific treatments assigned to assets in the Wingecarribee/Wollondilly area are listed in the treatments table and linked to the assets which they are designed to protect. Standard BFMC wide treatments (i.e. not linked to a specific asset) which occur on an ongoing basis within the BFMC area are: - reviewing the bush fire prone land map;

ensuring developments in the bush fire prone land comply with Planning for Bush - using the Local Environment Plan/s (LEPs) to control development in areas with a bush fire risk;

- varying the standard bush fire danger period as required; - requiring permits during bush fire danger periods - prosecution of arsonists/offenders

- investigation of bush fire cause; - normal fire suppression activities;

- assessing and managing compliance with strategic fire-fighting resource allocation management systems; - preparation of a S52 Operations Coordination Plan;

Note on LMZ: All areas not specifically mapped as an APZ, SFAZ or FEZ are considered as LMZ for this risk management plan. For areas identified by an LMZ polygon on the map, please refer to the BFRMP document for the specific land management objectives.

Zone	Purpose	Suppression	Zone
Asset Protection Zone	To protect human life, property and highly valued public assets and values.	To enable the safe use of Direct Attack supression strategies within the zone. To minimise bush fire impacts on undefended assets.	As per RFS document Standards for Asset Protection Zones.
Strategic Fire Advantage Zone	To provide strategic areas of fire protection advantage which will reduce the speed and intensity of bush fires, and reduce the potential for spot fire development. To aid containment of wildfires to existing management boudnaries.	To improve the likelihood and safe use of: Parallel Attack suppression strategies within the zone. and/or Indirect Attack (back burning) in high to very high fire weather conditions within the zone. To reduce the likelihood of: Crown fire development within the zone. and/or Spot fire ignition potential from the zone.	Zone width related to suppression objectives and dependant upon: - Topography - Aspect - Spotting propensity - Location of adjacent fire breaks - Mosaic pattern of treatment Assess Overall Fuel Hazard (OFH) once vegetation communities reach minimum fire thresholds within this plan. Management practices should aim to achieve mosaic fuel reduction patterns so that the majority of the SFAZ has an OFH of less than high
and Management Zone	To meet relevant land management objectives in area where APZs or SFAZs are not appropriate.	As per the land management and fire protection objectives of the responsible land management agency. To reduce the likelihood of spread of fires. To undertake mosaic burning.	As appropriate to achieve land management, e.g. heritage and/or fire protection e.g. broad scale mosaic burning objectives.
Fire Exclusion Zone	To exclude bush fires.	N/A	Variable dependant on size of fire sensitive area requiring protection.

information available on this map. Before relying on the information on this map, users should carefully evaluate its accuracy, completeness and relevance for their purposes, and should obtain any appropriate professional advice relevant to their particular

.... of Wingecarribee/Wollondilly

The Wingecarribee/Wollondilly BFMC can not guarantee and assumes no legal liability or responsibility for the accuracy, currency or completeness of the information. Copyright: Wingecarribee/Wollondilly BFMC 2017.

Date created: Friday, 28 April 2017 BFRR version 2.1.26.0

Authorized by ..

Local Road Unspecified 4WD Track Unspecified Crown Land State Forests

Contour (10m) National Park

Map Display Area

Contour (100m) Local Government Area

Environmental -Locally Important

Environmental -Vulnerable (Species)

Cultural -Other

Cultural -Non Indigenous

Strategic Fire Advantage Zone (SFAZ)

Drainage Perennial

---- Hydro-Line Non Perennial

Drainage Non Perennial

Hydro-Line Perennial

Environmental -Endagered (Species)

Cultural -Aboriginal Heritage

Treatment strategy

Hazard Reduction

Hazard Reduction

Community Education

Community Education

Hazard Reduction

Hazard Reduction

Property Planning

Property Planning

Property Planning

Hazard Reduction

Community Education

Property Planning

Hazard Reduction

Property Planning

Hazard Reduction

Hazard Reduction

T190 Hazard Reduction

193 Hazard Reduction

T212 Hazard Reduction

Preparedness

Hazard Reduction

Preparedness

Preparedness

Preparedness

Community Education

Conduct Hazard Reduction Burning

Conduct Hazard Reduction Burning

Conduct Community Engagement

Conduct Community Engagement

Conduct Community Engagement

Conduct Hazard Reduction Burning

Conduct Hazard Reduction Burning

Review Community Protection Plan

Develop Community Protection Plan

Develop Community Protection Plan

Conduct hazard reduction burning

Conduct Community Engagement

Consult on Bush Fire Preparedness

Conduct Hazard Reduction Burning

Consult on Bush Fire Preparedness

Inspect APZ annually and maintain as required LGA

Maintain fuels in accordance with Guidelines

Inspect APZ annually and maintain as required RFS, Dep Sport & Rec

Inspect APZ annually and maintain as required LGA, Wollondilly Council

Inspect APZ annually and maintain as required LGA, Wingecarribee Council

Prepare evacuation plan

Maintain fire trails

Maintain fire trails

*Note - Some base data layers may not be displayed on map

Special Fire Protection

Agricultural

Infrastructure

Economic -Tourism and Recreational

Commercial

Economic - Mines

Bush Fire Management Zones

Major Roads Sealed

Major Roads Unsealed

Local Road Sealed

Heavy Rail

Light Rail

Local Road Unsealed

Secondary Road Sealed

Secondary Road Unsealed

Base Data Layers



	Assets							
	Map Ref	Asset name		Asset type	Subtype	Risk level	Priority	Treatment
	50	North West R	tural - Bullio	Human	Residential	Very High	2A	T141;41;42
	51	Tallygang Mo	untain Communication	Economic	Infrastructure	Very High	2A	T154
	52	River Island N	Nature Retreat	Economic	Tourist and	Very High	2A	T155
8	152	Joadja Towns	ship	Cultural	Non	High	ЗА	T225;269
4	327	Joadja Rural	properties	Human	Residential	High	3D	T289
	336	Goodmans F	ord Tourist Facilities	Economic	Tourist and	Medium	4	T302
	357	Camp Womb	aroo Outdoor Education	Economic	Tourist and	Medium	4	T177
	366	Wollondilly R	FB Station	Human	Other	Medium	4	T215
	367	Mandemar R	FB Station	Human	Other	Medium	4	T215
	384	Wombeyan C	Caves Road, High Range	Economic	Infrastructure	Medium	4	T287

High Range - Map Display Area

Map 9 of 14

This Bush Fire Risk Management Plan (BFRMP) has been prepared by the Wingecarribee/Wollondilly Bush Fire Management Committee (BFMC) pursuant to section 52 of the *Rural Fires Act 1997*.

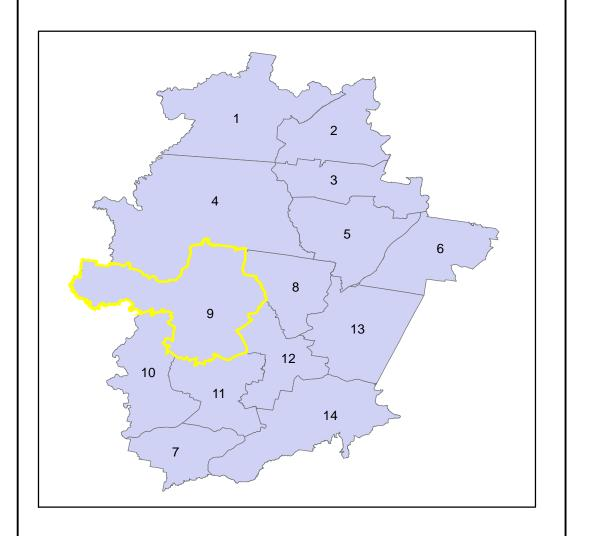
The **aim** of this BFRMP is to reduce the adverse impact of bush fires on life, property and the environment.

The **objectives** of this BFRMP are to:
- reduce the number of human-induced bush fire ignitions that cause damage to life,

property or the environment; manage fuel to reduce the spread and intensity of bush fires while minimising environmental/ecological impacts; reduce the community's vulnerability to bush fires by improving its preparedness;

- effectively contain fires with a potential to cause damage to life, property and the

This map forms part of the BFRMP for the Wingecarribee/Wollondilly BFMC, covering the local government area(s) of Wingecarribee and Wollondilly. It should be viewed in conjunction with the accompanying BFRMP document which provides further details on the BFMC area, the assets assessed and the risk assessment process used.



Under the Rural Fires Act 1997 this plan must be reviewed and updated within each successive five year period following the constitution of the BFMC. The Wingecarribee/Wollondilly BFMC will also review this plan as necessary. This may be triggered by a range of circumstances, including but not limited to: - changes to the BFMC area, organisational reponsibilities or legislation; - changes to the bush fire risk in the area; or - following a major fire event.

This BFRMP identifies the assets that are considered by the Wingecarribee/Wollondilly

BFMC and community to be at risk from bush fires, assesses the bush fire risk to each asset and assigns treatments designed to mitigate the risk. Assets in the BFMC area identified as requiring treatments are listed in the assets table. Other assets within the BFMC area that were assessed as not requiring treatments within the life of this plan are listed in the appendix to the BFRMP document. The Map Ref number "NA" denotes non-spatial assets.

Specific treatments assigned to assets in the Wingecarribee/Wollondilly area are listed in the treatments table and linked to the assets which they are designed to protect. Standard BFMC wide treatments (i.e. not linked to a specific asset) which occur on an ongoing basis within the BFMC area are: - reviewing the bush fire prone land map;

- ensuring developments in the bush fire prone land comply with Planning for Bush - using the Local Environment Plan/s (LEPs) to control development in areas with a bush fire risk;

varying the standard bush fire danger period as required;requiring permits during bush fire danger periods - prosecution of arsonists/offenders

- investigation of bush fire cause;

- normal fire suppression activities;

- assessing and managing compliance with strategic fire-fighting resource allocation management systems; - preparation of a S52 Operations Coordination Plan;

Note on LMZ: All areas not specifically mapped as an APZ, SFAZ or FEZ are considered as LMZ for this risk management plan. For areas identified by an LMZ polygon on the map, please refer to the BFRMP document for the specific land management objectives.

Zone	Purpose	Suppression	Zone
Asset Protection Zone	To protect human life, property and highly valued public assets and values.	To enable the safe use of Direct Attack supression strategies within the zone. To minimise bush fire impacts on undefended assets.	As per RFS document Standards for Asset Protection Zones.
Strategic Fire Advantage Zone	To provide strategic areas of fire protection advantage which will reduce the speed and intensity of bush fires, and reduce the potential for spot fire development. To aid containment of wildfires to existing management boudnaries.	To improve the likelihood and safe use of: Parallel Attack suppression strategies within the zone. and/or Indirect Attack (back burning) in high to very high fire weather conditions within the zone. To reduce the likelihood of: Crown fire development within the zone. and/or Spot fire ignition potential from the zone.	Zone width related to suppression objectives and dependant upon: - Topography - Aspect - Spotting propensity - Location of adjacent fire breaks - Mosaic pattern of treatment Assess Overall Fuel Hazard (OFH) once vegetation communities reach minimum fire thresholds within this plan. Management practices should aim to achieve mosaic fuel reduction patterns so that the majority of the SFAZ has an OFH of less than high
and Management Zone	To meet relevant land management objectives in area where APZs or SFAZs are not appropriate.	As per the land management and fire protection objectives of the responsible land management agency. To reduce the likelihood of spread of fires. To undertake mosaic burning.	As appropriate to achieve land management, e.g. heritage and/or fire protection e.g. broad scale mosaic burning objectives.
Fire Exclusion Zone	To exclude bush fires.	N/A	Variable dependant on size of fire sensitive area requiring protection.

The Wingecarribee/Wollondilly BFMC makes every effort to ensure the quality of the information available on this map. Before relying on the information on this map, users should carefully evaluate its accuracy, completeness and relevance for their purposes, and should obtain any appropriate professional advice relevant to their particular

circumstances. The Wingecarribee/Wollondilly BFMC can not guarantee and assumes no legal liability or responsibility for the accuracy, currency or completeness of the information. Copyright: Wingecarribee/Wollondilly BFMC 2017.

.... of Wingecarribee/Wollondilly Date created: Friday, 28 April 2017

BFRR version 2.1.26.0

Authorized by ...

Contour (100m) Contour (10m)

Environmental -Locally Important Cultural -Aboriginal Heritage Cultural -Other Cultural - Non Indigenous

Treatments

Treatment strategy

Community Education

Hazard Reduction

T141 Preparedness

154 Hazard Reduction

155 Property Planning

Property Planning

Hazard Reduction

T225 Community Education

T287 Hazard Reduction

T289 Hazard Reduction

T302 Property Planning

Preparedness

Conduct Hazard Reduction Burning

Consult on Bush Fire Preparedness

Consult on Bush Fire Preparedness

Conduct Community Engagement

Conduct Hazard Reduction Burning

Consult on Bush Fire Preparedness

Conduct Community Engagement

Maintain fire trails

Maintain fire trails

Agencies (Support)

RFS (LGA, OEH)

TI CL, OEH (RFS)

RFS (TI CL)

RFS (Private)

OEH (RFS)

Inspect APZ annually and maintain as required Telstra - CO Transgrid (RFS)

Inspect APZ annually and maintain as required LGA, Wingecarribee Council (RFS)

Inspect APZ annually and maintain as required LGA, Wingecarribee Council

Special Fire Protection

Commercial

Bush Fire Management Zones

Base Data Layers

Heavy Rail

Light Rail

Heavy Rail Siding

*Note – Some base data layers may not be displayed on map

Agricultural

Infrastructure

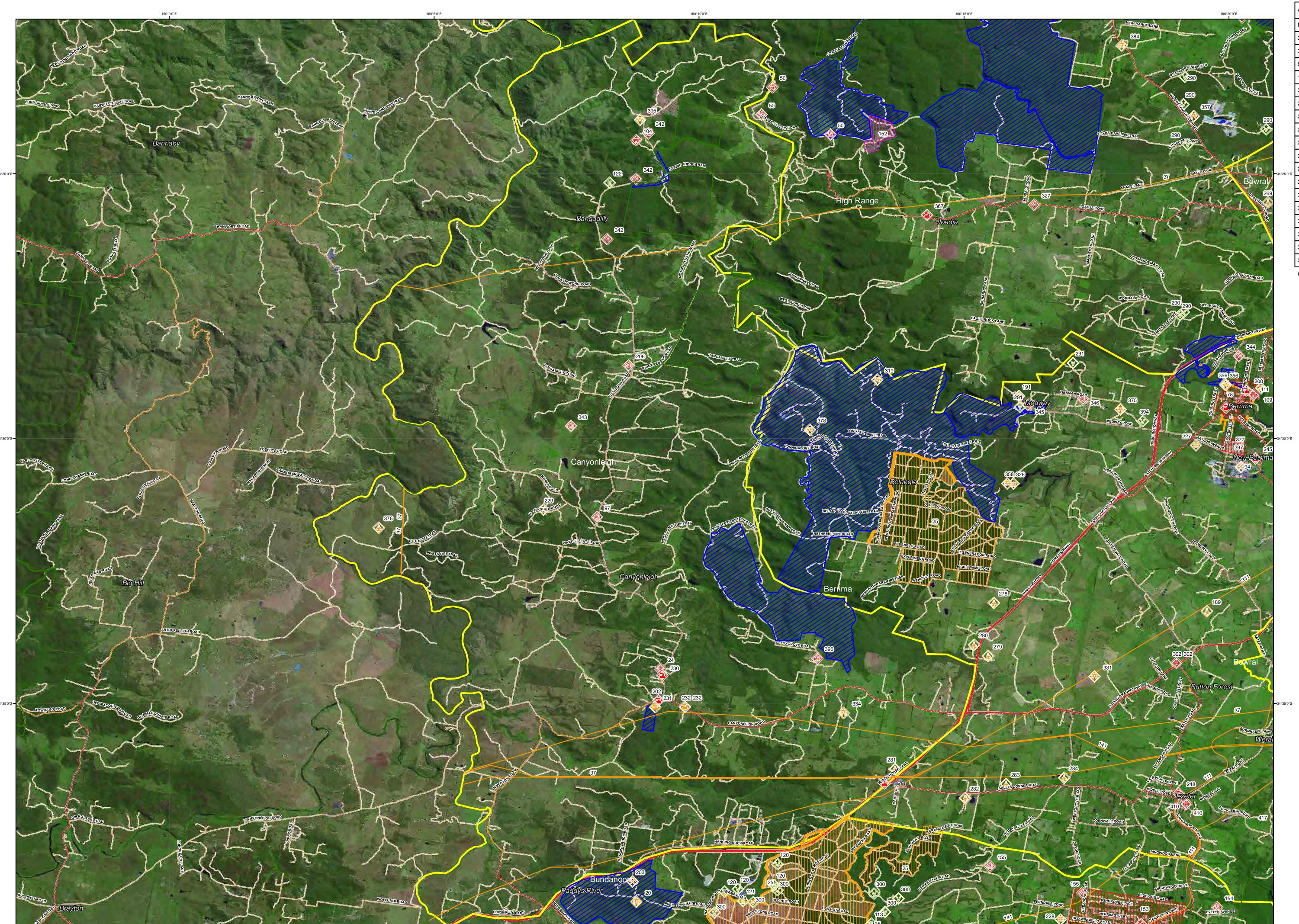
Economic -Tourism and Recreational

Major Roads Sealed Major Roads Unsealed Secondary Road Sealed Secondary Road Unsealed Local Road Sealed Local Road Unsealed Local Road Unspecified 4WD Track Unspecified

Map Display Area Crown Land

National Park

Drainage Perennial Drainage Non Perennial Hydro-Line Perennial ---- Hydro-Line Non Perennial



Agencies (Support)

RFS (Private)

RFS (OEH)

LGA (RFS)

OEH (RFS)

RFS (Private)

RFS (Private, DPI)

LGA, RFS, Wingecarribee Council

Inspect APZ annually and maintain as required Integral, Endeavour, Transgrid

Inspect APZ annually and maintain as required LGA, Wingecarribee Council (RFS)

Assets	;						
Map Re	f Asset name	Asset name		Subtype	Risk level	Priority	Treatment
24	Rural Proper	ties Canyonleigh & Sth	Human	Residential	Extreme	1B	T76;77
37	330KV lines \	Wingecarribee	Economic	Infrastructure	Extreme	1C	T91
97	Rural propert	ies Canyonleigh-Tugalong	Human	Residential	Very High	2A	T77;178;7
104	Attunga Cam	p & Conference Centre	Human	Special Fire	Very High	2A	T177;76
202	Canyonleigh	RFB Station	Human	Other	High	3A	T215
206	Rural- Tugal	ong Rd Canyonleigh	Human	Residential	High	3A	(1)
229	Birrong Suri A	Alpaccas	Economic	Tourist and	High	3A	T77;76
230	Canyonleigh	General Store	Human	Other	High	3A	T77
231	Canyonleigh	Community Hall	Economic	Commercial	High	3A	T189;270
232	Winter Hill Tr	ee Farm	Economic	Commercial	High	3A	T77
266	NSP - Coles	Express Service Station	Human	Other	High	3A	T193
281	Winery - Sutt	on Forest Estate	Economic	Agricultural	High	3A	T216
334	Elsmore Com	nmunications Tower	Economic	Infrastructure	Medium	4	T300
342	Isolated Rura	l Canyonleigh Nth	Human	Residential	Medium	4	T77;76;25
343	Rural Proper	ties W of Tugalong Rd,	Human	Residential	Medium	4	T77;178;7
376	Arthursleigh		Economic	Agricultural	Medium	4	T77
205	Tugalana Sta	tion	Faanamia	Tourist and	Low	NIA	T170,220

(1):T178;257;76;77

Rural Residential Foxgrove Rd

Canyonleigh - Map Display Area Map 10 of 14

This Bush Fire Risk Management Plan (BFRMP) has been prepared by the Wingecarribee/Wollondilly Bush Fire Management Committee (BFMC) pursuant to section 52 of the *Rural Fires Act 1997*.

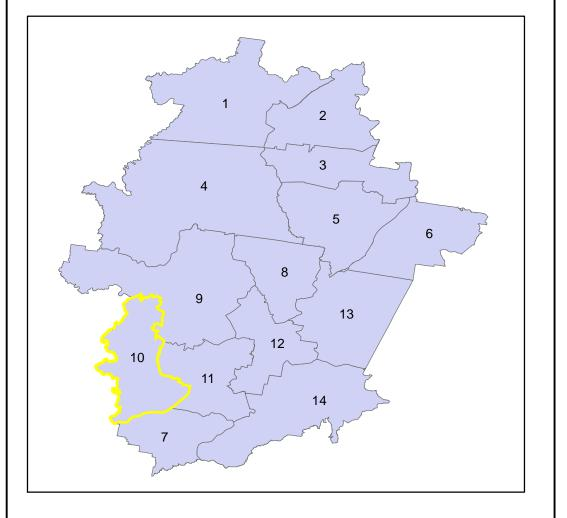
The aim of this BFRMP is to reduce the adverse impact of bush fires on life, property and the environment.

The **objectives** of this BFRMP are to: - reduce the number of human-induced bush fire ignitions that cause damage to life,

property or the environment; manage fuel to reduce the spread and intensity of bush fires while minimising environmental/ecological impacts; reduce the community's vulnerability to bush fires by improving its preparedness;

effectively contain fires with a potential to cause damage to life, property and the

This map forms part of the BFRMP for the Wingecarribee/Wollondilly BFMC, covering the local government area(s) of Wingecarribee and Wollondilly. It should be viewed in conjunction with the accompanying BFRMP document which provides further details on the BFMC area, the assets assessed and the risk assessment process used.



Under the Rural Fires Act 1997 this plan must be reviewed and updated within each successive five year period following the constitution of the BFMC. The Wingecarribee/Wollondilly BFMC will also review this plan as necessary. This may be triggered by a range of circumstances, including but not limited to: - changes to the BFMC area, organisational reponsibilities or legislation; - changes to the bush fire risk in the area; or - following a major fire event.

This BFRMP identifies the assets that are considered by the Wingecarribee/Wollondilly BFMC and community to be at risk from bush fires, assesses the bush fire risk to each asset and assigns treatments designed to mitigate the risk. Assets in the BFMC area identified as requiring treatments are listed in the assets table. Other assets within the BFMC area that were assessed as not requiring treatments within the life of this plan are listed in the appendix to the BFRMP document. The Map Ref number "NA" denotes non-spatial assets.

Specific treatments assigned to assets in the Wingecarribee/Wollondilly area are listed in the treatments table and linked to the assets which they are designed to protect. Standard BFMC wide treatments (i.e. not linked to a specific asset) which occur on an ongoing basis within the BFMC area are: - reviewing the bush fire prone land map;

- ensuring developments in the bush fire prone land comply with Planning for Bush - using the Local Environment Plan/s (LEPs) to control development in areas with a bush fire risk;

varying the standard bush fire danger period as required;requiring permits during bush fire danger periods - prosecution of arsonists/offenders

- investigation of bush fire cause; - normal fire suppression activities;

- assessing and managing compliance with strategic fire-fighting resource allocation management systems; - preparation of a S52 Operations Coordination Plan;

Note on LMZ: All areas not specifically mapped as an APZ, SFAZ or FEZ are considered as LMZ for this risk management plan. For areas identified by an LMZ polygon on the map, please refer to the BFRMP document for the specific land management objectives.

Zone	Purpose	Suppression	Zone	
Asset Protection Zone	To protect human life, property and highly valued public assets and values.	To enable the safe use of Direct Attack supression strategies within the zone. To minimise bush fire impacts on undefended assets.	As per RFS document Standards for Asset Protection Zones.	
Strategic Fire Advantage Zone	To provide strategic areas of fire protection advantage which will reduce the speed and intensity of bush fires, and reduce the potential for spot fire development. To aid containment of wildfires to existing management boudnaries.	To improve the likelihood and safe use of: Parallel Attack suppression strategies within the zone. and/or Indirect Attack (back burning) in high to very high fire weather conditions within the zone. To reduce the likelihood of: Crown fire development within the zone. and/or Spot fire ignition potential from the zone.	Zone width related to suppression objectives and dependant upon: - Topography - Aspect - Spotting propensity - Location of adjacent fire breaks - Mosaic pattern of treatment Assess Overall Fuel Hazard (OFH) once vegetation communities reach minimum fire thresholds within this plan. Management practices should aim to achieve mosaic fuel reduction patterns so that the majority of the SFAZ has an OFH of less	
Land Management Zone	To meet relevant land management objectives in area where APZs or SFAZs are not appropriate.	As per the land management and fire protection objectives of the responsible land management agency. To reduce the likelihood of spread of fires. To undertake mosaic burning.	As appropriate to achieve land management, e.g. heritage and/or fire protection e.g. broad scale mosaic burning objectives.	
Fire Exclusion Zone	To exclude bush fires.	N/A	Variable dependant on size of fire sensitive area requiring protection.	

The Wingecarribee/Wollondilly BFMC makes every effort to ensure the quality of the information available on this map. Before relying on the information on this map, users should carefully evaluate its accuracy, completeness and relevance for their purposes, and should obtain any appropriate professional advice relevant to their particular circumstances.

The Wingecarribee/Wollondilly BFMC can not guarantee and assumes no legal liability or responsibility for the accuracy, currency or completeness of the information. Copyright: Wingecarribee/Wollondilly BFMC 2017.

.... of Wingecarribee/Wollondilly

Date created: Friday, 28 April 2017

BFRR version 2.1.26.0

Authorized by ..

4WD Track Unspecified Crown Land

Environmental -Locally Important 178 Preparedness Environmental -Vulnerable (Species) T189 Hazard Reduction T193 Hazard Reduction T215 Hazard Reduction Cultural -Aboriginal Heritage Cultural -Other T257 Hazard Reduction T270 Hazard Reduction T300 Hazard Reduction T320 Property Planning

Treatment strategy

Community Education

Hazard Reduction

Property Planning

Community Education

Hazard Reduction

Conduct Hazard Reduction Burning

Consult on Bush Fire Preparedness

Conduct Hazard Reduction Burning

Conduct Community Engagement

Conduct Hazard Reduction Burning

Consult on Bush Fire Preparedness

Maintain fuels in accordance with Guidelines

Inspect APZ annually and maintain as required LGA

Inspect APZ annually and maintain as required FCNSW (RFS)

Maintain fire trails

Conduct Community Engagement

Cultural -Non Indigenous Strategic Fire Advantage Zone (SFAZ)

Drainage Perennial Drainage Non Perennial Hydro-Line Perennial

Major Roads Sealed Major Roads Unsealed Secondary Road Sealed ---- Hydro-Line Non Perennial Secondary Road Unsealed Local Road Unsealed Local Road Unspecified

Special Fire Protection

Economic - Commercial

Economic - Mines

Bush Fire Management Zones

Local Road Sealed

Heavy Rail

Light Rail

Base Data Layers

Agricultural

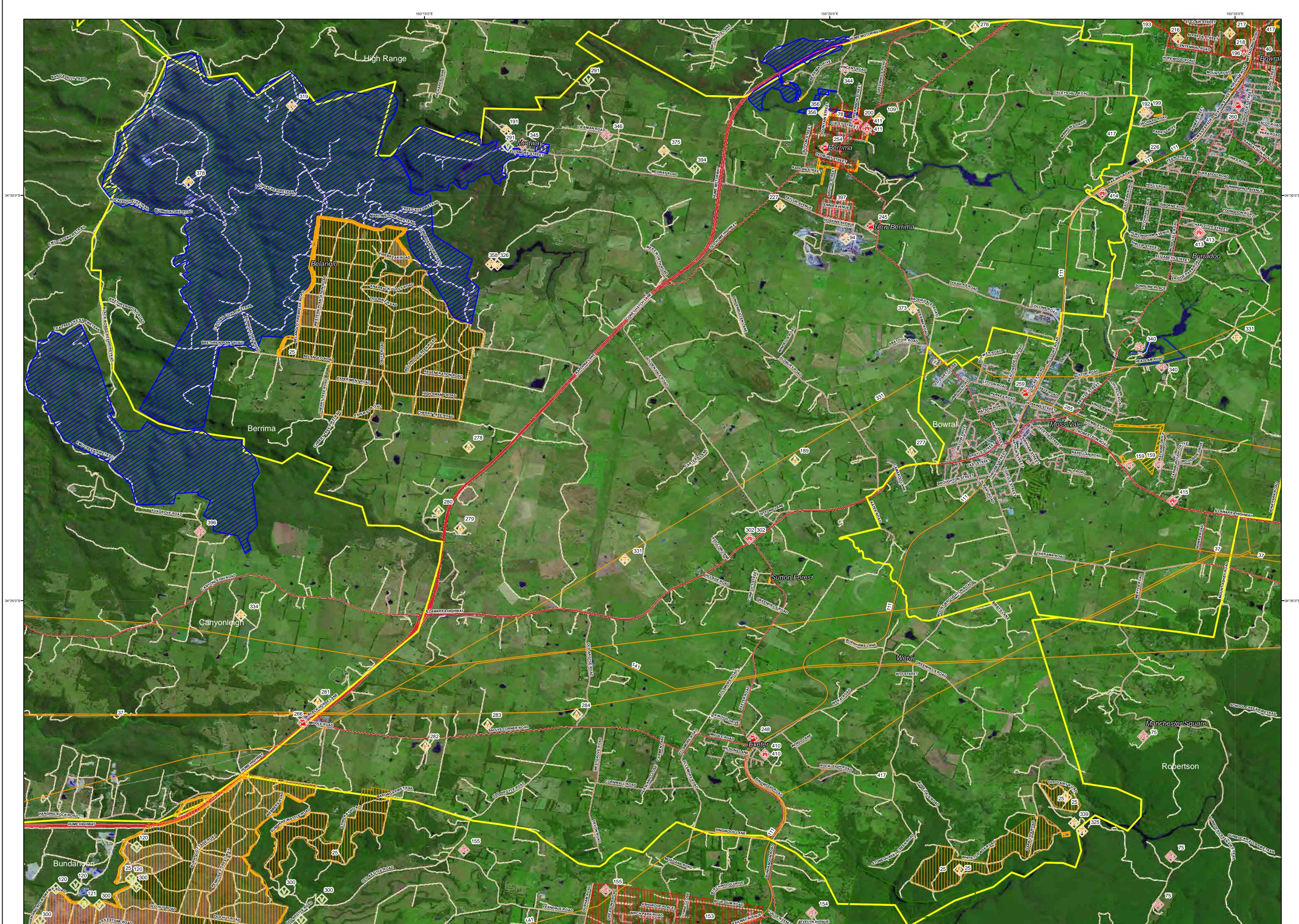
Infrastructure

Economic -Tourism and Recreational

Contour (100m) Contour (10m) Map Display Area

National Park

Heavy Rail Siding *Note – Some base data layers may not be displayed on map



Λ						
Assets	<u> </u>	<u> </u>	I	B	.	
Map Ref	Asset name	Asset type	Subtype	Risk level	Priority	Treatment
25	Moss Vale Management Area Plantation	Economic	Commercial	Extreme	1C	(1)
78	Berrima Village	Human	Residential	Very High	2A	(2)
94	Berrima Coal	Economic	Mines	Very High	2A	T173
111	Southern Railway	Economic	Infrastructure	Very High	2A	T191
141	132KV lines Wingecarribee	Economic	Infrastructure	Very High	2C	T91
189	Agricultural properties - Sutton Forest	Economic	Agricultural	High	ЗА	T216
191	Medway Colliery	Economic	Mines	High	3A	T256
200	Berrima RFB Station	Human	Other	High	ЗА	T215
227	Sewer Treatment Plant - Berrima	Economic	Infrastructure	High	ЗА	T212
245	NSP- New Berrima Sports Ground	Human	Other	High	ЗА	T193
248	NSP- Exeter Park	Human	Other	High	ЗА	T193
254	NSP- Berrima Reserve	Human	Other	High	ЗА	T193
277	Winery - Southern Highlands Wines	Economic	Agricultural	High	ЗА	T216
278	Winery - Cherry Tree Hill	Economic	Agricultural	High	ЗА	T216
279	Winery - Eling Forest Winery	Economic	Agricultural	High	ЗА	T216
280	Winery - Cuttaway Hill Wines	Economic	Agricultural	High	ЗА	T216
282	Winery - Banjos Run	Economic	Agricultural	High	ЗА	T216
283	Winery - Sallys Corner Wines	Economic	Agricultural	High	ЗА	T216
284	Winery - St Maur Wines	Economic	Agricultural	High	ЗА	T216
302	Sutton Forest Public School	Human	Special Fire	High	ЗА	T109
319	Biloela Outdoor Education Group	Economic	Tourist and	High	3D	T177;84
326	Water Pumping Station - Medway	Economic	Infrastructure	High	3D	T212
339	Bundanoon Creek Dam Infrastructure	Economic	Infrastructure	Medium	4	T301
344	Isolated Rural _ Berrima	Human	Residential	Medium	4	(3)
345	Medway Village	Human	Residential	Medium	4	(4)
346	Isolated Rural Medway	Human	Residential	Medium	4	(5)
356	Berrima Scout Camp	Economic	Tourist and	Medium	4	T310
358	Medway Dam Water Supply	Economic	Drinking	Medium	4	T262
373	Berrima Road, Berrima	Economic	Infrastructure	Medium	4	T287
375	Zen Oasis	Economic	Tourist and	Medium	4	T177
378	Bowral Pistol Club	Economic	Tourist and	Medium	4	T316
397	New Berrima	Human	Residential	Low	NA	(6)
410	Exeter Public School	Human	Special Fire	Low	NA	T109
411	Berrima Public School	Human	Special Fire	Low	NA	T109

(1):T84;85;93;94

(2):T125;127;189;73

(3):T127;125;313;314 (4):T125;127;299;315

(5):T127;125;299

(6):T125;127;299;270;328;329

Map 11 of 14

Berrima - Map Display Area

This Bush Fire Risk Management Plan (BFRMP) has been prepared by the Wingecarribee/Wollondilly Bush Fire Management Committee (BFMC) pursuant to section 52 of the *Rural Fires Act 1997*.

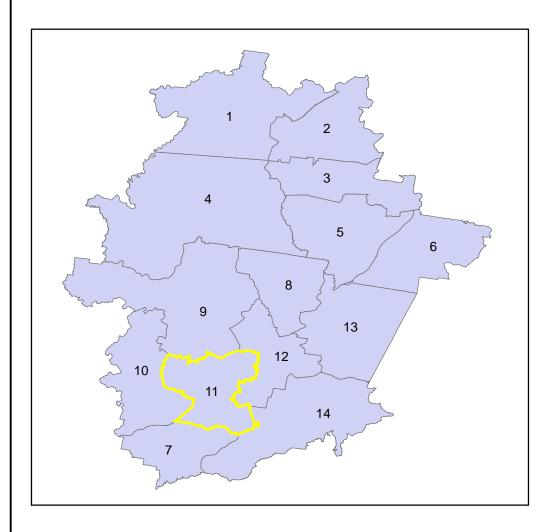
The aim of this BFRMP is to reduce the adverse impact of bush fires on life, property and the environment.

The **objectives** of this BFRMP are to:

- reduce the number of human-induced bush fire ignitions that cause damage to life, property or the environment; manage fuel to reduce the spread and intensity of bush fires while minimising environmental/ecological impacts; reduce the community's vulnerability to bush fires by improving its preparedness;

effectively contain fires with a potential to cause damage to life, property and the

This map forms part of the BFRMP for the Wingecarribee/Wollondilly BFMC, covering the local government area(s) of Wingecarribee and Wollondilly. It should be viewed in conjunction with the accompanying BFRMP document which provides further details on the BFMC area, the assets assessed and the risk assessment process used.



Under the Rural Fires Act 1997 this plan must be reviewed and updated within each successive five year period following the constitution of the BFMC. The Wingecarribee/Wollondilly BFMC will also review this plan as necessary. This may be triggered by a range of circumstances, including but not limited to: - changes to the BFMC area, organisational reponsibilities or legislation;

changes to the bush fire risk in the area; or

- following a major fire event. This BFRMP identifies the assets that are considered by the Wingecarribee/Wollondilly BFMC and community to be at risk from bush fires, assesses the bush fire risk to each

asset and assigns treatments designed to mitigate the risk. Assets in the BFMC area identified as requiring treatments are listed in the assets table. Other assets within the BFMC area that were assessed as not requiring treatments within the life of this plan are listed in the appendix to the BFRMP document. The Map Ref number "NA" denotes non-spatial assets.

Specific treatments assigned to assets in the Wingecarribee/Wollondilly area are listed in the treatments table and linked to the assets which they are designed to protect. Standard BFMC wide treatments (i.e. not linked to a specific asset) which occur on an ongoing basis within the BFMC area are: - reviewing the bush fire prone land map;

ensuring developments in the bush fire prone land comply with Planning for Bush - using the Local Environment Plan/s (LEPs) to control development in areas with a bush fire risk;

 varying the standard bush fire danger period as required; - requiring permits during bush fire danger periods

- prosecution of arsonists/offenders - investigation of bush fire cause;

- normal fire suppression activities;

- assessing and managing compliance with strategic fire-fighting resource allocation management systems; - preparation of a S52 Operations Coordination Plan;

Note on LMZ: All areas not specifically mapped as an APZ, SFAZ or FEZ are considered as LMZ for this risk management plan. For areas identified by an LMZ polygon on the map, please refer to the BFRMP document for the specific land management objectives.

ne	Purpose	Suppression	Zone
sset otection one	To protect human life, property and highly valued public assets and values.	To enable the safe use of Direct Attack supression strategies within the zone. To minimise bush fire impacts on undefended assets.	As per RFS document Standards for Asset Protection Zones.
rategic re dvantage one	To provide strategic areas of fire protection advantage which will reduce the speed and intensity of bush fires, and reduce the potential for spot fire development. To aid containment of wildfires to existing management boudnaries.	To improve the likelihood and safe use of: Parallel Attack suppression strategies within the zone. and/or Indirect Attack (back burning) in high to very high fire weather conditions within the zone. To reduce the likelihood of: Crown fire development within the zone. and/or Spot fire ignition potential from the zone.	Zone width related to suppression objectives and dependant upon: - Topography - Aspect - Spotting propensity - Location of adjacent fire breaks - Mosaic pattern of treatment Assess Overall Fuel Hazard (OFH) once vegetation communities reach minimum fire thresholds within this plan. Management practices should aim to achieve mosaic fuel reduction patterns so that the majority of the SFAZ has an OFH of less than high
anagement one	To meet relevant land management objectives in area where APZs or SFAZs are not appropriate.	As per the land management and fire protection objectives of the responsible land management agency. To reduce the likelihood of spread of fires. To undertake mosaic burning.	As appropriate to achieve land management, e.g. heritage and/or fire protection e.g. broad scale mosaic burning objectives.
re cclusion one	To exclude bush fires.	N/A	Variable dependant on size of fire sensitive area requiring protection.

The Wingecarribee/Wollondilly BFMC makes every effort to ensure the quality of the information available on this map. Before relying on the information on this map, users should carefully evaluate its accuracy, completeness and relevance for their purposes, and should obtain any appropriate professional advice relevant to their particular

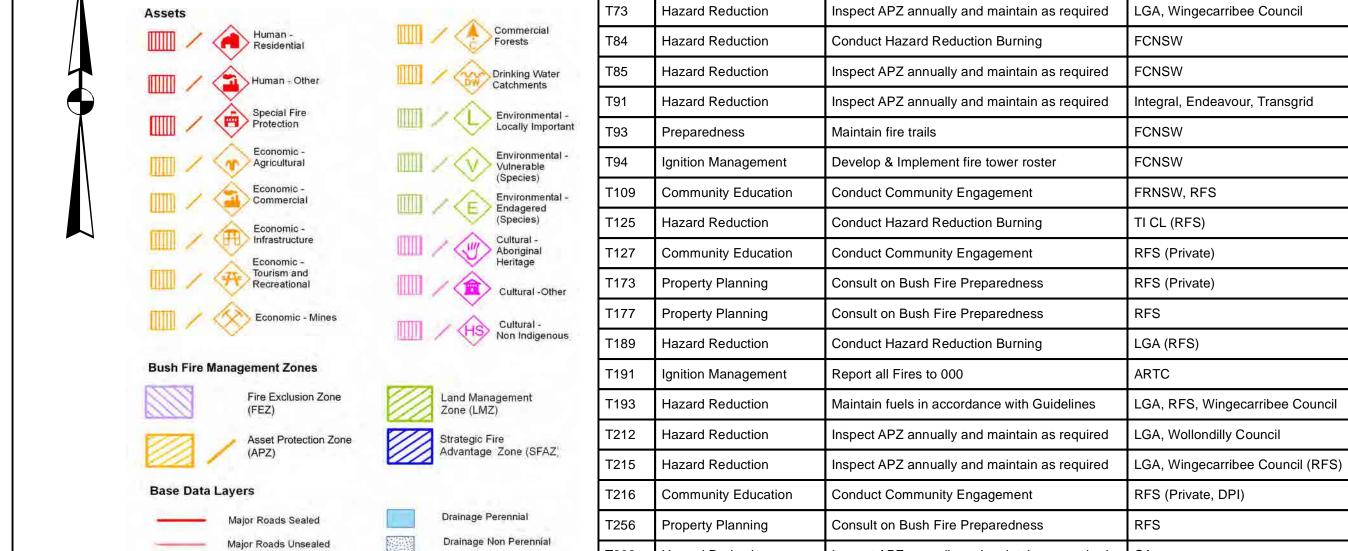
The Wingecarribee/Wollondilly BFMC can not guarantee and assumes no legal liability or responsibility for the accuracy, currency or completeness of the information. Copyright: Wingecarribee/Wollondilly BFMC 2017.

.... of Wingecarribee/Wollondilly

Date created: Wednesday, 26 April 2017

BFRR version 2.1.26.0

Authorized by ..



Hydro-Line Perennial

Map Display Area

Crown Land

National Park

Local Government Area

---- Hydro-Line Non Perennial

Contour (100m)

Contour (10m)

Secondary Road Sealed

Local Road Unsealed

Local Road Unspecified

4WD Track Unspecified

*Note – Some base data layers may not be displayed on map

Local Road Sealed

Heavy Rail

Light Rail

Secondary Road Unsealed

Treatment strategy

Hazard Reduction

Hazard Reduction

T270 Hazard Reduction

T287 Hazard Reduction

T310 Property Planning

T313 Hazard Reduction

T314 Preparedness

T299 Preparedness

Inspect APZ annually and maintain as required CA

Consult on Bush Fire Preparedness

Maintain fire trails

Inspect APZ annually and maintain as required LGA

Inspect APZ annually and maintain as required LGA, Wingecarribee Council

Inspect APZ annually and maintain as required LGA, Wingecarribee Council

LGA, Wingecarribee

Inspect APZ annually and maintain as required LGA, Wingecarribee

	ID	Treatment strategy	Action
council	T315	Preparedness	Maintain fire trails
	T316	Property Planning	Consult on Bush Fire Preparedne
	T328	Preparedness	Maintain fire trails
ransgrid	T329	Hazard Reduction	Conduct hazard reduction burning

Agencies (Support)

LGA, Wingecarribee

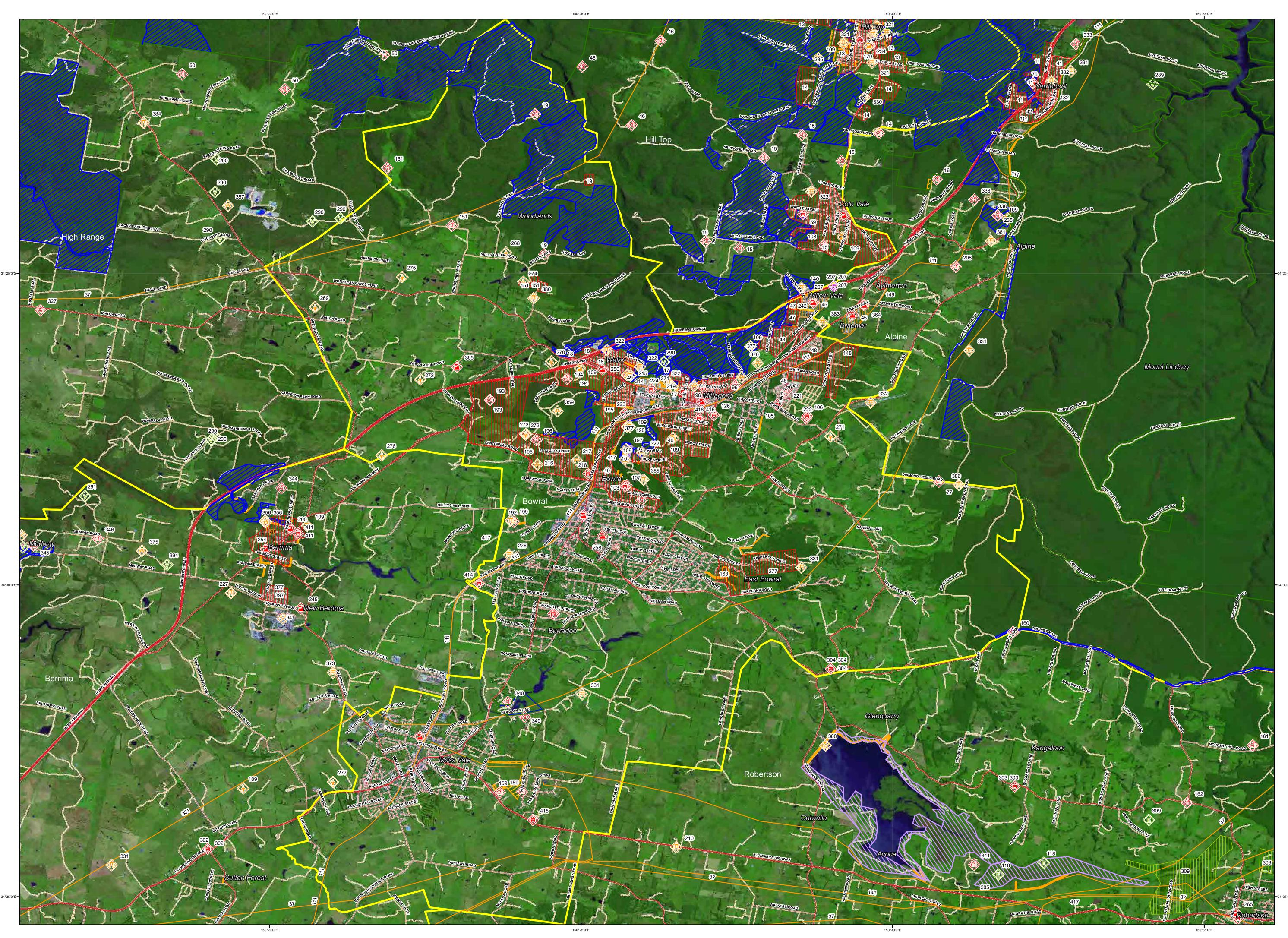
LGA, Wingecarribee

LGA, Wingecarribee

RFS (Private)

Treatments

Agencies (Support)



	Mt Gibraltar Communication Towers	Economic	Infrastructure	Extreme	1B	147;49
17	Sunset Point Drive, Mittagong	Human	Residential	Extreme	1B	(1)
18	Welby/ Boxvale Residential	Human	Residential	Extreme	1B	(2)
19	Crags & Kells Creek - Woodlands	Human	Residential	Extreme	1B	(3)
-						
40	Mt Gibraltar Mittagong - residential	Human	Residential	Very High	2A	(4)
47	Rural residential- Braemar	Human	Residential	Very High	2A	(5)
48	Willow Vale/Balaclava Residential	Human	Residential	Very High	2A	(6)
49	Mittagong Commercial Complex	Economic	Commercial	Very High	2A	(7)
77	Diamond Fields Rd Mittagong Isolated	Human	Residential	Very High	2A	(8)
96	Leopold St, Mittagong	Human	Residential	Very High	2A	(9)
102	Mittagong Caravan Park	Human	Special Fire	Very High	2A	T185
103	Gib Preschool	Human	Special Fire	Very High	2A	T109
105	Tangara School	Human	Special Fire	Very High	2A	T109
106	Highlands School	Human	Special Fire	Very High	2A	T109
107	Mt Gibraltar Pre School	Human	Special Fire	Very High	2A	T109
109	Water Reservoirs	Economic	Commercial	Very High	2A	T190
111	Southern Railway	Economic	Infrastructure	Very High	2A	T191
126	Frensham School	Human	Special Fire	Very High	2A	T109
148	Rural Properties- Balaclava	Human	Residential	High	3A	T46;73;43
	·			_		
151	Kells Ck Rd, Woodlands Rural	Human	Residential	High	3A	(10)
159	Throsby Park HS Residential	Human	Residential	High	ЗА	T106
163	Mansfield Reserve Residential	Human	Residential	High	3A	T258
192	Oxley Hill, Bowral	Human	Residential	High	ЗА	T99;271
193	Gibbergunyah Reserve West	Human	Residential	High	ЗА	T259;80;4
194	Gibbergunyah Reserve North	Human	Residential	High	ЗА	T259;80;4
195	,				3A	
	Gibbergunyah Reserve East Residential	Human	Residential	High		T259;80;4
196	Gibbergunyah Reserve South	Human	Residential	High	3A	T259;80;4
197	Mt Gibraltar Lookout	Economic	Tourist and	High	ЗА	T260
198	Mt Gibraltar Water Assets	Economic	Infrastructure	High	3A	T47;49
199	Oxley Hill Communication Tower	Economic	Infrastructure	High	ЗА	T264
213	Mittagong Swimming Pool & Rec Centre	Economic	Tourist and	High	ЗА	T265
214	Welby Garden Centre	Economic	Commercial	High	ЗА	T151
216					3A	T266
	Peppers Craigieburn	Economic	Tourist and	High		
217	Bowral Golf Course	Economic	Tourist and	High	3A	T266
218	Kazcare School Facility	Human	Special Fire	High	ЗА	T109
219	Mittagong Public School	Human	Special Fire	High	3A	T109
220	St Michaels School	Human	Special Fire	High	ЗА	T109
221	Renwick Estate	Human	Residential	High	3A	T151
222	Tangara/ Highlands School	Human	Special Fire	High	3A	T109
223	Gib Gate	Human	Special Fire	High	3A	T109
				-		
224	Gibbergunyah Pre School	Human	Special Fire	High	3A	T109
246	NSP- Winfred Park	Human	Other	High	ЗА	T193
250	NSP- Welby Hall	Human	Other	High	3A	T193
	·					
258	NSP- Loseby Pk, Bowral	Human	Other	High	3A	T193
259	NSP- Lackey Oval Moss Vale	Human	Other	High	3A	T193
260	NSP- Bowral CBD	Human	Other	High	3A	T193
268	Winery - Tertini Wines	Economic	Agricultural	High	3A	T216
269	Winery - Joadja Vineyards	Economic	-		1 ~ 4	
			Agricultural	High	3A	T216
270	Winery - Artemis Wines	Economic	Agricultural Agricultural	High	3A 3A	T216 T216
270			Agricultural	High	3A	T216
270 271	Winery - Marist Wines	Economic	Agricultural Agricultural	High High	3A 3A	T216 T216
270			Agricultural	High	3A	T216
270 271	Winery - Marist Wines	Economic	Agricultural Agricultural	High High	3A 3A	T216 T216
270 271 272	Winery - Marist Wines Winery - Centennial Vineyards Winery - Meadowcroft Wines	Economic Economic	Agricultural Agricultural Agricultural	High High High	3A 3A 3A	T216 T216 T216
270 271 272 273 274	Winery - Marist Wines Winery - Centennial Vineyards Winery - Meadowcroft Wines Winery - Bou-Saada	Economic Economic Economic Economic	Agricultural Agricultural Agricultural Agricultural Agricultural	High High High High	3A 3A 3A 3A 3A	T216 T216 T216 T216 T216 T216
270 271 272 273	Winery - Marist Wines Winery - Centennial Vineyards Winery - Meadowcroft Wines	Economic Economic Economic	Agricultural Agricultural Agricultural Agricultural	High High High	3A 3A 3A 3A	T216 T216 T216 T216
270 271 272 273 274	Winery - Marist Wines Winery - Centennial Vineyards Winery - Meadowcroft Wines Winery - Bou-Saada	Economic Economic Economic Economic	Agricultural Agricultural Agricultural Agricultural Agricultural	High High High High	3A 3A 3A 3A 3A	T216 T216 T216 T216 T216 T216
270 271 272 273 274 275	Winery - Marist Wines Winery - Centennial Vineyards Winery - Meadowcroft Wines Winery - Bou-Saada Winery - McVitty Grove	Economic Economic Economic Economic Economic	Agricultural Agricultural Agricultural Agricultural Agricultural Agricultural	High High High High High	3A 3A 3A 3A 3A	T216 T216 T216 T216 T216 T216 T216
270 271 272 273 274 275 276 304	Winery - Marist Wines Winery - Centennial Vineyards Winery - Meadowcroft Wines Winery - Bou-Saada Winery - McVitty Grove Winery - Bendooley Estate Glenquarry Public School	Economic Economic Economic Economic Economic Economic Human	Agricultural Agricultural Agricultural Agricultural Agricultural Agricultural Agricultural Agricultural Agricultural	High High High High High High High High	3A 3A 3A 3A 3A 3A 3A	T216 T216 T216 T216 T216 T216 T216 T216
270 271 272 273 274 275 276 304 322	Winery - Marist Wines Winery - Centennial Vineyards Winery - Meadowcroft Wines Winery - Bou-Saada Winery - McVitty Grove Winery - Bendooley Estate Glenquarry Public School Sewer Pump Stations - Mittagong	Economic Economic Economic Economic Economic Human Economic	Agricultural Agricultural Agricultural Agricultural Agricultural Agricultural Agricultural Agricultural Agricultural Infrastructure	High High High High High High High High	3A 3A 3A 3A 3A 3A 3A 3A	T216 T216 T216 T216 T216 T216 T216 T216
270 271 272 273 274 275 276 304	Winery - Marist Wines Winery - Centennial Vineyards Winery - Meadowcroft Wines Winery - Bou-Saada Winery - McVitty Grove Winery - Bendooley Estate Glenquarry Public School	Economic Economic Economic Economic Economic Economic Human	Agricultural Agricultural Agricultural Agricultural Agricultural Agricultural Agricultural Agricultural Agricultural	High High High High High High High High	3A 3A 3A 3A 3A 3A 3A	T216 T216 T216 T216 T216 T216 T216 T216
270 271 272 273 274 275 276 304 322	Winery - Marist Wines Winery - Centennial Vineyards Winery - Meadowcroft Wines Winery - Bou-Saada Winery - McVitty Grove Winery - Bendooley Estate Glenquarry Public School Sewer Pump Stations - Mittagong	Economic Economic Economic Economic Economic Human Economic	Agricultural Agricultural Agricultural Agricultural Agricultural Agricultural Agricultural Agricultural Agricultural Infrastructure	High High High High High High High High	3A 3A 3A 3A 3A 3A 3A 3A	T216 T216 T216 T216 T216 T216 T216 T216
270 271 272 273 274 275 276 304 322 340 359	Winery - Marist Wines Winery - Centennial Vineyards Winery - Meadowcroft Wines Winery - Bou-Saada Winery - McVitty Grove Winery - Bendooley Estate Glenquarry Public School Sewer Pump Stations - Mittagong Cecil Hoskins NR Burradoo - residential Gibbergunyah Recreation	Economic Economic Economic Economic Economic Economic Human Economic Human	Agricultural Agricultural Agricultural Agricultural Agricultural Agricultural Agricultural Agricultural Expecial Fire Infrastructure Residential Tourist and	High High High High High High High High	3A 3A 3A 3A 3A 3A 3A 4 4	T216 T216 T216 T216 T216 T216 T216 T216
270 271 272 273 274 275 276 304 322 340 359 365	Winery - Marist Wines Winery - Centennial Vineyards Winery - Meadowcroft Wines Winery - Bou-Saada Winery - McVitty Grove Winery - Bendooley Estate Glenquarry Public School Sewer Pump Stations - Mittagong Cecil Hoskins NR Burradoo - residential Gibbergunyah Recreation Woodlands RFB Station	Economic Economic Economic Economic Economic Economic Human Economic Human Economic	Agricultural Agricultural Agricultural Agricultural Agricultural Agricultural Agricultural Agricultural Fire Infrastructure Residential Tourist and Other	High High High High High High High High	3A 3A 3A 3A 3A 3A 3A 4 4 4	T216 T216 T216 T216 T216 T216 T216 T216
270 271 272 273 274 275 276 304 322 340 359	Winery - Marist Wines Winery - Centennial Vineyards Winery - Meadowcroft Wines Winery - Bou-Saada Winery - McVitty Grove Winery - Bendooley Estate Glenquarry Public School Sewer Pump Stations - Mittagong Cecil Hoskins NR Burradoo - residential Gibbergunyah Recreation	Economic Economic Economic Economic Economic Economic Human Economic Human	Agricultural Agricultural Agricultural Agricultural Agricultural Agricultural Agricultural Agricultural Expecial Fire Infrastructure Residential Tourist and	High High High High High High High High	3A 3A 3A 3A 3A 3A 3A 4 4	T216 T216 T216 T216 T216 T216 T216 T216
270 271 272 273 274 275 276 304 322 340 359 365	Winery - Marist Wines Winery - Centennial Vineyards Winery - Meadowcroft Wines Winery - Bou-Saada Winery - McVitty Grove Winery - Bendooley Estate Glenquarry Public School Sewer Pump Stations - Mittagong Cecil Hoskins NR Burradoo - residential Gibbergunyah Recreation Woodlands RFB Station	Economic Economic Economic Economic Economic Economic Human Economic Human Economic	Agricultural Agricultural Agricultural Agricultural Agricultural Agricultural Agricultural Agricultural Fire Infrastructure Residential Tourist and Other	High High High High High High High High	3A 3A 3A 3A 3A 3A 3A 4 4 4	T216 T216 T216 T216 T216 T216 T216 T216
270 271 272 273 274 275 276 304 322 340 359 365 370 371	Winery - Marist Wines Winery - Centennial Vineyards Winery - Meadowcroft Wines Winery - Bou-Saada Winery - McVitty Grove Winery - Bendooley Estate Glenquarry Public School Sewer Pump Stations - Mittagong Cecil Hoskins NR Burradoo - residential Gibbergunyah Recreation Woodlands RFB Station Mittagong Golf Club Irons Mine Oval	Economic Economic Economic Economic Economic Economic Human Economic Human Economic Human Economic Economic	Agricultural Agricultural Agricultural Agricultural Agricultural Agricultural Agricultural Agricultural Special Fire Infrastructure Residential Tourist and Other Tourist and Tourist and	High High High High High High High High	3A 3A 3A 3A 3A 3A 3A 4 4 4 4	T216 T216 T216 T216 T216 T216 T216 T216
270 271 272 273 274 275 276 304 322 340 359 365 370 371 372	Winery - Marist Wines Winery - Centennial Vineyards Winery - Meadowcroft Wines Winery - Bou-Saada Winery - McVitty Grove Winery - Bendooley Estate Glenquarry Public School Sewer Pump Stations - Mittagong Cecil Hoskins NR Burradoo - residential Gibbergunyah Recreation Woodlands RFB Station Mittagong Golf Club Irons Mine Oval Lake Alexandra Picnic area	Economic Economic Economic Economic Economic Economic Human Economic Human Economic Human Economic Economic Economic	Agricultural Agricultural Agricultural Agricultural Agricultural Agricultural Agricultural Agricultural Special Fire Infrastructure Residential Tourist and Other Tourist and Tourist and Tourist and	High High High High High High High High	3A 3A 3A 3A 3A 3A 3A 4 4 4 4 4	T216 T216 T216 T216 T216 T216 T216 T216
270 271 272 273 274 275 276 304 322 340 359 365 370 371	Winery - Marist Wines Winery - Centennial Vineyards Winery - Meadowcroft Wines Winery - Bou-Saada Winery - McVitty Grove Winery - Bendooley Estate Glenquarry Public School Sewer Pump Stations - Mittagong Cecil Hoskins NR Burradoo - residential Gibbergunyah Recreation Woodlands RFB Station Mittagong Golf Club Irons Mine Oval	Economic Economic Economic Economic Economic Economic Human Economic Human Economic Human Economic Economic	Agricultural Agricultural Agricultural Agricultural Agricultural Agricultural Agricultural Agricultural Special Fire Infrastructure Residential Tourist and Other Tourist and Tourist and	High High High High High High High High	3A 3A 3A 3A 3A 3A 3A 4 4 4 4	T216 T216 T216 T216 T216 T216 T216 T216
270 271 272 273 274 275 276 304 322 340 359 365 370 371 372	Winery - Marist Wines Winery - Centennial Vineyards Winery - Meadowcroft Wines Winery - Bou-Saada Winery - McVitty Grove Winery - Bendooley Estate Glenquarry Public School Sewer Pump Stations - Mittagong Cecil Hoskins NR Burradoo - residential Gibbergunyah Recreation Woodlands RFB Station Mittagong Golf Club Irons Mine Oval Lake Alexandra Picnic area	Economic Economic Economic Economic Economic Economic Human Economic Human Economic Human Economic Economic Economic	Agricultural Agricultural Agricultural Agricultural Agricultural Agricultural Agricultural Agricultural Special Fire Infrastructure Residential Tourist and Other Tourist and Tourist and Tourist and	High High High High High High High High	3A 3A 3A 3A 3A 3A 3A 4 4 4 4 4	T216 T216 T216 T216 T216 T216 T216 T216
270 271 272 273 274 275 276 304 322 340 359 365 370 371 372 374 380	Winery - Marist Wines Winery - Centennial Vineyards Winery - Meadowcroft Wines Winery - Bou-Saada Winery - McVitty Grove Winery - Bendooley Estate Glenquarry Public School Sewer Pump Stations - Mittagong Cecil Hoskins NR Burradoo - residential Gibbergunyah Recreation Woodlands RFB Station Mittagong Golf Club Irons Mine Oval Lake Alexandra Picnic area Bowral North Kells Creek Road, Woodlands	Economic Economic Economic Economic Economic Economic Human Economic Human Economic Human Economic Human Economic Human Economic Human Economic Economic	Agricultural Agricultural Agricultural Agricultural Agricultural Agricultural Agricultural Agricultural Agricultural Special Fire Infrastructure Residential Tourist and Other Tourist and Tourist and Tourist and Residential Infrastructure	High High High High High High High High	3A 3A 3A 3A 3A 3A 3A 4 4 4 4 4 4	T216 T216 T216 T216 T216 T216 T216 T216
270 271 272 273 274 275 276 304 322 340 359 365 370 371 372 374 380 386	Winery - Marist Wines Winery - Centennial Vineyards Winery - Meadowcroft Wines Winery - Bou-Saada Winery - McVitty Grove Winery - Bendooley Estate Glenquarry Public School Sewer Pump Stations - Mittagong Cecil Hoskins NR Burradoo - residential Gibbergunyah Recreation Woodlands RFB Station Mittagong Golf Club Irons Mine Oval Lake Alexandra Picnic area Bowral North Kells Creek Road, Woodlands Diamond Fields Road, Mittagong	Economic Economic Economic Economic Economic Economic Human Economic Human Economic Human Economic Human Economic Economic Economic Economic Economic	Agricultural Agricultural Agricultural Agricultural Agricultural Agricultural Agricultural Agricultural Special Fire Infrastructure Residential Tourist and Other Tourist and Tourist and Tourist and Residential Infrastructure	High High High High High High High High	3A 3A 3A 3A 3A 3A 3A 4 4 4 4 4 4 4	T216 T216 T216 T216 T216 T216 T216 T216
270 271 272 273 274 275 276 304 322 340 359 365 370 371 372 374 380	Winery - Marist Wines Winery - Centennial Vineyards Winery - Meadowcroft Wines Winery - Bou-Saada Winery - McVitty Grove Winery - Bendooley Estate Glenquarry Public School Sewer Pump Stations - Mittagong Cecil Hoskins NR Burradoo - residential Gibbergunyah Recreation Woodlands RFB Station Mittagong Golf Club Irons Mine Oval Lake Alexandra Picnic area Bowral North Kells Creek Road, Woodlands	Economic Economic Economic Economic Economic Economic Human Economic Human Economic Human Economic Human Economic Human Economic Human Economic Economic	Agricultural Agricultural Agricultural Agricultural Agricultural Agricultural Agricultural Agricultural Agricultural Special Fire Infrastructure Residential Tourist and Other Tourist and Tourist and Tourist and Residential Infrastructure	High High High High High High High High	3A 3A 3A 3A 3A 3A 3A 4 4 4 4 4 4	T216 T216 T216 T216 T216 T216 T216 T216
270 271 272 273 274 275 276 304 322 340 359 365 370 371 372 374 380 386	Winery - Marist Wines Winery - Centennial Vineyards Winery - Meadowcroft Wines Winery - Bou-Saada Winery - McVitty Grove Winery - Bendooley Estate Glenquarry Public School Sewer Pump Stations - Mittagong Cecil Hoskins NR Burradoo - residential Gibbergunyah Recreation Woodlands RFB Station Mittagong Golf Club Irons Mine Oval Lake Alexandra Picnic area Bowral North Kells Creek Road, Woodlands Diamond Fields Road, Mittagong	Economic Economic Economic Economic Economic Economic Human Economic Human Economic Human Economic Human Economic Economic Economic Economic Economic	Agricultural Agricultural Agricultural Agricultural Agricultural Agricultural Agricultural Agricultural Special Fire Infrastructure Residential Tourist and Other Tourist and Tourist and Tourist and Residential Infrastructure	High High High High High High High High	3A 3A 3A 3A 3A 3A 3A 4 4 4 4 4 4 4	T216 T216 T216 T216 T216 T216 T216 T216
270 271 272 273 274 275 276 304 322 340 359 365 370 371 372 374 380 386 413	Winery - Marist Wines Winery - Centennial Vineyards Winery - Meadowcroft Wines Winery - Bou-Saada Winery - McVitty Grove Winery - Bendooley Estate Glenquarry Public School Sewer Pump Stations - Mittagong Cecil Hoskins NR Burradoo - residential Gibbergunyah Recreation Woodlands RFB Station Mittagong Golf Club Irons Mine Oval Lake Alexandra Picnic area Bowral North Kells Creek Road, Woodlands Diamond Fields Road, Mittagong Chevalier College	Economic Economic Economic Economic Economic Economic Human Economic Human Economic Human Economic Human Economic Human Economic Human Economic Economic Human	Agricultural Agricultural Agricultural Agricultural Agricultural Agricultural Agricultural Agricultural Special Fire Infrastructure Residential Tourist and Other Tourist and Tourist and Tourist and Residential Infrastructure Infrastructure Special Fire Special Fire	High High High High High High High High	3A 3A 3A 3A 3A 3A 3A 3A 4 4 4 4 4 4 4 A A A A	T216 T216 T216 T216 T216 T216 T216 T216
270 271 272 273 274 275 276 304 322 340 359 365 370 371 372 374 380 386 413 414	Winery - Marist Wines Winery - Centennial Vineyards Winery - Meadowcroft Wines Winery - Bou-Saada Winery - McVitty Grove Winery - Bendooley Estate Glenquarry Public School Sewer Pump Stations - Mittagong Cecil Hoskins NR Burradoo - residential Gibbergunyah Recreation Woodlands RFB Station Mittagong Golf Club Irons Mine Oval Lake Alexandra Picnic area Bowral North Kells Creek Road, Woodlands Diamond Fields Road, Mittagong Chevalier College Oxley College	Economic Economic Economic Economic Economic Economic Human Economic Human Economic Human Economic Human Economic Human Economic Human Human Economic Human	Agricultural Agricultural Agricultural Agricultural Agricultural Agricultural Agricultural Agricultural Special Fire Infrastructure Residential Tourist and Other Tourist and Tourist and Tourist and Residential Infrastructure Infrastructure	High High High High High High High High	3A 3A 3A 3A 3A 3A 3A 4 4 4 4 4 4 4 4 A 4 A	T216 T216 T216 T216 T216 T216 T216 T216

Mt Gibraltar Communication Towers

(3):T43;44;80;45

(4):T137;47;99;49

(5):T74;46;45;43

(6):T74;45;46;73

(7):T151;152;73;179;80

(8):T139;149;107;108

(9):T176;75;73;174;175;74 (10):T176;220;221;167;80

(11):T80;179;79;180

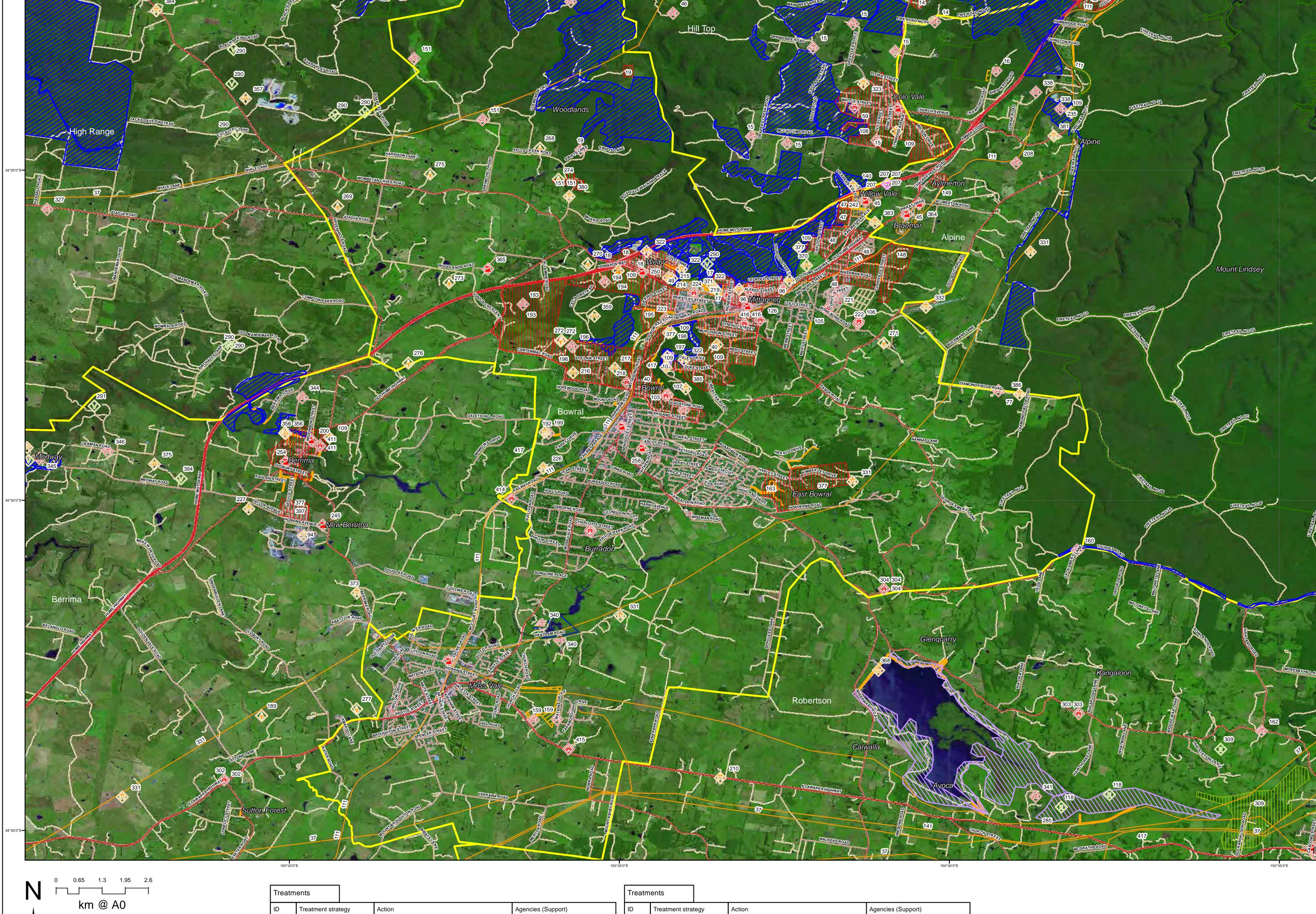
The Wingecarribee/Wollondilly BFMC makes every effort to ensure the quality of the information available on this map. Before relying on the information on this map, users should carefully evaluate its accuracy, completeness and relevance for their purposes, and should obtain any appropriate professional advice relevant to their particular

sensitive area

requiring protection.

Copyright: Wingecarribee/Wollondilly BFMC 2017.

Authorized by of Wingecarribee/Wollondilly Date created: Wednesday, 26 April 2017



T185 Community Education

T191 Ignition Management

Hazard Reduction

Community Education

T190 Hazard Reduction

T215 Hazard Reduction

T220 Hazard Reduction

T258 Hazard Reduction

T259 Hazard Reduction

T264 Hazard Reduction

T265 Hazard Reduction

T266 Community Education

T271 Hazard Reduction

T287 Hazard Reduction

T311 Community Education

T312 Hazard Reduction

Community Education

Community Education

T260 Ignition Management

T216 Community Education

Conduct Community Engagement

Conduct Community Engagement

Conduct Hazard Reduction Burning

Conduct Community Engagement

Conduct Hazard Reduction burning

Lock gates and perform regular patrols

Conduct Community Engagement

Conduct Community Engagement

Conduct Community Engagement

Conduct Community Engagement

Inspect SFAZ & maintain as required

Inspect APZ annually and maintain as required

Inspect APZ annually and maintain as required

Maintain fuels in accordance with Guidelines

Report all Fires to 000

Inspect APZ annually and maintain as required LGA

Inspect APZ annually and maintain as required LGA, Wollondilly Council

Inspect APZ annually and maintain as required LGA, Wingecarribee Council (RFS)

Inspect APZ annually and maintain as required LGA, Wingecarribee Council

Inspect APZ annually and maintain as required LGA, Wingecarribee Council

Inspect APZ annually and maintain as required LGA, Wingecarribee

LGA, RFS, Wingecarribee Council

RFS (Private, DPI)

LGA, Wingecarribee Council

LGA, Wingecarribee Council

FRNSW (Private, RFS)

FRNSW (LGA)

FRNSW (LGA)

FRNSW (Private)

OEH

LGA, Wingecarribee Council (RFS)

Private (RFS)

RFS (Private)

RFS (Private, RFS)

RFS (OEH, Private)

LGA, Wingecarribee Council

TI CL (FRNSW, Private, RFS)

LGA, Wingecarribee Council

FRNSW (LGA, Private)

FRNSW (Private, RFS)

FRNSW (Private)

Private (RFS)

RFS (TI CL, LGA)

FRNSW (LGA)

FRNSW (LGA)

Private (RFS)

RFS (Private)

FRNSW, RFS

OEH (RFS)

RFS (Private)

RFS (OEH, Private)

Inspect APZ annually and maintain as required LGA, Wingecarribee Council

Inspect APZ annually and maintain as required LGA, Wingecarribee Council

Inspect APZ annually and maintain as required LGA, Wingecarribee Council

Hazard Reduction

Hazard Reduction

Environmental -Locally Important

Endagered (Species)

Cultural -Aboriginal Heritage

Vulnerable (Species)

Cultural -Other

Cultural -Non Indigenous

Land Management Zone (LMZ)

Strategic Fire Advantage Zone (SFAZ)

Drainage Perennial

Drainage Non Perennial

Hydro-Line Perennial

Map Display Area

Crown Land

State Forests

National Park

Local Government Area

---- Hydro-Line Non Perennial

Contour (100m)

Contour (10m)

Special Fire Protection

Agricultural

Commercial

Infrastructure

Economic -Tourism and

Recreational

Economic - Mines

Bush Fire Management Zones

Major Roads Sealed

Major Roads Unsealed

Local Road Sealed

Heavy Rail

Light Rail

Heavy Rail Siding

Secondary Road Sealed

Local Road Unspecified

Secondary Road Unsealed

Local Road Unsealed

4WD Track Unspecified

*Note – Some base data layers may not be displayed on map

Base Data Layers

Community Education

Hazard Reduction

Hazard Reduction

Hazard Reduction

Hazard Reduction

Preparedness

Preparedness

T99 Community Education

T106 Community Education

T108 Community Education

T109 Community Education

Preparedness

Hazard Reduction

Preparedness

152 Hazard Reduction

T167 Hazard Reduction

T176 Preparedness

T179 Hazard Reduction

T180 Hazard Reduction

Hazard Reduction

75 Community Education

Community Education

Hazard Reduction

Community Education

Conduct Hazard Reduction Burning

Conduct Community Engagement

Conduct Hazard Reduction Burning

Conduct Hazard Reduction Burning

Conduct Hazard Reduction Burning

Conduct Community Engagement

Conduct Community Engagement

Conduct Hazard Reduction Burning

Conduct Community Engagement

Conduct Community Engagement

Conduct Hazard Reduction Burning

Conduct Community Engagement

Conduct Hazard Reduction Burning

Conduct Hazard Reduction Burning

Conduct Hazard Reduction Burning

Conduct Hazard Reduction Burning

Conduct Community Engagement

Conduct Community Engagement

Maintain fire trails

Bowral - Map Display Area

Map 12 of 14

This Bush Fire Risk Management Plan (BFRMP) has been prepared by the Wingecarribee/Wollondilly Bush Fire Management Committee (BFMC) pursuant to section 52 of the Rural Fires Act 1997.

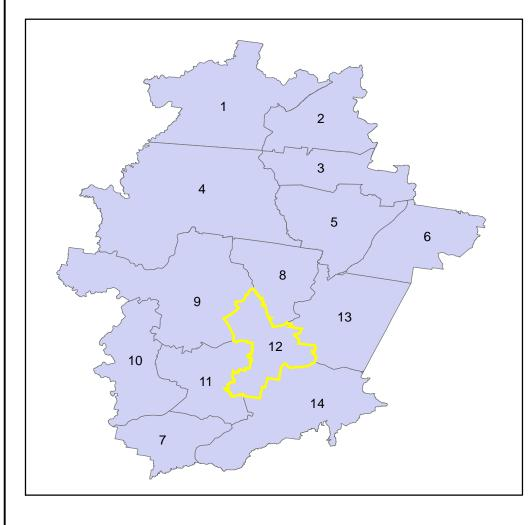
The aim of this BFRMP is to reduce the adverse impact of bush fires on life, property and the environment.

The **objectives** of this BFRMP are to:

reduce the number of human-induced bush fire ignitions that cause damage to life, property or the environment; manage fuel to reduce the spread and intensity of bush fires while minimising environmental/ecological impacts; reduce the community's vulnerability to bush fires by improving its preparedness;

effectively contain fires with a potential to cause damage to life, property and the

This map forms part of the BFRMP for the Wingecarribee/Wollondilly BFMC, covering the local government area(s) of Wingecarribee and Wollondilly. It should be viewed in conjunction with the accompanying BFRMP document which provides further details on the BFMC area, the assets assessed and the risk assessment process used.



Under the Rural Fires Act 1997 this plan must be reviewed and updated within each successive five year period following the constitution of the BFMC. The Wingecarribee/Wollondilly BFMC will also review this plan as necessary. This may be triggered by a range of circumstances, including but not limited to: changes to the BFMC area, organisational reponsibilities or legislation; changes to the bush fire risk in the area; or following a major fire event.

This BFRMP identifies the assets that are considered by the Wingecarribee/Wollondilly BFMC and community to be at risk from bush fires, assesses the bush fire risk to each asset and assigns treatments designed to mitigate the risk. Assets in the BFMC area identified as requiring treatments are listed in the assets table. Other assets within the BFMC area that were assessed as not requiring treatments within the life of this plan are listed in the appendix to the BFRMP document. The Map Ref number "NA" denotes non-spatial assets.

Specific treatments assigned to assets in the Wingecarribee/Wollondilly area are listed in the treatments table and linked to the assets which they are designed to protect. Standard BFMC wide treatments (i.e. not linked to a specific asset) which occur on an ongoing basis within the BFMC area are: - reviewing the bush fire prone land map;

ensuring developments in the bush fire prone land comply with Planning for Bush - using the Local Environment Plan/s (LEPs) to control development in areas with a bush fire risk;

- varying the standard bush fire danger period as required; - requiring permits during bush fire danger periods - prosecution of arsonists/offenders

- investigation of bush fire cause; normal fire suppression activities;

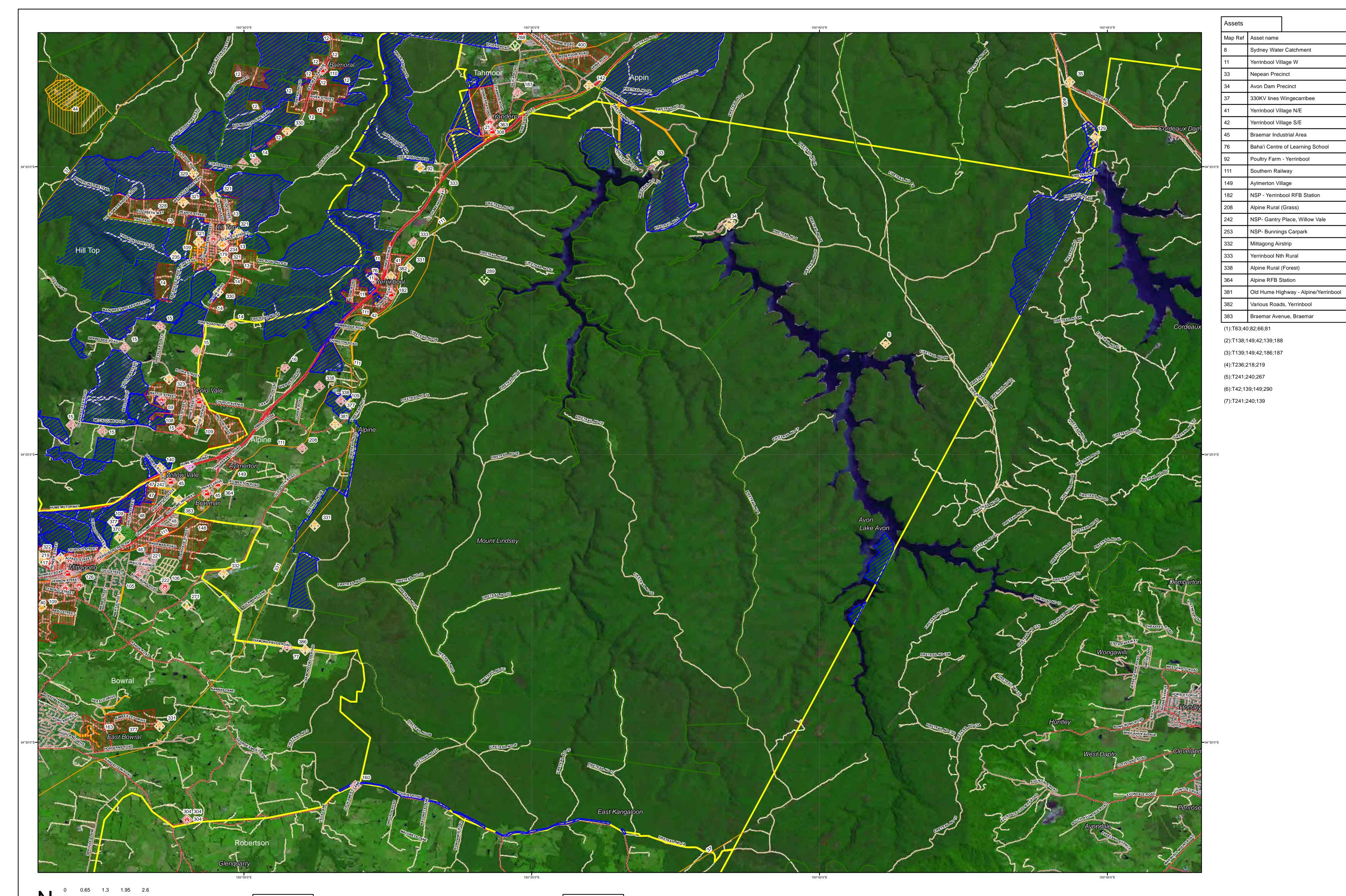
assessing and managing compliance with strategic fire-fighting resource allocation management systems; - preparation of a S52 Operations Coordination Plan;

Note on LMZ: All areas not specifically mapped as an APZ, SFAZ or FEZ are considered as LMZ for this risk management plan. For areas identified by an LMZ polygon on the map, please refer to the BFRMP document for the specific land management objectives.

ne	Purpose	Suppression	Zone
sset otection one	To protect human life, property and highly valued public assets and values.	To enable the safe use of Direct Attack supression strategies within the zone. To minimise bush fire impacts on undefended assets.	As per RFS document Standards for Asset Protection Zones.
rategic re Ivantage ine	To provide strategic areas of fire protection advantage which will reduce the speed and intensity of bush fires, and reduce the potential for spot fire development. To aid containment of wildfires to existing management boudnaries.	To improve the likelihood and safe use of: Parallel Attack suppression strategies within the zone. and/or Indirect Attack (back burning) in high to very high fire weather conditions within the zone. To reduce the likelihood of: Crown fire development within the zone. and/or Spot fire ignition potential from the zone.	Zone width related to suppression objectives and dependant upon: - Topography - Aspect - Spotting propensity - Location of adjacent fire breaks - Mosaic pattern of treatment Assess Overall Fuel Hazard (OFH) once vegetation communities reach minimum fire thresholds within this plan. Management practices should aim to achieve mosaic fuel reduction patterns so that the majority of the SFAZ has an OFH of less than high
nd anagement one	To meet relevant land management objectives in area where APZs or SFAZs are not appropriate.	As per the land management and fire protection objectives of the responsible land management agency. To reduce the likelihood of spread of fires. To undertake mosaic burning.	As appropriate to achieve land management, e.g. heritage and/or fire protection e.g. broad scale mosaic burning objectives.
re clusion	To exclude bush fires.	N/A	Variable dependant on size of fire

The Wingecarribee/Wollondilly BFMC can not guarantee and assumes no legal liability or responsibility for the accuracy, currency or completeness of the information.

BFRR version 2.1.26.0



A.	Т3	Ignition Management	Lock gates and perform regular patrols	CA (OEH)
Commercial Forests	T4	Ignition Management	Develop & Implement fire tower roster	CA (RFS)
Drinking Water	T14	Preparedness	Maintain fire trails	CA (OEH)
Catchments Environmental -	T34	Preparedness	Maintain fire trails	OEH (CA)
Locally Important	T40	Community Education	Conduct Community Engagement	RFS
Environmental - Vulnerable	T42	Community Education	Conduct Community Engagement	RFS (LGA, OEH)
(Species) Environmental -	T52	Hazard Reduction	Conduct Hazard Reduction Burning	TI CL (OEH, RFS)
Endagered (Species)	T63	Hazard Reduction	Conduct Hazard Reduction Burning	OEH (RFS)
Cultural - Aboriginal Heritage	T66	Property Planning	Develop Community Protection Plan	RFS
Cultural -Other	T75	Hazard Reduction	Conduct Hazard Reduction Burning	LGA, Wingecarribee Council
Cultural -	T81	Preparedness	Prepare evacuation plan	Police, Wingecarribee LEMC (RFS
Non Indigenous	T82	Hazard Reduction	Conduct Hazard Reduction Burning	LGA, Wingecarribee LGA (RFS)
	T91	Hazard Reduction	Inspect APZ annually and maintain as required	Integral, Endeavour, Transgrid
Land Management Zone (LMZ)	T97	Hazard Reduction	Inspect APZ annually and maintain as required	CA (OEH)
Strategic Fire	T112	Property Planning	Consult on Bush Fire Preparedness	RFS
Advantage Zone (SFAZ)	T138	Hazard Reduction	Conduct Hazard Reduction Burning	LGA, Wingecarribee Council (OEH
	T139	Hazard Reduction	Conduct Hazard Reduction Burning	OEH (RFS)
Drainage Perennial	T149	Preparedness	Maintain fire trails	OEH
Drainage Non Perennial Hydro-Line Perennial	T150	Hazard Reduction	Conduct Hazard Reduction Burning	OEH (RFS)
Hydro-Line Non Perennial	T151	Community Education	Conduct Community Engagement	FRNSW (LGA, Private)

Inspect APZ annually and maintain as required LGA, Wingecarribee Council

Maintain fuels in accordance with Guidelines LGA, RFS, Wingecarribee Council

Inspect APZ annually and maintain as required LGA

Inspect APZ annually and maintain as required LGA

Conduct Hazard Reduction Burning

Report all Fires to 000

Agencies (Support)

ID Treatment strategy

T180 Hazard Reduction

T188 Hazard Reduction

T191 Ignition Management

T193 Hazard Reduction

Hazard Reduction

Hazard Reduction

Special Fire Protection

Agricultural

Economic -Tourism and Recreational

Economic - Mines

Bush Fire Management Zones

Major Roads Sealed Major Roads Unsealed

Secondary Road Sealed

Local Road Unspecified

Local Road Sealed

Heavy Rail

Light Rail

Secondary Road Unsealed

Local Road Unsealed

4WD Track Unspecified

*Note – Some base data layers may not be displayed on map

Map Display Area

Crown Land

National Park

Local Government Area

Contour (100m)

Contour (10m)

Base Data Layers

Treatm	ents			
ID	Treatment stra	tegy	Action	Agencies (Support)
T215	Hazard Reduct	tion	Inspect APZ annually and maintain as required	LGA, Wingecarribee Council (RFS)
T218	Hazard Reduct	tion	Inspect APZ annually and maintain as required	RMS
T219	Community Ed	lucation	Conduct Community Engagement	RFS (Private)
T236	Hazard Reduct	tion	Conduct Hazard Reduction burning	Private (FRNSW, RFS)
T240	Hazard Reduct	tion	Conduct Hazard Reduction Burning	RFS (Private)
T241	Community Ed	lucation	Conduct Community Engagement	RFS (Private)
T267	Hazard Reduct	tion	Inspect SFAZ & maintain as required	OEH
T287	Hazard Reduct	tion	Inspect APZ annually and maintain as required	LGA, Wingecarribee Council
T290	Hazard Reduct	tion	Conduct Hazard Reduction Burning	LGA, Wingecarribee Council (OEH,
T292	Hazard Reduct	tion	Inspect APZ annually and maintain as required	Private (RFS)

Alpine - Map Display Area Map 13 of 14

This Bush Fire Risk Management Plan (BFRMP) has been prepared by the Wingecarribee/Wollondilly Bush Fire Management Committee (BFMC) pursuant to section 52 of the *Rural Fires Act 1997*.

The aim of this BFRMP is to reduce the adverse impact of bush fires on life, property and the environment.

The **objectives** of this BFRMP are to:

nfrastructure Extreme 1C

Special Fire | Very High | 2A

Commercial Very High 2A

Infrastructure | Very High | 2A

nfrastructure Medium

nfrastructure Medium 4

nfrastructure Medium 4

Very High 2A

Very High 2A

Residential

Residential

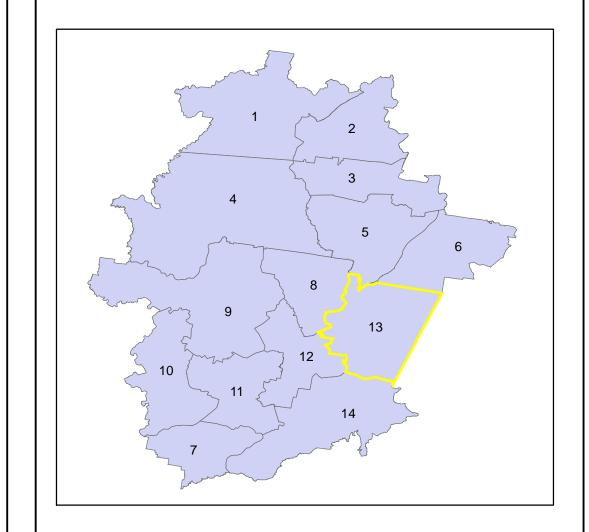
Residential

Economic

- reduce the number of human-induced bush fire ignitions that cause damage to life, property or the environment; manage fuel to reduce the spread and intensity of bush fires while minimising environmental/ecological impacts; reduce the community's vulnerability to bush fires by improving its preparedness;

effectively contain fires with a potential to cause damage to life, property and the

This map forms part of the BFRMP for the Wingecarribee/Wollondilly BFMC, covering the local government area(s) of Wingecarribee and Wollondilly. It should be viewed in conjunction with the accompanying BFRMP document which provides further details on the BFMC area, the assets assessed and the risk assessment process used.



Under the Rural Fires Act 1997 this plan must be reviewed and updated within each successive five year period following the constitution of the BFMC. The Wingecarribee/Wollondilly BFMC will also review this plan as necessary. This may be triggered by a range of circumstances, including but not limited to: - changes to the BFMC area, organisational reponsibilities or legislation; - changes to the bush fire risk in the area; or - following a major fire event.

This BFRMP identifies the assets that are considered by the Wingecarribee/Wollondilly BFMC and community to be at risk from bush fires, assesses the bush fire risk to each asset and assigns treatments designed to mitigate the risk. Assets in the BFMC area identified as requiring treatments are listed in the assets table. Other assets within the BFMC area that were assessed as not requiring treatments within the life of this plan are listed in the appendix to the BFRMP document. The Map Ref number "NA" denotes non-spatial assets.

Specific treatments assigned to assets in the Wingecarribee/Wollondilly area are listed in the treatments table and linked to the assets which they are designed to protect. Standard BFMC wide treatments (i.e. not linked to a specific asset) which occur on an ongoing basis within the BFMC area are: - reviewing the bush fire prone land map;

ensuring developments in the bush fire prone land comply with Planning for Bush - using the Local Environment Plan/s (LEPs) to control development in areas with a bush fire risk; - varying the standard bush fire danger period as required; - requiring permits during bush fire danger periods

- prosecution of arsonists/offenders - investigation of bush fire cause;

- normal fire suppression activities;

- assessing and managing compliance with strategic fire-fighting resource allocation management systems; - preparation of a S52 Operations Coordination Plan;

Note on LMZ: All areas not specifically mapped as an APZ, SFAZ or FEZ are considered as LMZ for this risk management plan. For areas identified by an LMZ polygon on the map, please refer to the BFRMP document for the specific land management objectives.

Zone	Purpose	Suppression	Zone
Asset Protection Zone	To protect human life, property and highly valued public assets and values.	To enable the safe use of Direct Attack supression strategies within the zone. To minimise bush fire impacts on undefended assets.	As per RFS document Standards for Asset Protection Zones.
Strategic Fire Advantage Zone	To provide strategic areas of fire protection advantage which will reduce the speed and intensity of bush fires, and reduce the potential for spot fire development. To aid containment of wildfires to existing management boudnaries.	To improve the likelihood and safe use of: Parallel Attack suppression strategies within the zone. and/or Indirect Attack (back burning) in high to very high fire weather conditions within the zone. To reduce the likelihood of: Crown fire development within the zone. and/or Spot fire ignition potential from the zone.	Zone width related to suppression objectives and dependant upon: - Topography - Aspect - Spotting propensity - Location of adjacent fire breaks - Mosaic pattern of treatment Assess Overall Fuel Hazard (OFH) once vegetation communities reach minimum fire thresholds within this plan. Management practices should aim to achieve mosaic fuel reduction patterns so that the majority of the SFAZ has an OFH of less than high
Land Management Zone	To meet relevant land management objectives in area where APZs or SFAZs are not appropriate.	As per the land management and fire protection objectives of the responsible land management agency. To reduce the likelihood of spread of fires. To undertake mosaic burning.	As appropriate to achieve land management, e.g. heritage and/or fire protection e.g. broad scale mosaic burning objectives.
Fire Exclusion Zone	To exclude bush fires.	N/A	Variable dependant on size of fire sensitive area requiring protection.

information available on this map. Before relying on the information on this map, users should carefully evaluate its accuracy, completeness and relevance for their purposes, and should obtain any appropriate professional advice relevant to their particular

The Wingecarribee/Wollondilly BFMC can not guarantee and assumes no legal liability or responsibility for the accuracy, currency or completeness of the information. Copyright: Wingecarribee/Wollondilly BFMC 2017.

Authorized by of Wingecarribee/Wollondilly Date created: Wednesday, 26 April 2017

BFRR version 2.1.26.0



Assets						
Map Ref	Asset name	Asset type	Subtype	Risk level	Priority	Treatment
37	330KV lines Wingecarribee	Economic	Infrastructure	Extreme	1C	T91
71	Fitzroy Falls Village Residential	Human	Residential	Very High	2A	(1)
72	Fitzroy Falls Isolated Rural Residential	Human	Residential	Very High	2A	(2)
73	Fitzroy Falls Visitor, Equestrian	Economic	Tourist and	Very High	2A	T157
74	NPWS Highlands Area Office	Economic	Infrastructure	Very High	2A	T114;105
75	Avoca- Isolated Residential	Human	Residential	Very High	2A	(3)
156	Bellmore Falls Area Isolated Rural	Human	Residential	High	3A	T105;106
157	Wallaby Hill Rd & Upper Kangaroo River	Human	Residential	High	3A	(4)
158	Robertson Isolated Rural Residential	Human	Residential	High	3A	T106;147
160	Tourist Rd Kangaloon Isolated	Human	Residential	High	3A	(5)
161	East Kangaloon Isolated Properties	Human	Residential	High	3A	(6)
162	East Kangaloon Vill. & Isolated	Human	Residential	High	3A	(7)
176	Burrawang Public School	Human	Special Fire	High	3A	T109
177	Avoca Public School	Human	Special Fire	High	3A	T109
188	Robertson area dairy producers	Economic	Agricultural	High	ЗА	T216
204	Burrawang Precinct	Economic	Drinking	High	ЗА	T263
205	Christian Conference Centre	Economic	Tourist and	High	ЗА	(8)
209	B73 Mittagong to Fitzroy Falls	Economic	Infrastructure	High	3A	Т96
210	A48 Illawarra Highway	Economic	Infrastructure	High	3A	Т96
225	Fitzroy Falls Water Canal	Economic	Drinking	High	3A	T262
265	NSP - Robertson Community Hall	Human	Other	High	3A	T193
285	Moss Vale to Unanderra train line	Economic	Infrastructure	High	3A	T191
303	Kangaloon Public School	Human	Special Fire	High	3A	T109
325	Water Pumping Station - Meryla	Economic	Infrastructure	High	3D	T212
341	Wingecarribee Reservoiur. Isolated	Human	Residential	Medium	4	T291
368	Wingecarribee Precinct	Economic	Drinking	Medium	4	T262

Special Fire Low

(1):T105;106;147;122

409 Robertson Public School

(2):T105;106;147

(3):T148;105;106 (4):T105;106;147

(5):T223;147;224;245;239

(6):T105;224;147

(7):T147;239;223;224

(8):T112;238;268

Robertson - Map Display Area

Map 14 of 14

This Bush Fire Risk Management Plan (BFRMP) has been prepared by the Wingecarribee/Wollondilly Bush Fire Management Committee (BFMC) pursuant to section 52 of the *Rural Fires Act 1997*.

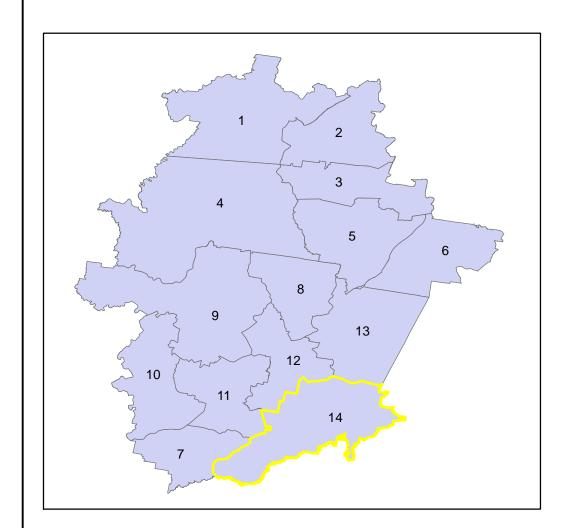
The aim of this BFRMP is to reduce the adverse impact of bush fires on life, property and the environment.

The **objectives** of this BFRMP are to:

- reduce the number of human-induced bush fire ignitions that cause damage to life, property or the environment; manage fuel to reduce the spread and intensity of bush fires while minimising environmental/ecological impacts; reduce the community's vulnerability to bush fires by improving its preparedness;

effectively contain fires with a potential to cause damage to life, property and the

This map forms part of the BFRMP for the Wingecarribee/Wollondilly BFMC, covering the local government area(s) of Wingecarribee and Wollondilly. It should be viewed in conjunction with the accompanying BFRMP document which provides further details on the BFMC area, the assets assessed and the risk assessment process used.



Under the Rural Fires Act 1997 this plan must be reviewed and updated within each successive five year period following the constitution of the BFMC. The Wingecarribee/Wollondilly BFMC will also review this plan as necessary. This may be triggered by a range of circumstances, including but not limited to: - changes to the BFMC area, organisational reponsibilities or legislation; - changes to the bush fire risk in the area; or - following a major fire event.

This BFRMP identifies the assets that are considered by the Wingecarribee/Wollondilly BFMC and community to be at risk from bush fires, assesses the bush fire risk to each asset and assigns treatments designed to mitigate the risk. Assets in the BFMC area identified as requiring treatments are listed in the assets table. Other assets within the BFMC area that were assessed as not requiring treatments within the life of this plan are listed in the appendix to the BFRMP document. The Map Ref number "NA"

denotes non-spatial assets.

Specific treatments assigned to assets in the Wingecarribee/Wollondilly area are listed in the treatments table and linked to the assets which they are designed to protect. Standard BFMC wide treatments (i.e. not linked to a specific asset) which occur on an ongoing basis within the BFMC area are: - reviewing the bush fire prone land map;

ensuring developments in the bush fire prone land comply with Planning for Bush - using the Local Environment Plan/s (LEPs) to control development in areas with a bush fire risk; varying the standard bush fire danger period as required;

- requiring permits during bush fire danger periods - prosecution of arsonists/offenders

- investigation of bush fire cause; - normal fire suppression activities;

- assessing and managing compliance with strategic fire-fighting resource allocation management systems; - preparation of a S52 Operations Coordination Plan;

Note on LMZ: All areas not specifically mapped as an APZ, SFAZ or FEZ are considered as LMZ for this risk management plan. For areas identified by an LMZ polygon on the map, please refer to the BFRMP document for the specific land management objectives.

Zone	Purpose	Suppression	Zone	
Asset Protection Zone	To protect human life, property and highly valued public assets and values.	To enable the safe use of Direct Attack supression strategies within the zone. To minimise bush fire impacts on undefended assets.	As per RFS document Standards for Asset Protection Zones.	
Strategic Fire Advantage Zone	To provide strategic areas of fire protection advantage which will reduce the speed and intensity of bush fires, and reduce the potential for spot fire development. To aid containment of wildfires to existing management boudnaries. To reduce the likelihood and suse of: Parallel Attack suppression strategies within zone. and/or Indirect Attack burning) in high very high fire we conditions within zone. To reduce the likelihood of: Crown fire development with zone. and/or Spot fire ignition potential from the zone.		- Spotting propensity - Location of adjacent fire breaks - Mosaic pattern of treatment Assess Overall Fuel Hazard (OFH) once vegetation communities reach minimum fire thresholds within this	
Land Management Zone	To meet relevant land management objectives in area where APZs or SFAZs are not appropriate.	As per the land management and fire protection objectives of the responsible land management agency. To reduce the likelihood of spread of fires. To undertake mosaic burning.	As appropriate to achieve land management, e.g. heritage and/or fire protection e.g. broad scale mosaic burning objectives.	
To exclude bush fires. Exclusion Zone		N/A	Variable dependant on size of fire sensitive area requiring protection.	

The Wingecarribee/Wollondilly BFMC makes every effort to ensure the quality of the information available on this map. Before relying on the information on this map, users should carefully evaluate its accuracy, completeness and relevance for their purposes, and should obtain any appropriate professional advice relevant to their particular

The Wingecarribee/Wollondilly BFMC can not guarantee and assumes no legal liability or responsibility for the accuracy, currency or completeness of the information. Copyright: Wingecarribee/Wollondilly BFMC 2017.

.... of Wingecarribee/Wollondilly Date created: Friday, 28 April 2017

BFRR version 2.1.26.0

Authorized by ..

Community Education Conduct Community Engagement Drainage Perennial Hazard Reduction Conduct Hazard Reduction Burning Drainage Non Perennial 239 Hazard Reduction Conduct Hazard Reduction Burning Hydro-Line Perennial Conduct Hazard Reduction Burning T245 Hazard Reduction ---- Hydro-Line Non Perennial Contour (100m) T262 Hazard Reduction Inspect APZ annually and maintain as required CA Contour (10m) T263 Hazard Reduction Inspect APZ annually and maintain as required CA Map Display Area T268 Hazard Reduction Conduct Hazard Reduction Burning Local Government Area T291 Community Education Conduct Community Engagement Crown Land State Forests National Park

Treatments

Environmental -Locally Important

Environmental -Vulnerable (Species)

Cultural -Other

Cultural - Non Indigenous

Strategic Fire Advantage Zone (SFAZ)

Cultural -Aboriginal Heritage

Special Fire Protection

Agricultural

Infrastructure

Economic -Tourism and Recreational

Economic - Mines

Bush Fire Management Zones

Major Roads Sealed

Major Roads Unsealed

Secondary Road Sealed

Local Road Unsealed

Local Road Unspecified

4WD Track Unspecified

Local Road Sealed

Heavy Rail

Light Rail

Heavy Rail Siding

*Note - Some base data layers may not be displayed on map

Secondary Road Unsealed

Base Data Layers

Commercial

Treatment strategy

Hazard Reduction

Hazard Reduction

105 Hazard Reduction

T106 Community Education

T109 Community Education

Property Planning

Hazard Reduction

Preparedness

T122 Hazard Reduction

T148 Preparedness

T157 Hazard Reduction

T191 Ignition Management

Hazard Reduction

Hazard Reduction

Hazard Reduction

T216 Community Education

Agencies (Support)

RFS (OEH, Private)

FRNSW, RFS

OEH (Private)

RFS (Private, DPI)

CA (RFS)

RFS (OEH)

OEH (RFS)

RFS (Private)

OEH (RFS)

RFS (CA)

OEH, FCNSW (Private, RFS)

LGA, RFS, Wingecarribee Council

Inspect APZ annually and maintain as required Integral, Endeavour, Transgrid

Inspect APZ annually and maintain as required RMS

Inspect APZ annually and maintain as required OEH

Inspect APZ annually and maintain as required OEH

Inspect APZ annually and maintain as required CA

Inspect APZ annually and maintain as required LGA, Wollondilly Council

Maintain fuels in accordance with Guidelines

Conduct Community Engagement

Conduct Hazard Reduction Burning

Conduct Hazard Reduction Burning

Conduct Community Engagement

Conduct Community Engagement

Maintain fire trails

Maintain fire trails

Report all Fires to 000

Consult on Bush Fire Preparedness

