

GET READY FOR A BUSH FIRE

There are four simple steps to get ready for a bush



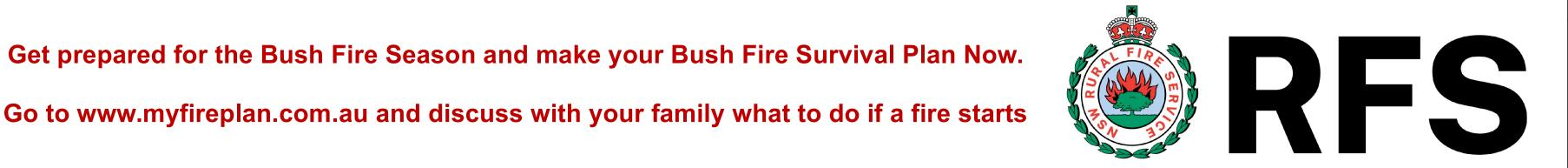






KEEP

Go to www.myfireplan.com.au and discuss with your family what to do if a fire starts



Bush Fire Survival Map



Kembla Heights, Mt Kembla DRAFT

What is Your Bush Fire Threat?

You and your property are likely to be directly impacted by flame, deadly levels of radiant heat, significant embers and smoke from a bush fire. The risk of death and property destruction from bush fire is greatest in this area. Leaving early is your safest option.



Radiant Heat Impact

You and your property are likely to be impacted by deadly levels of radiant heat, significant embers and smoke from a bush fire. You and your property must be well prepared if you choose to stay and defend.



Ember Impact

You and your property are likely to be impacted by lower levels of radiant heat, significant embers and smoke from a bush fire. You and your property must be well prepared if you choose to stay and defend.



Be Aware

Embers can cause fires kilometres from the main fire and can impact on houses up to one hour before the fire arrives and several hours after ther fire has passed. It only takes one ember to ignite your house and property. Ensure that you and your property are well prepared and monitor your property carefully during a bush fire.



Have a Back Up Plan!

NOTE: Impact areas have been prepared at a community level and are based on an Extreme Fire Danger Rating. Information provided on this map is not to be used for building / planning purposes.

A well designed and prepared building will provide more protection against bush fire. See the accompanying Preparation Map for more information.

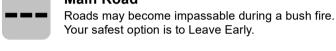


Neighbourhood Safer Place Neighbourhood Safer Places are a Place of Last

Unanderra and Figtree provide a safer precinct

Resort during a bush fire. Have you identifed a Neighbourhood Safer Place and other safer locations in your Bush Fire Survival Plan?

5 km from the village areas.



Your safest option is to Leave Early.

Leaving Early means leaving long before a bush fire is in your area. On days of Catastrophic Fire Danger you should leave early in the morning or even the night before.

Your Bush Fire Survival Options



Stay informed about local fire conditions.

Check the NSW RFS website or listen to the local emergency radio broadcaster for information on the Fire Danger Rating and Bushfire Alert



Bush Fire Alert Levels Emergency Warning

danger. Stay up to date in case the situation

An Emergency Warning is the highest level of Bush Fire Alert. You may be in danger and need to take action immediately. Any delay now puts your life at risk.

There is a heightened level of threat. Conditions are changing and you need to start taking action

now to protect you and your family. A fire has started. There is no immediate

KEEP YOURSELF INFORMED


Emergency Local Broadcaster ABC 97.3 FM RTA Traffic Info Line: 132 701



BUSH FIRE INFORMATION LINE







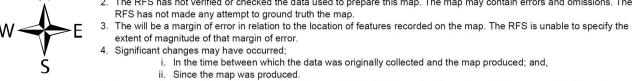
PRODUCTION INFORMATION

Base Data: LPMA Casastre and Topo Database Map Projection: GCS GDA 1994 BFMC Approval: 8 November 2023

Produced by: NSW RFS Community Protection Planning

WARNING INFORMATION

1. This map has been prepared by the NSW Rural Fire Service (RFS) using data supplied by other agencies and entities. See the "Data Dictionary" for further information about the sources of this data. . The RFS has not verified or checked the data used to prepare this map. The map may contain errors and omissions. The RFS has not made any attempt to ground truth the map.



- . Significant changes may have occurred; i. In the time between which the data was originally collected and the map produced; and, ii. Since the map was produced. 0.12 5. Users must, wherever possible, ground truth the map before relying on it or the accuracy of the map or the information
- recorded on the map for any purpose. 6. The RFS accepts no responsibility for any injury, loss or damage arising from the use of this map or any errors or omissions