

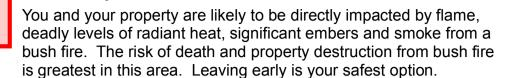
Have you prepared your Bush Fire Survival Plan? Download a copy of the Bush Fire Survival Plan from www.rfs.nsw.gov.au

Bush Fire Survival Map



CABRAMURRA

What is Your Bush Fire Threat?





Radiant Heat Impact

You and your property are likely to be impacted by deadly levels of radiant heat, significant embers and smoke from a bush fire. You and your property must be well prepared if you choose to stay and defend.



Ember Impact

You and your property are likely to be impacted by lower levels of radiant heat, significant embers and smoke from a bush fire. You and your property must be well prepared if you choose to stay and defend.



Be Aware

Embers can cause fires kilometres from the main fire and can impact on houses up to one hour before the fire arrives and several hours after ther fire has passed. It only takes one ember to ignite your house and property. Ensure that you and your property are well prepared and monitor your property carefully during a bush fire.



NOTE: Impact areas have been prepared at a community level and are based on an Extreme Fire Danger Rating. Information provided on this map is not to be used for building / planning purposes.

A well designed and prepared building will provide more protection against bush fire.



Neighbourhood Safer Place

Neighbourhood Safer Places are a *Place of Last* a Neighbourhood Safer Place and Other Safer Locations in your Bush Fire Survival Plan?

1488 Bistro, Cabramurra village



Your nearest NSP is located at:

Leave Early

Main Road

Roads may become impassable during a bush fire

Leaving early means leaving LONG before a bush fire is in your area. On days of Catastrophic fire danger you

Your Bush Fire Survival Options

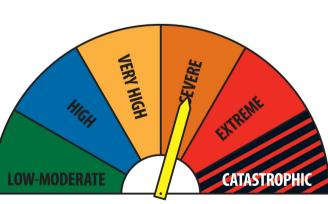




Have a Back Up Plan !

Stay informed about local fire conditions. Check the NSW RFS website or listen to the local emergency radio broadcaster for information on the Fire Danger Rating and Bushfire Alert Level.

Snowy Hydro Emergency contacts Cabramurra: Township Manager 0419 927 212, or Area Manager 0428 169 023, or Emergency Response Centre (02) 6453 8777





The needle indicates the Fire Danger Rating.

The Three Bush Fire Alert Levels.







KEEP YOURSELF INFORMED

Emergency Local Broadcasters Radio- ABC Riverina 89.9 / 104.7 FM dio- 'Sounds of the Mountains' 94.3 / 94.1 FI Radio- 'SnowFM' 97.7 FM TV- ABC News 24, WIN, Prime, Network Ten RTA Traffic Info Line: 132 701





www.facebook.com/nswrfs www.facebook.com/pages/Riverina-Highlands-RFS/204893866210809

Base Data: LPMA Casastre and Topo Database Map Projection: GCS GDA 1994 Print Date / Time: 07/01/2016; 1200 hrs Produced by: RFS, Andrew Nicholls BFMC Approval: Riverina Highlands, 15/10/2015





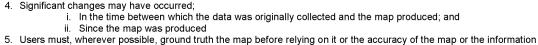




WARNING INFORMATION

1. This map has been prepared by the NSW Rural Fire Service ("The Service") using data supplied to it by other agencies and entities. See the "Data Dictionary" for further information about the sources of this data. The Service has not verified or checked the data used to prepare this map. The map may contain errors and omissions. The

Service has not made any attempt to ground truth the map. There will be a margin of error in relation to the location of features recorded on the map. The Service is unable to specify the extent or magnitude of that margin of error.



6. The Service accepts no responsibility for any injury loss or damage arising from the use of this map or any errors or

omissions in the information recorded on the map.