

# Bush Fire Survival Map



## **Lake Hume Village**

## What is Your Bush Fire Threat?

You and your property are likely to be directly impacted by flame, deadly levels of radiant heat, significant embers and smoke from a bush fire. The risk of death and property destruction from bush fire is greatest in this area. Leaving early is your safest option.



#### Radiant Heat Impact

You and your property are likely to be impacted by deadly levels of radiant heat, significant embers and smoke from a bush fire. You and your property must be well prepared if you choose to stay and defend.



#### **Ember Impact**

You and your property are likely to be impacted by lower levels of radiant heat, significant embers and smoke from a bush fire. You and your property must be well prepared if you choose to stay and defend.



#### Be Aware

Embers can cause fires kilometres from the main fire and can impact on houses up to one hour before the fire arrives and several hours after the fire has passed. It only takes one ember\_ to ignite your house and property. Ensure that you and your property are well prepared and monitor your property carefully during a bush fire.

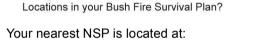


NOTE: Impact areas have been prepared at a community level and are based on an Extreme Fire Danger Rating. Information provided on this map is not to be used for building / planning purposes.



## **Neighbourhood Safer Place**

Neighbourhood Safer Places are a Place of Last Resort during a bush fire. Have you identified a Neighbourhood Safer Place and Other Safer Locations in your Bush Fire Survival Plan?



# Main Road

#### Roads may become impassable during a bush fire Your safest option is to Leave Early.

Leaving early means leaving LONG before a bush fire is in your area. On days of Catastrophic fire danger you

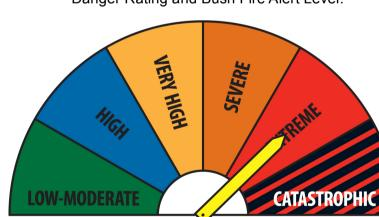
## **Your Bush Fire Survival Options**

Know the Fire Danger Rating



Have a Back Up Plan !

Stay informed about local fire conditions. Check the NSW RFS website or listen to the local emergency radio broadcaster for information on the Fire Danger Rating and Bush Fire Alert Level.



PREPARE.



The needle indicates the Fire Danger Rating.

The Three Bush Fire Alert Levels.

## SURVIVE.

## **KEEP YOURSELF INFORMED**

**Emergency Local Broadcaster** ABC Local Radio 675AM ABC Local Radio 549 AM

www.twitter/nswrfs

BFMC Approval: 19/06/2017

RTA Traffic Info Line: 132 701 www.facebook.com/nswrfs





PRODUCTION INFORMATION

Map Projetion: GCS GDA 1994

Base Data: LPMA Casastre and Topo Database

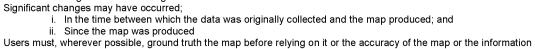
Produced by: RFS

## **WARNING INFORMATION**

1. This map has been prepared by the NSW Rural Fire Service ("The Service") using data supplied to it by other agencies and entities. See the "Data Dictionary" for further information about the sources of this data.

The Service has not verified or checked the data used to prepare this map. The map may contain errors and omissions. The Service has not made any attempt to ground truth the map.

3. There will be a margin of error in relation to the location of features recorded on the map. The Service is unable to specify the extent or magnitude of that margin of error.



recorded on the map for any purpose. 6. The Service accepts no responsibility for any injury loss or damage arising from the use of this map or any errors or omissions in the information recorded on the map.

FIRE HAS A PLAN DO YOU?

Get prepared for the Bush Fire Season and make your Bush Fire Survival Plan Now. Go to www.myfireplan.com.au and discuss with your family what to do if a fire starts near you.