

# **Bush Fire Survival Map**



# **Terry Hie Hie**

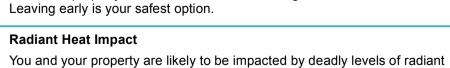
# What is Your Bush Fire Threat?

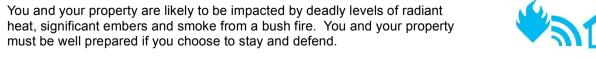



bush fire.

You and your property are likely to be directly impacted by flame, deadly levels of radiant heat, significant embers and smoke from a bush fire. The risk of death and property destruction from bush fire is greatest within this zone.

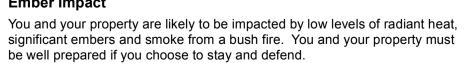




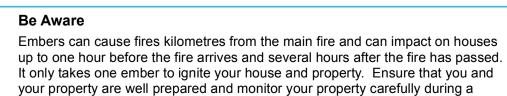












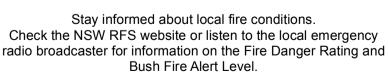


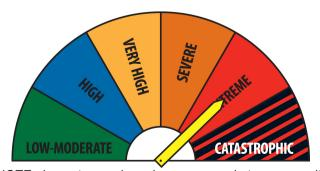
A well designed and prepared building will provide more protection against bush fire.

**KNOW** 

### **Your Bush Fire Survival Options**







NOTE: Impact areas have been prepared at a community level and are based on an Extreme Fire Danger Rating. Information provided on this map is not to be used for building / planning purposes.









# **Neighbourhood Safer Place**

Neighbourhood Safer Places are a Place of Last Resort during a bush fire. Have you identified a Neighbourhood Safer Place and Other Safer Locations in your Bush Fire Survival Plan?



Main Road Roads may become impassable during a bush fire



**Leave Early** Leaving early means leaving LONG before a bush fire is in your area. On days of Catastrophic fire danger you

#### **KEEP YOURSELF INFORMED**


our nearest Neighbourhood Safer Place is located

Terry Hie Hie Hall, Terry Hie Hie Road

**Emergency Local Broadcaster** ABC Local Radio 99.1 FM

RTA Traffic Info Line: 132 701

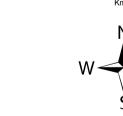
www.facebook.com/nswrfs www.twitter/nswrfs





Base Data: LPI Cadastral and Topographical Database Print Date: March 2018 Produced by: NSW Rural Fire Service

PRODUCTION INFORMATION



### WARNING INFORMATION

- 1. This map has been prepared by the NSW Rural Fire Service ("The Service") using data supplied to it by other agencies and entities. See the "Data Dictionary" for further information about the sources of this data.
- 2. The Service has not verified or checked the data used to prepare this map. The map may contain errors and omissions. The Service has not made any attempt to ground truth the map. 3. There will be a margin of error in relation to the location of features recorded on the map. The Service is unable to specify
- the extent or magnitude of that margin of error.
- 4. Significant changes may have occurred; i. In the time between which the data was originally collected and the map produced; and ii. Since the map was produced
- 5. Users must, wherever possible, ground truth the map before relying on it or the accuracy of the map or the information recorded on the map for any purpose.
- 6. The Service accepts no responsibility for any injury loss or damage arising from the use of this map or any errors or omissions in the information recorded on the map.

**GET READY FOR A BUSH FIRE** 



**DISCUSS** 



**PREPARE** 







**KEEP** 

Get prepared for the Bush Fire Season and make your Bush Fire Survival Plan Now.

Go to www.myfireplan.com.au and discuss with your family what to do if a fire starts near you.

