

Bush Fire Preparation Map



Lennox Head (North) Tourist Facilities & Urban Interface















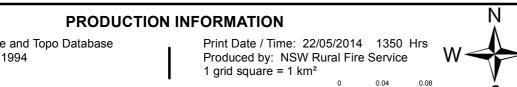


Base Data: LPMA Cadastre and Topo Database Map Projection: GCS GDA 1994

the extent or magnitude of that margin of error.

omissions in the information recorded on the map.

4. Significant changes may have occurred;



WARNING INFORMATION

Approved: 25/03/2014

- 1. This map has been prepared by the NSW Rural Fire Service ("The Service") using data supplied to it by other agencies and entities. See the "Data Dictionary" for further information about the sources of this data.
- 2. The Service has not verified or checked the data used to prepare this map. The map may contain errors and omissions. The Service has not made any attempt to ground truth the map. 3. There will be a margin of error in relation to the location of features recorded on the map. The Service is unable to specify
- i. In the time between which the data was originally collected and the map produced; and ii. Since the map was produced 5. Users must, wherever possible, ground truth the map before relying on it or the accuracy of the map or the information
- recorded on the map for any purpose. 6. The Service accepts no responsibility for any injury loss or damage arising from the use of this map or any errors or

Is your property fire-safe?



WORKS PROGRAM

Maintain APZ to North of Amenities Hall

13. Install metal fly-wire or solid screens to the outside windows and doors.

Asset Protection Zone	To protect human life, property and highly valued public assets and values.	To enable the safe use of Direct Attack suppression strategies within the zone. To minimise bush fire impacts on undefendable assets.	As per RFS document Standards for Asset Protection Zones.
Strategic Fire Advantage Zone	To provide strategic areas of fire protection advantage which will reduce the speed and intensity of bush fires, and reduce the potential for spot fire development; To aid containment of wildfires to existing management boundaries.	To improve the likelihood and safe use of: Parallel Attack suppression strategies within the zone. and/or Indirect Attack (back burning) in high to very high fire weather conditions within the zone. To reduce the likelihood of: Crown fire development within the zone. and/or Spot fire ignition potential from the zone.	Zone width related to suppression objectives and dependant upon: *Topography *Aspect *Spotting propensity *Location of adjacent firebreaks *Mosaic pattern of treatment Assess Overall Fuel Hazard (OFH) once vegetation communities reach minimum fire thresholds within this plan. Management practices should aim to achieve mosaic fuel reduction patterns so that the majority of the SFAZ has an OFH of less than high.
Resident Preparation Zone	To identify that residents have a vital role to play in bush fire risk management and that they are responsible for their own property preparedness.	To increase the preparedness of residents for bush fire and ensure that vegetation in close proximity to residential assets are adequately maintained. To provide a defendable space for residents / fire fighters and complement hazard reduction works carried out within Asset Protection Zones / Strategic Fire Advantage Zones.	Residents should strive to achieve a 'Fire-Safe' property as outlined in the illustration above. Concerns regarding the bush fire safety of neighbouring properties should be raised with the NSW Rural Fire Service.

Supression Objectives

LEGEND

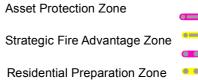
Fire Trails

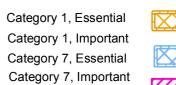
Purpose



BFMC Approved Zones

Zone





Category 9, Essential

Category 9, Important

Proposed Asset Protection Zone Proposed Strategic Fire Advantage Zone

Proposed Hazard Reduction Burn

Zone Characteristics



