

Bush Fire Survival Map



MATHOURA

What is Your Bush Fire Threat?

You and your property are likely to be directly impacted by flame, deadly levels of radiant heat, significant embers and smoke from a bush fire. The risk of death and property destruction from bush fire is greatest in this area. Leaving early is your safest option.



Radiant Heat Impact

You and your property are likely to be impacted by deadly levels of radiant heat, significant embers and smoke from a bush fire. You and your property must be well prepared if you choose to stay and defend.



Ember Impact

You and your property are likely to be impacted by lower levels of radiant heat, significant embers and smoke from a bush fire. You and your property must be well prepared if you choose to stay and defend.



Be Aware

Embers can cause fires kilometres from the main fire and can impact on houses up to one hour before the fire arrives and several hours after the fire has passed. It only takes one ember_ to ignite your house and property. Ensure that you and your property are well prepared and monitor your property carefully during a bush fire.



NOTE: Impact areas have been prepared at a community level and are based on an Extreme Fire Danger Rating. Information provided on this map is not to be used for building / planning purposes.

A well designed and prepared building will provide more protection against bush fire.



Your nearest NSP is located at: Mathoura Recreation Reserve,

Cnr Morris St & Forest St Mathoura

Neighbourhood Safer Place

Neighbourhood Safer Places are a *Place of Last* a Neighbourhood Safer Place and Other Safer Locations in your Bush Fire Survival Plan?



Main Road

Roads may become impassable during a bush fire Your safest option is to Leave Early.

Leaving early means leaving LONG before a bush fire is in your area. On days of Catastrophic fire danger you

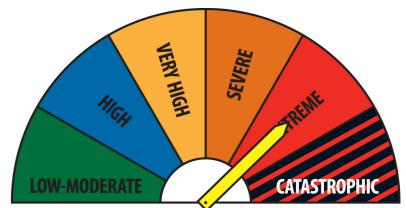
Your Bush Fire Survival Options



Have a Back Up Plan!

Stay informed about local fire conditions. Check the NSW RFS website or listen to the local emergency radio broadcaster for information on the Fire Danger Rating and Bush Fire Alert Level.

Alert Levels



The needle indicates the Fire Danger Rating.

PREPARE.

A fire has started. There is no immediate langer. Stay up to date in case the situatior Watch and Act

There is a heightened level of threat. Condition are changing and you need to start taking action now to protect you and your family.

An Emergency Warning is the highest level of Bush Fire Alert. You may be in danger and need to take action immediately. Any delay now puts

SURVIVE.

KEEP YOURSELF INFORMED

Base Data: LPMA Casastre and Topo Database

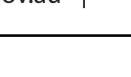
Emergency Local Broadcaster ABC Local Radio 594 AM Other local stations 1521QN / 102.5FM

www.twitter/nswrfs

RTA Traffic Info Line: 132 701 www.facebook.com/nswrfs





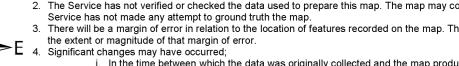


Map Projetion: GCS GDA 1994

PRODUCTION INFORMATION

BFMC Approval: 21/06/2018

1. This map has been prepared by the NSW Rural Fire Service ("The Service") using data supplied to it by other agencies and entities. See the "Data Dictionary" for further information about the sources of this data. The Service has not verified or checked the data used to prepare this map. The map may contain errors and omissions. Th



i. In the time between which the data was originally collected and the map produced; and ii. Since the map was produced 5. Users must, wherever possible, ground truth the map before relying on it or the accuracy of the map or the information

recorded on the map for any purpose. 6. The Service accepts no responsibility for any injury loss or damage arising from the use of this map or any errors or omissions in the information recorded on the map.

GET READY FOR A BUSH FIRE FOUR SIMPLE STEPS TO MAKING YOUR BUSH FIRE SURVIVAL PLAN







Get prepared for the bush fire season and make your Bush Fire Survival Plan now.

Go to www.myfireplan.com.au and discuss with your family what to do if a fire starts near you.