



Have you prepared your Bush Fire Survival Plan? Download a copy of the Bush Fire Survival Plan from www.rfs.nsw.gov.au

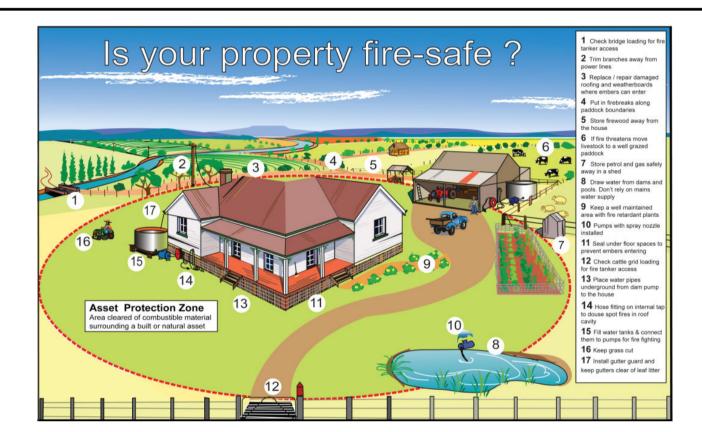
Bush Fire Preparation Map



Hanging Rock South

WORKS PROGRAM

Map Ref No.	Name	Strategy	Action	Responsible Agency	Scheduled Action Date
1	Nundle West State Forest	Preparedness	Inspect & maintain fire trails	Forests NSW	2011-2016
		Ignition Management	Prohibit harvest on extreme fire danger days	Forests NSW	2011-2016
		Ignition Management	Conduct fire tower and patrol activities when BKDI exceeds 63	Forests NSW	2011-2016
7	Joint Venture Plantation	Preparedness	Inspect & maintain fire trails	Forests NSW	2011-2016
N/A	Hanging Rock Village	Property Planning	Develop Community Protection Plan	NSW Rural Fire Service	2012/13
	50 St. 101 Sec. 1	Property Planning	Implement CP Plan	NSW Rural Fire Service	2012/13
		Community Education	Facilitate Comunity Fire Action Plan	NSW Rural Fire Service	2012/13
		Property Planning	Conduct Hotspots Program	NSW Rural Fire Service	2013/14 (Completed)
		Community Education	Conduct Awareness Program	NSW Rural Fire Service	2011-2016
		Hazard Reduction	Inspect & maintain SFAZ	Dept. Lands/NSWRFS	2011-2016
N/A	Threatened Species	Other	Implement Bush Fire Env. Assessment Code Management Conditions	All	2011-2016
44	Hanging Rock Community Hall	Hazard Reduction	Inspect & maintain APZ	Tamworth Regional Council	2011-2016
82	Sheba Dam	Ignition Management	Erect fire restriction signage and prohibit fires on days of total fire ban	Tamworth Regional Council/NSWRFS	2013-2016
	Residential Assets	Preparedness	Complete Bush Fire Survival Plan	Hanging Rock Residents	2013-2016
		Property Planning	Inspect and Maintain Residential Preparation Zones	Hanging Rock Residents	2013-2016
			Proposed Works		
P1	Hanging Rock Historic Cemetery	Hazard Reduction	Create, inspect and maintain APZ	TRC/NSWRFS/FNSW	2013-2016
P2	Hanging Rock Lookout Picnic Area	Ignition Management	Erect fire restriction signage and prohibit fires on days of total fire ban	Tamworth Regional Council/NSWRFS	2013-2016
P3	Hanging Rock RFS Station	Hazard Reduction	Create, inspect and maintain APZ	TRC/NSWRFS	2013-2016
P4	Rec Ground Fire Trail	Preparedness	Construct trail	Dept. Lands	
44	Hanging Rock Community Hall	Preparedness	Improve passive fire protection	TRC/NSWRFS	2013-14



Zone	Purpose	Supression Objectives	Zone Characteristics
Asset Protection Zone	To protect human life, propety and highly valued public assets and values.	To enable the safe use of Direct Attack suppression strategies within the zone. To minimise bush fire impacts on undefendable assets.	As per RFS document Standards for Asset Protection Zones.
Strategic Fire Advantage Zone	To provide strategic areas of fire protection advantage which will reduce the speed and intensity of bush fires, and reduce the potential for spot fire development; To aid containment of wildfires to existing management boundaries.	To improve the likelihood and safe use of: Parallel Attack suppression strategies within the zone. and/or Indirect Attack (back burning) in high to very high fire weather conditions within the zone. To reduce the likelihood of: Crown fire development within the zone. and/or Spot fire ignition potential from the zone.	Zone width related to suppression objectives and dependant upon: •Topography •Aspect •Spotting propensity •Location of adjacent firebreaks •Mosaic pattern of treatment Assess Overall Fuel Hazard (OFH) once vegetation communities reach minimum fire thresholds within this plan. Management practices should aim to achieve mosaic fuel reduction patterns so that the majority of the SFAZ has an OFH of less than high.
Resident Preparation Zone	To identify that residents have a vital role to play in bush fire risk management and that they are responsible for their own property preparedness.	To increase the preparedness of residents for bush fire and ensure that vegetation in close proximity to residential assets are adequately maintained. To provide a defendable space for residents / fire fighters and complement hazard reduction works carried out within Asset Protection Zones / Strategic Fire Advantage Zones.	Residents should strive to achieve a 'Fire-Safe' property as outlined in the illustration above. Concerns regarding the bush fire safety of neighbouring properties should be raised with the NSW Rural Fire Service.

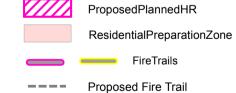
LEGEND

Proposed Asset Protection Zone

Strategic Fire Advantage Zone

Proposed Strategic Fire Advantage Zone Asset Protection Zone

omissions in the information recorded on the map.










PRODUCTION INFORMATION

Base Data: LPMA Cadastre and Topo Database Map Projection: GCS GDA 1994



Print Date 22/04/2013
Produced by: NSW Rural Fire Service

WARNING INFORMATION

- 1. This map has been prepared by the NSW Rural Fire Service ("The Service") using data supplied to it by other agencies and entities. See the "Data Dictionary" for further information about the sources of this data.
- 2. The Service has not verified or checked the data used to prepare this map. The map may contain errors and omissions. The Service has not made any attempt to ground truth the map.
- 3. There will be a margin of error in relation to the location of features recorded on the map. The Service is unable to specify the extent or magnitude of that margin of error.
- 4. Significant changes may have occurred; i. In the time between which the data was originally collected and the map produced; and
- ii. Since the map was produced 5. Users must, wherever possible, ground truth the map before relying on it or the accuracy of the map or the information
- recorded on the map for any purpose. 6. The Service accepts no responsibility for any injury loss or damage arising from the use of this map or any errors or