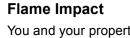


# Bush Fire Survival Map



## Nerrigundah Rural Fire Brigade Area

### What is Your Bush Fire Threat?

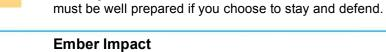


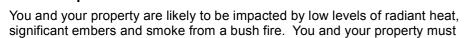
Radiant Heat Impact

You and your property are likely to be directly impacted by flame, deadly levels of radiant heat, significant embers and smoke from a bush fire. The risk of death and property destruction from bush fire is greatest within this zone. Leaving early is your safest option.





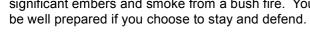




You and your property are likely to be impacted by deadly levels of radiant

heat, significant embers and smoke from a bush fire. You and your property





Be Aware Embers can cause fires kilometres from the main fire and can impact on houses up to one hour before the fire arrives and several hours after ther fire has passed. It only takes one ember to ignite your house and property. Ensure that you and your property are well prepared and monitor your property carefully during a bush

A well designed and prepared building will provide more protection against bush fire.









#### **Your Bush Fire Survival Options**



Stay informed about local fire conditions. Check the NSW RFS website or listen to the local emergency radio broadcaster for information on the Fire Danger Rating and Bushfire Alert Level.

NOTE: Impact areas have been prepared at a community level

and are based on an Extreme Fire Danger Rating. Information provided

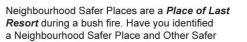
on this map is not to be used for building / planning purposes.

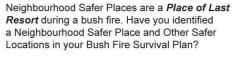


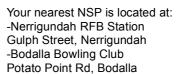
The Three Bush Fire Alert Levels.

## SURVIVE.

## **Neighbourhood Safer Place**









Main Road Roads may become impassable during a bush fire



**Leave Early** Leaving early means leaving LONG before a bush fire is

should leave early in the morning or even the night before.

in your area. On days of Catastrophic fire danger you

### **KEEP YOURSELF INFORMED**

**Emergency Local Broadcaster** ABC Local Radio 103.5FM ABC National Radio 105.1FM

www.facebook.com/nswrfs www.twitter/nswrfs BUSH FIRE INFORMATION LINE
1800 NSW RFS
1800 679737



Map Projetion: GCS GDA 1994 Print Date / Time: 22/07/2013

Produced by: K White NSW RFS CSC-South

Base Data: LPMA Casastre and Topo Database

PRODUCTION INFORMATION

#### www.rfs.nsw.gov.au WARNING INFORMATION

- 1. This map has been prepared by the NSW Rural Fire Service ("The Service") using data supplied to it by other agencies and entities. See the "Data Dictionary" for further information about the sources of this data.
- 2. The Service has not verified or checked the data used to prepare this map. The map may contain errors and omissions. The Service has not made any attempt to ground truth the map. 3. There will be a margin of error in relation to the location of features recorded on the map. The Service is unable to specify
- the extent or magnitude of that margin of error. 4. Significant changes may have occurred;
- i. In the time between which the data was originally collected and the map produced; and ii. Since the map was produced 5. Users must, wherever possible, ground truth the map before relying on it or the accuracy of the map or the information
- recorded on the map for any purpose. 6. The Service accepts no responsibility for any injury loss or damage arising from the use of this map or any errors or
- omissions in the information recorded on the map.