Cudgegong Bush Fire Management Committee

Bush Fire Risk Management Plan

Table of Contents

Glossary	7
Chapter 1. Introduction	9
1.1 Background	9
1.2 Aim and Objectives	9
1.3 Description of the Cudgegong BFMC Area 1.3.1 Location and land tenure 1.3.2 Climate and bush fire season 1.3.3 Population and demographic information 1.3.4 History of bush fire frequency and ignition cause	10 10 10 10 11
Chapter 2. Identifying and Assessing the Bush Fire Risk	12
2.1 Process	12
2.2 Communication and Consultation	12
2.3 Identifying the Bush Fire Risk 2.3.1 Assets 2.3.2 Assessing the Bush Fire Risk - Consequence 2.3.3 Assessing the Bush Fire Risk - Likelihood 2.3.4 Identifying the level of risk 2.3.5 Evaluating the Bush Fire Risk 2.3.6 Prioritising Treatments 2.3.7 Risk Acceptability	13 13 14 15 15 15 15
Chapter 3. Treating the Risk	17
3.1 Bush Fire Management Zones	17
3.2 BFMC Wide Treatments	19
3.3 Asset Specific Treatments	20
3.4 Fire Thresholds	21
3.5 Annual Works Programs	22
3.6 Implementation	23
Chapter 4. Performance Monitoring and Reviewing	24
4.1 Review	24
4.2 Monitoring	24
4.3 Reporting	24
4.4 Performance Measurements	24
Appendix 1 Community Participation Strategy	25
Appendix 2 Asset Register	27
Appendix 3 Treatment Register	31
Appendix 4 1-4 Maps	35
List of Tables Table 1 1 Land tenure	10

Table 3.1 Bush Fire Management Zones: Purpose, objectives and characteristics Table 3.2 Asset specific treatments used in the (insert name here) BFMC area Table 3.3 Fire Thresholds for Vegetation Categories	18 21 22
<u>List of Figures</u>	
Figure 2.1 Overview of the risk assessment process	12

Authorisation

In accordance with Part 3 Division 4 of the Rural Fires Act 1997, this Draft Plan has been prepared by the Cudgegong Bush Fire Management Committee and has been endorsed at the BFMC meeting on 19 September 2019 for submission to the Bush Fire Coordinating Committee.

Recommended

Percy Thompson

Chairperson

Cudgegong Bush Fire Management Committee

gl. I Lonfin

Approved

On behalf of the

NSW Bush Fire Coordinating Committee

Amendment List

Amendment				
Number	Date	Signature	Date	
Version 2	20/7/20			

Glossary

Assets: anything valued by the community which includes houses, crops, heritage buildings and places, infrastructure, the environment, businesses, and forests, that may be at risk from bush fire.

Bush Fire: a general term used to describe fire in vegetation, includes grass fire.

Bush Fire Hazard: the potential severity of a bush fire, which is determined by fuel load, fuel arrangement and topography under a given climatic condition.

Bush Fire Risk: the chance of a bush fire igniting, spreading and causing damage to the community or the assets they value.

Bush Fire Risk Management: a systematic process that provides a range of treatments which contribute to the wellbeing of communities and the environment, which suffer the adverse effects of wildfire/bush fire.

Bush Fire Threat: potential bush fire exposure of an asset due to the proximity and type of a hazard and the slope on which the hazard is situated.

Consequence: outcome or impact of a bush fire event.

Fire Fighting Authorities: the NSW Rural Fire Service, NSW Fire Brigades, the National Parks and Wildlife Service and Forests NSW.

Likelihood: the chance of a bush fire igniting and spreading.

Major Bush Fire: A bush fire which requires the attendance of multiple brigades, or causes damage to property or injury to one or more persons.

Display area: geographic area determined by the Bush Fire Management Committee which is used to provide a suitable area and scale for community participation and mapping display purposes.

Recovery costs: the capacity of an asset to recover from the impacts of a bush fire.

Risk Acceptance: an informed decision to accept the consequences and the likelihood of a particular risk.

Risk Analysis: a systematic process to understand the nature of and to deduce the level of risk.

Risk Assessment: the overall process of risk identification, risk analysis and risk evaluation.

Risk Identification: the process of determining what, where, when, why, and how something could happen.

Risk Treatment: the process of selection and implementation of measures to modify risk.

/ulnerability: the susceptibility of an asset to the impacts of bush fire.	

Chapter 1. Introduction

1.1 Background

Under the *Rural Fires Act 1997* the Bush Fire Coordinating Committee (BFCC) must constitute a Bush Fire Management Committee (BFMC) for each area in the State, which is subject to the risk of bush fires. Each BFMC is required to prepare and submit to the BFCC a draft Bush Fire Risk Management Plan (BFRMP).

A BFRMP is a strategic document that identifies community assets at risk and sets out a five-year program of coordinated multi-agency treatments to reduce the risk of bush fire to the assets. Treatments may include such things as hazard reduction burning, grazing, community education, fire trail maintenance and establishing community fireguard groups.

Annual programs to implement the treatments identified in this plan will be undertaken by the relevant land managers and firefighting authorities.

In exercising its functions under the *Rural Fires Act 1997*, including the preparation of a draft bush fire risk management plan, the Cudgegong BFMC is required to have regard to the principles of ecologically sustainable development (ESD).

This document and the accompanying maps together form the BFRMP for the Cudgegong BFMC area.

This BFRMP has been prepared by the Cudgegong BFMC and covers both public and private lands. This BFRMP must be reviewed and updated within each successive five-year period from the constitution of the BFMC.

The BFCC recognises that climate change has the potential to increase bush fire risk. The risk assessment process applied in this BFRMP is based on current climatic conditions. The BFCC will monitor information on climate change and will modify the process when necessary.

1.2 Aim and Objectives

The **aim** of this BFRMP is to minimise the risk of adverse impact of bush fires on life, property and the environment.

The **objectives** of this BFRMP are to:

- reduce the number of human-induced bush fire ignitions that cause damage to life, property and the environment;
- manage fuel to reduce the rate of spread and intensity of bush fires, while minimising environmental/ecological impacts;
- reduce the community's vulnerability to bush fires by improving its preparedness; and
- Effectively contain fires with a potential to cause damage to life, property and the environment.

1.3 Description of the Cudgegong BFMC Area

1.3.1 Location and land tenure

The Cudgegong BFMC area is located in around 250 kilometres North West of Sydney in New South Wales and includes the Local Government of Mid-Western Regional.

The area covered by the Cudgegong BFMC is 873,691 hectares and includes the land tenures outlined in Table 1.1.

Land Manager*	% of BFMC area
National Parks & Wildlife Service	11.48
Forests NSW	1.92
Department of Lands	10.11
Local Government	0.1
Private	76.39

Table 1.1 Land Tenure

1.3.2 Climate and bush fire season

The typical/average climate in the Cudgegong BFMC area is varied with warm to temperate conditions in the western and northern areas and temperate to cool at higher elevations, predominately in the central and eastern portions. The area typically has summer rainfall. The Bush Fire Danger Period generally runs from October to the end of March however it is not unusual for this period to be extended.

Prevailing weather conditions associated with the bush fire season in the Cudgegong BFMC area are north-westerly to south-westerly winds with moderate to high temperatures and moderate levels of humidity. Dry lightning storms occur frequently during the bush fire season. Periods of higher temperatures and lower humidity lasting several days also occur during the bush fire season.

1.3.3 Population and demographic information

The population of the Cudgegong BFMC area is approximately 24,815 (2017) people. The major population centres are Mudgee, Rylstone, Kandos and Gulgong with a number of smaller villages and rural residential estates. The following issues have been identified within the Cudgegong BFMC area as potentially impacting on the ability of certain sections of the community to prepare themselves for bush fire:

- Rural residential areas with significant numbers of residents who choose an "intentional living" lifestyle which results in limited preparation for bush fire
- Rural residential areas with significant numbers of non-permanent residents or weekenders.

1.3.4 History of bush fire frequency and ignition cause

The Cudgegong BFMC area has on average 217 bush fires per year, of which one on average can be considered to be major fires.

The main sources of ignition in the Cudgegong BFMC area are:

- Lightning
- Accidental ignitions by machinery, equipment and vehicles

Chapter 2. Identifying and Assessing the Bush Fire Risk

2.1 Process

The Australia/New Zealand Standard *AS/NZS 4360: 2004 Risk Management* was used as the basis for the risk assessment process. See Figure 2.1 for the steps involved. For a detailed description of the process undertaken see the Bush Fire Risk Management Planning Guidelines for Bush Fire Management Committees on the RFS website: www.rfs.nsw.gov.au.

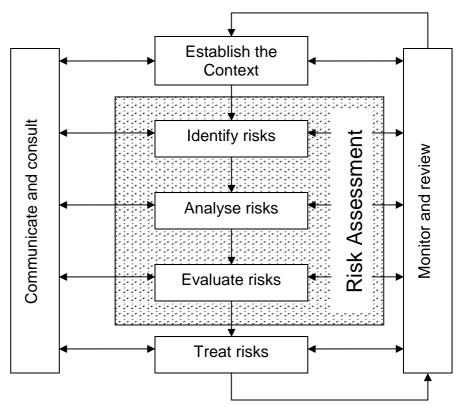


Figure 2.1 Overview of the risk assessment process

2.2 Communication and Consultation

Community participation is an integral part of risk management. The Community Participation Strategy involved developing and implementing a process to address the needs, issues and concerns of stakeholders within the BFMC area in regards to the BFRMP. See Appendix 1 for the Community Participation Strategy used by the Cudgegong BFMC in preparing this BFRMP.

2.3 Identifying the Bush Fire Risk

Identifying the level of bush fire risk firstly involved identifying important community assets considered to be at risk from bush fire in the Cudgegong BFMC area, and then assessing the likelihood and consequence ratings.

2.3.1 Assets

BFMC members and the community, including RFS volunteers, identified assets within the Cudgegong BFMC that they believed were at risk of bush fire.

The assets were divided into four asset types:

Human settlement

- Residential areas including urban bushland interface areas and rural properties;
- Special Fire Protection areas including schools, hospitals, nursing homes, and tourist facilities; and
- Other human settlement areas including commercial and industrial areas where distinct from major towns.
- Neighbourhood Safer Place (NSP) is defined by the Rural Fires Act 1997 as land or a building designated as a neighbourhood safer place under section 62C. NSPs provide a place of last resort for people during a bush fire. All designated NSP locations for NSW are available at www.rfs.nsw.gov.au.

Economic

- Agricultural; e.g. major silos, regional saleyards, cropping/grazing land;
- Commercial/industrial e.g. major industries, waste treatment plants, sawmills;
- Infrastructure e.g. large power lines, gas and oil pipelines, railway lines, electricity substations, communication facilities;
- Tourist and recreational e.g. tourist sites and facilities, resorts, retreats;
- Mines;
- Commercial forests e.g. pine plantations, eucalypt plantations and commercial native forests; and
- Drinking water catchments.

Environmental

- Threatened species, populations and ecological communities and Ramsar wetlands;
- Locally important species and ecological communities, such as species and ecological communities especially sensitive to fire.

Cultural

- Aboriginal significance Aboriginal places and items of significance;
- Non-indigenous heritage places and items arising from the early occupation of NSW by European or other non-indigenous settlers; and
- Other cultural assets community halls, clubs and recreational facilities.

See Appendix 2 for the full list of assets identified in the Cudgegong BFMC area. See maps 1 to 4 for the location of assets to be treated under this BFRMP

2.3.2 Assessing the Bush Fire Risk - Consequence

Once the assets were identified, the consequence of a bush fire impacting on these assets was assessed.

See Appendix 2 for the consequence ratings assigned to each asset identified in the Cudgegong BFMC area.

The different asset types had different assessment processes used to determine the consequence. These processes are identified below.

Human settlement

A potential fire behaviour model using vegetation type, slope and separation distance was used to produce a threat rating for human settlement assets. The vulnerability of the asset to a bush fire was also assessed and a rating assigned. These ratings were then used to assess the consequence of a bush fire impacting upon a human settlement asset.

Special Fire Protection (SFP) assets were considered inherently more vulnerable to bush fire due to mobility capacity, knowledge or other issues relating to their inhabitants, (e.g. the elderly, infirm, children or tourists) and therefore stricter requirements for vulnerability assessment and rating were applied. Due to circumstances surrounding NSPs and their use during a bush fire, stricter requirements for vulnerability assessment and rating will also apply to these assets.

Economic

The level of economic impact e.g. local, regional or state, as well as the economic recovery costs (how long and complicated a financial recovery will be) of the asset were identified. These ratings were used to assess the consequence of a bush fire impacting upon an economic asset.

Environmental

Environmental assets with known minimum fire threshold were assessed to determine if they were at risk of a bush fire within the 5 year life of the BFRMP using fire history data. Those environmental assets which were within or above the fire threshold were not assessed in the BFRMP, as the negative impact of a fire within the 5 year period was determined as being low and may even be of benefit to the asset and surrounding habitat.

The vulnerability of an environmental asset was determined by its conservation status and its geographic extent (distribution across the landscape). Vulnerability and potential impact of bush fire were used to assess the consequence of a bush fire impacting upon an environmental asset.

Cultural

For non-indigenous historical, Aboriginal and other cultural assets a potential fire behaviour model using fuel load, slope and proximity was used to produce a threat rating. The physical vulnerability of the asset to a bush fire was also assessed. These ratings were then used to assess the consequence of a bush fire impacting upon a cultural asset.

2.3.3 Assessing the Bush Fire Risk - Likelihood

For all asset types the likelihood of a bush fire occurring was assessed. This involves considering fire history, including ignition cause and patterns, known fire paths, access, containment potential and potential fire run (size of the vegetated area). See Appendix 2 for the likelihood ratings assigned to each asset identified in the Cudgegong BFMC area.

2.3.4 Identifying the level of risk

The consequence and likelihood ratings were then used to identify the level of risk. See Appendix 2 for the risk ratings assigned to each asset identified in the Cudgegong BFMC area.

2.3.5 Evaluating the Bush Fire Risk

Once the risk ratings for each asset were identified, they were evaluated to:

- a) confirm that risk levels identified in the risk analysis process are appropriate and reflect the relative seriousness of the bush fire risk;
- b) identify which assets require treatments; and
- c) Identify treatment priorities.

2.3.6 Prioritising Treatments

No organisation has limitless resources to deal with adverse risk. It is therefore necessary to define priorities. The bush fire risk ratings determined were used to prioritise the risk treatments, i.e. areas of extreme risk were considered first for treatment, then very high, then high then medium then low. It was also necessary to prioritise within the risk levels i.e. determining which of the high risks was the most serious. This was done on the basis of the consequence and likelihood ratings.

2.3.7 Risk Acceptability

Risks below a certain level were assessed as not requiring treatment within the life of this plan. This is due to a combination of risk priority and capacity to undertake the works. Within the Cudgegong BFMC area the level of acceptability is high. Areas of medium or low risk are likely to be managed by routine procedures and so do not require a specific application of resources.

For environmental and cultural assets the Cudgegong BFMC has accepted the level of risk. In most cases it is not practical to apply specific treatments due to the isolated location and sensitive nature of these assets. The protection and management of the asset will be taken into account during bush fire and prescribed burning operations. The BFMC wide treatments are likely to contribute toward the reduction of risk to these assets.

All NSPs for a BFMC area will require ongoing treatment by the applicable land owner to ensure that the asset remains viable as a place of last resort for people during a bush fire. Therefore, all NSP assets are allocated specific treatments in this Plan, regardless of the level of bush fire risk identified and the risk acceptability nominated by the Cudgegong BFMC.

Chapter 3. Treating the Risk

3.1 Bush Fire Management Zones

Bush Fire Management Zones were identified within the Cudgegong BFMC area and mapped (see maps 1-4). These zones identify the fire management intent for a specific area. See Table 3.1 for descriptions of the zones and their purposes. The four categories of Bush Fire Management Zones are:

- Asset Protection Zone (APZ);
- Strategic Fire Advantage Zone (SFAZ);
- Land Management Zone (LMZ); and
- Fire Exclusion Zone (FEZ).

Some of these zones (usually Land Management Zones) may be further classified within this category by the land manager, e.g. LMZ -Heritage Management Zone (NPWS).

Zone	Purpose	Suppression Objective(s)	Zone characteristics
Asset Protection Zone	To protect human life, property and highly valued public assets and values.	To enable the safe use of Direct Attack suppression strategies within the zone. To minimise bush fire impacts on undefended assets.	As per RFS document Standards for Asset Protection Zones.
Strategic Fire Advantage Zone	To provide strategic areas of fire protection advantage which will reduce the speed and intensity of bush fires, and reduce the potential for spot fire development; To aid containment of wildfires to existing management boundaries.	To improve the likelihood and safe use of: Parallel Attack suppression strategies within the zone. and/or Indirect Attack (back burning) in high to very high fire weather conditions within the zone. To reduce the likelihood of: Crown fire development within the zone. and/or Spot fire ignition potential from the zone	Zone width related to suppression objectives and dependent upon: Topography Aspect Spotting propensity Location of adjacent firebreaks Mosaic pattern of treatment Assess Overall Fuel Hazard (OFH) once vegetation communities reach minimum fire thresholds within this plan. Management practices should aim to achieve mosaic fuel reduction patterns so that the majority of the SFAZ has an OFH of less than high.
Land Management Zone	To meet relevant land management objectives in areas where APZs or SFAZs are not appropriate.	As per the land management and fire protection objectives of the responsible land management agency. To reduce the likelihood of spread of fires. To undertake mosaic burning	As appropriate to achieve land management e.g. heritage and/or fire protection e.g. broad scale mosaic burning objectives.
Fire Exclusion Zone	To exclude bush fires.	N/A	Variable dependant on size of fire sensitive area requiring protection.

Table 3.1 Bush Fire Management Zones: Purpose, objectives and characteristics

NB: OFH refers the Overall Fuel Hazard Guide as described in the document published by (Dept. of Sustainability and Environment 3rd ed. 1999 and NPWS version); State-wide procedures for assessment of fuel hazard will be developed in conjunction with the BFCC.

Note: All areas that are not mapped or described as APZs or SFAZs are considered as LMZs.

For the purpose of the Bush Fire Environmental Assessment Code:

- 1. Plantations that are approved under the *Plantations and Reafforestation Act 1999* after closure of the public exhibition period for this BFRMP are considered to be identified in this BFRMP; and
- 2. Retained vegetation within the aforementioned plantations is considered to be a Strategic Fire Advantage Zone identified in the text of this BFRMP as long as it meets the suppression objectives for SFAZs included in the BFRMP, and is not mapped or otherwise described as a Fire Exclusion Zone in the BFRMP.

3.2 BFMC Wide Treatments

BFMC wide treatments are activities which reduce the overall bush fire risk within the BFMC area and are undertaken on an ongoing basis as part of normal business. These treatments are not linked to specific assets in the BFRMP, rather they are applied across all or part of the BFMC area as designated by legislation or agency policy. BFMC wide treatments include the following:

Reviewing the bush fire prone land map

These maps identify bush fire prone land and are used to trigger whether a development application is assessed using *Planning for Bush Fire Protection*¹.

• Ensuring developments in bush fire prone land comply with *Planning for Bush Fire Protection*

This assessment process requires new applications for development to include bush fire protection measures.

Using the Local Environment Plan/s (LEPs) to control developments in areas with a bush fire risk

LEPs can be used to exclude development in extreme bush fire risk areas or where bush fire protection measures cannot be incorporated.

Varying the standard bush fire danger period as required

In years where the weather is particularly adverse the bush fire danger period may be brought in early or extended. This is assessed every year by the BFMC.

Requiring permits during the bush fire danger period

In the bush fire danger period a fire safety permit is required to light a fire in the open. Permits specify conditions such as firefighting equipment that must be on site, or restrict burns based on weather conditions.

-

¹ NSW Rural Fire Service 2006 *Planning for Bush Fire Protection: A guide for councils, planners, fire authorities and developers.*

Prosecution of arsonists/offenders

Under the *Rural Fires Act 1997* persons may be prosecuted for breaching the conditions on a fire permit, lighting a fire during a Total Fire Ban, allowing fire to escape their property, or other breaches of the Act.

Investigation of bush fire cause

All bush fires which do not have a known cause are investigated to identify how they started.

Normal fire suppression activities

Responding to bush fire is a normal business activity for the firefighting authorities.

Assessing and managing compliance with strategic firefighting resource allocation provisions

Strategic firefighting resource allocation provisions is the process used to identify the number of stations, brigades and appliances required in an area, and considers members, training, assets and hazards.

• Preparation of a S52 Operations Coordination Plan

The Operations Coordination Plan is prepared biannually and sets out how coordinated firefighting will occur. It includes specific operational restrictions on firefighting techniques in certain areas, where fires will be managed from, and how agencies involved can communicate during operations.

Fire Management Plans or Plans of Management

Some land management agencies have developed fire management plans or plans of management with specific fire or fuel management strategies, for example a Forests NSW Regional Fuel Management Risk Plan, a NPWS Fire Management Strategy. These publicly exhibited plans form the basis for operational fire planning on public parks, reserves and forests.

Bush Fire Hazard Complaints

If someone is concerned about possible bush fire hazards on a neighbouring property or any other land, then this can be reported to the RFS Commissioner or their local RFS Fire Control Centre. The complaint will be investigated and may result in a notice being issued to the landowner or manager to reduce the hazard.

3.3 Asset Specific Treatments

There are five broad strategy groups available to treat the bush fire risk to assets identified in the BFRMP.

The types of asset specific treatments in each strategy group used in the Cudgegong BFMC area are listed below. A full list of the treatment strategies in the Cudgegong BFMC area are in Appendix 3.

Ignition Management	 Implement remote area solid fuel ban Implement TOBAN with signage & visitor information
Hazard Reduction	 Inspect & maintain APZ Inspect & maintain SFAZ Inspect & maintain SFAZ lineal break Undertake burning in SFAZ Undertake burning in LMZ
Community Education	 Undertake community engagement activity Maintain onsite public information
Property Planning	 Develop & implement Bush Fire Preparedness Plan Emergency Management & Evacuation Plan Prepare & implement fire plan
Preparedness	Maintain fire trailsMaintain closure gates

Table 3.2 Asset specific treatments used in the Cudgegong BFMC area

3.4 Fire Thresholds

The vegetation in the *Cudgegong* BFMC area was classified into fire threshold categories (Table 3.3*).

Vegetation formation	Minimum SFAZ Threshold	Minimum LMZ Threshold	Maximum Threshold	Notes
Rainforest	NA	NA	NA	Fire should be avoided.
Alpine complex	NA	NA	NA	Fire should be avoided.
Wet Sclerophyll forest (shrubby sub formation)	25	30	60	Crown fires should be avoided in the lower end of the interval range.
Wet Sclerophyll forest (grassy sub formation)	10	15	50	Crown fires should be avoided in the lower end of the interval range.
Grassy woodland	5	8	40	Minimum interval of 10 years should apply in the southern Tablelands area. Occasional intervals greater then 15 years may be desirable.
Grassland	2	3	10	Occasional intervals greater than 7 years should be included in coastal areas. There was insufficient data to give a maximum interval; available evidence indicates maximum intervals should be approximately 10 years.
Dry sclerophyll forest (shrub/grass sub formation)	5	8	50	Occasional intervals greater than 25 years may be desirable.
Dry sclerophyll forest (shrub sub formation)	7	10	30	Occasional intervals greater than 25 years may be desirable.
Heathlands	7	10	30	Occasional intervals greater than 20 years may be desirable.
Freshwater wetlands	6	10	35	Occasional intervals greater than 30 years may be desirable.
Forested wetlands	7	10	35	Some intervals greater than 20 years may be desirable.
Saline wetlands	NA	NA	NA	Fire should be avoided.
Semi-arid woodlands (grassy sub formation)	6	9	No max	Not enough data for a maximum fire interval.
Semi-arid woodlands (shrubby sub formation)	10	15	No Max	Not enough data for a maximum fire interval.
Arid shrub lands (chenopod sub formation	NA	NA	NA	Fire should be avoided.
Arid shrub lands (acacia sub formation)	10	15	No Max	Not enough data for a maximum fire interval.

Table 3.3 Fire Thresholds for Vegetation Categories

3.5 Annual Works Programs

The land management agencies and firefighting authorities responsible for implementing the treatments identified in this plan will include those treatments in their annual works programs detailing how, when, and where the required activities will be undertaken.

3.6 Implementation
When the treatments identified in this BFRMP are implemented there are a number of issues that need to be considered by the responsible agency including environmental assessments and approvals, smoke management and prescribed burn plans.

Chapter 4. Performance Monitoring and Reviewing

4.1 Review

This BFRMP must be reviewed and updated within each successive five-year period from the constitution of the BFMC. The Cudgegong BFMC will also review this plan as necessary to account for any changes in context or risk. This may be triggered by a range of circumstances, including but not limited to:

- changes to the BFMC area, organisational responsibilities or legislation;
- changes to the bush fire risk in the area; or
- following a major fire event.

4.2 Monitoring

The BFMC is required to monitor progress towards the completion of treatment works listed in the BFRMP, and the timeliness of the works.

4.3 Reporting

The BFMC is required to report annually to the BFCC on its progress in implementing the bush fire risk management activities identified in this plan.

4.4 Performance Measurements

State wide performance measurements which are linked to the BFRMP have been identified by the BFCC. All BFMCs must use these to monitor and report on their success in reducing the bush fire risk in their BFMC area.

Appendices

Appendix 1 Community Participation Strategy

Appendix 2 Asset Register

Appendix 3 Treatment Register

Appendix 4 Maps 1 - 4

Appendix 1. Community Participation Strategy

Date	Target Audience	Method of Communication	Method of Notification	Key messages / purpose	Resources Required	Responsibility
24 May 2018	BFMC	Meeting	Email	Update progress of BFRMPStakeholder responsibilities	Presenter	NSWRFS
17 Sept 2018	BFMC Stakeholder (OEH)	Meeting	Telephone Email	Identify assetsDiscuss treatment options	2012 BFRMP	NSWRFS OEH
4 Oct 2018	BFMC	Meeting	Email	 Update progress of BFRMP Stakeholder responsibilities	Presenter	NSWRFS
4 Oct 2018	BFMC Stakeholder (Crown Lands)	Meeting	Telephone	Identify major areas of riskDiscuss treatment options	Risk Register	NSWRFS DL
18 Oct 2018	Cudgegong District Captains, Secretaries and Field Officers	Field Officers Meeting	Emails and correspondence	Introduce BFRMPsStakeholder contribution	PowerPoint presentation	NSWRFS
20 Nov 2018	LGA	SLA Meeting	Email	Introduce BFRMPsDiscuss treatment optionsStakeholder responsibilities	Draft asset register	NSWRFS
20 Nov 2018	Cudgegong District Senior Management Team	SMT Meeting	Email	Update progress of BFRMP and receive comment	Draft asset register	NSWRFS
Dec 2018	Clandulla Brigade Captain	Telephone	Telephone	Identify assetsDiscuss risks	RFS personnel	NSW RFS
18 Dec 2018	Ilford Brigade Captain	Meeting	In person	Identify assetsDiscuss risks	Risk Register	NSW RFS
26 Feb 2019	Cudgegong Group 2	Meeting	Telephone	Identify assetsDiscuss risksDiscuss treatment options	Risk Register	NSW RFS
4 Mar 2019	BFMC Stakeholder (OEH)	Meeting	Telephone	Discuss treatment options	Risk Register	NSW RFS OEH
7 Mar 2019	BFMC Stakeholder (Mudgee Aboriginal Land Council)	Meeting	Telephone	Update progress of BRFMPStakeholder contribution	Draft BFRMP Draft Asset Register	NSW RFS LALC
11 Mar 2019	RFS Senior volunteers	Meeting	Telephone & in person	Identify assetsDiscuss risksDiscuss treatment options	Risk Register	NSW RFS

12 Mar 2019	BFMC Stakeholder (Mudgee Aboriginal Land Council)	Telephone discussion	Telephone	Stakeholder contribution NSWRFS LALC
12 Mar 2019	BFMC Stakeholder (LGA)	Meeting	In person	• Stakeholder contribution Draft risk register NSW RFS
13 Mar 2019	Lawson Brigade Captain	Site visits	In person	Identify assetsDiscuss treatment optionsNSW RFS
18 Mar 2019	BFMC Stakeholder Crown Lands	Meeting	Telephone	• Stakeholder input Draft risk register NSW RFS Crown Land
20 Mar 2019	BFMC Stakeholder (LGA)	Meeting with section representatives	email	 Stakeholder input Draft asset & treatment registers NSW RFS
27 Mar 2019	BFMC Stakeholder (FCNSW)	Meeting	email	• Stakeholder input Draft risk NSW RFS register FCNSW
3-5 May 2019	BFMC stakeholders (OEH)	Emails	Telephone	 Stakeholder input Draft risk register and asset & treatment registers
17 April 2019	BFMC	Meeting	Email	 Present draft plan. Obtain endorsement for public exhibition Draft plan NSW RFS
17 Jun 2019 to 29 Jul 2019	Public	Displays	Print advertising Social media	Feedback to BFMC to prepare final BFRMP Printed Draft BFRMP NSW RFS

Appendix 2 Asset Register

ority Map ref No.	Asset type	Asset sub type	Asset name	Asset Location	LGA	Display area	Likelihood	Consequence		Treatment number
0	Environment Environment	Endangered Endangered	Phebalium bifidum Indigofera efoliata	Across entire LGA - unmapped Across entire LGA - unmapped	Mid-Western Regional Mid-Western Regional	NorthEast;NorthWest;SouthEast;SouthWest NorthEast;NorthWest;SouthEast;SouthWest	Likely Likely	Catastrophic Catastrophic	Extreme Extreme	
0	Environment	Endangered	Baeckea kandos	Across entire Lon - unmapped	Mid-Western Regional	SouthEast	Likely	Catastrophic	Extreme	
0	Cultural	Aboriginal Significance	Aboriginal sites of High Vulnerability	Across entire LGA - unmapped	Mid-Western Regional	NorthEast;NorthWest;SouthEast;SouthWest	Likely	Catastrophic	Extreme	
1	Human Settlement	Residential	Triangle Swamp Road Rural Development	Triangle Swamp Rd, Bocoble	Mid-Western Regional	SouthWest	Likely	Catastrophic	Extreme	2;4;9;20
2	Human Settlement	Residential	Clandulla village	Clandulla	Mid-Western Regional	SouthEast	Likely	Catastrophic	Extreme	5;6;7;2;11;15;17
3	Human Settlement Human Settlement	Residential Residential	Maiala Road Rural Development Pine Close Rural Development	Cooks Gap Pine Close & southern part of Cypress Dr Cooks Gap	Mid-Western Regional Mid-Western Regional	NorthWest NorthWest	Likely Likely	Catastrophic Catastrophic	Extreme Extreme	2;10;13;5;16;20 3;2;20;21
5	Human Settlement	Residential	Cypress Drive Rural Development	Cypress Drive Cooks Gap	Mid-Western Regional	NorthWest	Likely	Catastrophic	Extreme	2;3;20;27
6	Human Settlement	Residential	Totnes Rural Development	Totnes Valley	Mid-Western Regional	NorthEast	Likely	Catastrophic	Extreme	2;12;14
7	Human Settlement	Residential	Mogo Road Isolated Rural Properties	Mogo Road, Wollar	Mid-Western Regional	NorthEast	Likely	Catastrophic	Extreme	8;2;18;19;22;23;24;25;26
0	Environment	Endangered	Pultenaea sp. Olinda	Across entire LGA - unmapped	Mid-Western Regional	NorthEast;NorthWest;SouthEast;SouthWest	Almost certain	Major	Extreme	
0	Environment	Endangered	Pomaderris sericea	Across entire LGA - unmapped	Mid-Western Regional	NorthEast;NorthWest;SouthEast;SouthWest	Almost certain	Major	Extreme	10:20
9	Cultural Cultural	Non Indigenous Non Indigenous	Sandy Camp Hut Gowrie Hut	Wollemi NP	Mid-Western Regional Mid-Western Regional	NorthEast NorthEast	Almost certain Almost certain	Major Major	Extreme Extreme	19;28 28;19
10	Cultural	Non Indigenous	Nissen Hut	Goulburn River NP	Mid-Western Regional	NorthEast	Almost certain		Extreme	19;28
11	Human Settlement	Residential	Heffrons Hole Isolated Rural Properties	Surrounded by Wollemi NP	Mid-Western Regional	SouthEast	Almost certain	Major	Extreme	18;19
0	Human Settlement	Residential	Olinda Isolated Rural Properties		Mid-Western Regional	SouthEast	Likely	Major	Very High	2;44
0	Economic	Agricultural	Vineyards	Across entire LGA - unmapped	Mid-Western Regional	NorthEast;NorthWest;SouthEast;SouthWest	Likely	Major Major	Very High	2;48
0	Economic Environment	Infrastructure Endangered	Electricity Infrastructure (Transmission Lines & Towers) Leipoa ocellata	Across entire LGA - unmapped Across entire LGA - unmapped	Mid-Western Regional Mid-Western Regional	NorthEast;NorthWest;SouthEast;SouthWest NorthEast;NorthWest;SouthEast;SouthWest	Likely Likely	Major	Very High Very High	26
0	Environment	Endangered	Litoria booroolongensis	Norodo Grano Edit arimappoa	Mid-Western Regional	SouthWest	Likely	Major	Very High	
0	Environment	Vulnerable	Eucalyptus alligatrix subsp. alligatrix		Mid-Western Regional	NorthWest	Likely	Major	Very High	
0	Cultural	Aboriginal Significance	Hands on the Rock	Bobadeen Road Turill	Mid-Western Regional	NorthEast	Likely	Major	Very High	
0	Cultural	Aboriginal Significance	Aboriginal Sites of Moderate Vulnerability	Across entire LGA - unmapped	Mid-Western Regional	NorthEast;NorthWest;SouthEast;SouthWest	Likely	Major	Very High	
12	Human Settlement Economic	Residential Infrastructure	Riverlea Road Rural Development Mt.Misery Communications Site	Mullamuddy Mudgee	Mid-Western Regional Mid-Western Regional	SouthEast SouthWest	Likely Likely	Major Major	Very High Very High	2;34
14	Human Settlement	Residential	Wonga Roo Road Rural Development	Bungaba	Mid-Western Regional	NorthWest	Likely	Major	Very High	2:6
15	Human Settlement	Residential	Springwood Park Rural Development	Springwood Park Rd, Cope	Mid-Western Regional	NorthWest	Likely	Major		2;29;30;31;35;16;15
16	Human Settlement	Residential	Hargraves village	Hargraves	Mid-Western Regional	SouthWest	Likely	Major	Very High	38;2;21
17	Human Settlement	Residential	Kandos South Residential Area	Kandos	Mid-Western Regional	SouthEast	Likely	Major	Very High	
18	Human Settlement	Residential	Charbon village	Charbon	Mid-Western Regional	SouthWest	Likely	Major	Very High	36;16;39
20	Human Settlement Human Settlement	Residential Residential	Common Road Residential Area Charles, Roberts & Anderson Roads Rural Development	Grattai	Mid-Western Regional Mid-Western Regional	SouthWest SouthWest	Likely Likely	Major Major	Very High Very High	2;37;40;41;18;19;22
21	Human Settlement	Residential	Sawpit Road Residential Area	South Mudgee	Mid-Western Regional	SouthWest	Likely	Major	Very High	2;42;19;18
22	Economic	Infrastructure	Mt Bocoble Communications Site	Off Woorawa Road Bocoble	Mid-Western Regional	SouthWest	Likely	Major	Very High	32
23	Cultural	Other	Meroo Public Hall	Queens Pinch Road, Meroo	Mid-Western Regional	SouthWest	Likely	Major	Very High	43
24	Cultural	Other	Crudine Hall	1600 Crudine Road Crudine	Mid-Western Regional	SouthWest	Likely	Major	Very High	33
25	Cultural	Other	Cooks Gap Community Hall	1381 Spring Creek Road Yarrawonga	Mid-Western Regional	NorthWest	Likely	Major	Very High	33
27	Cultural Human Settlement	Other Residential	Bungaba - Community Hall Mt Vincent Road Isolated Rural Properties	1637 Blue Springs Road, Bungaba Mt Vincent Rd, Ilford to Vulcan Rd	Mid-Western Regional Mid-Western Regional	NorthWest SouthWest	Likely Likely	Major Major	Very High Very High	2
28	Human Settlement	Residential	Maitland Bar Road Isolated Rural Properties	Wit Vincent Nu, more to vulcan Nu	Mid-Western Regional	SouthEast	Likely	Major	Very High	2
29	Human Settlement	Residential	Uralba - Frog Rock Rural Development	Black Springs Rd, Uralba Lane, Bobadah, Springview, Hadabob areas	Mid-Western Regional	NorthWest	Likely	Major	Very High	2
30	Human Settlement	Residential	Nullo Mountain Isolated Rural Properties		Mid-Western Regional	SouthEast	Likely	Major	Very High	15;16;2;18;19;44;24;45;46;25
31	Economic	Infrastructure	Three Poles Communications Site		Mid-Western Regional	SouthWest	Likely	Major	Very High	32
32	Economic	Infrastructure	Coricudgy Communications Site		Mid-Western Regional	SouthEast	Likely	Major	Very High	15;44;28
3/	Human Settlement Human Settlement	Residential Residential	Dry Creek/ Upper Botobolar Isolated Rural Properties Running Stream Isolated Rural Properties	Razorback, New Olivers & Camerons Roads	Mid-Western Regional Mid-Western Regional	NorthEast SouthWest	Likely Likely	Major Major	Very High Very High	2
35	Economic	Infrastructure	Baldy Peak Communications Site	South East of Kandos	Mid-Western Regional	SouthEast	Likely	Major	Very High	43
36	Human Settlement	Residential	Moolarben Road Isolated Rural Properties	Moolarben	Mid-Western Regional	NorthEast	Likely	Major	Very High	
0	Economic	Tourist and Recreational	Goulburn River NP Camping Areas	Goulburn River NP	Mid-Western Regional	NorthEast	Almost certain	Moderate	Very High	
37	Human Settlement	Residential	Gulgong North Rural Development		Mid-Western Regional	NorthWest	Almost certain	Moderate	Very High	2;49
38	Economic Economic	Tourist and Recreational Tourist and Recreational	Dunns Swamp Camping & Visitor Area The Drip	Wollemi NP - Ganguddy visitor area Goulburn River NP	Mid-Western Regional Mid-Western Regional	SouthEast NorthEast	Almost certain Almost certain	Moderate Moderate	Very High	50;51;19;52;53;46;47 50:51
0	Human Settlement	Residential	Mudgee Western Interface	Goulbuili Nivei NF	Mid-Western Regional	SouthWest	Likely	Moderate	Very High High	54;57;39;19;18
0	Economic	Agricultural	General Farming Land	Across enture LGA - unmapped	Mid-Western Regional	NorthEast;NorthWest;SouthEast;SouthWest	Likely	Moderate	High	2
0	Economic	Infrastructure	Telstra Exchanges	Across entire LGA - unmapped	Mid-Western Regional	NorthEast;NorthWest;SouthEast;SouthWest	Likely	Moderate	High	43
0	Economic	Drinking Water Catchment	Windamere Dam	Cudgegong	Mid-Western Regional	SouthEast	Likely	Moderate	High	68
40	Cultural	Aboriginal Significance	Aboriginal Sites of Low Vulnerability	Across entire LGA - unmapped	Mid-Western Regional	NorthEast;NorthWest;SouthEast;SouthWest	Likely	Moderate	High	
41	Human Settlement Economic	Residential Infrastructure	Green Gully Rural Development Botobolar Communications Site	Green Gully Botobolar	Mid-Western Regional Mid-Western Regional	SouthWest SouthWest;SouthEast	Likely Likely	Moderate Moderate	High High	67
42	Economic	Mines	Glencore Ulan Coal Mines	3935 & 4505 Ulan Rd, Ulan	Mid-Western Regional	NorthEast	Likely	Moderate	High	66:44
43	Human Settlement	Residential	Ironbarks Road Rural Development	Kains Flat	Mid-Western Regional	NorthEast	Likely	Moderate	High	2;21;70
44	Human Settlement	Residential	Suzzane Road Rural Development	Tucklan	Mid-Western Regional	NorthWest	Likely	Moderate	High	2;19
45	Economic Cottlement	Infrastructure	Mudgee Tip and Recycling Centre	Hill End Rd Mudgee	Mid-Western Regional	SouthWest	Likely	Moderate	High	56;61
46	Human Settlement Human Settlement	Residential Special Fire Protection	Governor Road Rural Development Hargraves Public School	Governor Rd Stubbo	Mid-Western Regional Mid-Western Regional	NorthWest SouthWest	Likely Likely	Moderate Moderate	High High	15;2 38;21;65
48	Human Settlement Human Settlement	Residential	Wollar village	Hargraves Wollar	Mid-Western Regional	NorthEast	Likely	Moderate	High	2:21:44:22:62:38
49	Human Settlement	Residential	Lue village	Lue	Mid-Western Regional	SouthEast	Likely	Moderate	High	2;55;59;21
50	Human Settlement	Residential	Goolma village	Goolma	Mid-Western Regional	NorthWest	Likely	Moderate	High	2;38
51	Human Settlement	Residential	Turill village	Turill	Mid-Western Regional	NorthEast	Likely	Moderate	High	44;2
52	Cultural	Other	Eurunderee provisional school	Strikes Lane, Mudgee	Mid-Western Regional	NorthWest SouthWest-SouthEast	Likely	Moderate	High	43
53	Economic Human Settlement	Tourist and Recreational Residential	Cudgegong Waters Park Carramar Rural Development	Rylstone Carramar Road, Beela Road, Gulgong	Mid-Western Regional Mid-Western Regional	SouthWest;SouthEast NorthWest	Likely Likely	Moderate Moderate	High High	2
55	Human Settlement	Special Fire Protection	Ilford Public School	Lue	Mid-Western Regional	SouthWest	Likely	Moderate	High	65:43
56	Human Settlement	Special Fire Protection	Goolma Public School	Goolma	Mid-Western Regional	NorthWest	Likely	Moderate	High	65;43;38
57	Cultural	Non Indigenous	The camp tree	Wilbertree Rd Mudgee	Mid-Western Regional	SouthWest	Likely	Moderate	High	33
58	Human Settlement	Residential	Kandos East Residential Area	Kandos Township	Mid-Western Regional	SouthEast	Likely	Moderate	High	39
59	Human Settlement Human Settlement	Residential Residential	Rylstone Rural Development Pinnacle Swamp Rural Development	North West of Rylstone, Panorama Court, Calderwood Road, McLachlan Street	Mid-Western Regional Mid-Western Regional	SouthEast SouthEast	Likely Likely	Moderate Moderate	High High	60;15;2
61	Human Settlement Human Settlement	Residential	Triamble & Research Roads Rural Development		Mid-Western Regional	SouthWest	Likely	Moderate	High	2
62	Human Settlement	Residential	Ridge, Winchester & Wyaldra Rural Development	Ridge Rd, Winchester Cres, Wyaldra Lane, Nimoola Rd Cooks Gap	Mid-Western Regional	NorthWest	Likely	Moderate	High	2;69
63	Human Settlement	Residential	Yarrawonga Rural Development	Yarrawonga Rd & Spring Ck Rd at Cooks Gap	Mid-Western Regional	NorthWest	Likely	Moderate	High	58;2;20;21;71
64	Human Settlement	Other	Ulan Public School (NSP)	Main Street Ulan	Mid-Western Regional	NorthEast	Likely	Moderate	High	64
165	Human Settlement	Other	Lue Road Bus Stop (NSP)	Swanston Street Lue	Mid-Western Regional	SouthEast	Likely	Moderate	High	63
67	Human Settlement	Other	Cooyal RFS Station (NSP)	Cooyal RFS shed, Wollar Rd Cooyal	Mid-Western Regional	NorthWest	Likely	Moderate Moderate	High High	63
68	Human Settlement Human Settlement	Other Other	Goolma Tennis Courts (NSP) Mullamuddy RFS Station (NSP)	Goolma Road Goolma RFS shed corner of Queens Pinch Road & Horse Flat Lane	Mid-Western Regional Mid-Western Regional	NorthWest SouthWest	Likely Likely	Moderate Moderate	High High	63
69	Economic	Tourist and Recreational	Bushlands Tourist Park Windeyer	Windeyer Road Windeyer	Mid-Western Regional	SouthWest	Likely	Moderate	High	65
70	Economic	Infrastructure	Bald Mountain Communications Site	Bylong Valley Way Rylstone	Mid-Western Regional	SouthEast	Likely	Moderate	High	67
71	Economic	Infrastructure	Ulan Mine Communications Site	Ulan NSW	Mid-Western Regional	NorthEast	Likely	Moderate	High	67
72	Economic	Tourist and Recreational	Putta Bucca Wetlands	Putta Bucca Road Mudgee	Mid-Western Regional	SouthWest	Likely	Moderate	High	56
173	Economic	Infrastructure	Mudgee Sewage Treatment Plant	33 Blain Road Caerleon	Mid-Western Regional	SouthWest NorthWest	Likely	Moderate	High	56
74	Economic	Infrastructure Infrastructure	Gulgong Sewage Treatment Plant Gulgong Water Treatment Plant	107 Spring Creek Road Gulgong 52 Shepherds Lane Gulgong	Mid-Western Regional Mid-Western Regional	NorthWest NorthWest	Likely Likely	Moderate Moderate	High High	56
74	Economic			102 Griophicius Laire Guigoria	Innia-AACSICIII LIGUIIII	procession	LINCIY	INTOGETAGE	progn	100
74 75 76	Economic Economic			4 Tongbong Street Rylstone	Mid-Western Regional	SouthEast	Likely	Moderate	High	156
74 75 76 77	Economic Economic Economic	Infrastructure Mines	Rylstone Water Treatment Plant Moolarben Coal Mine	4 Tongbong Street Rylstone Ulan	Mid-Western Regional Mid-Western Regional	SouthEast NorthEast	Likely Likely	Moderate Moderate	High High	56 66;44

3A 79	Economic	Commercial	Sibelco Australia Charbon	Charbon Road Charbon	Mid-Western Regional	SouthEast	Likelv	Moderate	High	66
3A 80	Economic	Mines	Bowdens Silver Mine	68 Maloneys Road Lue	Mid-Western Regional	SouthEast	Likely	Moderate	High	66
3A 81	Economic	Tourist and Recreational	Windamere Regional Shooting Complex	Castlereagh Highway	Mid-Western Regional	SouthWest	Likely	Moderate	High	43
3A 82	Cultural	Other	Olinda Public Hall	Off Nullo Mountain Road	Mid-Western Regional	SouthEast	Likely	Moderate		43
3A 83	Cultural	Other	Ilford Community Hall	Ilford Hall Road, Ilford	Mid-Western Regional	SouthWest	Likely	Moderate	High	43
3A 84	Cultural	Other	Grattai CWA Hall	6 Windeyer Road Grattai	Mid-Western Regional	SouthWest	Likely	Moderate	High	43
3A 85							Likely			43
0,1	Economic	Tourist and Recreational	Scouts NSW - Camp Cudgegong	Cudgegong Road	Mid-Western Regional	SouthEast		Moderate	High	43
3A 86	Economic	Infrastructure	Beryl Solar Farm	Beryl Road, Beryl	Mid-Western Regional	NorthWest	Likely	Moderate	High	00
3A 87	Human Settlement	Residential	Yarrabin Road Rural Properties	Yarrabin Road, Endacotts Lane to Rockford Lane	Mid-Western Regional	SouthWest	Likely	Moderate	High	2
3A 88	Human Settlement	Residential	Piambong Rural Development		Mid-Western Regional	SouthWest	Likely	Moderate	High	2
3A 89	Human Settlement	Residential	Rylstone South West Rural Development			SouthEast	Likely	Moderate	High	2
3A 90	Human Settlement	Residential	St Fillans - Lowes Peak Rural Development		Mid-Western Regional	NorthWest	Likely	Moderate	High	2
3A 91	Human Settlement	Residential	Bara Rural Development		Mid-Western Regional	SouthEast	Likely	Moderate	High	2
3A 92	Economic	Mines	Kepco Bylong Valley Coal Mine	Bylong	Mid-Western Regional	NorthEast	Likely	Moderate	High	66;44;23;24
3A 93	Human Settlement	Residential	Greenhills Lane Isolated Rural Properties	Turill	Mid-Western Regional	NorthEast	Likely	Moderate	High	2;46
3A 94	Human Settlement	Residential	Durridgere Road Isolated Rural Properties	Turill		NorthEast	Likelv	Moderate	High	22;2;44;45;46
3A 95	Human Settlement	Residential	Cooyal Rural Development	Cooyal		NorthEast	Likelv	Moderate	High	2;53
3A 96	Human Settlement	Residential	Brogans Creek Isolated Rural Properties	Cooyan		SouthEast	Likely	Moderate	High	23;22
3A 97	Economic	Commercial Forest	Private Plantations	Running Stream		SouthEast	Likely	Moderate	High	66
3A 98	Human Settlement	Residential	Bocoble Rd	Turning Oroun	Mid-Western Regional	SouthWest	Likely	Moderate	High	2
4 0	Human Settlement	Residential				NorthEast	Unlikelv	Maior	Medium	77
4 0			Kains Flat Rural Development	Detableles Deed Detables				Minor		111
4 0	Human Settlement	Residential	Botobolar Rural Development	Botoblolar Road Botobolar	Mid-Western Regional	SouthEast	Likely		Medium	00
4 0	Human Settlement	Residential	Mudgee North, East, & South East Urban Interface	Mudgee	Mid-Western Regional	SouthWest	Likely	Minor	Medium	39
4 0	Human Settlement	Residential	Rylstone township	Rylstone		SouthEast	Likely	Minor	Medium	72
4 0	Economic	Infrastructure	Electricity Substations	Across Entire LGA - unmapped		NorthEast;NorthWest;SouthEast;SouthWest	Unlikely	Major	Medium	43
[4 0	Economic	Drinking Water Catchment	Rylstone	Cox's Creek Rd.Rylstone		SouthEast	Likely	Minor	Medium	
4 99	Human Settlement	Residential	Running Stream village	Running Stream	Mid-Western Regional	SouthWest	Likely	Minor	Medium	
4 100	Human Settlement	Residential	Bylong village & Rural Properties	Bylong		NorthEast	Likely	Minor	Medium	23;24
4 101	Human Settlement	Residential	Birriwa village	Birriwa		NorthWest	Likely	Minor	Medium	
4 102	Human Settlement	Residential	Ulan village	Ulan		NorthEast	Likelv	Minor	Medium	
4 103	Economic	Infrastructure	Aviation Beacons	Around hills of Mudgee		SouthWest;NorthWest;SouthEast	Likely	Minor	Medium	
4 104	Human Settlement	Residential	Wyoming Road Rural Development	Wyoming Road & Lane, Gulgong		NorthWest	Likely	Minor	Medium	
4 105	Human Settlement	Residential	Rathdowney Rural Development	Wyoning Road & Earle, Guigong	Mid-Western Regional	SouthEast	Likely	Minor	Medium	
				Calayanda Lana Mydesa						
4 106	Human Settlement	Special Fire Protection	Gowrie Early Education & Care Centre	Saleyards Lane Mudgee	Mid-Western Regional	SouthWest	Unlikely	Major	Medium	
4 107	Human Settlement	Residential	Caerleon Residential Area	Hill End Rd Mudgee	Mid-Western Regional	SouthWest	Likely	Minor	Medium	
4 108	Human Settlement	Other	288 Riverlea Road (NSP)	288 Riverlea Rd Riverlea		SouthEast	Unlikely	Major	Medium	73
4 109	Economic	Commercial	Orica Explosives Plant	Ulan Road Ulan		NorthEast	Likely	Minor	Medium	66
4 110	Economic	Tourist and Recreational	Mudgee Pistol Club	Hill End Rd Mudgee	Mid-Western Regional	SouthWest	Likely	Minor	Medium	
4 111	Economic	Commercial	Mudgee Regional Saleyards	61 Abattoirs Road Mudgee	Mid-Western Regional	SouthWest	Unlikely	Major	Medium	
4 112	Economic	Commercial	Australian Rural Education Centre (AREC)	267 Ulan Road Mudgee	Mid-Western Regional	SouthWest	Unlikely	Major	Medium	
4 113	Economic	Tourist and Recreational	Glen Willow Regional Sports Complex	Pitts Lane Mudgee	Mid-Western Regional	SouthWest	Unlikely	Major	Medium	
4 114	Human Settlement	D								_,
17 1117		l Residential	IPutta Bucca Residential Area		Mid-Western Regional	SouthWest	Likelv	Minor	Medium	174 I
		Residential Residential	Putta Bucca Residential Area Burrundulla & Mt Frome Rural Development			SouthWest SouthEast				75
4 115	Human Settlement	Residential	Burrundulla & Mt Frome Rural Development		Mid-Western Regional	SouthEast	Likely	Minor	Medium	74 75 76
4 115 4 116	Human Settlement Human Settlement	Residential Residential	Burrundulla & Mt Frome Rural Development Spring Flat Rural Development	Fast of Bylong Surrounded by NP	Mid-Western Regional Mid-Western Regional	SouthEast SouthWest	Likely Likely	Minor Minor	Medium Medium	75 76
4 115 4 116 4 117	Human Settlement Human Settlement Human Settlement	Residential Residential Residential	Burrundulla & Mt Frome Rural Development Spring Flat Rural Development Murrumbo Isolated Rural Properties	East of Bylong. Surrounded by NP	Mid-Western Regional Mid-Western Regional Mid-Western Regional	SouthEast SouthWest NorthEast	Likely Likely Possible	Minor Minor Moderate	Medium Medium Medium	74 75 76 18;19;45
4 115 4 116	Human Settlement Human Settlement Human Settlement Economic	Residential Residential Residential Mines	Burrundulla & Mt Frome Rural Development Spring Flat Rural Development Murrumbo Isolated Rural Properties Ulan Stone (Quarry)	Main St Ulan	Mid-Western Regional Mid-Western Regional Mid-Western Regional Mid-Western Regional	SouthEast SouthWest NorthEast NorthEast	Likely Likely Possible Likely	Minor Minor Moderate Minor	Medium Medium Medium Medium	75 76
4 115 4 116 4 117	Human Settlement Human Settlement Human Settlement Economic Human Settlement	Residential Residential Residential Mines Residential	Burrundulla & Mt Frome Rural Development Spring Flat Rural Development Murrumbo Isolated Rural Properties Ulan Stone (Quarry) Ilford Village	Main St Ulan Ilford	Mid-Western Regional Mid-Western Regional Mid-Western Regional Mid-Western Regional Mid-Western Regional	SouthEast SouthWest NorthEast NorthEast SouthWest	Likely Likely Possible Likely Unlikely	Minor Minor Moderate Minor Moderate	Medium Medium Medium Medium Low	75 76
4 115 4 116 4 117 4 118 NA 0 NA 0	Human Settlement Human Settlement Human Settlement Economic Human Settlement Cultural	Residential Residential Residential Mines Residential Other	Burrundulla & Mt Frome Rural Development Spring Flat Rural Development Murrumbo Isolated Rural Properties Ulan Stone (Quarry) Ilford Village Botobolar Church	Main St Ulan Ilford Botobolar	Mid-Western Regional	SouthEast SouthWest NorthEast NorthEast SouthWest NorthEast	Likely Likely Possible Likely Unlikely Unlikely	Minor Minor Moderate Minor Moderate Minor Moderate Minor	Medium Medium Medium Medium Low Low	75 76
4 115 4 116 4 117 4 117 4 118 NA 0 NA 0 NA 119	Human Settlement Human Settlement Human Settlement Economic Human Settlement Cultural Human Settlement	Residential Residential Residential Residential Mines Residential Other Residential	Burrundulla & Mt Frome Rural Development Spring Flat Rural Development Murrumbo Isolated Rural Properties Ulan Stone (Quarry) Ilford Village Botobolar Church Beragoo Rural Development	Main St Ulan Illford Botobolar Beragoo & Honners Rd, Grattai	Mid-Western Regional	SouthEast SouthWest NorthEast NorthEast SouthWest NorthEast SouthWest SouthWest SouthWest	Likely Likely Possible Likely Unlikely Unlikely Unlikely	Minor Minor Moderate Minor Moderate Minor Moderate Minor Moderate	Medium Medium Medium Medium Low Low Low	75 76 18;19;45
4 115 4 116 4 117 4 118 NA 0 NA 0 NA 119 NA 120	Human Settlement Human Settlement Human Settlement Economic Human Settlement Cultural Human Settlement Human Settlement	Residential Residential Residential Mines Residential Other Residential Residential Residential	Burrundulla & Mt Frome Rural Development Spring Flat Rural Development Murrumbo Isolated Rural Properties Ulan Stone (Quarry) Ilford Village Botobolar Church Beragoo Rural Development Montaza Rural Properties	Main St Ulan Illford Botobolar Beragoo & Honners Rd, Grattai Tallawang	Mid-Western Regional	SouthEast SouthWest NorthEast NorthEast SouthWest NorthEast SouthWest NorthEast SouthWest NorthWest	Likely Likely Possible Likely Unlikely Unlikely Unlikely Unlikely Unlikely	Minor Minor Moderate Minor Moderate Minor Moderate Minor Moderate Moderate Moderate	Medium Medium Medium Medium Low Low Low Low Low	75 76 18;19;45
4 115 4 116 4 117 4 118 NA 0 NA 0 NA 119 NA 120 NA 121	Human Settlement Human Settlement Human Settlement Economic Human Settlement Cultural Human Settlement Human Settlement Human Settlement Human Settlement	Residential Residential Residential Residential Mines Residential Other Residential	Burrundulla & Mt Frome Rural Development Spring Flat Rural Development Murrumbo Isolated Rural Properties Ulan Stone (Quarry) Ilford Village Botobolar Church Beragoo Rural Development Montaza Rural Properties Gulgong Urban Interface	Main St Ulan Illford Botobolar Beragoo & Honners Rd, Grattai Tallawang Gulgong	Mid-Western Regional	SouthEast SouthWest NorthEast NorthEast SouthWest NorthEast SouthWest NorthEast SouthWest NorthWest NorthWest NorthWest	Likely Likely Possible Likely Unlikely Unlikely Unlikely Unlikely Unlikely Unlikely	Minor Minor Moderate Minor Moderate Minor Moderate Minor Moderate Moderate Minor	Medium Medium Medium Medium Low Low Low	75 76 18;19;45
4 115 4 116 4 117 4 118 NA 0 NA 0 NA 119 NA 120	Human Settlement Human Settlement Human Settlement Economic Human Settlement Cultural Human Settlement Human Settlement	Residential Residential Residential Mines Residential Other Residential Residential Residential	Burrundulla & Mt Frome Rural Development Spring Flat Rural Development Murrumbo Isolated Rural Properties Ulan Stone (Quarry) Ilford Village Botobolar Church Beragoo Rural Development Montaza Rural Properties	Main St Ulan Illford Botobolar Beragoo & Honners Rd, Grattai Tallawang	Mid-Western Regional	SouthEast SouthWest NorthEast NorthEast SouthWest NorthEast SouthWest NorthEast SouthWest NorthWest	Likely Likely Possible Likely Unlikely Unlikely Unlikely Unlikely Unlikely	Minor Minor Moderate Minor Moderate Minor Moderate Minor Moderate Moderate Moderate	Medium Medium Medium Medium Low Low Low Low Low	75 76 18;19;45
4 115 4 116 4 117 4 118 NA 0 NA 0 NA 119 NA 120 NA 121	Human Settlement Human Settlement Human Settlement Economic Human Settlement Cultural Human Settlement Human Settlement Human Settlement Human Settlement	Residential Residential Residential Mines Residential Other Residential Residential Residential Residential Residential Residential Residential Residential Residential	Burrundulla & Mt Frome Rural Development Spring Flat Rural Development Murrumbo Isolated Rural Properties Ulan Stone (Quarry) Ilford Village Botobolar Church Beragoo Rural Development Montaza Rural Properties Gulgong Urban Interface Windeyer village Pyramul village	Main St Ulan Illford Botobolar Beragoo & Honners Rd, Grattai Tallawang Gulgong	Mid-Western Regional	SouthEast SouthWest NorthEast NorthEast SouthWest NorthEast SouthWest NorthEast SouthWest NorthWest NorthWest NorthWest	Likely Likely Possible Likely Unlikely Unlikely Unlikely Unlikely Unlikely Unlikely	Minor Minor Moderate Minor Moderate Minor Moderate Minor Moderate Moderate Minor	Medium Medium Medium Medium Low Low Low Low Low Low Low Low	75 76 18;19;45
4 115 4 116 4 117 4 118 NA 0 NA 0 NA 119 NA 120 NA 121 NA 122	Human Settlement Human Settlement Human Settlement Economic Human Settlement Cultural Human Settlement Human Settlement Human Settlement Human Settlement Human Settlement Human Settlement	Residential Residential Residential Mines Residential Other Residential Residential Residential Residential Residential Residential Residential Residential Residential	Burrundulla & Mt Frome Rural Development Spring Flat Rural Development Murrumbo Isolated Rural Properties Ulan Stone (Quarry) Ilford Village Botobolar Church Beragoo Rural Development Montaza Rural Properties Gulgong Urban Interface Windeyer village Pyramul village	Main St Ulan Illford Botobolar Beragoo & Honners Rd, Grattai Tallawang Gulqong Windeyer	Mid-Western Regional	SouthEast SouthWest NorthEast NorthEast SouthWest NorthEast SouthWest NorthEast SouthWest NorthWest NorthWest SouthWest SouthWest SouthWest SouthWest SouthWest	Likely Possible Likely Possible Likely Unlikely Unlikely Unlikely Unlikely Unlikely Unlikely Possible Unlikely	Minor Minor Moderate Minor Moderate Minor Moderate Minor Moderate Moderate Moderate Moderate Moderate Minor Moderate	Medium Medium Medium Medium Low Low Low Low Low Low Low Low Low	75 76 18;19;45
4 115 4 116 4 117 4 118 NA 0 NA 0 NA 119 NA 120 NA 121 NA 122 NA 122	Human Settlement Human Settlement Human Settlement Economic Human Settlement Cultural Human Settlement Human Settlement Human Settlement Human Settlement Human Settlement	Residential Residential Residential Residential Mines Residential Other Residential Residential Residential Residential Residential	Burrundulla & Mt Frome Rural Development Spring Flat Rural Development Murrumbo Isolated Rural Properties Ulan Stone (Quarry) Ilford Village Botobolar Church Beragoo Rural Development Montaza Rural Properties Gulgong Urban Interface Windeyer village	Main St Ulan Illford Botobolar Beragoo & Honners Rd, Grattai Tallawang Gulgong Windeyer Pyramul	Mid-Western Regional	SouthEast SouthWest NorthEast NorthEast SouthWest NorthEast SouthWest SouthWest NorthWest SouthWest NorthWest SouthWest SouthWest SouthWest SouthWest SouthWest SouthWest	Likely Likely Possible Likely Unlikely	Minor Minor Moderate Minor Moderate Minor Moderate Minor Moderate Moderate Moderate Moderate Moderate Moderate Moderate Moderate	Medium Medium Medium Medium Low	75 76 18;19;45
4 115 4 116 4 117 4 118 NA 0 NA 119 NA 120 NA 121 NA 122 NA 122 NA 123 NA 124	Human Settlement Human Settlement Human Settlement Economic Human Settlement Cultural Human Settlement	Residential Residential Residential Residential Mines Residential Other Residential Residential Residential Residential Residential Residential Residential Special Fire Protection Special Fire Protection	Burrundulla & Mt Frome Rural Development Spring Flat Rural Development Murrumbo Isolated Rural Properties Ulan Stone (Quarry) Ilford Village Botobolar Church Beragoo Rural Development Montaza Rural Properties Gulgong Urban Interface Windeyer village Pyramul village Wollar Public School Ulan Public School	Main St Ulan Illford Botobolar Beragoo & Honners Rd, Grattai Tallawang Gulgong Windeyer Pyramul Wollar	Mid-Western Regional	SouthEast SouthWest NorthEast NorthEast SouthWest NorthEast SouthWest NorthWest NorthWest SouthWest SouthWest NorthWest NorthWest SouthWest SouthWest NorthWest NorthHeast	Likely Likely Possible Likely Unlikely	Minor Minor Moderate Minor Moderate Minor Moderate Minor Moderate Moderate Moderate Minor Moderate Minor Moderate Minor Moderate Minor Moderate Moderate Moderate Moderate	Medium Medium Medium Medium Low	75 76 18;19;45
4 115 4 116 4 117 4 118 NA 0 NA 119 NA 120 NA 121 NA 122 NA 123 NA 124 NA 125 NA 126	Human Settlement Human Settlement Human Settlement Economic Human Settlement Cultural Human Settlement	Residential Residential Residential Mines Residential Mines Residential Other Residential	Burrundulla & Mt Frome Rural Development Spring Flat Rural Development Murrumbo Isolated Rural Properties Ulan Stone (Quarry) Ilford Village Botobolar Church Beragoo Rural Development Montaza Rural Properties Gulgong Urban Interface Windeyer village Pyramul village Wollar Public School Ulan Public School Lue Public School	Main St Ulan Illford Botobolar Beragoo & Honners Rd, Grattai Tallawang Gulgong Windeyer Pyramul Wollar Ulan Lue	Mid-Western Regional	SouthEast SouthWest NorthEast NorthEast NorthEast SouthWest NorthEast SouthWest SouthWest NorthWest SouthWest NorthWest SouthWest NorthEast SouthWest SouthWest SouthWest SouthWest SouthWest SouthWest SouthWest SouthWest	Likely Likely Possible Likely Unlikely	Minor Minor Minor Moderate Minor Moderate Minor Moderate Minor Moderate	Medium Medium Medium Medium Low	75 76 18;19;45
4 115 4 116 4 117 4 118 NA 0 NA 0 NA 119 NA 120 NA 121 NA 122 NA 122 NA 123 NA 124 NA 125 NA 126 NA 126 NA 127	Human Settlement Human Settlement Human Settlement Economic Human Settlement Cultural Human Settlement Cultural	Residential Residential Residential Mines Residential Other Residential	Burrundulla & Mt Frome Rural Development Spring Flat Rural Development Murrumbo Isolated Rural Properties Ulan Stone (Quarry) Ilford Villaqe Botobolar Church Beragoo Rural Development Montaza Rural Properties Gulgong Urban Interface Windeyer village Pyramul village Pyramul village Wollar Public School Ulan Public School Lue Public School Havilah Church & Cemetery	Main St Ulan Illford Botobolar Beragoo & Honners Rd, Grattai Tallawang Gulgong Windeyer Pyramul Wollar Ulan Lue Havilah	Mid-Western Regional	SouthEast SouthWest NorthEast NorthEast SouthWest NorthEast SouthWest NorthEast SouthWest NorthWest NorthWest SouthWest NorthWest NorthWest SouthWest SouthWest SouthWest SouthWest SouthWest SouthWest SouthWest SouthWest SouthEast SouthEast SouthEast	Likely Likely Possible Likely Unlikely	Minor Minor Moderate Minor Moderate Minor Moderate	Medium Medium Medium Medium Medium Low	75 76 18;19;45
4 115 4 116 4 117 4 118 NA 0 NA 0 NA 119 NA 120 NA 121 NA 122 NA 123 NA 124 NA 125 NA 126 NA 126 NA 127 NA 127 NA 128	Human Settlement Human Settlement Human Settlement Economic Human Settlement Cultural Human Settlement Cultural	Residential Residential Residential Residential Mines Residential Other Residential Residential Residential Residential Residential Residential Residential Special Fire Protection Special Fire Protection Other Other	Burrundulla & Mt Frome Rural Development Spring Flat Rural Development Murrumbo Isolated Rural Properties Ulan Stone (Quarry) Ilford Village Botobolar Church Beragoo Rural Development Montaza Rural Properties Gulgong Urban Interface Windeyer village Pyramul village Wollar Public School Ulan Public School Lue Public School Havilah Church & Cemetery Mudgee Cemetery	Main St Ulan Illford Botobolar Beragoo & Honners Rd, Grattai Tallawang Gulgong Windeyer Pyramul Wollar Ulan Lue Havilah Ulan Road, Mudgee	Mid-Western Regional	SouthEast SouthWest NorthEast NorthEast SouthWest NorthEast SouthWest NorthWest NorthWest NorthWest NorthWest NorthWest SouthWest SouthWest SouthWest SouthEast NorthEast SouthEast SouthEast SouthEast SouthWest SouthWest	Likely Likely Possible Likely Unlikely	Minor Minor Moderate Minor Moderate Minor Moderate Minor Moderate Moderate Minor Moderate Moderate Minor Moderate	Medium Medium Medium Medium Low	75 76 18;19;45
4 115 4 116 4 117 4 118 NA 0 NA 119 NA 120 NA 121 NA 122 NA 122 NA 123 NA 124 NA 125 NA 126 NA 126 NA 127 NA 128 NA 128 NA 128	Human Settlement Human Settlement Human Settlement Economic Human Settlement Cultural Human Settlement Cultural Cultural	Residential Residential Residential Mines Residential Mines Residential Other Residential Opecial Fire Protection Special Fire Protection Other Other	Burrundulla & Mt Frome Rural Development Spring Flat Rural Development Murrumbo Isolated Rural Properties Ulan Stone (Quarry) Ilford Village Botobolar Church Beragoo Rural Development Montaza Rural Properties Gulgong Urban Interface Windever village Pyramul village Wollar Public School Ulan Public School Lue Public School Havilah Church & Cemetery Mudgee Cemetery Gulgong Cemetery	Main St Ulan Ilford Botobolar Beragoo & Honners Rd, Grattai Tallawang Gulgong Windeyer Pyramul Wollar Ulan Lue Havilah Ulan Road, Mudgee Castlereigh Hwy, Gulgong	Mid-Western Regional	SouthEast SouthWest NorthEast NorthEast NorthEast SouthWest NorthEast SouthWest SouthWest NorthWest SouthWest SouthWest SouthWest SouthWest SouthWest SouthWest SouthEast SouthEast SouthEast SouthEast SouthEast SouthEast SouthEast NorthEast NorthEast	Likely Likely Possible Likely Unlikely	Minor Minor Minor Moderate Minor Moderate Minor Moderate Minor Moderate Moderate Minor Moderate	Medium Medium Medium Medium Low	75 76 18;19;45
4 115 4 116 4 117 4 118 NA 0 NA 119 NA 120 NA 121 NA 122 NA 123 NA 124 NA 125 NA 125 NA 126 NA 127 NA 128 NA 129 NA 130	Human Settlement Human Settlement Human Settlement Economic Human Settlement Cultural Human Settlement Cultural Cultural Cultural Cultural	Residential Residential Residential Mines Residential Mines Residential Other Residential Other Other Other	Burrundulla & Mt Frome Rural Development Spring Flat Rural Development Murrumbo Isolated Rural Properties Ulan Stone (Quarry) Ilford Villaqe Botobolar Church Beragoo Rural Development Montaza Rural Properties Gulgong Urban Interface Windever village Pyramul village Pyramul village Wollar Public School Ulan Public School Lue Public School Havilah Church & Cemetery Mudgee Cemetery Gulgong Cemetery Cudgegong General Cemetery	Main St Ulan Illford Botobolar Beragoo & Honners Rd, Grattai Tallawang Gulgong Windeyer Pyramul Wollar Ulan Lue Havilah Ulan Road, Mudgee Castlereigh Hwy, Gulgong Foreshores of Windemere Dam	Mid-Western Regional	SouthEast SouthWest NorthEast NorthEast NorthEast SouthWest NorthEast SouthWest SouthWest NorthWest SouthWest NorthWest SouthWest SouthWest SouthWest SouthWest SouthWest SouthWest SouthWest SouthWest SouthWest SouthEast	Likely Likely Possible Likely Unlikely	Minor Minor Minor Moderate Minor Moderate Minor Moderate Minor Moderate	Medium Medium Medium Medium Low	75 76 18;19;45
4 115 4 116 4 117 4 118 NA 0 NA 0 NA 119 NA 120 NA 121 NA 122 NA 123 NA 124 NA 125 NA 126 NA 126 NA 127 NA 128 NA 128 NA 129 NA 129 NA 129 NA 129 NA 129 NA 130 NA 131	Human Settlement Human Settlement Human Settlement Economic Human Settlement Cultural Human Settlement Cultural Cultural Cultural Cultural Cultural	Residential Residential Residential Residential Residential Other Residential Residential Residential Residential Residential Residential Residential Residential Special Fire Protection Special Fire Protection Special Fire Protection Other Other Other Other	Burrundulla & Mt Frome Rural Development Spring Flat Rural Development Murrumbo Isolated Rural Properties Ulan Stone (Quarry) Ilford Village Botobolar Church Beragoo Rural Development Montaza Rural Properties Gulgong Urban Interface Windeyer village Pyramul village Wollar Public School Ulan Public School Lue Public School Lue Public School Havilah Church & Cemetery Mudgee Cemetery Gulgong General Cemetery Tannabutta Cemetery Tannabutta Cemetery	Main St Ulan Illford Botobolar Beragoo & Honners Rd, Grattai Tallawang Gulgong Windeyer Pyramul Wollar Ulan Lue Havilah Ulan Road, Mudgee Castlereigh Hwy, Gulgong Foreshores of Windemere Dam Castlereagh Hwy, Apple Tree Flat	Mid-Western Regional	SouthEast SouthWest NorthEast NorthEast NorthEast SouthWest NorthEast SouthWest NorthWest NorthWest NorthWest SouthWest SouthWest SouthWest SouthWest SouthWest SouthWest SouthWest SouthWest SouthWest NorthEast NorthEast NorthEast SouthEast SouthWest;SouthEast SouthWest;SouthEast SouthWest SouthEast	Likely Likely Possible Likely Unlikely	Minor Minor Moderate Minor Moderate Minor Moderate Minor Moderate Moderate Minor Moderate Minor Minor Minor	Medium Medium Medium Medium Low	75 76 18;19;45
4 115 4 116 4 117 4 118 NA 0 NA 119 NA 120 NA 121 NA 122 NA 122 NA 122 NA 123 NA 124 NA 125 NA 126 NA 127 NA 128 NA 128 NA 129 NA 129 NA 129 NA 129 NA 121	Human Settlement Human Settlement Human Settlement Economic Human Settlement Cultural Human Settlement Cultural Cultural Cultural Cultural Cultural Cultural Cultural Cultural Economic	Residential Residential Residential Mines Residential Mines Residential Other Residential Opecial Fire Protection Special Fire Protection Special Fire Protection Other Other Other Other Other Other	Burrundulla & Mt Frome Rural Development Spring Flat Rural Development Murrumbo Isolated Rural Properties Ulan Stone (Quarry) Ilford Village Botobolar Church Beragoo Rural Development Montaza Rural Properties Gulgong Urban Interface Windeyer village Pyramul village Pyramul village Wollar Public School Ulan Public School Lue Public School Lue Public School Havilah Church & Cemetery Mudgee Cemetery Gulgong Cemetery Cudgegong General Cemetery Tannabutta Cemetery Clarkes Stone Quarry	Main St Ulan Ilford Botobolar Beragoo & Honners Rd, Grattai Tallawang Gulgong Windeyer Pyramul Wollar Ulan Lue Havilah Ulan Road, Mudgee Castlereigh Hwy, Gulgong Foreshores of Windemere Dam Castlereagh Hwy, Apple Tree Flat Rylstone area	Mid-Western Regional	SouthEast SouthWest NorthEast NorthEast NorthEast SouthWest NorthEast SouthWest SouthWest NorthWest SouthWest NorthWest SouthWest SouthWest SouthWest SouthWest SouthWest SouthWest SouthEast SouthEast SouthEast SouthEast SouthEast SouthEast SouthWest SouthWest SouthWest SouthWest SouthEast	Likely Likely Possible Likely Possible Likely Unlikely	Minor Minor Minor Moderate Minor Moderate Minor Moderate Minor Moderate Minor Moderate Minor Minor Minor Minor	Medium Medium Medium Medium Low	75 76 18;19;45
4 115 4 116 4 117 4 118 NA 0 NA 10 NA 119 NA 120 NA 121 NA 122 NA 123 NA 124 NA 125 NA 126 NA 126 NA 127 NA 128 NA 128 NA 129 NA 130 NA 131 NA 132 NA 131 NA 132 NA 133	Human Settlement Human Settlement Human Settlement Economic Human Settlement Cultural Human Settlement Cultural Economic Economic	Residential Residential Residential Mines Residential Mines Residential Other Residential Other Protection Other Other Other Other Mines Mines	Burrundulla & Mt Frome Rural Development Spring Flat Rural Development Murrumbo Isolated Rural Properties Ulan Stone (Quarry) Ilford Villaqe Botobolar Church Beragoo Rural Development Montaza Rural Properties Gulgong Urban Interface Windever village Pyramul village Pyramul village Wollar Public School Ulan Public School Lue Public School Havilah Church & Cemetery Mudgee Cemetery Gulgong Cemetery Cudgegong General Cemetery Tannabutta Cemetery Clarkes Stone Quarry MDL Mudgee Dolomite & Lime	Main St Ulan Illford Botobolar Beragoo & Honners Rd, Grattai Tallawang Gulgong Windeyer Pyramul Wollar Ulan Lue Havilah Ulan Road, Mudgee Castlereigh Hwy, Gulgong Foreshores of Windemere Dam Castlereagh Hwy, Apple Tree Flat Rylstone area Buckaroo Lane	Mid-Western Regional	SouthEast SouthWest NorthEast NorthEast NorthEast NorthEast SouthWest NorthWest SouthWest NorthWest SouthWest SouthWest NorthEast SouthWest SouthWest SouthWest SouthWest SouthWest SouthEast	Likely Likely Possible Likely Unlikely	Minor Minor Minor Moderate Minor Moderate Minor Moderate Minor Moderate Minor Minor Minor Minor Minor	Medium Medium Medium Medium Low	75 76 18;19;45
4 115 4 116 4 117 4 118 NA 0 NA 0 NA 119 NA 120 NA 121 NA 122 NA 123 NA 123 NA 124 NA 125 NA 125 NA 126 NA 127 NA 128 NA 128 NA 129 NA 129 NA 130 NA 131 NA 132 NA 131 NA 132 NA 133	Human Settlement Human Settlement Human Settlement Economic Human Settlement Cultural Human Settlement Cultural Cultural Cultural Cultural Cultural Cultural Economic Economic	Residential Residential Residential Mines Residential Mines Residential Other Residential Other Other Protection Other Other Other Other Other Mines Mines	Burrundulla & Mt Frome Rural Development Spring Flat Rural Development Murrumbo Isolated Rural Properties Ulan Stone (Quarry) Ilford Village Botobolar Church Beragoo Rural Development Montaza Rural Properties Gulgong Urban Interface Windeyer village Pyramul village Pyramul village Wollar Public School Ulan Public School Lue Public School Lue Public School Havilah Church & Cemetery Mudgee Cemetery Gulgong Cemetery Cudgegong General Cemetery Tannabutta Cemetery Clarkes Stone Quarry MDL Mudgee Dolomite & Lime W J Murdoch & Co	Main St Ulan Illford Botobolar Beragoo & Honners Rd, Grattai Tallawang Gulgong Windeyer Pyramul Wollar Ulan Lue Havilah Ulan Road, Mudgee Castlereigh Hwy, Gulgong Foreshores of Windemere Dam Castlereagh Hwy, Apple Tree Flat Rylstone area Buckaroo Lane Dolomite Rd Lue	Mid-Western Regional	SouthEast SouthWest NorthEast NorthEast SouthWest NorthEast SouthWest NorthWest NorthWest NorthWest SouthWest SouthWest SouthWest SouthWest SouthWest SouthWest SouthWest SouthWest SouthWest SouthEast	Likely Likely Possible Likely Unlikely	Minor Minor Moderate Minor Moderate Minor Moderate Minor Moderate Minor Minor Minor Minor Minor Minor Minor Moderate Moderate Moderate	Medium Medium Medium Medium Low	75 76 18;19;45
4 115 4 116 4 117 4 118 NA 0 NA 119 NA 120 NA 121 NA 122 NA 122 NA 123 NA 124 NA 125 NA 126 NA 127 NA 128 NA 127 NA 128 NA 129 NA 129 NA 130 NA 131 NA 132 NA 130 NA 131 NA 132 NA 133 NA 134 NA 136	Human Settlement Human Settlement Human Settlement Economic Human Settlement Cultural Human Settlement Cultural Cultural Cultural Cultural Cultural Cultural Cultural Cultural Economic Economic Economic	Residential Residential Residential Mines Residential Mines Residential Other Residential Rispectation Other Other Other Other Other Mines Mines Mines Infrastructure	Burrundulla & Mt Frome Rural Development Spring Flat Rural Development Murrumbo Isolated Rural Properties Ulan Stone (Quarry) Ilford Village Botobolar Church Beragoo Rural Development Montaza Rural Properties Gulgong Urban Interface Windever village Pyramul village Wollar Public School Ulan Public School Lue Public School Lue Public School Havilah Church & Cemetery Mudgee Cemetery Gulgong Cemetery Cudgegong General Cemetery Tannabutta Cemetery Clarkes Stone Quarry MDL Mudgee Dolomite & Lime W J Murdoch & Co Mudgee Airport	Main St Ulan Illford Botobolar Beragoo & Honners Rd, Grattai Tallawang Gulgong Windeyer Pyramul Wollar Ulan Lue Havilah Ulan Road, Mudgee Castlereigh Hwy, Gulgong Foreshores of Windemere Dam Castlereagh Hwy, Apple Tree Flat Rylstone area Buckaroo Lane Dolomite Rd Lue George Campbell Dr, Mudgee	Mid-Western Regional	SouthEast SouthWest NorthEast NorthEast NorthEast NorthEast SouthWest NorthWest SouthWest NorthWest SouthWest SouthWest SouthWest SouthWest SouthWest SouthWest NorthEast SouthEast	Likely Likely Possible Likely Unlikely	Minor Minor Minor Moderate Minor Moderate Minor Moderate Minor Moderate Minor Minor Minor Minor Minor Moderate	Medium Medium Medium Medium Low	75 76 18;19;45
4 115 4 116 4 117 4 118 NA 0 NA 0 NA 119 NA 120 NA 121 NA 122 NA 123 NA 124 NA 125 NA 126 NA 126 NA 127 NA 128 NA 128 NA 129 NA 130 NA 131 NA 132 NA 131 NA 131 NA 132 NA 133 NA 134 NA 135 NA 136	Human Settlement Human Settlement Human Settlement Economic Human Settlement Cultural Human Settlement Cultural Cultural Cultural Cultural Cultural Cultural Cultural Economic Economic Economic Cultural	Residential Residential Residential Mines Residential Mines Residential Other Residential	Burrundulla & Mt Frome Rural Development Spring Flat Rural Development Murrumbo Isolated Rural Properties Ulan Stone (Quarry) Ilford Village Botobolar Church Beragoo Rural Development Montaza Rural Properties Gulgong Urban Interface Windeyer village Pyramul village Pyramul village Wollar Public School Ulan Public School Lue Public School Havilah Church & Cemetery Mudgee Cemetery Gulgong Cemetery Cudgegong General Cemetery Tannabutta Cemetery Clarkes Stone Quarry MDL Mudgee Dolomite & Lime W J Murdoch & Co Mudgee Airport Ilford Cemetery	Main St Ulan Ilford Botobolar Beragoo & Honners Rd, Grattai Tallawang Gulgong Windeyer Pyramul Wollar Ulan Lue Havilah Ulan Road, Mudgee Castlereigh Hwy, Gulgong Foreshores of Windemere Dam Castlereagh Hwy, Apple Tree Flat Rytstone area Buckaroo Lane Dolomite Rd Lue George Campbell Dr, Mudgee Cafes Rd Ilford	Mid-Western Regional	SouthEast SouthWest NorthEast NorthEast NorthEast NorthEast SouthWest NorthEast SouthWest NorthWest SouthWest NorthWest SouthWest SouthWest SouthWest SouthWest SouthEast	Likely Likely Possible Likely Unlikely	Minor Minor Minor Moderate Minor Moderate Minor Moderate Minor Moderate Minor Minor Minor Minor Minor Moderate Minor Moderate Minor Moderate Minor Moderate Minor Moderate Minor	Medium Medium Medium Medium Low	75 76 18;19;45 44 39;78
4 115 4 116 4 117 4 118 NA 0 NA 119 NA 120 NA 121 NA 122 NA 122 NA 123 NA 124 NA 125 NA 126 NA 127 NA 128 NA 127 NA 128 NA 129 NA 129 NA 130 NA 131 NA 132 NA 130 NA 131 NA 132 NA 133 NA 134 NA 136	Human Settlement Human Settlement Human Settlement Economic Human Settlement Cultural Human Settlement Cultural Cultural Cultural Cultural Cultural Cultural Cultural Cultural Economic Economic Economic	Residential Residential Residential Mines Residential Mines Residential Other Residential Mesidential Residential Residential Residential Residential Residential Mines Iprotection Other Other Other Other Mines Mines Mines Mines Infrastructure Other	Burrundulla & Mt Frome Rural Development Spring Flat Rural Development Murrumbo Isolated Rural Properties Ulan Stone (Quarry) Ilford Village Botobolar Church Beragoo Rural Development Montaza Rural Properties Gulgong Urban Interface Windever village Pyramul village Wollar Public School Ulan Public School Lue Public School Lue Public School Havilah Church & Cemetery Mudgee Cemetery Gulgong Cemetery Cudgegong General Cemetery Tannabutta Cemetery Clarkes Stone Quarry MDL Mudgee Dolomite & Lime W J Murdoch & Co Mudgee Airport	Main St Ulan Illford Botobolar Beragoo & Honners Rd, Grattai Tallawang Gulgong Windeyer Pyramul Wollar Ulan Lue Havilah Ulan Road, Mudgee Castlereigh Hwy, Gulgong Foreshores of Windemere Dam Castlereagh Hwy, Apple Tree Flat Rylstone area Buckaroo Lane Dolomite Rd Lue George Campbell Dr, Mudgee	Mid-Western Regional	SouthEast SouthWest NorthEast NorthEast NorthEast NorthEast SouthWest NorthWest SouthWest NorthWest SouthWest SouthWest SouthWest SouthWest SouthWest SouthWest NorthEast SouthEast	Likely Likely Possible Likely Unlikely	Minor Minor Minor Moderate Minor Moderate Minor Moderate Minor Moderate Minor Minor Minor Minor Minor Moderate	Medium Medium Medium Medium Low	75 76 18;19;45
4 115 4 116 4 117 4 118 NA 0 NA 0 NA 119 NA 120 NA 121 NA 122 NA 123 NA 124 NA 125 NA 126 NA 126 NA 127 NA 128 NA 128 NA 129 NA 130 NA 131 NA 132 NA 131 NA 131 NA 132 NA 133 NA 134 NA 135 NA 136	Human Settlement Human Settlement Human Settlement Economic Human Settlement Cultural Human Settlement Cultural Cultural Cultural Cultural Cultural Cultural Cultural Economic Economic Economic Cultural	Residential Residential Residential Mines Residential Mines Residential Other Residential	Burrundulla & Mt Frome Rural Development Spring Flat Rural Development Murrumbo Isolated Rural Properties Ulan Stone (Quarry) Ilford Village Botobolar Church Beragoo Rural Development Montaza Rural Properties Gulgong Urban Interface Windeyer village Pyramul village Pyramul village Wollar Public School Ulan Public School Lue Public School Havilah Church & Cemetery Mudgee Cemetery Gulgong Cemetery Cudgegong General Cemetery Tannabutta Cemetery Clarkes Stone Quarry MDL Mudgee Dolomite & Lime W J Murdoch & Co Mudgee Airport Ilford Cemetery	Main St Ulan Ilford Botobolar Beragoo & Honners Rd, Grattai Tallawang Gulgong Windeyer Pyramul Wollar Ulan Lue Havilah Ulan Road, Mudgee Castlereigh Hwy, Gulgong Foreshores of Windemere Dam Castlereagh Hwy, Apple Tree Flat Rytstone area Buckaroo Lane Dolomite Rd Lue George Campbell Dr, Mudgee Cafes Rd Ilford	Mid-Western Regional	SouthEast SouthWest NorthEast NorthEast NorthEast NorthEast SouthWest NorthEast SouthWest NorthWest SouthWest NorthWest SouthWest SouthWest SouthWest SouthWest SouthEast	Likely Likely Possible Likely Unlikely	Minor Minor Minor Moderate Minor Moderate Minor Moderate Minor Moderate Minor Minor Minor Minor Minor Moderate Minor Moderate Minor Moderate Minor Moderate Minor Moderate Minor	Medium Medium Medium Medium Low	75 76 18;19;45 44 39;78
4 115 4 116 4 117 4 118 NA 0 NA 0 NA 119 NA 120 NA 121 NA 122 NA 123 NA 124 NA 125 NA 126 NA 127 NA 128 NA 128 NA 129 NA 130 NA 131 NA 131 NA 132 NA 131 NA 132 NA 133 NA 134 NA 135 NA 136 NA 136 NA 137	Human Settlement Human Settlement Human Settlement Economic Human Settlement Cultural Human Settlement Cultural Economic Economic Economic Cultural Economic Cultural	Residential Residential Residential Mines Residential Mines Residential Other Residential Mesidential Residential Residential Residential Residential Residential Mines Iprotection Other Other Other Other Mines Mines Mines Mines Infrastructure Other	Burrundulla & Mt Frome Rural Development Spring Flat Rural Development Murrumbo Isolated Rural Properties Ulan Stone (Quarry) Ilford Village Botobolar Church Beragoo Rural Development Montaza Rural Properties Gulgong Urban Interface Windeyer village Pyramul village Wollar Public School Ulan Public School Lue Public School Havilah Church & Cemetery Mudgee Cemetery Gulgong Cemetery Cudgegong General Cemetery Tannabutta Cemetery Cudgegong General Cemetery Clarkes Stone Quarry MDL Mudgee Dolomite & Lime W J Murdoch & Co Mudgee Airport Ilford Cemetery Magpie Hill Communications Site Rylstone Hospital	Main St Ulan Illford Botobolar Beragoo & Honners Rd, Grattai Tallawang Gulqong Windeyer Pyramul Wollar Ulan Lue Havilah Ulan Road, Mudgee Castlereigh Hwy, Gulqong Foreshores of Windemere Dam Castlereagh Hwy, Apple Tree Flat Rylstone area Buckaroo Lane Dolomite Rd Lue George Campbell Dr, Mudgee Casfe Rd Ilford Magpie Hill Illford Road Rylstone	Mid-Western Regional	SouthEast SouthWest NorthEast NorthEast NorthEast NorthEast SouthWest NorthWest SouthWest NorthWest SouthWest SouthWest SouthWest SouthWest SouthWest SouthWest SouthWest NorthEast SouthEast SouthWest SouthWest NorthWest	Likely Likely Possible Likely Unlikely	Minor Minor Minor Moderate Minor Moderate Minor Moderate Minor Moderate Minor Minor Minor Minor Minor Moderate	Medium Medium Medium Medium Low	75 76 18;19;45 44 39;78
4 115 4 116 4 117 4 118 NA 0 NA 0 NA 119 NA 120 NA 121 NA 122 NA 123 NA 124 NA 125 NA 126 NA 126 NA 127 NA 128 NA 129 NA 130 NA 131 NA 130 NA 131 NA 132 NA 133 NA 134 NA 135 NA 136 NA 136 NA 137 NA 138 NA 138 NA 139	Human Settlement Human Settlement Human Settlement Economic Human Settlement Cultural Human Settlement Cultural Economic Economic Economic Leconomic Cultural Economic Cultural Economic Cultural Economic	Residential Residential Residential Mines Residential Mines Residential Other Residential	Burrundulla & Mt Frome Rural Development Spring Flat Rural Development Murrumbo Isolated Rural Properties Ulan Stone (Quarry) Ilford Village Botobolar Church Beragoo Rural Development Montaza Rural Properties Gulgong Urban Interface Windeyer village Pyramul village Wollar Public School Ulan Public School Ulan Public School Lue Public School Havilah Church & Cemetery Mudgee Cemetery Gulgong General Cemetery Cudegong General Cemetery Tannabutta Cemetery Clarkes Stone Quarry MDL Mudgee Dolomite & Lime W J Murdoch & Co Mudgee Airport Ilford Cemetery Ilford Cemetery Magpie Hill Communications Site Rylstone Hospital Ingenia Holidays Caravan Park	Main St Ulan Ilford Botobolar Beragoo & Honners Rd, Grattai Tallawang Gulgong Windeyer Pyramul Wollar Ulan Lue Havilah Ulan Road, Mudgee Castlereigh Hwy, Gulgong Foreshores of Windemere Dam Castlereagh Hwy, Apple Tree Flat Rylstone area Buckaroo Lane Dolomite Rd Lue George Campbell Dr, Mudgee Cafes Rd Ilford Magpie Hill Ilford Road Rylstone Bell Street Mudgee	Mid-Western Regional	SouthEast SouthWest NorthEast NorthEast NorthEast NorthEast SouthWest NorthWest SouthWest NorthWest SouthWest NorthWest SouthWest NorthEast SouthWest SouthWest SouthWest SouthWest SouthWest NorthEast NorthEast SouthEast SouthWest;SouthEast SouthWest SouthWest SouthWest SouthWest	Likely Likely Likely Possible Likely Unlikely	Minor Minor Minor Moderate Minor Moderate Minor Moderate Minor Moderate Minor Minor Minor Minor Minor Moderate Minor Moderate Moderate Minor	Medium Medium Medium Medium Low	75 76 18;19;45 44 39;78
4 115 4 116 4 117 4 118 NA 0 NA 0 NA 119 NA 120 NA 121 NA 122 NA 123 NA 124 NA 125 NA 126 NA 126 NA 127 NA 128 NA 128 NA 130 NA 131 NA 131 NA 132 NA 133 NA 134 NA 135 NA 136 NA 137 NA 138 NA 138 NA 139 NA 139 NA 139 NA 139 NA 139 NA 131	Human Settlement Human Settlement Human Settlement Human Settlement Economic Human Settlement Cultural Human Settlement Human Settlement Human Settlement Human Settlement Human Settlement Human Settlement Cultural Economic Economic Economic Economic Cultural Economic Human Settlement Human Settlement Human Settlement	Residential Residential Residential Mines Residential Mines Residential Other Residential	Burrundulla & Mt Frome Rural Development Spring Flat Rural Development Murrumbo Isolated Rural Properties Ulan Stone (Quarry) Ilford Villaqe Botobolar Church Beragoo Rural Development Montaza Rural Properties Gulgong Urban Interface Windever village Pyramul village Pyramul village Wollar Public School Ulan Public School Lue Public School Havilah Church & Cemetery Mudgee Cemetery Gulgong Cemetery Cudgegong General Cemetery Tannabutta Cemetery MDL Mudgee Dolomite & Lime W J Murdoch & Co Mudgee Airport Ilford Cemetery Magpie Hill Communications Site Rylstone Hospittal Ingenia Holidays Caravan Park Windeyer Oval (NSP)	Main St Ulan Ilford Botobolar Beragoo & Honners Rd, Grattai Tallawang Gulgong Windeyer Pyramul Wollar Ulan Lue Havilah Ulan Road, Mudgee Castlereigh Hwy, Gulgong Foreshores of Windemere Dam Castlereagh Hwy, Apple Tree Flat Rylstone area Buckaroo Lane Dolomite Rd Lue George Campbell Dr, Mudgee Cafes Rd Ilford Magpie Hill Ilford Road Rylstone Bell Street Mudgee Windeyer village	Mid-Western Regional	SouthEast SouthWest NorthEast NorthEast NorthEast NorthEast SouthWest NorthEast SouthWest SouthWest SouthWest SouthWest NorthEast SouthWest SouthWest SouthWest SouthEast SouthWest SouthWest SouthWest SouthWest	Likely Likely Likely Possible Likely Unlikely	Minor Minor Minor Moderate Minor Moderate Minor Moderate Minor Moderate Minor Minor Minor Minor Minor Moderate Moderate Moderate Minor Moderate Moderate Minor Moderate Minor Moderate Minor Moderate	Medium Medium Medium Medium Low	75 76 18;19;45 44 39;78 79 67
4 115 4 116 4 117 4 118 NA 0 NA 0 NA 119 NA 120 NA 121 NA 122 NA 123 NA 123 NA 124 NA 125 NA 126 NA 127 NA 128 NA 129 NA 129 NA 130 NA 131 NA 130 NA 131 NA 132 NA 133 NA 134 NA 135 NA 136 NA 137 NA 138 NA 139 NA 139 NA 139 NA 139 NA 140 NA 141	Human Settlement Human Settlement Human Settlement Economic Human Settlement Cultural Human Settlement Cultural Economic Economic Economic Economic Cultural Human Settlement	Residential Residential Residential Mines Residential Mines Residential Other Residential	Burrundulla & Mt Frome Rural Development Spring Flat Rural Development Murrumbo Isolated Rural Properties Ulan Stone (Quarry) Ilford Village Botobolar Church Beragoo Rural Development Montaza Rural Properties Gulgong Urban Interface Windeyer village Pyramul village Pyramul village Wollar Public School Ulan Public School Ulan Public School Lue Public School Havilah Church & Cemetery Mudgee Cemetery Gulgong Cemetery Cudgegong General Cemetery Tannabutta Cemetery Clarkes Stone Quarry MDL Mudgee Dolomite & Lime W J Murdoch & Co Mudgee Airport Ilford Cemetery Ilford Cemetery Ilford Cemetery Magpie Hill Communications Site Rylstone Hospital Ingenia Holidays Caravan Park Windeyer Oval (NSP) Victoria Park Mudgee (NSP)	Main St Ulan Illford Botobolar Beragoo & Honners Rd, Grattai Tallawang Gulqong Windeyer Pyramul Wollar Ulan Lue Havilah Ulan Road, Mudgee Castlereigh Hwy, Gulqong Foreshores of Windemere Dam Castlereagh Hwy, Apple Tree Flat Rylstone area Buckaroo Lane Dolomite Rd Lue George Campbell Dr, Mudgee Cafes Rd Ilford Magpie Hill Illford Road Rylstone Bell Street Mudgee Windeyer village Corner of Denison and Perry Street Mudgee	Mid-Western Regional	SouthEast SouthWest NorthEast NorthEast NorthEast SouthWest NorthEast SouthWest NorthWest NorthWest NorthWest SouthWest SouthWest SouthWest SouthWest SouthWest SouthWest SouthWest SouthEast SouthWest SouthEast SouthEast SouthEast SouthEast SouthEast SouthWest SouthWest	Likely Likely Likely Possible Likely Unlikely	Minor Minor Minor Moderate Minor Moderate Minor Moderate Minor Moderate Minor Minor Minor Minor Minor Minor Moderate Moderate Moderate Moderate Moderate Moderate Minor Moderate Minor Moderate Minor Moderate Minor Moderate Minor Moderate Minor Moderate	Medium Medium Medium Medium Low	75 76 18;19;45 44 39,78 79 67
4 115 4 116 4 117 4 118 NA 0 NA 0 NA 119 NA 120 NA 121 NA 122 NA 122 NA 123 NA 124 NA 125 NA 126 NA 126 NA 127 NA 128 NA 127 NA 128 NA 130 NA 131 NA 130 NA 131 NA 132 NA 133 NA 134 NA 135 NA 136 NA 137 NA 138 NA 139 NA 140 NA 141	Human Settlement Human Settlement Human Settlement Human Settlement Economic Human Settlement Cultural Human Settlement Cultural Economic Economic Economic Economic Human Settlement	Residential Residential Residential Mines Residential Mines Residential Other Residential	Burrundulla & Mt Frome Rural Development Spring Flat Rural Development Murrumbo Isolated Rural Properties Ulan Stone (Quarry) Ilford Village Botobolar Church Beragoo Rural Development Montaza Rural Properties Gulgong Urban Interface Windeyer village Pyramul village Wollar Public School Ulan Public School Ulan Public School Lue Public School Havilah Church & Cemetery Mudgee Cemetery Gulgong General Cemetery Cudgegong General Cemetery Tannabutta Cemetery Clarkes Stone Quarry MDL Mudgee Dolomite & Lime W J Murdoch & Co Mudgee Airport Ilford Cemetery Magpie Hill Communications Site Rylstone Hospital Ingenia Holidays Caravan Park Windeyer Oval (NSP) Simpkins Park Kandos (NSP)	Main St Ulan Ilford Botobolar Beragoo & Honners Rd, Grattai Tallawang Gulgong Windeyer Pyramul Wollar Ulan Lue Havilah Ulan Road, Mudgee Castlereigh Hwy, Gulgong Foreshores of Windemere Dam Castlereagh Hwy, Apple Tree Flat Rylstone area Buckaroo Lane Dolomite Rd Lue George Campbell Dr, Mudgee Cafes Rd Ilford Magpie Hill Ilford Road Rylstone Bell Street Mudgee Windeyer village Corner of Denison and Perry Street Mudgee Ilford Road Kandos	Mid-Western Regional	SouthEast SouthWest NorthEast NorthEast NorthEast NorthEast SouthWest NorthEast SouthWest SouthWest NorthWest SouthWest SouthWest SouthWest SouthWest SouthWest SouthEast SouthWest	Likely Likely Likely Possible Likely Unlikely	Minor Minor Minor Moderate Minor Moderate Minor Moderate Minor Moderate Minor Moderate Minor Moderate Minor Minor Minor Minor Minor Minor Moderate	Medium Medium Medium Medium Low	75 76 18;19;45 44 39;78 79 67 63 63 63 63
4 115 4 116 4 117 4 118 NA 0 NA 0 NA 119 NA 120 NA 121 NA 122 NA 123 NA 124 NA 125 NA 126 NA 126 NA 127 NA 128 NA 128 NA 129 NA 130 NA 131 NA 131 NA 134 NA 135 NA 135 NA 136 NA 137 NA 138 NA 139 NA 139 NA 140 NA 141 NA 142 NA 141	Human Settlement Human Settlement Human Settlement Economic Human Settlement Cultural Human Settlement Cultural Economic Economic Economic Economic Cultural Economic Human Settlement	Residential Residential Residential Mines Residential Mines Residential Other Residential	Burrundulla & Mt Frome Rural Development Spring Flat Rural Development Murrumbo Isolated Rural Properties Ulan Stone (Quarry) Ilford Village Botobolar Church Beragoo Rural Development Montaza Rural Properties Gulgong Urban Interface Windeyer village Pyramul village Pyramul village Wollar Public School Ulan Public School Lue Public School Havilah Church & Cemetery Mudgee Cemetery Gulgong Cemetery Cudgegong General Cemetery Tannabutta Cemetery Tannabutta Cemetery MDL Mudgee Dolomite & Lime W J Murdoch & Co Mudgee Airport Ilford Cemetery Magpie Hill Communications Site Rylstone Hospital Ingenia Holidays Caravan Park Windeyer Oval (NSP) Victoria Park Kandos (NSP) Rylstone Showground (NSP)	Main St Ulan Ilford Botobolar Beragoo & Honners Rd, Grattai Tallawang Gulgong Windeyer Pyramul Wollar Ulan Lue Havilah Ulan Road, Mudgee Castlereigh Hwy, Gulgong Foreshores of Windemere Dam Castlereagh Hwy, Apple Tree Flat Rylstone area Buckaroo Lane Dolomite Rd Lue George Campbell Dr, Mudgee Cafes Rd Ilford Magpie Hill Ilford Road Rylstone Bell Street Mudgee Windeyer village Corner of Denison and Perry Street Mudgee Ilford Road Kandos Cudgegong Street Rylstone	Mid-Western Regional	SouthEast SouthWest NorthEast NorthEast NorthEast NorthEast SouthWest NorthEast SouthWest SouthWest SouthWest SouthWest SouthWest SouthWest SouthWest SouthEast SouthWest SouthEast	Likely Likely Likely Possible Likely Unlikely	Minor Minor Minor Moderate Minor Moderate Minor Moderate Minor Moderate Minor Minor Minor Minor Minor Moderate Minor Moderate Minor Moderate Minor Moderate	Medium Medium Medium Medium Low	75 76 18;19;45 144 39;78 79 67 63 63 63 63 63 63 63
4 115 4 116 4 117 4 118 NA 0 NA 0 NA 119 NA 120 NA 121 NA 122 NA 123 NA 124 NA 125 NA 126 NA 127 NA 128 NA 129 NA 130 NA 131 NA 130 NA 131 NA 131 NA 132 NA 133 NA 134 NA 135 NA 136 NA 137 NA 138 NA 138 NA 139 NA 139 NA 139 NA 139 NA 139 NA 130 NA 131 NA 135 NA 136 NA 137 NA 138 NA 139 NA 140 NA 141	Human Settlement Human Settlement Human Settlement Human Settlement Economic Human Settlement Cultural Human Settlement Cultural Cultural Cultural Cultural Cultural Cultural Cultural Cultural Economic Economic Economic Economic Economic Human Settlement	Residential Residential Residential Mines Residential Mines Residential Other Residential	Burrundulla & Mt Frome Rural Development Spring Flat Rural Development Murrumbo Isolated Rural Properties Ulan Stone (Quarry) Ilford Village Botobolar Church Beragoo Rural Development Montaza Rural Properties Gulgong Urban Interface Windeyer village Pyramul village Pyramul village Pyramul village Wollar Public School Ulan Public School Ulan Public School Lue Public School Havilah Church & Cemetery Mudgee Cemetery Gulgong Cemetery Cudgegong General Cemetery Tannabutta Cemetery Clarkes Stone Quarry MDL Mudgee Dolomite & Lime W J Murdoch & Co Mudgee Airport Ilford Cemetery Ifford Cemetery Maqpie Hill Communications Site Rylstone Hospital Ingenia Holidays Caravan Park Windeyer Oval (NSP) Victoria Park Mudgee (NSP) Simpkins Park Kandos (NSP) Rylstone Showground (NSP) Billy Dunn Oval Gulgong (NSP)	Main St Ulan Illford Botobolar Beragoo & Honners Rd, Grattai Tallawang Gulgong Windeyer Pyramul Wollar Ulan Lue Havilah Ulan Road, Mudgee Castlereigh Hwy, Gulgong Foreshores of Windemere Dam Castlereagh Hwy, Apple Tree Flat Rylstone area Buckaroo Lane Dolomite Rd Lue George Campbell Dr, Mudgee Cafes Rd Ilford Magpie Hill Illford Road Rylstone Bell Street Mudgee Windeyer village Corner of Denison and Perry Street Mudgee Illford Road Kandos Cudgegong Street Rylstone Nandoura Street Gulgong	Mid-Western Regional	SouthEast SouthWest NorthEast NorthEast NorthEast SouthWest NorthEast SouthWest NorthEast SouthWest NorthWest NorthWest SouthWest SouthWest SouthWest SouthWest SouthWest SouthWest SouthEast SouthWest SouthEast SouthWest SouthEast SouthWest SouthEast SouthWest	Likely Likely Likely Possible Likely Unlikely	Minor Minor Minor Moderate Minor Moderate Minor Moderate Minor Moderate Minor Minor Minor Minor Minor Moderate	Medium Medium Medium Medium Low	75 76 18;19;45 44 39;78
4 115 4 116 4 117 4 118 NA 0 NA 0 NA 119 NA 120 NA 121 NA 122 NA 122 NA 123 NA 124 NA 125 NA 126 NA 127 NA 128 NA 129 NA 129 NA 130 NA 131 NA 130 NA 131 NA 132 NA 133 NA 134 NA 135 NA 136 NA 137 NA 138 NA 138 NA 139 NA 139 NA 130 NA 131 NA 135 NA 136 NA 137 NA 138 NA 138 NA 139 NA 140 NA 141 NA 142 NA 142 NA 143 NA 144 NA 145	Human Settlement Human Settlement Human Settlement Economic Human Settlement Cultural Human Settlement Cultural Cultural Cultural Cultural Cultural Cultural Cultural Cultural Economic Economic Economic Economic Human Settlement	Residential Residential Residential Mines Residential Mines Residential Other Residential	Burrundulla & Mt Frome Rural Development Spring Flat Rural Development Murrumbo Isolated Rural Properties Ulan Stone (Quarry) Ilford Village Botobolar Church Beragoo Rural Development Montaza Rural Properties Gulgong Urban Interface Windeyer village Pyramul village Pyramul village Wollar Public School Ulan Public School Lue Public School Lue Public School Havilah Church & Cemetery Mudgee Cemetery Gulgong General Cemetery Cudgegong General Cemetery Cudgegong General Cemetery Inanabutta Cemetery Clarkes Stone Quarry MDL Mudgee Dolomite & Lime W J Murdoch & Co Mudgee Airport Ilford Cemetery Magpie Hill Communications Site Rylstone Hospital Ingenia Holidays Caravan Park Windeyer Oval (NSP) Simpkins Park Kandos (NSP) Rylstone Showground (NSP) Rylstone Showground (NSP) Rylstone Sewage Treatment Plant	Main St Ulan Ilford Botobolar Beragoo & Honners Rd, Grattai Tallawang Gulgong Windeyer Pyramul Wollar Ulan Lue Havilah Ulan Road, Mudgee Castlereigh Hwy, Gulgong Foreshores of Windemere Dam Castlereagh Hwy, Apple Tree Flat Rylstone area Buckaroo Lane Dolomite Rd Lue George Campbell Dr, Mudgee Cafes Rd Ilford Magpie Hill Ilford Road Rylstone Bell Street Mudgee Windeyer village Undeyer Village Vil	Mid-Western Regional	SouthEast SouthWest NorthEast NorthEast NorthEast NorthEast SouthWest NorthEast SouthWest SouthWest NorthWest SouthWest SouthWest SouthWest SouthWest SouthWest SouthWest SouthEast SouthWest SouthWest SouthWest SouthWest SouthEast SouthWest SouthWest SouthWest SouthWest SouthWest SouthWest SouthWest SouthWest SouthWest SouthEast SouthEast SouthEast SouthEast SouthWest SouthWest SouthEast	Likely Likely Likely Possible Likely Unlikely	Minor Minor Minor Moderate Minor Moderate Minor Moderate Minor Moderate Minor Moderate Minor Minor Minor Minor Minor Minor Moderate	Medium Medium Medium Medium Medium Low	75 76 18;19;45 144 39;78 79 67 63 63 63 63 63 63 63 63 63 63 63 63 63
4 115 4 116 4 117 4 118 NA 0 NA 0 NA 119 NA 120 NA 121 NA 122 NA 123 NA 124 NA 125 NA 126 NA 126 NA 127 NA 128 NA 129 NA 130 NA 131 NA 132 NA 131 NA 130 NA 131 NA 131 NA 132 NA 133 NA 134 NA 135 NA 136 NA 137 NA 138 NA 138 NA 139 NA 139 NA 140 NA 141 NA 142 NA 143 NA 144 NA 145 NA 145 NA 146	Human Settlement Human Settlement Human Settlement Economic Human Settlement Cultural Human Settlement Cultural Cultural Cultural Cultural Cultural Cultural Cultural Cultural Cultural Economic Economic Economic Human Settlement Economic Economic	Residential Residential Residential Mines Residential Mines Residential Other Residential	Burrundulla & Mt Frome Rural Development Spring Flat Rural Development Murrumbo Isolated Rural Properties Ulan Stone (Quarry) Ilford Village Botobolar Church Beragoo Rural Development Montaza Rural Properties Gulgong Urban Interface Windeyer village Pyramul village Pyramul village Wollar Public School Ulan Public School Lue Public School Havilah Church & Cemetery Mudgee Cemetery Gulgong Cemetery Cudgegong General Cemetery Tannabutta Cemetery Clarkes Stone Quarry MDL Mudgee Dolomite & Lime W J Murdoch & Co Mudgee Airport Ilford Cemetery Magpie Hill Communications Site Rylstone Hospital Ingenia Holidays Caravan Park Windeyer Oval (NSP) Sylstone Showground (NSP) Rylstone Showground (NSP) Rylstone Showground (NSP) Billy Dunn Oval Gulgong (NSP) Rylstone Sewage Treatment Plant	Main St Ulan Ilford Botobolar Beragoo & Honners Rd, Grattai Tallawang Gulgong Windeyer Pyramul Wollar Ulan Lue Havilah Ulan Road, Mudgee Castlereigh Hwy, Gulgong Foreshores of Windemere Dam Castlereagh Hwy, Apple Tree Flat Rylstone area Buckaroo Lane Dolomite Rd Lue George Campbell Dr, Mudgee Cafes Rd Ilford Magpie Hill Ilford Road Rylstone Bell Street Mudgee Windeyer village Corner of Denison and Perry Street Mudgee Ilford Road Kandos Cudgegong Street Rylstone Nandoura Street Rylstone Nandoura Street Rylstone 13 Carwell Street Rylstone Nandoura Street Rylstone Nandoura Street Rylstone Nandoura Street Rylstone Nandoura Street Rylstone 1902 Bylong Valley Way	Mid-Western Regional	SouthEast SouthWest NorthEast NorthEast NorthEast NorthEast SouthWest NorthEast SouthWest NorthWest SouthWest NorthWest SouthWest SouthWest SouthWest SouthEast SouthWest;SouthEast SouthWest SouthWest SouthWest SouthWest SouthWest SouthWest SouthWest SouthWest SouthWest SouthEast SouthEast SouthEast SouthEast SouthEast SouthEast SouthWest SouthWest SouthWest SouthWest SouthWest SouthEast SouthEast SouthEast SouthEast SouthEast SouthEast SouthEast SouthEast	Likely Likely Likely Possible Likely Unlikely	Minor Minor Minor Moderate Minor Moderate Minor Moderate Minor Moderate Minor Minor Minor Minor Minor Moderate	Medium Medium Medium Medium Medium Low	75 76 18;19;45 44 39;78
4 115 4 116 4 117 4 118 NA 0 NA 0 NA 119 NA 120 NA 121 NA 122 NA 123 NA 124 NA 125 NA 126 NA 127 NA 128 NA 130 NA 131 NA 131 NA 132 NA 133 NA 134 NA 135 NA 136 NA 137 NA 138 NA 138 NA 139 NA 139 NA 139 NA 130 NA 131 NA 135 NA 136 NA 137 NA 138 NA 138 NA 139 NA 139 NA 130 NA 131 NA 131 NA 135 NA 136 NA 137 NA 138 NA 139 NA 130 NA 131 NA 131 NA 135 NA 136 NA 137 NA 138 NA 139 NA 140 NA 141 NA 142 NA 142 NA 143 NA 144 NA 145 NA 146 NA 146 NA 147	Human Settlement Human Settlement Human Settlement Human Settlement Economic Human Settlement Cultural Human Settlement Cultural Economic Economic Economic Human Settlement Economic Economic	Residential Residential Residential Residential Mines Residential Other Residential Reside	Burrundulla & Mt Frome Rural Development Spring Flat Rural Development Murrumbo Isolated Rural Properties Ulan Stone (Quarry) Ilford Villaqe Botobolar Church Beragoo Rural Development Montaza Rural Properties Gulgong Urban Interface Windever village Pyramul village Pyramul village Wollar Public School Ulan Public School Lue Public School Havilah Church & Cemetery Mudgee Cemetery Gulgong Cemetery Cudgegong General Cemetery Tannabutta Cemetery Ular Wollar Public School Lier Public School Lier Village Wollar Public School Lier Village Mudgee Cemetery Gulgong Cemetery Cudgegong Seneral Cemetery Tannabutta Cemetery Ularkes Stone Quarry MDL Mudgee Dolomite & Lime W J Murdoch & Co Mudgee Airport Ilford Cemetery Magpie Hill Communications Site Rylstone Hospital Ingenia Holidays Caravan Park Windeyer Oval (NSP) Victoria Park Mudgee (NSP) Simpkins Park Kandos (NSP) Rylstone Showground (NSP) Billy Dunn Oval Gulgong (NSP) Rylstone Sewage Treatment Plant Mudgee Water Treatment Plant Mudgee Water Treatment Plant	Main St Ulan Ilford Botobolar Beragoo & Honners Rd, Grattai Tallawang Gulgong Windeyer Pyramul Wollar Ulan Lue Havilah Ulan Road, Mudgee Castlereigh Hwy, Gulgong Foreshores of Windemere Dam Castlereagh Hwy, Apple Tree Flat Rylstone area Buckaroo Lane Dolomite Rd Lue George Campbell Dr, Mudgee Cafes Rd Ilford Magpie Hill Ilford Road Rylstone Bell Street Mudgee Windeyer village Corner of Denison and Perry Street Mudgee Ilford Road Kandos Cudgegong Street Rylstone Nandoura Street Gulgong 13 Carwell Street Rylstone Ilgord Valley Way Burrundulla Road Mudgee	Mid-Western Regional	SouthEast SouthWest NorthEast NorthEast NorthEast NorthEast SouthWest NorthEast SouthWest SouthWest NorthWest SouthWest NorthEast SouthWest SouthWest SouthWest SouthWest SouthWest SouthEast	Likely Likely Likely Possible Likely Unlikely	Minor Minor Minor Moderate Minor Moderate Minor Moderate Minor Moderate Minor Minor Minor Minor Minor Moderate	Medium Medium Medium Medium Medium Low	75 76 18;19;45 144 39;78 79 67 63 63 63 63 63 63 63 63 63 63 63 63 63
4 115 4 116 4 117 4 118 NA 0 NA 0 NA 119 NA 120 NA 121 NA 122 NA 122 NA 123 NA 124 NA 125 NA 126 NA 127 NA 128 NA 129 NA 130 NA 131 NA 130 NA 131 NA 132 NA 133 NA 134 NA 135 NA 136 NA 137 NA 138 NA 138 NA 139 NA 140 NA 141 NA 142 NA 142 NA 142 NA 144 NA 145 NA 146 NA 147 NA 148	Human Settlement Human Settlement Human Settlement Economic Human Settlement Cultural Human Settlement Cultural Cultural Cultural Cultural Cultural Cultural Cultural Cultural Economic Economic Economic Human Settlement Economic Economic Economic	Residential Residential Residential Mines Residential Mines Residential Other Residential	Burrundulla & Mt Frome Rural Development Spring Flat Rural Development Murrumbo Isolated Rural Properties Ulan Stone (Quarry) Ilford Village Botobolar Church Beragoo Rural Development Montaza Rural Properties Gulgong Urban Interface Windeyer village Pyramul village Wollar Public School Ulan Public School Ulan Public School Lue Public School Havilah Church & Cemetery Mudgee Cemetery Gulgong General Cemetery Cudgegong General Cemetery Tannabutta Cemetery Clarkes Stone Quarry MDL Mudgee Dolomite & Lime W J Murdoch & Co Mudgee Airport Ilford Cemetery Magpie Hill Communications Site Rylstone Hospital Ingenia Holidays Caravan Park Windeyer Oval (NSP) Simpkins Park Kandos (NSP) Rylstone Sewage Treatment Plant Mudgee Water Tiestment Mudgee Water Treatment Plant Kandos Industrial Area	Main St Ulan Illford Botobolar Beragoo & Honners Rd, Grattai Tallawang Gulgong Windeyer Pyramul Wollar Ulan Lue Havilah Ulan Road, Mudgee Castlereigh Hwy, Gulgong Foreshores of Windemere Dam Castlereagh Hwy, Apple Tree Flat Rylstone area Buckaroo Lane Dolomite Rd Lue George Campbell Dr, Mudgee Cafes Rd Ilford Magpie Hill Illford Road Rylstone Bell Street Mudgee Windeyer village Corner of Denison and Perry Street Mudgee Ilford Road Kandos Cudgegong Street Rylstone Nandoura Street Gulgong 13 Carwell Street Rylstone 1902 Bylong Valley Way Burrundulla Road Mudgee Bylong Valley Way North of Kandos	Mid-Western Regional	SouthEast SouthWest NorthEast NorthEast NorthEast NorthEast SouthWest NorthEast SouthWest SouthWest NorthWest SouthWest SouthWest SouthWest SouthWest SouthWest SouthWest SouthEast SouthWest SouthWest SouthWest SouthWest SouthWest SouthWest SouthWest SouthWest SouthEast SouthEast SouthEast SouthEast SouthEast SouthWest SouthWest SouthEast SouthEast SouthWest SouthEast	Likely Likely Likely Possible Likely Unlikely	Minor Minor Minor Minor Moderate Minor Moderate Minor Moderate Minor Moderate Minor Moderate Minor Minor Minor Minor Minor Minor Minor Moderate Minor Moderate Minor Moderate Minor Moderate Minor Moderate	Medium Medium Medium Medium Medium Low	75 76 18;19;45 144 39;78 79 67 63 63 63 63 63 63 63 63 63 63 63 63 63
4 115 4 116 4 117 4 118 NA 0 NA 0 NA 119 NA 120 NA 121 NA 122 NA 123 NA 124 NA 125 NA 126 NA 127 NA 128 NA 130 NA 131 NA 131 NA 132 NA 133 NA 134 NA 135 NA 136 NA 137 NA 138 NA 138 NA 139 NA 139 NA 139 NA 130 NA 131 NA 135 NA 136 NA 137 NA 138 NA 138 NA 139 NA 139 NA 130 NA 131 NA 131 NA 135 NA 136 NA 137 NA 138 NA 139 NA 130 NA 131 NA 131 NA 135 NA 136 NA 137 NA 138 NA 139 NA 140 NA 141 NA 142 NA 142 NA 143 NA 144 NA 145 NA 146 NA 146 NA 147	Human Settlement Human Settlement Human Settlement Human Settlement Economic Human Settlement Cultural Human Settlement Cultural Economic Economic Economic Human Settlement Economic Economic	Residential Residential Residential Residential Mines Residential Other Residential Reside	Burrundulla & Mt Frome Rural Development Spring Flat Rural Development Murrumbo Isolated Rural Properties Ulan Stone (Quarry) Ilford Villaqe Botobolar Church Beragoo Rural Development Montaza Rural Properties Gulgong Urban Interface Windever village Pyramul village Pyramul village Wollar Public School Ulan Public School Lue Public School Havilah Church & Cemetery Mudgee Cemetery Gulgong Cemetery Cudgegong General Cemetery Tannabutta Cemetery Ular Wollar Public School Lier Public School Lier Village Wollar Public School Lier Village Mudgee Cemetery Gulgong Cemetery Cudgegong Seneral Cemetery Tannabutta Cemetery Ularkes Stone Quarry MDL Mudgee Dolomite & Lime W J Murdoch & Co Mudgee Airport Ilford Cemetery Magpie Hill Communications Site Rylstone Hospital Ingenia Holidays Caravan Park Windeyer Oval (NSP) Victoria Park Mudgee (NSP) Simpkins Park Kandos (NSP) Rylstone Showground (NSP) Billy Dunn Oval Gulgong (NSP) Rylstone Sewage Treatment Plant Mudgee Water Treatment Plant Mudgee Water Treatment Plant	Main St Ulan Ilford Botobolar Beragoo & Honners Rd, Grattai Tallawang Gulgong Windeyer Pyramul Wollar Ulan Lue Havilah Ulan Road, Mudgee Castlereigh Hwy, Gulgong Foreshores of Windemere Dam Castlereagh Hwy, Apple Tree Flat Rylstone area Buckaroo Lane Dolomite Rd Lue George Campbell Dr, Mudgee Cafes Rd Ilford Magpie Hill Ilford Road Rylstone Bell Street Mudgee Windeyer village Corner of Denison and Perry Street Mudgee Ilford Road Kandos Cudgegong Street Rylstone Nandoura Street Gulgong 13 Carwell Street Rylstone Ilgord Valley Way Burrundulla Road Mudgee	Mid-Western Regional	SouthEast SouthWest NorthEast NorthEast NorthEast NorthEast SouthWest NorthEast SouthWest SouthWest NorthWest SouthWest NorthEast SouthWest SouthWest SouthWest SouthWest SouthWest SouthEast	Likely Likely Likely Possible Likely Unlikely	Minor Minor Minor Moderate Minor Moderate Minor Moderate Minor Moderate Minor Moderate Minor Minor Minor Minor Minor Moderate	Medium Medium Medium Medium Low	75 76 18;19;45 144 39;78 79 67 63 63 63 63 63 63 63 63 63 63 63 63 63
4 115 4 116 4 117 4 118 NA 0 NA 0 NA 119 NA 120 NA 121 NA 122 NA 122 NA 123 NA 124 NA 125 NA 126 NA 127 NA 128 NA 129 NA 130 NA 131 NA 130 NA 131 NA 132 NA 133 NA 134 NA 135 NA 136 NA 137 NA 138 NA 138 NA 139 NA 140 NA 141 NA 142 NA 142 NA 142 NA 144 NA 145 NA 146 NA 147 NA 148	Human Settlement Human Settlement Human Settlement Economic Human Settlement Cultural Human Settlement Cultural Cultural Cultural Cultural Cultural Cultural Cultural Cultural Economic Economic Economic Human Settlement Economic Economic Economic	Residential Residential Residential Mines Residential Mines Residential Other Residential	Burrundulla & Mt Frome Rural Development Spring Flat Rural Development Murrumbo Isolated Rural Properties Ulan Stone (Quarry) Ilford Village Botobolar Church Beragoo Rural Development Montaza Rural Properties Gulgong Urban Interface Windeyer village Pyramul village Wollar Public School Ulan Public School Ulan Public School Lue Public School Havilah Church & Cemetery Mudgee Cemetery Gulgong General Cemetery Cudgegong General Cemetery Tannabutta Cemetery Clarkes Stone Quarry MDL Mudgee Dolomite & Lime W J Murdoch & Co Mudgee Airport Ilford Cemetery Magpie Hill Communications Site Rylstone Hospital Ingenia Holidays Caravan Park Windeyer Oval (NSP) Simpkins Park Kandos (NSP) Rylstone Sewage Treatment Plant Mudgee Water Tiestment Mudgee Water Treatment Plant Kandos Industrial Area	Main St Ulan Illford Botobolar Beragoo & Honners Rd, Grattai Tallawang Gulgong Windeyer Pyramul Wollar Ulan Lue Havilah Ulan Road, Mudgee Castlereigh Hwy, Gulgong Foreshores of Windemere Dam Castlereagh Hwy, Apple Tree Flat Rylstone area Buckaroo Lane Dolomite Rd Lue George Campbell Dr, Mudgee Cafes Rd Ilford Magpie Hill Illford Road Rylstone Bell Street Mudgee Windeyer village Corner of Denison and Perry Street Mudgee Ilford Road Kandos Cudgegong Street Rylstone Nandoura Street Gulgong 13 Carwell Street Rylstone 1902 Bylong Valley Way Burrundulla Road Mudgee Bylong Valley Way North of Kandos	Mid-Western Regional	SouthEast SouthWest NorthEast NorthEast NorthEast NorthEast SouthWest NorthEast SouthWest SouthWest NorthWest SouthWest SouthWest SouthWest SouthWest SouthWest SouthWest SouthEast SouthWest SouthWest SouthWest SouthWest SouthWest SouthWest SouthWest SouthWest SouthEast SouthEast SouthEast SouthEast SouthEast SouthWest SouthWest SouthEast SouthEast SouthWest SouthEast	Likely Likely Likely Possible Likely Unlikely	Minor Minor Minor Minor Moderate Minor Moderate Minor Moderate Minor Moderate Minor Moderate Minor Minor Minor Minor Minor Minor Minor Moderate Minor Moderate Minor Moderate Minor Moderate Minor Moderate	Medium Medium Medium Medium Medium Low	75 76 18;19;45 144 39;78 79 67 63 63 63 63 63 63 63 63 63 63 63 63 63
4 115 4 116 4 117 4 118 NA 0 NA 0 NA 119 NA 120 NA 121 NA 122 NA 123 NA 124 NA 125 NA 126 NA 126 NA 127 NA 128 NA 129 NA 129 NA 130 NA 131 NA 130 NA 131 NA 130 NA 131 NA 132 NA 133 NA 134 NA 135 NA 136 NA 137 NA 138 NA 136 NA 137 NA 138 NA 139 NA 139 NA 140 NA 141 NA 142 NA 142 NA 142 NA 144 NA 145 NA 146 NA 147 NA 148 NA 149	Human Settlement Human Settlement Human Settlement Economic Human Settlement Economic Human Settlement Economic Economic Economic Economic Economic Economic Economic Human Settlement Economic Economic Economic Economic Economic	Residential Residential Residential Residential Mines Residential Mines Residential Other Residential	Burrundulla & Mt Frome Rural Development Spring Flat Rural Development Murrumbo Isolated Rural Properties Ulan Stone (Quarry) Ilford Village Botobolar Church Beragoo Rural Development Montaza Rural Properties Gulgong Urban Interface Windeyer village Pyramul village Wollar Public School Ulan Public School Ulan Public School Lue Public School Havilah Church & Cemetery Mudgee Cemetery Gulgong General Cemetery Cudgegong General Cemetery Tannabutta Cemetery Clarkes Stone Quarry MDL Mudgee Dolomite & Lime W J Murdoch & Co Mudgee Airport Ilford Cemetery Magpie Hill Communications Site Rylstone Hospital Ingenia Holidays Caravan Park Windeyer Oval (NSP) Simpkins Park Kandos (NSP) Rylstone Showground (NSP) Billy Dunn Oval Gulgong (NSP) Rylstone Sewage Treatment Plant Kandos Industrial Area Ulan Concrete	Main St Ulan Ilford Botobolar Beragoo & Honners Rd, Grattai Tallawang Gulgong Windeyer Pyramul Wollar Ulan Lue Havilah Ulan Road, Mudgee Castlereigh Hwy, Gulgong Foreshores of Windemere Dam Castlereagh Hwy, Apple Tree Flat Rylstone area Buckaroo Lane Dolomite Rd Lue George Campbell Dr, Mudgee Cafes Rd Ilford Magpie Hill Ilford Road Rylstone Bell Street Rylstone Bell Street Rylstone Nandoura Street Gulgong 13 Carwell Street Rylstone 1902 Bylong Valley Way Burrundulla Road Mudgee Bylong Valley Way Burrundulla Road Mudgee Bylong Valley Way North of Kandos Toole Road Ulan	Mid-Western Regional	SouthEast SouthWest NorthEast NorthEast NorthEast NorthEast NorthEast SouthWest NorthWest SouthWest NorthWest SouthWest NorthEast SouthWest SouthWest SouthWest SouthWest SouthEast SouthWest SouthEast	Likely Likely Likely Possible Likely Unlikely	Minor Minor Minor Moderate Minor Moderate Minor Moderate Minor Moderate Minor Minor Minor Minor Minor Moderate	Medium Medium Medium Medium Medium Low	75 76 18;19;45 18;19;45 44 39;78 79 67 63 63 63 63 63 63 63 63 63 63 63 63 63
4 115 4 116 4 117 4 118 NA 0 NA 0 NA 119 NA 120 NA 121 NA 122 NA 122 NA 122 NA 125 NA 126 NA 127 NA 128 NA 127 NA 128 NA 129 NA 130 NA 131 NA 130 NA 131 NA 132 NA 133 NA 134 NA 135 NA 136 NA 137 NA 138 NA 139 NA 139 NA 140 NA 141 NA 142 NA 142 NA 142 NA 144 NA 145 NA 146 NA 147 NA 148 NA 148 NA 149 NA 149 NA 140 NA 141 NA 142 NA 145 NA 146 NA 147 NA 148 NA 149 NA 148 NA 149 NA 141 NA 149 NA 140 NA 141 NA 142 NA 146 NA 147 NA 148 NA 149 NA 148 NA 149 NA 149 NA 140 NA 141 NA 148 NA 149 NA 148 NA 149 NA 149 NA 140 NA 141 NA 141 NA 142 NA 148 NA 149 NA 149 NA 140 NA 141 NA 141 NA 142 NA 148 NA 149 NA 140 NA 141 NA 141 NA 141 NA 142 NA 145 NA 146 NA 147 NA 148 NA 149 NA 150 NA 150	Human Settlement Human Settlement Human Settlement Economic Human Settlement Cultural Human Settlement Cultural Cultural Cultural Cultural Cultural Cultural Cultural Cultural Economic Economic Economic Economic Human Settlement Economic Economic Economic Economic Economic Economic Economic	Residential Residential Residential Mines Residential Mines Residential Other Residential	Burrundulla & Mt Frome Rural Development Spring Flat Rural Development Murrumbo Isolated Rural Properties Ulan Stone (Quarry) Ilford Village Botobolar Church Beragoo Rural Development Montaza Rural Properties Gulgong Urban Interface Windeyer village Pyramul village Wollar Public School Ulan Public School Ulan Public School Lue Public School Havilah Church & Cemetery Mudgee Cemetery Gulgong General Cemetery Tannabutta Cemetery Cudgegong General Cemetery Clarkes Stone Quarry MDL Mudgee Dolomite & Lime W J Murdoch & Co Mudgee Airport Ilford Cemetery Magpie Hill Communications Site Rylstone Hospital Ingenia Holidays Caravan Park Windeyer Oval (NSP) Simpkins Park Kandos (NSP) Rylstone Sewage Treatment Plant Kandos Sewage Treatment Plant Kandos Industrial Area Ulan Concrete Cooyal Hall TAFE Mudgee Cooyal Hall TAFE Mudgee Cooyal Hall TAFE Mudgee	Main St Ulan Ilford Botobolar Beragoo & Honners Rd, Grattai Tallawang Gulgong Windeyer Pyramul Wollar Ulan Lue Havilah Ulan Road, Mudgee Castlereigh Hwy, Gulgong Foreshores of Windemere Dam Castlereagh Hwy, Apple Tree Flat Rytstone area Buckaroo Lane Dolomite Rd Lue George Campbell Dr, Mudgee Cafes Rd Ilford Magpie Hill Ilford Road Rylstone Bell Street Mudgee Windeyer village Corner of Denison and Perry Street Mudgee Ilford Road Kandos Cudgegong Street Rylstone Nandoura Street Gulgong 13 Carwell Street Rylstone 1902 Bylong Valley Way Burrundulla Road Mudgee Bylong Valley Way North of Kandos Toole Road Ulan Wollar Road, Cooyal	Mid-Western Regional	SouthEast SouthWest NorthEast NorthEast NorthEast NorthEast SouthWest NorthEast SouthWest SouthWest NorthWest SouthWest SouthWest SouthWest SouthWest SouthWest SouthEast SouthWest SouthWest SouthWest SouthWest SouthWest SouthEast SouthEast SouthWest SouthEast SouthEast SouthWest SouthEast	Likely Likely Likely Possible Likely Possible Likely Unlikely	Minor Minor Minor Minor Moderate Minor Moderate Minor Moderate Minor Moderate Minor Moderate Minor Minor Minor Minor Minor Minor Moderate Minor Moderate Minor Moderate	Medium Medium Medium Medium Medium Low	75 76 18;19;45 44 39;78 79 67 63 63 63 63 63 63 63 63 63 63 63 63 63
4 115 4 116 4 117 4 118 NA 0 NA 0 NA 119 NA 120 NA 121 NA 122 NA 123 NA 124 NA 125 NA 126 NA 127 NA 128 NA 127 NA 128 NA 130 NA 131 NA 130 NA 131 NA 131 NA 132 NA 133 NA 134 NA 135 NA 136 NA 137 NA 138 NA 137 NA 138 NA 139 NA 140 NA 141 NA 142 NA 142 NA 144 NA 145 NA 145 NA 145 NA 146 NA 147 NA 148 NA 149 NA 150 NA 151 NA 150 NA 151 NA 148 NA 149 NA 150 NA 151 NA 150 NA 151 NA 148 NA 149 NA 149 NA 150 NA 151 NA 151 NA 151 NA 151 NA 151 NA 151 NA 148 NA 149 NA 149 NA 150 NA 151	Human Settlement Human Settlement Human Settlement Economic Human Settlement Cultural Human Settlement Cultural Cultural Cultural Cultural Cultural Cultural Cultural Cultural Cultural Economic Economic Economic Human Settlement Economic	Residential Residential Residential Mines Residential Mines Residential Other Residential Fire Protection Other Other Other Other Other Other Infrastructure Other Infrastructure Special Fire Protection Other Special Fire Protection Other Other Other Other Other Other Special Fire Protection Other Other Other Other Special Fire Protection Other Special Fire Protection Residential	Burrundulla & Mt Frome Rural Development Spring Flat Rural Development Murrumbo Isolated Rural Properties Ulan Stone (Quarry) Ilford Village Botobolar Church Beragoo Rural Development Montaza Rural Properties Gulgong Urban Interface Windeyer village Pyramul village Wollar Public School Ulan Public School Ulan Public School Lue Public School Havilah Church & Cemetery Mudgee Cemetery Gulgong General Cemetery Cudgegong General Cemetery Tannabutta Cemetery Clarkes Stone Quarry MDL Mudgee Dolomite & Lime W J Murdoch & Co Mudgee Airport Ilford Cemetery Magpie Hill Communications Site Rylstone Hospital Ingenia Holidays Caravan Park Windeyer Oval (NSP) Simpkins Park Kandos (NSP) Rylstone Showground (NSP) Billy Dunn Oval Gulgong (NSP) Rylstone Sewage Treatment Plant Kandos Sewage Treatment Plant Kandos Gunta Residential Area Ulan Concrete Cooyal Hall TAFE Mudgee Bombira Residential Area	Main St Ulan Ilford Botobolar Beragoo & Honners Rd, Grattai Tallawang Gulgong Windeyer Pyramul Wollar Ulan Lue Havilah Ulan Road, Mudgee Castlereigh Hwy, Gulgong Foreshores of Windemere Dam Castlereagh Hwy, Apple Tree Flat Rylstone area Buckaroo Lane Dolomite Rd Lue George Campbell Dr, Mudgee Cafes Rd Ilford Magpie Hill Ilford Road Rylstone Bell Street Mudgee Windeyer village Corner of Denison and Perry Street Mudgee Ilford Road Kandos Cudgegong Street Rylstone Nandoura Street Gulgong 13 Carvell Street Rylstone 1902 Bylong Valley Way Burrundulla Road Mudgee Bylong Valley Way North of Kandos Toole Road Ulan Wollar Road, Cooyal 269 Ulan Road Mudgee	Mid-Western Regional	SouthEast SouthWest NorthEast NorthEast NorthEast NorthEast SouthWest NorthEast SouthWest SouthWest NorthWest SouthWest NorthEast SouthWest SouthWest SouthEast SouthWest SouthWest SouthWest SouthWest SouthWest SouthWest SouthWest SouthWest SouthEast SouthEast SouthEast SouthEast SouthWest SouthWest SouthWest SouthEast NorthEast NorthEast NorthEast NorthEast NorthEast SouthWest SouthWest	Likely Likely Likely Possible Likely Possible Likely Unlikely	Minor Minor Minor Moderate Minor Moderate Minor Moderate Minor Moderate Minor Moderate Minor Moderate Minor Minor Minor Minor Minor Minor Moderate Minor Moderate Minor Minor Minor Moderate	Medium Medium Medium Medium Medium Low	75 76 18;19;45 44 39;78 79 67 63 63 63 63 63 63 63 63 63 63 63 63 63
4 115 4 116 4 117 4 118 NA 0 NA 0 NA 119 NA 120 NA 121 NA 122 NA 122 NA 122 NA 125 NA 126 NA 127 NA 128 NA 127 NA 128 NA 129 NA 130 NA 131 NA 130 NA 131 NA 132 NA 133 NA 134 NA 135 NA 136 NA 137 NA 138 NA 139 NA 139 NA 140 NA 141 NA 142 NA 142 NA 142 NA 144 NA 145 NA 146 NA 147 NA 148 NA 148 NA 149 NA 149 NA 140 NA 141 NA 142 NA 145 NA 146 NA 147 NA 148 NA 149 NA 148 NA 149 NA 141 NA 149 NA 140 NA 141 NA 142 NA 146 NA 147 NA 148 NA 149 NA 148 NA 149 NA 149 NA 140 NA 141 NA 148 NA 149 NA 148 NA 149 NA 149 NA 140 NA 141 NA 141 NA 142 NA 148 NA 149 NA 149 NA 140 NA 141 NA 141 NA 142 NA 148 NA 149 NA 140 NA 141 NA 141 NA 141 NA 142 NA 145 NA 146 NA 147 NA 148 NA 149 NA 150 NA 150	Human Settlement Human Settlement Human Settlement Economic Human Settlement Cultural Human Settlement Cultural Cultural Cultural Cultural Cultural Cultural Cultural Cultural Economic Economic Economic Economic Human Settlement Economic Economic Economic Economic Economic Economic Economic	Residential Residential Residential Mines Residential Mines Residential Other Residential	Burrundulla & Mt Frome Rural Development Spring Flat Rural Development Murrumbo Isolated Rural Properties Ulan Stone (Quarry) Ilford Village Botobolar Church Beragoo Rural Development Montaza Rural Properties Gulgong Urban Interface Windeyer village Pyramul village Wollar Public School Ulan Public School Ulan Public School Lue Public School Havilah Church & Cemetery Mudgee Cemetery Gulgong General Cemetery Tannabutta Cemetery Cudgegong General Cemetery Clarkes Stone Quarry MDL Mudgee Dolomite & Lime W J Murdoch & Co Mudgee Airport Ilford Cemetery Magpie Hill Communications Site Rylstone Hospital Ingenia Holidays Caravan Park Windeyer Oval (NSP) Simpkins Park Kandos (NSP) Rylstone Sewage Treatment Plant Kandos Sewage Treatment Plant Kandos Industrial Area Ulan Concrete Cooyal Hall TAFE Mudgee Cooyal Hall TAFE Mudgee Cooyal Hall TAFE Mudgee	Main St Ulan Ilford Botobolar Beragoo & Honners Rd, Grattai Tallawang Gulgong Windeyer Pyramul Wollar Ulan Lue Havilah Ulan Road, Mudgee Castlereigh Hwy, Gulgong Foreshores of Windemere Dam Castlereagh Hwy, Apple Tree Flat Rytstone area Buckaroo Lane Dolomite Rd Lue George Campbell Dr, Mudgee Cafes Rd Ilford Magpie Hill Ilford Road Rylstone Bell Street Mudgee Windeyer village Corner of Denison and Perry Street Mudgee Ilford Road Kandos Cudgegong Street Rylstone Nandoura Street Gulgong 13 Carwell Street Rylstone 1902 Bylong Valley Way Burrundulla Road Mudgee Bylong Valley Way North of Kandos Toole Road Ulan Wollar Road, Cooyal	Mid-Western Regional	SouthEast SouthWest NorthEast NorthEast NorthEast NorthEast SouthWest NorthEast SouthWest SouthWest NorthWest SouthWest SouthWest SouthWest SouthWest SouthWest SouthEast SouthWest SouthWest SouthWest SouthWest SouthWest SouthEast SouthEast SouthWest SouthEast SouthEast SouthWest SouthEast	Likely Likely Likely Possible Likely Possible Likely Unlikely	Minor Minor Minor Minor Moderate Minor Moderate Minor Moderate Minor Moderate Minor Moderate Minor Minor Minor Minor Minor Minor Moderate Minor Moderate Minor Moderate	Medium Medium Medium Medium Medium Low	75 76 18;19;45 44 39;78 79 67 63 63 63 63 63 63 63 63 63 63 63 63 63

Appendix 3 Treatment Register

y (ruon ruumg)	Asset ID	Asset Name	Class	Strategy	reatment ID Action Description	Comment	Responsible Agencies	Other RA Support Agencies	2021 2122 2223
	ASSECTED	Aboriginal sites of High Vulnerability	Cultural Heritage	outlegy	Action Description	Ominon.	Responsible Agencies	Other ICA Outplot Agencies	2021 2122 2220
	0	Baeckea kandos	Environmental						
	1	Indigofera efoliata Phebalium bifidum	Environmental Environmental			1		1	
		Triodalan bindan	Livioninona	Community Education	Undertake Community Engagement Activity	Undertake Community Engagement activity as required, Activities include adult and youth awareness and planning programs.	RFS		[2021] [2122] [2223]
	1	Triangle Swamp Road Rural Development	Human Settlement	Hazard Reduction	4 Inspect & maintain LMZ	These areas are to be monitored for fuel hazard development. Fuel management and options will be considered in conjunction with BFMC and landholders.	Private	RFS DES	[2021] [2122] [2223] [2021] [2122] [2223] [2021] [2122] [2223] [2021] [2122] [2223] [2021] [2122] [2223] [2021] [2122] [2223]
				riazaru reduction	9 Inspect & maintain SFAZ lineal break 20 Undertake mechanical works in APZs as identified	Inspect & Maintain SFAZ along Triangle Swamp Road	Private	RFS	[2021] [2122] [2223]
				Community Education	2 Undertake Community Engagement Activity	Undertake Community Engagement activity as required. Activities include adult and youth awareness and planning programs.	RFS		[2021] [2122] [2223]
				<u> </u>	5 Inspect SFAZ & maintain as required 6 Inspect & Maintain SFAZ	Increed 8 maintain SEAZ on crown lands	FCNSW	RFS RFS	[2021] [2122] [2223]
	2	Clandulla village	Human Settlement	Hazard Reduction	7 Inspect & maintain SFAZ along rail line	Inspect & maintain SFAZ on crown lands Inspect & maintain SFAZ on crown lands Inspect & maintain SFAZ along rail line through Clandulla village.	Other	John Holland Rail RFS	[2021] [2122] [2223] [2021] [2122] [2223]
					11 Inspect & Maintain APZ on road easments		CL	RFS	[2021] [2122] [2223] [2021] [2122] [2223] [2021] [2122] [2223] [2021] [2122] [2223] [2021] [2122] [2223] [2021] [2122] [2223] [2021] [2122] [2223]
				Preparedness	17 Undertake burn in SFAZ 15 Maintain Fire Trails	Maintain, fire trails as per Fire Trail Register and relevant RECC policies	FCNSW FCNSW	RFS RFS	[2021] [2122] [2223]
				Community Education	2 Undertake Community Engagement Activity	Maintain fire trails as per Fire Trail Register and relevant BFCC policies. Undertake Community Engagement activity as required. Activities include adult and youth awareness and planning programs.	RFS	14.0	[2021] [2122] [2223]
					5 Inspect SFAZ & maintain as required		FCNSW	RFS RFS	[2021] [2122] [2223]
	3	Maiala Road Rural Development	Human Settlement	Hazard Reduction	10 Inspect & maintain SFAZ lineal break - Maiala Road	Maintain linear SCA7 habited acceptation on weather side of Mainta Dayd and at parth and of Mainta Dd	LGA	RFS RFS	[2021] [2122] [2223] [2021] [2122] [2223]
				riazaru reduction	13 Inspect & maintain lineal SFAZs Maiala Rd 16 Inspect & maintain LMZ	Maintain linear SFAZ behind properties on western side of Maiala Road and at north end of Maiala Rd These areas are to be monitored for fuel hazard development. Fuel management options will be considered in consultation with the BFMC and adjoining land owners.	FCNSW		[2021] [2122] [2223]
(Extreme)					20 Undertake mechanical works in APZs as identified		Private	RFS	[2021] [2122] [2223] [2021] [2122] [2223]
				Community Education	2 Undertake Community Engagement Activity	Undertake Community Engagement activity as required. Activities include adult and youth awareness and planning programs.	RFS LGA		[2021] [2122] [2223] [2021] [2122] [2223]
	4	Pine Close Rural Development	Human Settlement	Hazard Reduction	3 Inspect and maintain SFAZ lineal break. 20 Undertake mechanical works in APZs as identified	Inspect and maintain SFAZ along Cypress Drive and Pine Close	Private	RFS RFS	[2021] [2122] [2223]
				Ignition Management	21 Prepare & implement Ignition Management Plan @ WTS	Prepare & implement Ignition Management & Prevention Plan at Waste Transfer Stations / Tips.	LGA	RFS	[2021] [2122] [2223] [2021] [2122] [2223] [2021] [2122] [2223] [2021] [2122] [2223] [2021] [2122] [2223] [2021] [2122] [2223] [2021] [2122] [2223] [2021] [2122] [2223] [2021] [2122] [2223]
				Community Education	2 Undertake Community Engagement Activity	Undertake Community Engagement activity as required. Activities include adult and youth awareness and planning programs.	RFS	DEC	[2021] [2122] [2223]
	5	Cypress Drive Rural Development	Human Settlement	Hazard Reduction	3 Inspect and maintain SFAZ lineal break. 20 Undertake mechanical works in APZs as identified	Inspect and maintain SFAZ along Cypress Drive and Pine Close	LGA Private	IRFS IRFS	[2021] [2122] [2223]
					27 Inspect & maintain SFAZ lineal break	Inspect & maintain SFAZ along Spring Creek Road	LGA	RFS	[2021] [2122] [2223]
		Tetras Bural Davalenment	Human Sattlement	Community Education	2 Undertake Community Engagement Activity	Undertake Community Engagement activity as required. Activities include adult and youth awareness and planning programs.	RFS		[2021] [2122] [2223]
	0	Totnes Rural Development	Human Settlement	Hazard Reduction Preparedness	12 Undertake HR burn in LMZ 14 Maintain Fire Trails	Maintain fire trails as per Fire Trail Register and relevant BFCC policies.	ICL	RFS RFS	[2021] [2122] [2223] [2021] [2122] [2223]
				Community Education	Undertake Community Engagement Activity	Undertake Community Engagement activity as required. Activities include adult and youth awareness and planning programs.	RFS	1	[2021] [2122] [2223]
					Inspect & Maintain SFAZ Lineal break- Mogo Rd		LGA	RFS	[2021] [2122] [2223]
					22 Undertake burning in SFAZ		NPWS NPWS		[2021] [2122] [2223]
	7	Mogo Road Isolated Rural Properties	Human Settlement	Hazard Reduction —	23 Undertake burn in LMZ in 2021 24 Undertake burn in LMZ in 2122		NPWS		[2122]
					25 Undertake burn in LMZ in 2223		NPWS		[2223]
				Ignition Management	26 Undertake burn in SFAZ in 2425 18 Implement remote area solid fuel fire ban in BFDP		NPWS NPWS	+ + +	[2021] [2122] [2223]
				Ignition Management Preparedness	19 Maintain Fire Trails	Check & maintain fire and management trails as per relevant policies. Access FAFT for key trails that protect NPWS and nearby assets.	NPWS		[2021] [2122] [2223]
	0	Pomaderris sericea	Environmental			powered, recovery a 1-10-ray trains and process to 110 dry trains and process to 110 dry trains and			1, 1, 1, 1, 1, 1, 1, 1, 1, 1, 1, 1, 1, 1
	0	Pultenaea sp. Olinda	Environmental	Herest Date "	20 Inspect 9 mai-t-i- ADZ		NDWO		[2024] [20400] [2022
	8	Sandy Camp Hut	Cultural Heritage	Hazard Reduction Preparedness	28 Inspect & maintain APZ 19 Maintain Fire Trails	Check & maintain fire and management trails as per relevant policies. Access FAFT for key trails that protect NPWS and nearby assets.	NPWS NPWS	 	[2021] [2122] [2223] [2021] [2122] [2223]
Extreme)	0	Gowrie Hut	Cultural Heritage	Hazard Reduction	28 Inspect & maintain APZ	The and management uses up per contain powers, recessor rule i not ney uses with product NY THO distribution assets.	NPWS		[2021] [2122] [2223]
_auoille)	5	Gowine Fluit	Januar Heritage	Preparedness	19 Maintain Fire Trails	Check & maintain fire and management trails as per relevant policies. Access FAFT for key trails that protect NPWS and nearby assets.	NPWS		[2021] [2122] [2223]
	10	Nissen Hut	Cultural Heritage	Hazard Reduction Preparedness	28 Inspect & maintain APZ 19 Maintain Fire Trails	Check & maintain fire and management trails as ner relevant, policies. Access EAET for less trails that protect MDM/S and poorby access.	NPWS NPWS		[2021] [2122] [2223] [2021] [2122] [2223] [2021] [2122] [2223] [2021] [2122] [2223] [2021] [2122] [2223] [2021] [2122] [2223] [2021] [2122] [2223]
	11	Heffrons Hole Isolated Rural Properties	Human Settlement	Preparedness Ignition Management	18 Implement remote area solid fuel fire ban in BFDP	Check & maintain fire and management trails as per relevant policies. Access FAFT for key trails that protect NPWS and nearby assets.	NPWS		[2021] [2122] [2223]
	- ''			Preparedness	19 Maintain Fire Trails	Check & maintain fire and management trails as per relevant policies. Access FAFT for key trails that protect NPWS and nearby assets.	NPWS		[2021] [2122] [2223]
		Aboriginal Sites of Moderate Vulnerability Electricity Infrastructure (Transmission Lines & Towers)	Cultural Heritage Economic	Hazard Reduction	28 Inspect & maintain APZ		NPWS		[2021] [2122] [2223]
		Eucalyptus alligatrix subsp. alligatrix	Environmental	Tiazara recudenti	20 Inspect a maintain 74 2		NI WO		[2021] [2122] [2220]
		Hands on the Rock	Cultural Heritage						
	0	Leipoa ocellata	Environmental Environmental						
		Litoria booroolongensis Olinda Isolated Rural Properties	Human Settlement	Community Education	2 Undertake Community Engagement Activity	Undertake Community Engagement activity as required. Activities include adult and youth awareness and planning programs.	RFS		[2021] [2122] [2223]
		Ollitua Isolateu Rural Properties	numan settlement	Hazard Reduction	44 Undertake burn in LMZ		NPWS		[2021] [2122] [2223] [2021] [2122] [2223] [2021] [2122] [2223] [2021] [2122] [2223] [2021] [2122] [2223] [2021] [2122] [2223]
		Vineyards	Economic	Community Education	2 Undertake Community Engagement Activity	Undertake Community Engagement activity as required. Activities include adult and youth awareness and planning programs.	RFS LGA	RFS	[2021] [2122] [2223]
	40	8: 1 8 18 18 1		Hazard Reduction Community Education	48 Inspect & maintain SFAZ lineal breaks 2 Undertake Community Engagement Activity	Inspect & maintain SFAZs along Wilbertree Road, Henry Lawson Drive, Tinja Lane and Canadian Lead Road. Undertake Community Engagement activity as required. Activities include adult and youth awareness and planning programs.	RFS	INF3	[2021] [2122] [2223]
	12	Riverlea Road Rural Development	Human Settlement	Hazard Reduction	34 Inspect & maintain SFAZ lineal break	Maintain SFAZ along Riverlea Road from Castlereagh Hwy to Cudgegong River	LGA	RFS	[2021] [2122] [2021] [2122] [2223]
	13	Mt.Misery Communications Site	Economic	Hazard Reduction	32 Inspect & maintain APZ	Inspect and maintain APZ around sites (communication towers, radio huts)	LGA		[2021] [2122] [2223]
	14	Wonga Roo Road Rural Development	Human Settlement	Community Education Hazard Reduction	2 Undertake Community Engagement Activity 6 Inspect & Maintain SFAZ	Undertake Community Engagement activity as required. Activities include adult and youth awareness and planning programs. Inspect & maintain SFAZ on crown lands	RFS CI	RES	[2021] [2122] [2223] [2021] [2122] [2223]
				Community Education	Undertake Community Engagement Activity	Undertake Community Engagement activity as required. Activities include adult and youth awareness and planning programs.	RFS		[2021] [2122] [2223] [2021] [2122] [2223] [2021] [2122] [2223] [2021] [2122] [2223] [2021] [2122] [2223] [2021] [2122] [2223]
					16 Inspect & maintain LMZ	These areas are to be monitored for fuel hazard development. Fuel management options will be considered in consultation with the BFMC and adjoining land owners.	FCNSW		[2021] [2122] [2223]
	15	Springwood Park Rural Development	Human Settlement	Hazard Reduction	29 Maintain SFAZ along Gulgong-Ulan railway 30 Maintain SFAZ on sthn edge of Cope Forest Cpt18		FCNSW		[2021] [2122] [2223]
					31 Maintain SFAZ on borders of Cope Forest Cpt 20		FCNSW		[2021] [2122] [2223] [2021] [2122] [2223] [2021] [2122] [2223]
	1 1			D	35 Inspect & maintain SFAZ lineal break	Inspect & maintain SFAZ along Springwood Park Rd Maintain fire trails as per Fire Trail Register and relevant BFCC policies.	IιGΔ	RFS RFS	[2021] [2122] [2223]
							EONOM		[2021] [2122] [2223]
				Preparedness Community Education	15 Maintain Fire Trails 2 Undertake Community Engagement Activity		FCNSW RES	RFS	[[2021] [[2122] [[2223]
	16	Hargraves village	Human Settlement	Community Education Hazard Reduction	15 Maintain Fire Trails 2 Undertake Community Engagement Activity 38 Inspect & Maintain SFAZ - Crown Land	Undertake Community Engagement activity as required. Activities include adult and youth awareness and planning programs.	FCNSW RFS CL	RFS	[2021] [2122] [2223] [2021] [2122] [2223]
	16	Hargraves village	Human Settlement	Community Education Hazard Reduction Ignition Management	2 Undertake Community Engagement Activity 38 Inspect & Maintain SFAZ - Crown Land 21 Prepare & implement Ignition Management Plan @ WTS	Undertake Community Engagement activity as required. Activities include adult and youth awareness and planning programs. Prepare & implement Ignition Management & Prevention Plan at Waste Transfer Stations / Tips.	RFS CL LGA		[2021] [2122] [2223]
	16	Hargraves village Kandos South Residential Area	Human Settlement Human Settlement	Community Education Hazard Reduction Ignition Management Community Education	2 Undertake Community Engagement Activity 38 Inspect & Maintain SFAZ - Crown Land 21 Prepare & implement Ignition Management Plan @ WTS 39 Undertake Community Engagement Activity	Undertake Community Engagement activity as required. Activities include adult and youth awareness and planning programs.	RFS CL LGA FRNSW	RFS RFS RFS	[2021] [2122] [2223]
	16			Community Education Hazard Reduction Ignition Management Community Education Hazard Reduction	Undertake Community Engagement Activity Inspect & Maintain SFAZ - Crown Land Prepare & implement lgnition Management Plan @ WTS Undertake Community Engagement Activity Undertake mechanical works in APZs as identified	Undertake Community Engagement activity as required. Activities include adult and youth awareness and planning programs. Prepare & implement Ignition Management & Prevention Plan at Waste Transfer Stations / Tips. Undertake Community Engagement activity as required. Activities include adult and youth awareness and planning programs.	RFS CL LGA FRNSW Private	RFS	[2021] [2122] [2223]
	16 17			Community Education Hazard Reduction Ignition Management Community Education Hazard Reduction Community Education	2 Undertake Community Engagement Activity 38 Inspect & Maintain SFAZ - Crown Land 21 Prepare & implement Ignition Management Plan @ WTS 39 Undertake Community Engagement Activity 20 Undertake mechanical works in APZs as identified 39 Undertake Community Engagement Activity 16 Inspect & maintain LMZ	Undertake Community Engagement activity as required. Activities include adult and youth awareness and planning programs. Prepare & implement Ignition Management & Prevention Plan at Waste Transfer Stations / Tips.	RFS CL LGA FRNSW	RFS RFS RFS RFS RFS	[2021] [2122] [2223]
		Kandos South Residential Area	Human Settlement	Community Education Hazard Reduction Ignition Management Community Education Hazard Reduction Community Education Hazard Reduction Hazard Reduction	2 Undertake Community Engagement Activity 38 Inspect & Maintain SFAZ - Crown Land 21 Prepare & implement Ignition Management Plan @ WTS 39 Undertake Community Engagement Activity 20 Undertake mechanical works in APZs as identified 39 Undertake Community Engagement Activity 16 Inspect & maintain LMZ 18 Inspect and maintain SFAZ 18 Inspect and maintain SFAZ	Undertake Community Engagement activity as required. Activities include adult and youth awareness and planning programs. Prepare & implement Ignition Management & Prevention Plan at Waste Transfer Stations / Tips. Undertake Community Engagement activity as required. Activities include adult and youth awareness and planning programs. Undertake Community Engagement activity as required. Activities include adult and youth awareness and planning programs. These areas are to be monitored for fuel hazard development. Fuel management options will be considered in consultation with the BFMC and adjoining land owners.	RFS CL LGA FRNSW Private FRNSW FCNSW CL	RFS RFS RFS RFS	2021 2122 2223 2021 2122 2223
		Kandos South Residential Area	Human Settlement	Community Education Hazard Reduction Ignition Management Community Education Hazard Reduction Community Education Community Education Hazard Reduction Community Education Community Education	2 Undertake Community Engagement Activity 38 Inspect & Maintain SFAZ - Crown Land 21 Prepare & implement Ignition Management Plan @ WTS 39 Undertake Community Engagement Activity 20 Undertake mechanical works in APZs as identified 39 Undertake Community Engagement Activity 16 Inspect & maintain LMZ 36 Inspect and maintain SFAZ 2 Undertake Community Engagement Activity	Undertake Community Engagement activity as required. Activities include adult and youth awareness and planning programs. Prepare & implement Ignition Management & Prevention Plan at Waste Transfer Stations / Tips. Undertake Community Engagement activity as required. Activities include adult and youth awareness and planning programs. Undertake Community Engagement activity as required. Activities include adult and youth awareness and planning programs.	RFS CL LGA FRNSW Private FRNSW	RFS RFS RFS RFS RFS	[2021] [2122] [2223]
	18	Kandos South Residential Area Charbon village	Human Settlement Human Settlement	Community Education Hazard Reduction Ignition Management Community Education Hazard Reduction Community Education Hazard Reduction Community Education Hazard Reduction Hazard Reduction	2 Undertake Community Engagement Activity 38 Inspect & Maintain SFAZ - Crown Land 21 Prepare & implement (anition Management Plan @ WTS 39 Undertake Community Engagement Activity 20 Undertake mechanical works in APZs as identified 39 Undertake Community Engagement Activity 16 Inspect & maintain LMZ 18 Inspect and maintain SFAZ 2 Undertake Community Engagement Activity 22 Undertake burning in SFAZ 41 Inspect & Maintain SFAZ 41 Inspect & Maintain SFAZ	Undertake Community Engagement activity as required. Activities include adult and youth awareness and planning programs. Prepare & implement Ignition Management & Prevention Plan at Waste Transfer Stations / Tips. Undertake Community Engagement activity as required. Activities include adult and youth awareness and planning programs. Undertake Community Engagement activity as required. Activities include adult and youth awareness and planning programs. These areas are to be monitored for fuel hazard development. Fuel management options will be considered in consultation with the BFMC and adjoining land owners.	RFS CL LGA FRNSW Private FRNSW FCNSW CL RFS NPWS LGA	RFS RFS RFS RFS RFS	[2021] [2122] [2223] [2122] [2223] [2122] [2223] [2122] [2223] [2122] [2223] [2122] [2223] [2122] [2223] [2122] [2223] [2122] [2223] [2122] [2223] [2122] [2223] [2122] [2223] [2122] [2223] [2122] [2223] [2122] [2223] [2122] [2223] [2122] [2223] [2122] [2223] [2122] [2223] [2122] [2
		Kandos South Residential Area	Human Settlement	Community Education Hazard Reduction Ignition Management Community Education Hazard Reduction Community Education Hazard Reduction Hazard Reduction Community Education Hazard Reduction Hazard Reduction Hazard Reduction	2 Undertake Community Engagement Activity 38 Inspect & Maintain SFAZ - Crown Land 21 Prepare & implement Ignition Management Plan @ WTS 39 Undertake Community Engagement Activity 20 Undertake enchanical works in APZs as identified 39 Undertake Community Engagement Activity 16 Inspect & maintain LMZ 36 Inspect and maintain SFAZ 2 Undertake Community Engagement Activity 22 Undertake burning in SFAZ 41 Inspect & maintain SFAZ 18 Inspect & maintain SFAZ 18 Implement remote area solid fuel fire ban in BFDP	Undertake Community Engagement activity as required. Activities include adult and youth awareness and planning programs. Prepare & implement Ignition Management & Prevention Plan at Waste Transfer Stations / Tips. Undertake Community Engagement activity as required. Activities include adult and youth awareness and planning programs. Undertake Community Engagement activity as required. Activities include adult and youth awareness and planning programs. These areas are to be monitored for fuel hazard development. Fuel management options will be considered in consultation with the BFMC and adjoining land owners. Undertake Community Engagement activity as required. Activities include adult and youth awareness and planning programs.	RFS CL LGA FRNSW Private FRNSW FCNSW CL RFS NPWS LGA NPWS	RFS RFS RFS RFS RFS RFS RFS RFS	2021 2122 2223 2021 2122 223 2021
(Very High)	18	Kandos South Residential Area Charbon village	Human Settlement Human Settlement	Community Education Hazard Reduction Ignition Management Community Education Hazard Reduction Community Education Hazard Reduction Community Education Hazard Reduction Hazard Reduction	2 Undertake Community Engagement Activity 38 Inspect & Maintain SFAZ - Crown Land 21 Prepare & implement (anition Management Plan @ WTS 39 Undertake Community Engagement Activity 20 Undertake enchanical works in APZs as identified 39 Undertake Community Engagement Activity 16 Inspect & maintain LMZ 18 Inspect a maintain LMZ 2 Undertake Community Engagement Activity 2 Undertake United Trails Community Engagement Activity 41 Inspect & maintain SFAZ 41 Inspect & maintain SFAZ 18 Implement remote area solid fuel fire ban in BFDP 4 Maintain Fire Trails	Undertake Community Engagement activity as required. Activities include adult and youth awareness and planning programs. Prepare & implement Ignition Management & Prevention Plan at Waste Transfer Stations / Tips. Undertake Community Engagement activity as required. Activities include adult and youth awareness and planning programs. Undertake Community Engagement activity as required. Activities include adult and youth awareness and planning programs. These areas are to be monitored for fuel hazard development. Fuel management options will be considered in consultation with the BFMC and adjoining land owners. Undertake Community Engagement activity as required. Activities include adult and youth awareness and planning programs. Check & maintain fire and management trails as per relevant policies. Access FAFT for key trails that protect NPWS and nearby assets.	RFS CL LGA FRNSW Private FRNSW FCNSW CL RFS NPWS LGA NPWS NPWS NPWS	RFS RFS RFS RFS RFS RFS RFS RFS	2021 2122 2223 2021 2122 223 2021
(Very High)	18	Kandos South Residential Area Charbon village Common Road Residential Area	Human Settlement Human Settlement Human Settlement	Community Education Hazard Reduction Ignition Management Community Education Hazard Reduction Community Education Hazard Reduction Community Education Hazard Reduction Hazard Reduction Hazard Reduction Hazard Reduction J	2 Undertake Community Engagement Activity 38 Inspect & Maintain SFAZ - Crown Land 21 Prepare & implement (anition Management Plan @ WTS 39 Undertake Community Engagement Activity 20 Undertake mechanical works in APZs as identified 39 Undertake Community Engagement Activity 16 Inspect & maintain LMZ 36 Inspect and maintain SFAZ 2 Undertake Community Engagement Activity 22 Undertake Community Engagement Activity 39 Undertake Community Engagement Activity 40 Inspect & maintain SFAZ 41 Inspect & maintain SFAZ 41 Inspect & maintain SFAZ 42 Implement remote area solid fuel fire ban in BFDP 43 Maintain Fire Trails 44 Prepare & implement Fire Management Plan	Undertake Community Engagement activity as required. Activities include adult and youth awareness and planning programs. Prepare & implement Ignition Management & Prevention Plan at Waste Transfer Stations / Tips. Undertake Community Engagement activity as required. Activities include adult and youth awareness and planning programs. Undertake Community Engagement activity as required. Activities include adult and youth awareness and planning programs. These areas are to be monitored for fuel hazard development. Fuel management options will be considered in consultation with the BFMC and adjoining land owners. Undertake Community Engagement activity as required. Activities include adult and youth awareness and planning programs. Check & maintain fire and management trails as per relevant policies. Access FAFT for key trails that protect NPWS and nearby assets. Maintain fire trails as per Fire Trail Register and relevant BFCC polices. Ensure plan is in place, is acted upon and reviewed annually, for "Mudgee Common".	RFS CL LGA FRNSW Private FRNSW FCNSW CL RFS NPWS LGA NPWS NPWS LGA LGA LGA	RFS RFS RFS RFS RFS RFS RFS RFS	2021 2122 2223 2021 2122 223 2021
(Very High)	18	Kandos South Residential Area Charbon village	Human Settlement Human Settlement	Community Education Hazard Reduction Ignition Management Community Education Hazard Reduction Community Education Hazard Reduction Community Education Hazard Reduction Gommunity Education Hazard Reduction Ignition Management Preparedness Property Planning Community Education	2 Undertake Community Engagement Activity 38 Inspect & Maintain SFAZ - Crown Land 21 Prepare & implement Ignition Management Plan @ WTS 39 Undertake Community Engagement Activity 20 Undertake mechanical works in APZs as identified 39 Undertake Community Engagement Activity 16 Inspect a maintain LMZ 36 Inspect and maintain LMZ 2 Undertake Dommunity Engagement Activity 22 Undertake Durmunity Engagement Activity 22 Undertake burning in SFAZ 11 Inspect & maintain SFAZ 12 Inspect and maintain SFAZ 13 Implement remote area solid fuel fire ban in BFDP 14 Maintain Fire Trails 15 Maintain Fire Trails 16 Prepare & implement Fire Management Plan 2 Undertake Community Engagement Activity	Undertake Community Engagement activity as required. Activities include adult and youth awareness and planning programs. Prepare & implement Ignition Management & Prevention Plan at Waste Transfer Stations / Tips. Undertake Community Engagement activity as required. Activities include adult and youth awareness and planning programs. Undertake Community Engagement activity as required. Activities include adult and youth awareness and planning programs. These areas are to be monitored for fuel hazard development. Fuel management options will be considered in consultation with the BFMC and adjoining land owners. Undertake Community Engagement activity as required. Activities include adult and youth awareness and planning programs. Check & maintain fire and management trails as per relevant policies. Access FAFT for key trails that protect NPWS and nearby assets. Maintain fire trails as per Fire Trail Register and relevant BFCC polices. Ensure plan is in place, is acted upon and reviewed annually, for "Mudgee Common". Undertake Community Engagement activity as required. Activities include adult and youth awareness and planning programs.	RFS CL LGA FRNSW Private FRNSW FCNSW CL RFS NPWS LGA NPWS NPWS NPWS	RFS RFS RFS RFS RFS RFS RFS RFS	2021 2122 2223 2021 2122 223 2021
Very High)	18	Kandos South Residential Area Charbon village Common Road Residential Area Charles, Roberts & Anderson Roads Rural Development	Human Settlement Human Settlement Human Settlement Human Settlement	Community Education Hazard Reduction Ignition Management Community Education Hazard Reduction Community Education Hazard Reduction Community Education Hazard Reduction Ignition Management Preparedness Property Planning Community Education Community Education Community Education Community Education	2 Undertake Community Engagement Activity 38 Inspect & Maintain SFAZ - Crown Land 21 Prepare & implement Ignition Management Plan @ WTS 39 Undertake Community Engagement Activity 20 Undertake mechanical works in APZs as identified 39 Undertake Community Engagement Activity 16 Inspect & maintain LMZ 36 Inspect and maintain LMZ 2 Undertake Community Engagement Activity 22 Undertake Community Engagement Activity 24 Inspect & maintain SFAZ 41 Inspect & maintain SFAZ 41 Inspect & maintain SFAZ 42 Inspect and maintain SFAZ 43 Inspect in Maintain SFAZ 44 Inspect in Maintain SFAZ 45 Inspect in Maintain SFAZ 46 Inspect in Maintain SFAZ 47 Inspect in Maintain SFAZ 48 Inspect in Maintain SFAZ 49 Maintain Fire Trails 40 Prepare & implement Fire Management Plan 2 Undertake Community Engagement Activity	Undertake Community Engagement activity as required. Activities include adult and youth awareness and planning programs. Prepare & implement junition Management & Prevention Plan at Waste Transfer Stations / Tips. Undertake Community Engagement activity as required. Activities include adult and youth awareness and planning programs. Undertake Community Engagement activity as required. Activities include adult and youth awareness and planning programs. These areas are to be monitored for fuel hazard development. Fuel management options will be considered in consultation with the BFMC and adjoining land owners. Undertake Community Engagement activity as required. Activities include adult and youth awareness and planning programs. Check & maintain fire and management trails as per relevant policies. Access FAFT for key trails that protect NPWS and nearby assets. Maintain fire trails as per Fire Trail Register and relevant BFCC polices. Ensure plan is in place, is acted upon and reviewed annually, for "Mudgee Common". Undertake Community Engagement activity as required. Activities include adult and youth awareness and planning programs. Undertake Community Engagement activity as required. Activities include adult and youth awareness and planning programs.	RFS CL LGA FRNSW Private FRNSW FCNSW CL RFS NPWS LGA NPWS NPWS LGA LGA LGA	RFS RFS RFS RFS RFS RFS RFS RFS	2021 2122 2223 2021 2122 223 2021
(Very High)	18	Kandos South Residential Area Charbon village Common Road Residential Area	Human Settlement Human Settlement Human Settlement	Community Education Hazard Reduction Ignition Management Community Education Hazard Reduction Community Education Hazard Reduction Community Education Hazard Reduction Gommunity Education Hazard Reduction Ignition Management Preparedness Property Planning Community Education Community Education Community Education Hazard Reduction	2 Undertake Community Engagement Activity 38 Inspect & Maintain SFAZ - Crown Land 21 Prepare & implement Ignition Management Plan @ WTS 39 Undertake Community Engagement Activity 20 Undertake mechanical works in APZs as identified 39 Undertake Community Engagement Activity 16 Inspect a maintain LMZ 36 Inspect and maintain LMZ 2 Undertake Dommunity Engagement Activity 22 Undertake Durmunity Engagement Activity 22 Undertake burning in SFAZ 11 Inspect & maintain SFAZ 12 Inspect and maintain SFAZ 13 Implement remote area solid fuel fire ban in BFDP 14 Maintain Fire Trails 15 Maintain Fire Trails 16 Prepare & implement Fire Management Plan 2 Undertake Community Engagement Activity	Undertake Community Engagement activity as required. Activities include adult and youth awareness and planning programs. Prepare & implement Ignition Management & Prevention Plan at Waste Transfer Stations / Tips. Undertake Community Engagement activity as required. Activities include adult and youth awareness and planning programs. Undertake Community Engagement activity as required. Activities include adult and youth awareness and planning programs. These areas are to be monitored for fuel hazard development. Fuel management options will be considered in consultation with the BFMC and adjoining land owners. Undertake Community Engagement activity as required. Activities include adult and youth awareness and planning programs. Check & maintain fire and management trails as per relevant policies. Access FAFT for key trails that protect NPWS and nearby assets. Maintain fire trails as per Fire Trail Register and relevant BFCC polices. Ensure plan is in place, is acted upon and reviewed annually, for "Mudgee Common". Undertake Community Engagement activity as required. Activities include adult and youth awareness and planning programs.	RFS CL LGA FRNSW Private FRNSW FCNSW CL RFS NPWS LGA NPWS LGA LGA RFS RFS RFS	RFS RFS RFS RFS RFS RFS RFS RFS	[2021] [2122] [2223] [2122] [2223] [2122] [2223] [2122] [2223] [2122] [2223] [2122] [2223] [2122] [2223] [2122] [2223] [2122] [2223] [2122] [2223] [2122] [2223] [2122] [2223] [2122] [2223] [2122] [2223] [2122] [2223] [2122] [2223] [2122] [2223] [2122] [2223] [2122] [2223] [2122] [2
(Very High)	18 19 20 21	Kandos South Residential Area Charbon village Common Road Residential Area Charles, Roberts & Anderson Roads Rural Development Sawpit Road Residential Area	Human Settlement Human Settlement Human Settlement Human Settlement Human Settlement	Community Education Hazard Reduction Ignition Management Community Education Hazard Reduction Community Education Hazard Reduction Community Education Hazard Reduction Hazard Reduction Hazard Reduction Hazard Reduction Hazard Reduction Ignition Management Preparedness Property Planning Community Education Community Education Hazard Reduction Ignition Management Preparedness	2 Undertake Community Engagement Activity 38 Inspect & Maintain SFAZ - Crown Land 21 Prepare & implement (anition Management Plan @ WTS 39 Undertake Community Engagement Activity 0 Undertake enchanical works in APZs as identified 39 Undertake Community Engagement Activity 16 Inspect & maintain LMZ 36 Inspect and maintain SFAZ 2 Undertake Community Engagement Activity Undertake Community Engagement Activity 22 Undertake Community Engagement Activity 41 Inspect & maintain SFAZ 41 Inspect & maintain SFAZ 42 Implement remote area solid fuel fire ban in BFDP 43 Maintain Fire Trails 44 Prepare & implement Fire Management Plan 45 Undertake Community Engagement Activity 46 Undertake Community Engagement Activity 47 Undertake Community Engagement Activity 48 Implement remote area solid fuel fire ban in BFDP 48 Implement remote area solid fuel fire ban in BFDP 49 Maintain Fire Trails 40 Prepare & implement Fire Management Activity 41 Inspect & maintain SFAZ 42 Inspect & maintain SFAZ 43 Implement remote area solid fuel fire ban in BFDP 44 Inspect & maintain SFAZ 45 Implement remote area solid fuel fire ban in BFDP	Undertake Community Engagement activity as required. Activities include adult and youth awareness and planning programs. Prepare & implement Ignition Management & Prevention Plan at Waste Transfer Stations / Tips. Undertake Community Engagement activity as required. Activities include adult and youth awareness and planning programs. Undertake Community Engagement activity as required. Activities include adult and youth awareness and planning programs. These areas are to be monitored for fuel hazard development. Fuel management options will be considered in consultation with the BFMC and adjoining land owners. Undertake Community Engagement activity as required. Activities include adult and youth awareness and planning programs. Check & maintain fire and management trails as per relevant policies. Access FAFT for key trails that protect NPWS and nearby assets. Maintain fire trails as per Fire Trail Register and relevant BFCC polices. Ensure plan is in place, is acted upon and reviewed annually, for "Mudgee Common". Undertake Community Engagement activity as required. Activities include adult and youth awareness and planning programs. Undertake Community Engagement activity as required. Activities include adult and youth awareness and planning programs. Undertake Community Engagement activity as required. Activities include adult and youth awareness and planning programs. Check & maintain fire and management trails as per relevant policies. Access FAFT for key trails that protect NPWS and nearby assets.	RFS CL LGA FRNSW Private FRNSW Private FRNSW CL RFS NPWS LGA NPWS LGA NPWS LGA RFS RFS RFS LGA NPWS	RFS RFS RFS RFS RFS RFS RFS RFS	2021 2122 2223 2021 2122 2233 2023 2023 2023 2023 2023 2023 2023 2023 2023 2023
(Very High)	18 19 20 21 22	Charbon village Common Road Residential Area Charles, Roberts & Anderson Roads Rural Development Sawpit Road Residential Area Mt Bocoble Communications Site	Human Settlement Human Settlement Human Settlement Human Settlement Human Settlement Economic	Community Education Hazard Reduction Ignition Management Community Education Hazard Reduction Community Education Hazard Reduction Community Education Hazard Reduction Gommunity Education Hazard Reduction Ignition Management Preparedness Property Planning Community Education Community Education Hazard Reduction Ignition Management Preparedness Hazard Reduction	2 Undertake Community Engagement Activity 38 Inspect & Maintain SFAZ - Crown Land 21 Prepare & implement Ignition Management Plan @ WTS 39 Undertake Community Engagement Activity 20 Undertake Enderhanical works in APZs as identified 39 Undertake Community Engagement Activity 16 Inspect & maintain LMZ 36 Inspect and maintain SFAZ 2 Undertake Community Engagement Activity 22 Undertake burning in SFAZ 41 Inspect & maintain SFAZ 41 Inspect & maintain SFAZ 42 Undertake burning in SFAZ 43 Implement remote area solid fuel fire ban in BFDP 44 Maintain Fire Trails 40 Prepare & implement Fire Management Plan 40 Undertake Community Engagement Activity 41 Undertake Community Engagement Activity 42 Undertake Community Engagement Activity 43 Inspect & maintain SFAZ 44 Inspect & maintain SFAZ 45 Implement remote area solid fuel fire ban in BFDP 46 Maintain Fire Trails 47 Inspect & maintain SFAZ 48 Implement remote area solid fuel fire ban in BFDP 48 Maintain Fire Trails 49 Maintain Fire Trails 40 Inspect & maintain SFAZ 41 Inspect & maintain SFAZ 42 Inspect & maintain SFAZ 43 Implement remote area solid fuel fire ban in BFDP 44 Maintain Fire Trails 45 Inspect & maintain APZ	Undertake Community Engagement activity as required. Activities include adult and youth awareness and planning programs. Prepare & implement Ignition Management & Prevention Plan at Waste Transfer Stations / Tips. Undertake Community Engagement activity as required. Activities include adult and youth awareness and planning programs. Undertake Community Engagement activity as required. Activities include adult and youth awareness and planning programs. These areas are to be monitored for fuel hazard development. Fuel management options will be considered in consultation with the BFMC and adjoining land owners. Undertake Community Engagement activity as required. Activities include adult and youth awareness and planning programs. Check & maintain fire and management trails as per relevant policies. Access FAFT for key trails that protect NPWS and nearby assets. Maintain fire trails as per Fire Trail Register and relevant BFCC polices. Ensure plan is in place, is acted upon and reviewed annually, for "Mudgee Common". Undertake Community Engagement activity as required. Activities include adult and youth awareness and planning programs. Undertake Community Engagement activity as required. Activities include adult and youth awareness and planning programs. Council land in vicinity of Three Poles Check & maintain fire and management trails as per relevant policies. Access FAFT for key trails that protect NPWS and nearby assets. Inspect and maintain fire and management trails as per relevant policies. Access FAFT for key trails that protect NPWS and nearby assets. Inspect and maintain fire and management trails as per relevant policies. Access FAFT for key trails that protect NPWS and nearby assets.	RFS CL LGA FRNSW Private FRNSW Private FRNSW FCNSW CL RFS NPWS LGA NPWS LGA NPWS NPWS NPWS LGA LGA LGA LGA RFS RFS RFS RFS RFS RFS RFS RFS RFS LGA NPWS NPWS LGA	RFS RFS RFS RFS RFS RFS RFS RFS	2021 2122 2223 2021 2122 223 2021 2122 223 2021 2122 223 2021 2122 223 2021 2122 223 2021 2122 223 223 2021 2122 223 2021 2122 223 2021 2122 223 2021 212
(Very High)	18 19 20 21 22 23	Kandos South Residential Area Charbon village Common Road Residential Area Charles, Roberts & Anderson Roads Rural Development Sawpit Road Residential Area Mt Bocoble Communications Site Meroo Public Hall	Human Settlement Human Settlement Human Settlement Human Settlement Human Settlement Economic Cultural Heritage	Community Education Hazard Reduction Ignition Management Community Education Hazard Reduction Community Education Hazard Reduction Community Education Hazard Reduction Lignition Management Preparedness Property Planning Community Education Hazard Reduction	2 Undertake Community Engagement Activity 38 Inspect & Maintain SFAZ - Crown Land 21 Prepare & implement Ignition Management Plan @ WTS 39 Undertake Community Engagement Activity 0 Undertake mechanical works in APZs as identified 39 Undertake Community Engagement Activity 16 Inspect & maintain LMZ 36 Inspect and maintain LMZ 2 Undertake Community Engagement Activity 22 Undertake Community Engagement Activity 24 Undertake Community Engagement Activity 25 Undertake Sempting in SFAZ 26 Undertake Sempting in SFAZ 27 Undertake Sempting in SFAZ 28 Undertake Community Engagement Activity 29 Undertake Sempting in SFAZ 30 Maintain Fire Trails 31 Maintain Fire Trails 32 Undertake Community Engagement Activity 33 Undertake Community Engagement Activity 34 Inspect & maintain SFAZ 35 Inspect & maintain SFAZ 36 Inspect & maintain APZ 37 Maintain Fire Trails 38 Inspect & maintain APZ 39 Inspect & maintain APZ	Undertake Community Engagement activity as required. Activities include adult and youth awareness and planning programs. Prepare & implement Ignition Management & Prevention Plan at Waste Transfer Stations / Tips. Undertake Community Engagement activity as required. Activities include adult and youth awareness and planning programs. Undertake Community Engagement activity as required. Activities include adult and youth awareness and planning programs. These areas are to be monitored for fuel hazard development. Fuel management options will be considered in consultation with the BFMC and adjoining land owners. Undertake Community Engagement activity as required. Activities include adult and youth awareness and planning programs. Check & maintain fire and management trails as per relevant policies. Access FAFT for key trails that protect NPWS and nearby assets. Maintain fire trails as per Fire Trail Register and relevant BFCC polices. Ensure plan is in place, is acted upon and reviewed annually, for "Mudgee Common". Undertake Community Engagement activity as required. Activities include adult and youth awareness and planning programs. Undertake Community Engagement activity as required. Activities include adult and youth awareness and planning programs. Council land in vicinity of Three Poles Check & maintain fire and management trails as per relevant policies. Access FAFT for key trails that protect NPWS and nearby assets. Inspect and maintain APZ around sites (communication towers, radio huts) Inspect APZ and carny out maintenance when required.	RFS CL LGA FRNSW Private FRNSW Private FRNSW FCNSW CL RFS NPWS LGA NPWS NPWS LGA LGA RFS RFS LGA RFS RFS LGA RFS RFS LGA RPS LGA RPWS NPWS NPWS LGA RPWS NPWS	RFS	2021 2122 2223 2021 2122 2233 2021 2122 2233 2021 2122 2233 2021 2122 2233 2021 2122 2233 2233 2233 2233 2234
(Very High)	18 19 20 21 22	Charbon village Common Road Residential Area Charles, Roberts & Anderson Roads Rural Development Sawpit Road Residential Area Mt Bocoble Communications Site	Human Settlement Human Settlement Human Settlement Human Settlement Human Settlement Economic Cultural Heritage Cultural Heritage Cultural Heritage	Community Education Hazard Reduction Ignition Management Community Education Hazard Reduction Community Education Hazard Reduction Community Education Hazard Reduction Lignition Management Preparedness Property Planning Community Education Hazard Reduction	2 Undertake Community Engagement Activity 38 inspect & Maintain SFAZ - Crown Land 21 Prepare & implement Ignition Management Plan @ WTS 39 Undertake Community Engagement Activity 20 Undertake enchanical works in APZs as identified 39 Undertake Community Engagement Activity 16 Inspect & maintain LMZ 36 Inspect and maintain SFAZ 2 Undertake Community Engagement Activity 22 Undertake Community Engagement Activity 24 Undertake Community Engagement Activity 25 Undertake Community Engagement Activity 26 Undertake Trails 27 Maintain Fire Trails 37 Maintain Fire Trails 38 Maintain Fire Trails 40 Prepare & implement Fire Management Plan 2 Undertake Community Engagement Activity 41 Inspect & maintain SFAZ 42 Undertake Community Engagement Activity 43 Inspect & maintain SFAZ 44 Inspect & maintain SFAZ 45 Inspect & maintain SFAZ 46 Inspect & maintain APZ 47 Inspect & maintain APZ 48 Inspect & maintain APZ 49 Inspect & maintain APZ 30 Inspect and maintain APZ 31 Inspect and maintain APZ 32 Inspect and maintain APZ 33 Inspect and maintain APZ	Undertake Community Engagement activity as required. Activities include adult and youth awareness and planning programs. Prepare & implement junition Management & Prevention Plan at Waste Transfer Stations / Tips. Undertake Community Engagement activity as required. Activities include adult and youth awareness and planning programs. Undertake Community Engagement activity as required. Activities include adult and youth awareness and planning programs. These areas are to be monitored for fuel hazard development. Fuel management options will be considered in consultation with the BFMC and adjoining land owners. Undertake Community Engagement activity as required. Activities include adult and youth awareness and planning programs. Check & maintain fire and management trails as per relevant policies. Access FAFT for key trails that protect NPWS and nearby assets. Maintain fire trails as per Fire Trail Register and relevant BFCC polices. Ensure plan is in place, is acted upon and reviewed annually, for "Mudgee Common". Undertake Community Engagement activity as required. Activities include adult and youth awareness and planning programs. Undertake Community Engagement activity as required. Activities include adult and youth awareness and planning programs. Council land in vicinity of Three Poles Check & maintain fire and management trails as per relevant, policies. Access FAFT for key trails that protect NPWS and nearby assets. Inspect APZ and carry out maintenance when required.	RFS CL LGA FRNSW Private FRNSW Private FRNSW FCNSW CL RFS NPWS LGA NPWS LGA NPWS LGA LGA RFS RFS LGA RFS RFS LGA RFS RFS LGA NPWS LGA LGA RFS RFS LGA NPWS LGA LGA RFS RFS LGA NPWS LGA NPWS LGA LGA RFS RFS LGA NPWS LGA NPWS LGA NPWS NPWS LGA LGA NPWS LGA NPWS LGA LGA LGA LGA LGA LGA Private LGA	RFS	2021 2122 2223 2021 2122 2233 2021
Very High)	18 19 20 21 22 23 24 25 26	Kandos South Residential Area Charbon village Common Road Residential Area Charles, Roberts & Anderson Roads Rural Development Sawpit Road Residential Area Mt Bocoble Communications Site Meroc Public Hall Crudine Hall Cooks Gap Community Hall Bungaba - Community Hall	Human Settlement Human Settlement Human Settlement Human Settlement Human Settlement Economic Cultural Heritage Cultural Heritage Cultural Heritage Cultural Heritage	Community Education Hazard Reduction Ignition Management Community Education Hazard Reduction Community Education Hazard Reduction Hazard Reduction Community Education Hazard Reduction Gommunity Education Ignition Management Preparedness Property Planning Community Education Community Education Lazard Reduction Ignition Management Pengaredness Hazard Reduction	2 Undertake Community Engagement Activity 38 Inspect & Maintain SFAZ - Crown Land 21 Prepare & implement lgnition Management Plan @ WTS 39 Undertake Community Engagement Activity 20 Undertake mechanical works in APZs as identified 39 Undertake Community Engagement Activity 16 Inspect & maintain LMZ 36 Inspect and maintain LMZ 20 Undertake Community Engagement Activity 21 Undertake Dommunity Engagement Activity 22 Undertake burning in SFAZ 23 Inspect & maintain SFAZ 24 Inspect & maintain SFAZ 25 Implement remote area solid fuel fire ban in BFDP 37 Maintain Fire Trails 38 Maintain Fire Trails 40 Prepare & implement Fire Management Plan 40 Undertake Community Engagement Activity 41 Undertake Community Engagement Activity 42 Undertake Community Engagement Activity 43 Inspect & maintain SFAZ 44 Inspect & maintain SFAZ 45 Inspect & maintain APZ 46 Inspect & maintain APZ 47 Inspect & maintain APZ 48 Inspect and maintain APZ 49 Inspect and maintain APZ 40 Inspect and maintain APZ 40 Inspect and maintain APZ 41 Inspect and maintain APZ 42 Inspect and maintain APZ 43 Inspect and maintain APZ	Undertake Community Engagement activity as required. Activities include adult and youth awareness and planning programs. Prepare & implement Ignition Management & Prevention Plan at Waste Transfer Stations / Tips. Undertake Community Engagement activity as required. Activities include adult and youth awareness and planning programs. Undertake Community Engagement activity as required. Activities include adult and youth awareness and planning programs. These areas are to be monitored for fuel hazard development. Fuel management options will be considered in consultation with the BFMC and adjoining land owners. Undertake Community Engagement activity as required. Activities include adult and youth awareness and planning programs. Check & maintain fire and management trails as per relevant policies. Access FAFT for key trails that protect NPWS and nearby assets. Maintain fire trails as per Fire Trail Register and relevant BFCC polices. Ensure plan is in place, is acted upon and reviewed annually, for "Mudgee Common". Undertake Community Engagement activity as required. Activities include adult and youth awareness and planning programs. Undertake Community Engagement activity as required. Activities include adult and youth awareness and planning programs. Undertake Community for Three Poles Council land in vicinity of Three Poles Check & maintain fire and management trails as per relevant, policies. Access FAFT for key trails that protect NPWS and nearby assets. Inspect APZ and carry out maintenance when required	RFS CL LGA FRNSW Private FRNSW Private FRNSW FCNSW CL RFS NPWS LGA NPWS NPWS LGA LGA RFS RFS LGA RFS RFS LGA RFS RFS LGA RPS LGA RPWS NPWS NPWS LGA RPWS NPWS	RFS	2021 2122 2223 2021 2122 2233 2021
Very High)	18 19 20 21 22 23 24 25 26 27 27	Charbon village Common Road Residential Area Charles, Roberts & Anderson Roads Rural Development Sawpit Road Residential Area Mt Bocoble Communications Site Meroo Public Hall Crudine Hall Cooks Gap Community Hall Bungaba - Community Hall Mt Vincent Road Isolated Rural Properties	Human Settlement Human Settlement Human Settlement Human Settlement Human Settlement Cultural Heritage Cultural Heritage Cultural Heritage Cultural Heritage Human Settlement	Community Education Hazard Reduction Ignition Management Community Education Hazard Reduction Community Education Hazard Reduction Community Education Hazard Reduction Community Education Hazard Reduction Ignition Management Preparedness Property Planning Community Education Community Education Lignition Management Hazard Reduction	2 Undertake Community Engagement Activity 38 Inspect & Maintain SFAZ - Crown Land 21 Prepare & implement Ignition Management Plan @ WTS 39 Undertake Community Engagement Activity 20 Undertake Activity Engagement Activity 39 Undertake Community Engagement Activity 30 Engagement Activity 30 Engagement Activity 31 Engagement Activity 32 Engagement Activity 33 Inspect and maintain SFAZ 41 Undertake Community Engagement Activity 42 Undertake burning in SFAZ 43 Inspect & maintain SFAZ 44 Inspect & maintain SFAZ 45 Inspect & maintain SFAZ 46 Inspect & maintain SFAZ 47 Inspect & maintain SFAZ 48 Implement remote area solid fuel fire ban in BFDP 49 Maintain Fire Trails 40 Prepare & implement Fire Management Plan 2 Undertake Community Engagement Activity 40 Undertake Community Engagement Activity 41 Inspect & maintain SFAZ 42 Inspect & maintain SFAZ 43 Inspect & maintain APZ 43 Inspect & maintain APZ 43 Inspect and maintain APZ 44 Inspect and maintain APZ 45 Inspect and maintain APZ 46 Undertake Community Engagement Activity 47 Inspect and maintain APZ 48 Inspect and maintain APZ 49 Inspect and maintain APZ 40 Undertake Community Engagement Activity	Undertake Community Engagement activity as required. Activities include adult and youth awareness and planning programs. Prepare & implement lanition Management & Prevention Plan at Waste Transfer Stations / Tips. Undertake Community Engagement activity as required. Activities include adult and youth awareness and planning programs. Undertake Community Engagement activity as required. Activities include adult and youth awareness and planning programs. These areas are to be monitored for fuel hazard development. Fuel management options will be considered in consultation with the BFMC and adjoining land owners. Undertake Community Engagement activity as required. Activities include adult and youth awareness and planning programs. Check & maintain fire and management trails as per relevant policies. Access FAFT for key trails that protect NPWS and nearby assets. Maintain fire trails as per Fire Trail Register and relevant BFCC polices. Ensure plan is in place, is acted upon and reviewed annually, for "Mudgee Common". Undertake Community Engagement activity as required. Activities include adult and youth awareness and planning programs. Undertake Community Engagement activity as required. Activities include adult and youth awareness and planning programs. Council land in vicinity of Three Poles Check & maintain fire and management trails as per relevant policies. Access FAFT for key trails that protect NPWS and nearby assets. Inspect and maintain fire and management trails as per relevant policies. Access FAFT for key trails that protect NPWS and nearby assets. Inspect APZ and carry out maintenance when required Inspect APZ and carry out	RFS CL LGA FRNSW Private FRNSW Private FRNSW FCNSW CL RFS NPWS LGA NPWS LGA NPWS LGA LGA RFS RFS LGA RFS RFS LGA RFS RFS LGA NPWS LGA LGA RFS RFS LGA NPWS LGA LGA RFS RFS LGA NPWS LGA NPWS LGA LGA RFS RFS LGA NPWS LGA NPWS LGA NPWS NPWS LGA LGA NPWS LGA NPWS LGA LGA LGA LGA LGA LGA Private LGA	RFS	2021 2122 2223 2021 2122 2233 2021
/ery High)	18 19 20 21 22 23 24 25 26	Kandos South Residential Area Charbon village Common Road Residential Area Charles, Roberts & Anderson Roads Rural Development Sawpit Road Residential Area Mt Bocoble Communications Site Meroc Public Hall Crudine Hall Cooks Gap Community Hall Bungaba - Community Hall	Human Settlement Human Settlement Human Settlement Human Settlement Human Settlement Economic Cultural Heritage Cultural Heritage Cultural Heritage Cultural Heritage	Community Education Hazard Reduction Ignition Management Community Education Hazard Reduction Hazard Reduction Community Education Hazard Reduction Hazard Reduction Gommunity Education Hazard Reduction Ignition Management Preparedness Property Planning Community Education Gommunity Education Hazard Reduction Ignition Management Preparedness Hazard Reduction Community Education Community Education Community Education Community Education Community Education	2 Undertake Community Engagement Activity 38 Inspect & Maintain SFAZ - Crown Land 21 Prepare & implement Ignition Management Plan @ WTS 39 Undertake Community Engagement Activity 20 Undertake Enderhanical works in APZs as identified 39 Undertake Community Engagement Activity 16 Inspect & maintain LMZ 36 Inspect and maintain SFAZ 2 Undertake Community Engagement Activity 22 Undertake burning in SFAZ 41 Inspect & maintain SFAZ 41 Inspect & maintain SFAZ 41 Inspect & maintain SFAZ 42 Undertake Durning in SFAZ 43 Inspect & maintain SFAZ 44 Inspect & maintain SFAZ 45 Inspect & maintain SFAZ 46 Inspect & maintain SFAZ 47 Inspect & maintain SFAZ 48 Implement remote area solid fuel fire ban in BFDP 49 Maintain Fire Trails 40 Prepare & implement Fire Management Activity 2 Undertake Community Engagement Activity 42 Inspect & maintain SFAZ 43 Inspect & maintain SFAZ 44 Inspect & maintain APZ 45 Inspect & maintain APZ 46 Inspect & maintain APZ 47 Inspect and maintain APZ 48 Inspect and maintain APZ 49 Inspect and maintain APZ 40 Undertake Community Engagement Activity 41 Undertake Community Engagement Activity 42 Undertake Community Engagement Activity 43 Undertake Community Engagement Activity 44 Undertake Community Engagement Activity 45 Undertake Community Engagement Activity 46 Undertake Community Engagement Activity 47 Undertake Community Engagement Activity 48 Undertake Community Engagement Activity 49 Undertake Community Engagement Activity 40 Undertake Community Engagement Activity	Undertake Community Engagement activity as required. Activities include adult and youth awareness and planning programs. Prepare & implement Ignition Management & Prevention Plan at Waste Transfer Stations / Tips. Undertake Community Engagement activity as required. Activities include adult and youth awareness and planning programs. Undertake Community Engagement activity as required. Activities include adult and youth awareness and planning programs. These areas are to be monitored for fuel hazard development. Fuel management options will be considered in consultation with the BFMC and adjoining land owners. Undertake Community Engagement activity as required. Activities include adult and youth awareness and planning programs. Check & maintain fire and management trails as per relevant policies. Access FAFT for key trails that protect NPWS and nearby assets. Maintain fire trails as per Fire Trail Register and relevant BFCC polices. Ensure plan is in place, is acted upon and reviewed annually, for "Mudgee Common". Undertake Community Engagement activity as required. Activities include adult and youth awareness and planning programs. Undertake Community Engagement activity as required. Activities include adult and youth awareness and planning programs. Council land in vicinity of Three Poles Check & maintain fire and management trails as per relevant policies. Access FAFT for key trails that protect NPWS and nearby assets. Inspect APZ and carry out maintenance when required. Inspect APZ and carry out maintenance when requi	RFS CL LGA FRNSW Private FRNSW Private FRNSW CL RFS NPWS LGA NPWS NPWS LGA LGA LGA LGA RFS RFS LGA NPWS LGA LGA LGA LGA RFS RFS LGA RFS RFS LGA RFS	RFS	2021 2122 2223 2021 2122 2233 2021
ery High)	18 19 20 21 21 22 23 24 25 26 27 28	Charbon village Charbon village Common Road Residential Area Charles, Roberts & Anderson Roads Rural Development Sawpit Road Residential Area Mt Bocoble Communications Site Meroo Public Hall Crudine Hall Cooks Gap Community Hall Bungaba - Community Hall Mt Vincent Road Isolated Rural Properties Matland Bar Road Isolated Rural Properties	Human Settlement Human Settlement Human Settlement Human Settlement Human Settlement Economic Cultural Heritage Cultural Heritage Cultural Heritage Cultural Heritage Human Settlement Human Settlement	Community Education Hazard Reduction Ignition Management Community Education Hazard Reduction Hazard Reduction Hazard Reduction Hazard Reduction Hazard Reduction Gommunity Education Hazard Reduction Ignition Management Preparedness Property Planning Community Education Lazard Reduction Ignition Management Preparedness Hazard Reduction Community Education Community Education Community Education Community Education	2 Undertake Community Engagement Activity 38 Inspect & Maintain SFAZ - Crown Land 21 Prepare & implement Ignition Management Plan @ WTS 39 Undertake Community Engagement Activity 20 Undertake Endancial works in APZs as identified 39 Undertake Community Engagement Activity 16 Inspect a maintain LMZ 36 Inspect and maintain LMZ 37 Undertake Community Engagement Activity 28 Undertake Durmunity Engagement Activity 29 Undertake burning in SFAZ 40 Undertake burning in SFAZ 41 Inspect & maintain SFAZ 41 Inspect and maintain SFAZ 42 Undertake Durming in SFAZ 43 Implement remote area solid fuel fire ban in BFDP 44 Maintain Fire Trails 45 Undertake Community Engagement Activity 46 Undertake Community Engagement Activity 47 Undertake Community Engagement Activity 48 Implement remote area solid fuel fire ban in BFDP 49 Maintain Fire Trails 40 Implement remote area solid fuel fire ban in BFDP 40 Maintain Fire Trails 41 Inspect & maintain SFAZ 42 Inspect & maintain SFAZ 43 Inspect and maintain APZ 43 Inspect and maintain APZ 43 Inspect and maintain APZ 44 Inspect and maintain APZ 55 Undertake Community Engagement Activity 56 Undertake Community Engagement Activity 57 Undertake Community Engagement Activity 58 Undertake Community Engagement Activity 59 Undertake Community Engagement Activity 50 Undertake Community Engagement Activity 50 Undertake Community Engagement Activity 50 Undertake Community Engagement Activity 51 Undertake Community Engagement Activity 52 Undertake Community Engagement Activity 51 Undertake Community Engagement Activity	Undertake Community Engagement activity as required. Activities include adult and youth awareness and planning programs. Undertake Community Engagement activity as required. Activities include adult and youth awareness and planning programs. Undertake Community Engagement activity as required. Activities include adult and youth awareness and planning programs. Undertake Community Engagement activity as required. Activities include adult and youth awareness and planning programs. These areas are to be monitored for fuel hazard development. Fuel management options will be considered in consultation with the BFMC and adjoining land owners. Undertake Community Engagement activity as required. Activities include adult and youth awareness and planning programs. Check & maintain fire and management trails as per relevant policies. Access FAFT for key trails that protect NPWS and nearby assets. Maintain fire trails as per Fire Trail Register and relevant BFCC polices. Ensure plan is in place. is acted upon and reviewed annually, for "Mudgee Common". Undertake Community Engagement activity as required. Activities include adult and youth awareness and planning programs. Undertake Community finagement activity as required. Activities include adult and youth awareness and planning programs. Undertake Community of Three Poles. Check & maintain fire and management trails as per relevant policies. Access FAFT for key trails that protect NPWS and nearby assets. Inspect APZ and carry out maintenance when required Undertake Community Engagement activity as required. Activities include adult and youth awareness and planning programs. Undertake Community Engagement activity as required. Activities include adult	RFS CL LGA FRNSW Private FRNSW Private FRNSW FCNSW CL RFS NPWS LGA NPWS LGA LGA LGA RFS RFS RFS RFS LGA NPWS LGA LGA LGA LGA RFS RFS RFS LGA NPWS LGA LGA RFS RFS RFS RFS LGA NPWS LGA RFS	RFS	2021 2122 2223 2021 2122 223 223 223 223 223 223 223 223 223 22
ery High)	18 19 20 21 21 22 23 24 25 26 27 28	Charbon village Charbon village Common Road Residential Area Charles, Roberts & Anderson Roads Rural Development Sawpit Road Residential Area Mt Bocoble Communications Site Meroo Public Hall Crudine Hall Cooks Gap Community Hall Bungaba - Community Hall Mt Vincent Road Isolated Rural Properties Matland Bar Road Isolated Rural Properties	Human Settlement Human Settlement Human Settlement Human Settlement Human Settlement Economic Cultural Heritage Cultural Heritage Cultural Heritage Cultural Heritage Human Settlement Human Settlement	Community Education Hazard Reduction Ignition Management Community Education Hazard Reduction Hazard Reduction Community Education Hazard Reduction Hazard Reduction Gommunity Education Hazard Reduction Ignition Management Preparedness Property Planning Community Education Gommunity Education Hazard Reduction Ignition Management Preparedness Hazard Reduction Community Education Community Education Community Education Community Education Community Education	2 Undertake Community Engagement Activity 38 Inspect & Maintain SFAZ - Crown Land 21 Prepare & implement Ignition Management Plan @ WTS 39 Undertake Community Engagement Activity 20 Undertake Enderhanical works in APZs as identified 39 Undertake Community Engagement Activity 16 Inspect & maintain LMZ 36 Inspect and maintain LMZ 21 Undertake Community Engagement Activity 22 Undertake burning in SFAZ 41 Inspect & maintain SFAZ 41 Inspect & maintain SFAZ 42 Undertake burning in SFAZ 43 Inspect & maintain SFAZ 44 Inspect & maintain SFAZ 45 Inspect & maintain SFAZ 46 Inspect & maintain SFAZ 47 Inspect & maintain SFAZ 48 Inspect & maintain SFAZ 49 Inspect & maintain SFAZ 40 Undertake Community Engagement Activity 40 Undertake Community Engagement Activity 41 Inspect & maintain SFAZ 42 Inspect & maintain SFAZ 43 Inspect & maintain APZ 44 Inspect & maintain APZ 45 Inspect & maintain APZ 46 Inspect & maintain APZ 47 Inspect & maintain APZ 48 Inspect and maintain APZ 49 Inspect & maintain APZ 40 Undertake Community Engagement Activity 40 Undertake Community Engagement Activity 41 Undertake Community Engagement Activity 42 Undertake Community Engagement Activity 43 Undertake Community Engagement Activity 44 Undertake Community Engagement Activity 45 Undertake Community Engagement Activity 46 Undertake Community Engagement Activity 47 Undertake Community Engagement Activity 48 Undertake Community Engagement Activity 49 Undertake Community Engagement Activity 40 Undertake Community Engagement Activity 41 Undertake Community Engagement Activity 42 Undertake Community Engagement Activity 43 Undertake Community Engagement Activity 44 Undertake Community Engagement Activity 45 Undertake Community Engagement Activity 46 Undertake Community Engagement Activity 47 Undertake Community Engagement Activity 48 Undertake Community Engagement Activity 49 Undertake Community Engagement Activity	Undertake Community Engagement activity as required. Activities include adult and youth awareness and planning programs. Prepare & implement Ignition Management & Prevention Plan at Waste Transfer Stations / Tips. Undertake Community Engagement activity as required. Activities include adult and youth awareness and planning programs. Undertake Community Engagement activity as required. Activities include adult and youth awareness and planning programs. These areas are to be monitored for fuel hazard development. Fuel management options will be considered in consultation with the BFMC and adjoining land owners. Undertake Community Engagement activity as required. Activities include adult and youth awareness and planning programs. Check & maintain fire and management trails as per relevant policies. Access FAFT for key trails that protect NPWS and nearby assets. Maintain fire trails as per Fire Trail Register and relevant BFCC polices. Ensure plan is in place, is acted upon and reviewed annually, for "Mudgee Common". Undertake Community Engagement activity as required. Activities include adult and youth awareness and planning programs. Undertake Community Engagement activity as required. Activities include adult and youth awareness and planning programs. Council land in vicinity of Three Poles Check & maintain fire and management trails as per relevant policies. Access FAFT for key trails that protect NPWS and nearby assets. Inspect APZ and carry out maintenance when required. Inspect APZ and carry out maintenance when requi	RFS CL LGA FRNSW Private FRNSW Private FRNSW FCNSW CL RFS NPWS LGA NPWS LGA NPWS NPWS NPWS NPWS LGA LGA LGA LGA LGA LGA RFS	RFS	2021 2122 2223 2021 2122 223 2021 2122 223 2021 2122 223 223 2021 2122 223 223 223 223 223 223 223 223 223
ery High)	18 19 20 21 21 22 23 24 25 26 27 28	Charbon village Charbon village Common Road Residential Area Charles, Roberts & Anderson Roads Rural Development Sawpit Road Residential Area Mt Bocoble Communications Site Meroo Public Hall Crudine Hall Cooks Gap Community Hall Bungaba - Community Hall Mt Vincent Road Isolated Rural Properties Matland Bar Road Isolated Rural Properties	Human Settlement Human Settlement Human Settlement Human Settlement Human Settlement Economic Cultural Heritage Cultural Heritage Cultural Heritage Cultural Heritage Human Settlement Human Settlement	Community Education Hazard Reduction Ignition Management Community Education Hazard Reduction Hazard Reduction Community Education Hazard Reduction Hazard Reduction Gommunity Education Hazard Reduction Ignition Management Preparedness Property Planning Community Education Gommunity Education Hazard Reduction Ignition Management Preparedness Hazard Reduction Community Education Community Education Community Education Community Education Community Education	2 Undertake Community Engagement Activity 38 Inspect & Maintain SFAZ - Crown Land 21 Prepare & implement Ignition Management Plan @ WTS 39 Undertake Community Engagement Activity 20 Undertake Enderhanical works in APZs as identified 39 Undertake Community Engagement Activity 16 Inspect & maintain LMZ 36 Inspect and maintain LMZ 21 Undertake Community Engagement Activity 22 Undertake burning in SFAZ 41 Inspect & maintain SFAZ 41 Inspect & maintain SFAZ 42 Undertake burning in SFAZ 43 Implement remote area solid fuel fire ban in BFDP 44 Maintain Fire Trails 40 Prepare & implement Fire Management Plan 40 Undertake Community Engagement Activity 41 Undertake Community Engagement Activity 42 Undertake Community Engagement Activity 43 Inspect & maintain SFAZ 44 Implement remote area solid fuel fire ban in BFDP 45 Maintain Fire Trails 46 Implement remote area solid fuel fire ban in BFDP 47 Maintain Fire Trails 48 Implement remote area solid fuel fire ban in BFDP 48 Implement remote area solid fuel fire ban in BFDP 49 Maintain Fire Trails 50 Inspect & maintain SFAZ 51 Inspect & maintain APZ 52 Inspect a maintain APZ 53 Inspect and maintain APZ 54 Inspect and maintain APZ 55 Inspect and maintain APZ 66 Undertake Community Engagement Activity 67 Undertake Community Engagement Activity 68 Undertake Community Engagement Activity 69 Undertake Community Engagement Activity 70 Undertake Community Engagement Activity 71 Undertake Community Engagement Activity 72 Undertake Community Engagement Activity 73 Undertake Community Engagement Activity 74 Undertake Community Engagement Activity 75 Undertake Community Engagement Activity 76 Undertake Community Engagement Activity 77 Undertake Community Engagement Activity 78 Undertake Community Engagement Activity 79 Undertake Community Engagement Activity 70 Undertake Community Engagement Activity 70 Undertake Community Engagement Activity 70 Undertake Community Engagement Activity 71 Undertake Community Engagement Activity 72 Undertake Community Engagement Activity 74 Undertake Communi	Undertake Community Engagement activity as required. Activities include adult and youth awareness and planning programs. Undertake Community Engagement activity as required. Activities include adult and youth awareness and planning programs. Undertake Community Engagement activity as required. Activities include adult and youth awareness and planning programs. Undertake Community Engagement activity as required. Activities include adult and youth awareness and planning programs. These areas are to be monitored for fuel hazard development. Fuel management options will be considered in consultation with the BFMC and adjoining land owners. Undertake Community Engagement activity as required. Activities include adult and youth awareness and planning programs. Check & maintain fire and management trails as per relevant policies. Access FAFT for key trails that protect NPWS and nearby assets. Maintain fire trails as per Fire Trail Register and relevant BFCC polices. Ensure plan is in place. is acted upon and reviewed annually, for "Mudgee Common". Undertake Community Engagement activity as required. Activities include adult and youth awareness and planning programs. Undertake Community finagement activity as required. Activities include adult and youth awareness and planning programs. Undertake Community of Three Poles. Check & maintain fire and management trails as per relevant policies. Access FAFT for key trails that protect NPWS and nearby assets. Inspect APZ and carry out maintenance when required Undertake Community Engagement activity as required. Activities include adult and youth awareness and planning programs. Undertake Community Engagement activity as required. Activities include adult	RFS CL LGA FRNSW Private FRNSW Private FRNSW FCNSW CL RFS NPWS LGA NPWS LGA LGA LGA RFS RFS RFS RFS LGA NPWS LGA LGA LGA LGA RFS RFS RFS LGA NPWS LGA LGA RFS RFS RFS RFS LGA NPWS LGA RFS	RFS	2021 2122 2223 2021 2122 223 223 223 223 223 223 223 223 223 22
/ery High)	18 19 20 21 21 22 23 24 25 26 27 28	Charbon village Charbon village Common Road Residential Area Charles, Roberts & Anderson Roads Rural Development Sawpit Road Residential Area Mt Bocoble Communications Site Meroo Public Hall Crudine Hall Cooks Gap Community Hall Bungaba - Community Hall Mt Vincent Road Isolated Rural Properties Matland Bar Road Isolated Rural Properties	Human Settlement Human Settlement Human Settlement Human Settlement Human Settlement Economic Cultural Heritage Cultural Heritage Cultural Heritage Cultural Heritage Human Settlement Human Settlement	Community Education Hazard Reduction Ignition Management Community Education Hazard Reduction Hazard Reduction Community Education Hazard Reduction Hazard Reduction Gommunity Education Hazard Reduction Ignition Management Preparedness Property Planning Community Education Gommunity Education Hazard Reduction Ignition Management Preparedness Hazard Reduction Community Education Community Education Community Education Community Education Community Education	2 Undertake Community Engagement Activity 38 Inspect & Maintain SFAZ - Crown Land 21 Prepare & implement Ignition Management Plan @ WTS 39 Undertake Community Engagement Activity 20 Undertake Endancial works in APZs as identified 39 Undertake Community Engagement Activity 16 Inspect & maintain LMZ 36 Inspect and maintain SFAZ 2 Undertake Community Engagement Activity 22 Undertake burning in SFAZ 41 Inspect & maintain SFAZ 41 Inspect & maintain SFAZ 42 Undertake burning in SFAZ 43 Inspect & maintain SFAZ 44 Inspect & maintain SFAZ 45 Inspect & maintain SFAZ 46 Inspect & maintain SFAZ 47 Inspect & maintain SFAZ 48 Implement remote area solid fuel fire ban in BFDP 49 Maintain Fire Trails 40 Prepare & implement Fire Management Plan 2 Undertake Community Engagement Activity 40 Inspect & maintain SFAZ 41 Inspect & maintain SFAZ 42 Inspect & maintain SFAZ 43 Inspect & maintain APZ 43 Inspect & maintain APZ 43 Inspect & maintain APZ 43 Inspect and maintain APZ 43 Inspect and maintain APZ 43 Inspect and maintain APZ 44 Undertake Community Engagement Activity 45 Undertake Community Engagement Activity 46 Undertake Community Engagement Activity 47 Undertake Community Engagement Activity 48 Undertake Community Engagement Activity 49 Undertake Community Engagement Activity 40 Undertake Community Engagement Activity 41 Undertake Community Engagement Activity 42 Undertake burning in SFAZ 43 Undertake burning in SFAZ 44 Undertake burning in SFAZ 45 Undertake burning in SFAZ 46 Undertake burning in IMZ in 2223	Undertake Community Engagement activity as required. Activities include adult and youth awareness and planning programs. Undertake Community Engagement activity as required. Activities include adult and youth awareness and planning programs. Undertake Community Engagement activity as required. Activities include adult and youth awareness and planning programs. Undertake Community Engagement activity as required. Activities include adult and youth awareness and planning programs. These areas are to be monitored for fuel hazard development. Fuel management options will be considered in consultation with the BFMC and adjoining land owners. Undertake Community Engagement activity as required. Activities include adult and youth awareness and planning programs. Check & maintain fire and management trails as per relevant policies. Access FAFT for key trails that protect NPWS and nearby assets. Maintain fire trails as per Fire Trail Register and relevant BFCC polices. Ensure plan is in place. is acted upon and reviewed annually, for "Mudgee Common". Undertake Community Engagement activity as required. Activities include adult and youth awareness and planning programs. Undertake Community finagement activity as required. Activities include adult and youth awareness and planning programs. Undertake Community of Three Poles. Check & maintain fire and management trails as per relevant policies. Access FAFT for key trails that protect NPWS and nearby assets. Inspect APZ and carry out maintenance when required Undertake Community Engagement activity as required. Activities include adult and youth awareness and planning programs. Undertake Community Engagement activity as required. Activities include adult	RFS CL LGA FRNSW Private FRNSW Private FRNSW FCNSW CL RFS NPWS LGA NPWS LGA NPWS LGA LGA LGA LGA LGA RFS RFS LGA NPWS NPWS LGA RFS RFS RFS LGA NPWS NPWS NPWS NPWS NPWS NPWS NPWS NPWS	RFS	2021 2122 2223 2021 2122 2233 2021 2122 2233 2021 2122 2233 2021 2122 2233 2021 2122 2233 2021 2122 2233 2021 2122 2233 2021 2122 2233 2021 2122 2233 2021
ery High)	18 19 20 21 21 22 23 24 25 26 27 28	Charbon village Charbon village Common Road Residential Area Charles, Roberts & Anderson Roads Rural Development Sawpit Road Residential Area Mt Bocoble Communications Site Meroo Public Hall Crudine Hall Cooks Gap Community Hall Bungaba - Community Hall Mt Vincent Road Isolated Rural Properties Matland Bar Road Isolated Rural Properties	Human Settlement Human Settlement Human Settlement Human Settlement Human Settlement Economic Cultural Heritage Cultural Heritage Cultural Heritage Cultural Heritage Human Settlement Human Settlement	Community Education Hazard Reduction Ignition Management Community Education Hazard Reduction Hazard Reduction Hazard Reduction Hazard Reduction Hazard Reduction Gommunity Education Hazard Reduction Ignition Management Preparedness Property Planning Community Education Lazard Reduction Ignition Management Preparedness Hazard Reduction Community Education	2 Undertake Community Engagement Activity 38 Inspect & Maintain SFAZ - Crown Land 21 Prepare & implement Ignition Management Plan @ WTS 39 Undertake Community Engagement Activity 20 Undertake Endancial works in APZs as identified 39 Undertake Community Engagement Activity 16 Inspect and maintain LMZ 36 Inspect and maintain LMZ 20 Undertake Community Engagement Activity 21 Undertake Durmunity Engagement Activity 22 Undertake burning in SFAZ 23 Inspect a maintain SFAZ 24 Inspect & maintain SFAZ 26 Inspect and maintain SFAZ 27 Inspect & maintain SFAZ 38 Implement remote area solid fuel fire ban in BFDP 39 Maintain Fire Trails 30 Maintain Fire Trails 31 Maintain Fire Trails 32 Undertake Community Engagement Activity 33 Inspect & maintain SFAZ 34 Inspect & maintain SFAZ 35 Inspect & maintain SFAZ 36 Inspect & maintain SFAZ 37 Maintain Fire Trails 38 Inspect & maintain APZ 39 Inspect & maintain APZ 30 Inspect & maintain APZ 31 Inspect & maintain APZ 32 Undertake Community Engagement Activity 33 Inspect and maintain APZ 34 Inspect & maintain APZ 35 Inspect & maintain APZ 46 Undertake Community Engagement Activity 47 Undertake Community Engagement Activity 48 Undertake Community Engagement Activity 49 Undertake Community Engagement Activity 40 Undertake Community Engagement Activity 40 Undertake Community Engagement Activity 41 Undertake Uning In SFAZ 42 Undertake burning In SFAZ 43 Undertake burning In SFAZ 44 Undertake burning In SFAZ 45 Undertake burning In SFAZ 46 Undertake burning In SFAZ 47 Undertake burning In SFAZ 48 Undertake burning In SFAZ	Undertake Community Engagement activity as required. Activities include adult and youth awareness and planning programs. Undertake Community Engagement activity as required. Activities include adult and youth awareness and planning programs. Undertake Community Engagement activity as required. Activities include adult and youth awareness and planning programs. Undertake Community Engagement activity as required. Activities include adult and youth awareness and planning programs. These areas are to be monitored for fuel hazard development. Fuel management options will be considered in consultation with the BFMC and adjoining land owners. Undertake Community Engagement activity as required. Activities include adult and youth awareness and planning programs. Check & maintain fire and management trails as per relevant policies. Access FAFT for key trails that protect NPWS and nearby assets. Maintain fire trails as per Fire Trail Register and relevant BFCC polices. Ensure plan is in place. is acted upon and reviewed annually, for "Mudgee Common". Undertake Community Engagement activity as required. Activities include adult and youth awareness and planning programs. Undertake Community finagement activity as required. Activities include adult and youth awareness and planning programs. Undertake Community of Three Poles. Check & maintain fire and management trails as per relevant policies. Access FAFT for key trails that protect NPWS and nearby assets. Inspect APZ and carry out maintenance when required Undertake Community Engagement activity as required. Activities include adult and youth awareness and planning programs. Undertake Community Engagement activity as required. Activities include adult	RFS CL LGA FRNSW Private FRNSW Private FRNSW FCNSW CL RFS NPWS LGA NPWS LGA LGA LGA LGA LGA NPWS LGA LGA LGA LGA RFS	RFS	2021 2122 2223 2223 2223
ery High)	18 19 20 21 22 23 24 25 26 27 28 29	Charbon village Common Road Residential Area Charles, Roberts & Anderson Roads Rural Development Sawpit Road Residential Area Mt Bocoble Communications Site Meroo Public Hall Crudine Hall Cooks Gap Community Hall Bungaba - Community Hall Mt Vincent Road Isolated Rural Properties Matland Bar Road Isolated Rural Properties Matland Bar Road Isolated Rural Properties Uralba - Frog Rock Rural Development	Human Settlement Human Settlement Human Settlement Human Settlement Human Settlement Economic Cultural Heritage Cultural Heritage Human Settlement Human Settlement Human Settlement Human Settlement Human Settlement	Community Education Hazard Reduction Ignition Management Community Education Hazard Reduction Hazard Reduction Hazard Reduction Hazard Reduction Hazard Reduction Gommunity Education Hazard Reduction Ignition Management Preparedness Property Planning Community Education Lazard Reduction Ignition Management Preparedness Hazard Reduction Community Education	2 Undertake Community Engagement Activity 38 Inspect & Maintain SFAZ - Crown Land 21 Prepare & Implement Ignition Management Plan @ WTS 39 Undertake Community Engagement Activity 20 Undertake Endancial works in APZs as identified 39 Undertake Community Engagement Activity 16 Inspect & maintain LMZ 36 Inspect and maintain SFAZ 2 Undertake Community Engagement Activity 22 Undertake Community Engagement Activity 22 Undertake burning in SFAZ 41 Inspect & maintain SFAZ 43 Inspect & maintain SFAZ 44 Inspect & maintain SFAZ 45 Inspect & maintain SFAZ 46 Inspect & maintain SFAZ 47 Inspect & maintain SFAZ 48 Implement remote area solid fuel fire ban in BFDP 49 Maintain Fire Trails 40 Prepare & implement Fire Management Plan 40 Undertake Community Engagement Activity 41 Inspect & maintain SFAZ 42 Inspect & maintain SFAZ 43 Inspect & maintain SFAZ 44 Inspect & maintain APZ 45 Inspect & maintain APZ 46 Inspect & maintain APZ 47 Inspect & maintain APZ 48 Inspect & maintain APZ 49 Inspect & maintain APZ 40 Inspect and maintain APZ 41 Inspect and maintain APZ 42 Undertake Community Engagement Activity 43 Undertake Community Engagement Activity 44 Undertake Community Engagement Activity 45 Undertake Community Engagement Activity 46 Undertake Undertake Community Engagement Activity 47 Undertake Undertake Durn in LMZ in 2223 48 Undertake burn in LMZ in 2223 49 Undertake burn in LMZ in 2223 40 Undertake burn in LMZ in 2223 41 Undertake burn in LMZ in 2223	Undertake Community Engagement activity as required. Activities include adult and youth awareness and planning programs. Undertake Community Engagement activity as required. Activities include adult and youth awareness and planning programs. Undertake Community Engagement activity as required. Activities include adult and youth awareness and planning programs. Undertake Community Engagement activity as required. Activities include adult and youth awareness and planning programs. These areas are to be monitored for fuel hazard development. Fuel management options will be considered in consultation with the BFMC and adjoining land owners. Undertake Community Engagement activity as required. Activities include adult and youth awareness and planning programs. Check & maintain fire and management trails as per relevant policies. Access FAFT for key trails that protect NPWS and nearby assets. Maintain fire trails as per Fire Trail Register and relevant BFCC polices. Ensure plan is in place. is acted upon and reviewed annually, for "Mudgee Common". Undertake Community Engagement activity as required. Activities include adult and youth awareness and planning programs. Undertake Community finagement activity as required. Activities include adult and youth awareness and planning programs. Undertake Community of Three Poles. Check & maintain fire and management trails as per relevant policies. Access FAFT for key trails that protect NPWS and nearby assets. Inspect APZ and carry out maintenance when required Undertake Community Engagement activity as required. Activities include adult and youth awareness and planning programs. Undertake Community Engagement activity as required. Activities include adult	RFS CL LGA FRNSW Private FRNSW Private FRNSW FCNSW CL RFS NPWS LGA NPWS LGA NPWS LGA LGA LGA LGA LGA RFS RFS LGA NPWS NPWS LGA RFS RFS RFS LGA NPWS NPWS NPWS NPWS NPWS NPWS NPWS NPWS	RFS	2021 2122 2223 2021
ery High)	18 19 20 21 22 23 24 25 26 27 28 29	Charbon village Common Road Residential Area Charles, Roberts & Anderson Roads Rural Development Sawpit Road Residential Area Mt Bocoble Communications Site Meroo Public Hall Crudine Hall Cooks Gap Community Hall Bungaba - Community Hall Mt Vincent Road Isolated Rural Properties Matland Bar Road Isolated Rural Properties Matland Bar Road Isolated Rural Properties Uralba - Frog Rock Rural Development	Human Settlement Human Settlement Human Settlement Human Settlement Human Settlement Economic Cultural Heritage Cultural Heritage Human Settlement Human Settlement Human Settlement Human Settlement Human Settlement	Community Education Hazard Reduction Ignition Management Community Education Hazard Reduction Hazard Reduction Hazard Reduction Hazard Reduction Hazard Reduction Gommunity Education Hazard Reduction Ignition Management Preparedness Property Planning Community Education Lazard Reduction Ignition Management Preparedness Hazard Reduction Community Education	2 Undertake Community Engagement Activity 38 Inspect & Maintain SFAZ - Crown Land 21 Prepare & Implement Ignition Management Plan @ WTS 39 Undertake Community Engagement Activity 20 Undertake Endancial works in APZs as identified 39 Undertake Community Engagement Activity 16 Inspect & maintain LMZ 26 Inspect and maintain SFAZ 27 Undertake Community Engagement Activity 28 Undertake Community Engagement Activity 29 Undertake burning in SFAZ 40 Inspect & maintain SFAZ 41 Inspect & maintain SFAZ 42 Inspect & maintain SFAZ 43 Inspect & maintain SFAZ 44 Inspect & maintain SFAZ 45 Inspect & maintain SFAZ 46 Inspect & maintain SFAZ 47 Indertake Community Engagement Activity 48 Undertake Community Engagement Activity 49 Undertake Community Engagement Activity 40 Inspect & maintain SFAZ 41 Inspect & maintain SFAZ 42 Inspect & maintain SFAZ 43 Inspect & maintain APZ 44 Inspect & maintain APZ 45 Inspect & maintain APZ 46 Inspect & maintain APZ 47 Inspect & maintain APZ 48 Inspect and maintain APZ 49 Inspect & maintain APZ 40 Undertake Community Engagement Activity 40 Undertake Community Engagement Activity 41 Undertake Community Engagement Activity 42 Undertake Community Engagement Activity 43 Undertake Community Engagement Activity 44 Undertake Undertake Durn in LMZ in 2223 45 Undertake Burn in LMZ in 2223 46 Undertake Burn in LMZ in 2223 46 Undertake Burn in LMZ in 2223 46 Undertake Burn in LMZ in 1222	Undertake Community Engagement activity as required. Activities include adult and youth awareness and planning programs. Undertake Community Engagement activity as required. Activities include adult and youth awareness and planning programs. Undertake Community Engagement activity as required. Activities include adult and youth awareness and planning programs. Undertake Community Engagement activity as required. Activities include adult and youth awareness and planning programs. These areas are to be monitored for fuel hazard development. Fuel management options will be considered in consultation with the BFMC and adjoining land owners. Undertake Community Engagement activity as required. Activities include adult and youth awareness and planning programs. Check & maintain fire and management trails as per relevant policies. Access FAFT for key trails that protect NPWS and nearby assets. Maintain fire trails as per Fire Trail Register and relevant BFCC polices. Ensure plan is in place. is acted upon and reviewed annually, for "Mudgee Common". Undertake Community Engagement activity as required. Activities include adult and youth awareness and planning programs. Undertake Community finagement activity as required. Activities include adult and youth awareness and planning programs. Undertake Community of Three Poles. Check & maintain fire and management trails as per relevant policies. Access FAFT for key trails that protect NPWS and nearby assets. Inspect APZ and carry out maintenance when required Undertake Community Engagement activity as required. Activities include adult and youth awareness and planning programs. Undertake Community Engagement activity as required. Activities include adult	RFS CL LGA FRNSW Private FRNSW Private FRNSW FCNSW CL RFS NPWS LGA NPWS NPWS NPWS NPWS LGA LGA LGA LGA LGA LGA Private LGA RFS	RFS	2021 2122 2223 2223 2222 2223 2222 2223 2222 2223 2222 2223 2222 2223 2223 2222 2223
ery High)	18 19 20 21 22 23 24 25 26 27 28 29	Charbon village Common Road Residential Area Charles, Roberts & Anderson Roads Rural Development Sawpit Road Residential Area Mt Bocoble Communications Site Meroo Public Hall Crudine Hall Cooks Gap Community Hall Bungaba - Community Hall Mt Vincent Road Isolated Rural Properties Matland Bar Road Isolated Rural Properties Matland Bar Road Isolated Rural Properties Uralba - Frog Rock Rural Development	Human Settlement Human Settlement Human Settlement Human Settlement Human Settlement Economic Cultural Heritage Cultural Heritage Human Settlement Human Settlement Human Settlement Human Settlement Human Settlement	Community Education Hazard Reduction Ignition Management Community Education Hazard Reduction Hazard Reduction Hazard Reduction Hazard Reduction Hazard Reduction Gommunity Education Hazard Reduction Ignition Management Preparedness Property Planning Community Education Lazard Reduction Ignition Management Preparedness Hazard Reduction Community Education	2 Undertake Community Engagement Activity 38 inspect & Maintain SFAZ - Crown Land 21 Prepare & implement Ignition Management Plan @ WTS 39 Undertake Community Engagement Activity 20 Undertake Community Engagement Activity 39 Undertake Community Engagement Activity 30 Inspect & maintain LMZ 36 Inspect and maintain SFAZ 20 Undertake Community Engagement Activity 30 Inspect and maintain SFAZ 41 Inspect & maintain SFAZ 42 Undertake Community Engagement Activity 43 Inspect & maintain SFAZ 44 Inspect & maintain SFAZ 45 Inspect & maintain SFAZ 46 Maintain Fire Trails 47 Maintain Fire Trails 48 Prepare & implement Fire Management Plan 49 Undertake Community Engagement Activity 40 Prepare & implement Fire Management Plan 40 Prepare & implement Fire Management Plan 40 Undertake Community Engagement Activity 41 Inspect & maintain SFAZ 42 Inspect & maintain SFAZ 43 Inspect a maintain APZ 44 Inspect & maintain APZ 45 Inspect & maintain APZ 46 Inspect & maintain APZ 47 Inspect & maintain APZ 48 Inspect and maintain APZ 49 Undertake Community Engagement Activity 40 Undertake Community Engagement Activity 41 Undertake Community Engagement Activity 42 Undertake Community Engagement Activity 43 Inspect and maintain APZ 44 Undertake Community Engagement Activity 45 Undertake Community Engagement Activity 46 Undertake Durn in LMZ in 2223 47 Undertake burn in LMZ in 2223 48 Undertake burn in SFAZ in 2425 49 Undertake burn in SFAZ in 2425 40 Undertake burn in SFAZ in 2423 40 Undertake burn in SFAZ in 2423 41 Undertake burn in SFAZ in 2423 42 Undertake burn in SFAZ in 2423 43 Inspect are and a service and serv	Undertake Community Engagement activity as required. Activities include adult and youth awareness and planning programs. Prepare & Implement Ignition Management & Prevention Plan at Waste Transfer Stations / Tips. Undertake Community Engagement activity as required. Activities include adult and youth awareness and planning programs. Undertake Community Engagement activity as required. Activities include adult and youth awareness and planning programs. Undertake Community Engagement activity as required. Activities include adult and youth awareness and planning programs. Undertake Community Engagement activity as required. Activities include adult and youth awareness and planning programs. Check & maintain fire and management trails as per relevant policies. Access FAFT for key trails that protect NPWS and nearby assets. Maintain fire trails as per Fire Trail Register and relevant BFCC polices. Ensure plan is in place, is acted upon and reviewed annually, for "Mudgee Common". Undertake Community Engagement activity as required. Activities include adult and youth awareness and planning programs. Undertake Community Engagement activity as required. Activities include adult and youth awareness and planning programs. Council land in vicinity of Three Poles Check & maintain fire and management trails as per relevant policies. Access FAFT for key trails that protect NPWS and nearby assets. Inspect APZ and carry out maintenance when required Undertake Community Engagement activity as required. Activities include adult and youth awareness and planning programs. Undertake Community Engagement activity as required. Activities include adult and youth awareness and planning programs. Undertake Community Engagement activity as required activities include adult and youth awareness and planning programs. Un	RFS CL CL LGA FRNSW Private FRNSW Private FRNSW CL RFS NPWS LGA NPWS LGA LGA LGA NPWS LGA LGA NPWS LGA LGA NPWS LGA LGA NPWS RFS RFS RFS RFS RFS RFS RFS RFS RFS RF	RFS	2021 2122 2223 2223 2222 2223 2222 2223 2222 2223 2222 2223 2222 2223 2223 2222 2223
ery High)	18 19 20 21 22 23 24 25 26 27 28 29	Charbon village Common Road Residential Area Charles, Roberts & Anderson Roads Rural Development Sawpit Road Residential Area Mt Bocoble Communications Site Meroo Public Hall Crudine Hall Cooks Gap Community Hall Bungaba - Community Hall Mt Vincent Road Isolated Rural Properties Matland Bar Road Isolated Rural Properties Matland Bar Road Isolated Rural Properties Uralba - Frog Rock Rural Development	Human Settlement Human Settlement Human Settlement Human Settlement Human Settlement Economic Cultural Heritage Cultural Heritage Human Settlement Human Settlement Human Settlement Human Settlement Human Settlement	Community Education Hazard Reduction Ignition Management Community Education Hazard Reduction Hazard Reduction Hazard Reduction Community Education Hazard Reduction Gommunity Education Hazard Reduction Ignition Management Preparedness Property Planning Community Education Community Education Ignition Management Preparedness Property Planning Community Education Hazard Reduction Hazard Reduction Hazard Reduction Hazard Reduction Hazard Reduction Community Education Hazard Reduction	2 Undertake Community Engagement Activity 38 Inspect & Maintain SFAZ - Crown Land 21 Prepare & implement Ignition Management Plan @ WTS 39 Undertake Community Engagement Activity 20 Undertake Community Engagement Activity 39 Undertake Community Engagement Activity 30 Inspect & maintain LMZ 36 Inspect and maintain LMZ 36 Inspect and maintain SFAZ 40 Undertake Demonator SFAZ 41 Inspect & maintain SFAZ 42 Undertake burning in SFAZ 43 Inspect & maintain SFAZ 44 Inspect & maintain SFAZ 45 Inspect & maintain SFAZ 46 Inspect & maintain SFAZ 47 Inspect & maintain SFAZ 48 Implement remote area solid fuel fire ban in BFDP 49 Maintain Fire Trails 40 Prepare & implement Fire Management Plan 40 Undertake Community Engagement Activity 41 Inspect & maintain SFAZ 42 Inspect & maintain SFAZ 43 Inspect & maintain SFAZ 44 Inspect & maintain SFAZ 45 Inspect & maintain SFAZ 46 Inspect & maintain SFAZ 47 Inspect & maintain SFAZ 48 Inspect & maintain SFAZ 49 Inspect & maintain APZ 40 Undertake Community Engagement Activity 40 Undertake Community Engagement Activity 41 Undertake Community Engagement Activity 42 Undertake Community Engagement Activity 43 Inspect and maintain APZ 44 Undertake Community Engagement Activity 45 Undertake Community Engagement Activity 46 Undertake Community Engagement Activity 47 Undertake Community Engagement Activity 48 Undertake Durn in LMZ in 2223 49 Undertake Durn in LMZ in 2223 40 Undertake burn in LMZ in 2223 41 Undertake burn in LMZ in 2223 42 Undertake burn in SFAZ in 2223 43 Undertake burn in SFAZ in 2223 44 Undertake burn in SFAZ in 2223 45 Undertake burn in SFAZ in 2223 46 Undertake burn in SFAZ in 2223 47 Undertake burn in SFAZ in 2223 48 Implement remote area solid fuel fire ban in BFDP	Undertake Community Engagement activity as required. Activities include adult and youth awareness and planning programs. Prepare & implement Ignition Management & Prevention Plan at Waste Transfer Stations / Tips. Undertake Community Engagement activity as required. Activities include adult and youth awareness and planning programs. These areas are to be monitored for fuel hazard development. Fuel management options will be considered in consultation with the BFMC and adjoining land owners. Undertake Community Engagement activity as required. Activities include adult and youth awareness and planning programs. Check & maintain fire rand management trails as per relevant policies. Access FAFT for key trails that protect NPWS and nearby assets. Maintain fire trails as per Fire Trail Register and relevant BFCC polices. Ensure plan is in place, is acted upon and reviewed annually, for Mudgec Common*. Undertake Community Engagement activity as required. Activities include adult and youth awareness and planning programs. Undertake Community Engagement activity as required. Activities include adult and youth awareness and planning programs. Council land in vicinity of Three Poles Check & maintain fire and management trails as per relevant policies. Access FAFT for key trails that protect NPWS and nearby assets. Inspect and maintain APZ around sites (communication towers, radio huts) Inspect APZ and carry out maintenance when required Undertake Community Engagement activity as required. Activities include adult and youth awareness and planning programs. Undertake Community Engagement activity as required. Activities include adult and youth awareness and planning programs. Undertake Community Engagement activity as required. Activities include adult and youth awareness and planning programs. Undertake Community Engagement activity as required. Acti	RFS CL LGA FRNSW Private FRNSW Private FRNSW FCNSW CL RFS NPWS LGA NPWS NPWS NPWS NPWS LGA LGA LGA LGA LGA LGA PFS RFS RFS RFS RFS RFS RFS RFS RFS RFS R	RFS	2021 2122 2223 2223 2222 2223 2222 2223 2222 2223 2222 2223 2222 2223 2223 2222 2223
ery High)	18 19 20 21 22 23 24 25 26 27 28 29	Charbon village Common Road Residential Area Charles, Roberts & Anderson Roads Rural Development Sawpit Road Residential Area Mt Bocoble Communications Site Meroo Public Hall Crudine Hall Cooks Gap Community Hall Bungaba - Community Hall Mt Vincent Road Isolated Rural Properties Matland Bar Road Isolated Rural Properties Matland Bar Road Isolated Rural Properties Uralba - Frog Rock Rural Development	Human Settlement Human Settlement Human Settlement Human Settlement Human Settlement Economic Cultural Heritage Cultural Heritage Human Settlement Human Settlement Human Settlement Human Settlement Human Settlement	Community Education Hazard Reduction Ignition Management Community Education Hazard Reduction Community Education Hazard Reduction Hazard Reduction Hazard Reduction Hazard Reduction Ignition Management Preparedness Property Planning Community Education Hazard Reduction Ignition Management Preparedness Property Planning Community Education Hazard Reduction Ignition Management Preparedness Hazard Reduction Hazard Reduction Hazard Reduction Hazard Reduction Hazard Reduction Hazard Reduction Community Education Lignition Management Ignition Management	2 Undertake Community Engagement Activity 38 inspect & Maintain SFAZ - Crown Land 21 Prepare & implement Ignition Management Plan @ WTS 39 Undertake Community Engagement Activity 20 Undertake Community Engagement Activity 39 Undertake Community Engagement Activity 30 Inspect & maintain LMZ 36 Inspect and maintain SFAZ 20 Undertake Community Engagement Activity 30 Inspect and maintain SFAZ 41 Inspect & maintain SFAZ 42 Undertake Community Engagement Activity 43 Inspect & maintain SFAZ 44 Inspect & maintain SFAZ 45 Inspect & maintain SFAZ 46 Maintain Fire Trails 47 Maintain Fire Trails 48 Prepare & implement Fire Management Plan 49 Undertake Community Engagement Activity 40 Prepare & implement Fire Management Plan 40 Prepare & implement Fire Management Plan 40 Undertake Community Engagement Activity 41 Inspect & maintain SFAZ 42 Inspect & maintain SFAZ 43 Inspect a maintain APZ 44 Inspect & maintain APZ 45 Inspect & maintain APZ 46 Inspect & maintain APZ 47 Inspect & maintain APZ 48 Inspect and maintain APZ 49 Undertake Community Engagement Activity 40 Undertake Community Engagement Activity 41 Undertake Community Engagement Activity 42 Undertake Community Engagement Activity 43 Inspect and maintain APZ 44 Undertake Community Engagement Activity 45 Undertake Community Engagement Activity 46 Undertake Durn in LMZ in 2223 47 Undertake burn in LMZ in 2223 48 Undertake burn in SFAZ in 2425 49 Undertake burn in SFAZ in 2425 40 Undertake burn in SFAZ in 2423 40 Undertake burn in SFAZ in 2423 41 Undertake burn in SFAZ in 2423 42 Undertake burn in SFAZ in 2423 43 Inspect are and a service and serv	Undertake Community Engagement activity as required. Activities include adult and youth awareness and planning programs. Prepare & Implement Ignition Management & Prevention Plan at Waste Transfer Stations / Tips. Undertake Community Engagement activity as required. Activities include adult and youth awareness and planning programs. Undertake Community Engagement activity as required. Activities include adult and youth awareness and planning programs. Undertake Community Engagement activity as required. Activities include adult and youth awareness and planning programs. Undertake Community Engagement activity as required. Activities include adult and youth awareness and planning programs. Check & maintain fire and management trails as per relevant policies. Access FAFT for key trails that protect NPWS and nearby assets. Maintain fire trails as per Fire Trail Register and relevant BFCC polices. Ensure plan is in place, is acted upon and reviewed annually, for "Mudgee Common". Undertake Community Engagement activity as required. Activities include adult and youth awareness and planning programs. Undertake Community Engagement activity as required. Activities include adult and youth awareness and planning programs. Council land in vicinity of Three Poles Check & maintain fire and management trails as per relevant policies. Access FAFT for key trails that protect NPWS and nearby assets. Inspect APZ and carry out maintenance when required Undertake Community Engagement activity as required. Activities include adult and youth awareness and planning programs. Undertake Community Engagement activity as required. Activities include adult and youth awareness and planning programs. Undertake Community Engagement activity as required activities include adult and youth awareness and planning programs. Un	RFS CL CL LGA FRNSW Private FRNSW Private FRNSW CL RFS NPWS LGA NPWS LGA LGA LGA NPWS LGA LGA NPWS LGA LGA NPWS LGA LGA NPWS RFS RFS RFS RFS RFS RFS RFS RFS RFS RF	RFS	2021 2122 2223 2021 2122 223 2021 2122 223 2021 2122 223 2021 2122 223 2021 2122 223 2021 2122 223 2021 2122 223 2021 2122 223 2021 2122 223 2021 2122 22
ery High)	18 19 20 21 22 23 24 25 26 27 27 28 29 30 30	Charbon village Common Road Residential Area Charles, Roberts & Anderson Roads Rural Development Sawpit Road Residential Area Mt Bocoble Communications Site Meroo Public Hall Crudine Hall Cooks Gap Community Hall Bungaba - Community Hall Mt Vincent Road Isolated Rural Properties Maitland Bar Road isolated Rural Properties Uralba - Frog Rock Rural Development Nullo Mountain Isolated Rural Properties	Human Settlement Human Settlement Human Settlement Human Settlement Human Settlement Economic Cultural Heritage Cultural Heritage Cultural Heritage Human Settlement Human Settlement Human Settlement Human Settlement	Community Education Hazard Reduction Ignition Management Community Education Hazard Reduction Hazard Reduction Hazard Reduction Hazard Reduction Gommunity Education Hazard Reduction Ignition Management Preparedness Property Planning Community Education Community Education Hazard Reduction Ignition Management Preparedness Hazard Reduction Hazard Reduction Hazard Reduction Hazard Reduction Hazard Reduction Hazard Reduction Community Education Lignition Management Ignition Management Preparedness	2 Undertake Community Engagement Activity 38 Inspect & Maintain SFAZ - Crown Land 21 Prepare & implement Ignition Management Plan @ WTS 39 Undertake Community Engagement Activity 20 Undertake Endancial works in APZs as identified 39 Undertake Community Engagement Activity 16 Inspect & maintain LMZ 36 Inspect and maintain SFAZ 2 Undertake Community Engagement Activity 22 Undertake burning in SFAZ 41 Inspect & maintain SFAZ 41 Inspect & maintain SFAZ 42 Inspect & maintain SFAZ 43 Inspect & maintain SFAZ 44 Inspect & maintain SFAZ 45 Inspect & maintain SFAZ 46 Inspect & maintain SFAZ 47 Inspect & maintain SFAZ 48 Implement remote area solid fuel fire ban in BFDP 49 Maintain Fire Trails 40 Prepare & implement Fire Management Plan 40 Undertake Community Engagement Activity 41 Undertake Community Engagement Activity 42 Inspect & maintain SFAZ 43 Inspect & maintain SFAZ 44 Inspect & maintain APZ 45 Inspect & maintain APZ 46 Inspect & maintain APZ 47 Inspect & maintain APZ 48 Inspect and maintain APZ 49 Inspect and maintain APZ 40 Undertake Community Engagement Activity 40 Undertake Community Engagement Activity 41 Undertake Undertake Community Engagement Activity 42 Undertake Community Engagement Activity 43 Inspect and maintain APZ 44 Undertake Community Engagement Activity 45 Undertake Community Engagement Activity 46 Undertake burn in LMZ in 2223 47 Undertake burn in LMZ in 2223 48 Undertake burn in LMZ in 2223 49 Undertake burn in LMZ in 2223 40 Undertake burn in LMZ in 2223 41 Undertake burn in LMZ in 2223 42 Undertake burn in LMZ in 2223 43 Inspect a maintain APZ in 2425 44 Undertake burn in LMZ in 2223 45 Undertake burn in LMZ in 2223 46 Undertake burn in LMZ in 2223 47 Undertake burn in LMZ in 2223 48 Implement remote area solid fuel fire ban in BFDP 49 Maintain Fire Trails 40 Undertake burn in LMZ in 2223 40 Undertake burn in LMZ in 2223 41 Undertake burn in LMZ in 2223 42 Undertake burn in LMZ in 2223 43 Undertake burn in LMZ in 2223 44 Undertake burn in LMZ in 2223 45 Undertake burn in LMZ in 2223 46 Undert	Undertake Community Engagement activity as required. Activities include adult and youth awareness and planning programs. Undertake Community Engagement activity as required. Activities include adult and youth awareness and planning programs. Undertake Community Engagement activity as required. Activities include adult and youth awareness and planning programs. These areas are to be monitored for fuel hazard development. Fuel management options will be considered in consultation with the BFMC and adjoining land owners. Undertake Community Engagement activity as required. Activities include adult and youth awareness and planning programs. Check & maintain fire and management trails as per relevant policies. Access FAFT for key trails that protect NPWS and nearby assets. Maintain fire trails as per Fire Trail Register and relevant BFCC polices. Ensure plan is in place, is acted upon and reviewed annually, for "Mulgee Common". Undertake Community Engagement activity as required. Activities include adult and youth awareness and planning programs. Undertake Community Engagement activity as required. Activities include adult and youth awareness and planning programs. Council land in vicinity of Three Poles Check & maintain fire and management trails as per relevant policies. Access FAFT for key trails that protect NPWS and nearby assets. Inspect APZ and carry out maintenance when required. Undertake Community Engagement activity as required. Activities include adult and youth awareness and planning programs. Undertake Community Engagement activity as required activities include adult and youth awareness and planning programs. Undertake Community Engagement activity as required activities include adult and youth awareness and planning programs. Undertake Community Engagement activity as required activities include adult and youth awareness and	RFS CL LGA FRNSW Private FRNSW Private FRNSW FCNSW CL RFS NPWS LGA NPWS NPWS NPWS LGA LGA LGA LGA LGA Private LGA LGA Private LGA RFS RFS RFS RFS RFS RFS RFS RFS NPWS NPWS NPWS NPWS NPWS NPWS NPWS RFS RFS RFS RFS RFS RFS RFS RFS RFS RF	RFS	2021 2122 2223 2021
ery High)	18 19 20 21 22 23 24 25 26 27 27 28 29 30	Charbon village Common Road Residential Area Charles, Roberts & Anderson Roads Rural Development Sawpit Road Residential Area Mt Bocoble Communications Site Meroo Public Hall Crudine Hall Cooks Gap Community Hall Bungaba - Community Hall Mt Vincent Road Isolated Rural Properties Mattland Bar Road Isolated Rural Properties Uralba - Frog Rock Rural Development Nullo Mountain Isolated Rural Properties	Human Settlement Human Settlement Human Settlement Human Settlement Human Settlement Economic Cultural Heritage Cultural Heritage Cultural Heritage Human Settlement Human Settlement Human Settlement Human Settlement	Community Education Hazard Reduction Ignition Management Community Education Hazard Reduction Hazard Reduction Hazard Reduction Hazard Reduction Gommunity Education Hazard Reduction Ignition Management Preparedness Property Planning Community Education Community Education Hazard Reduction Ignition Management Preparedness Hazard Reduction Community Education Community Education Community Education Community Education Community Education Lignition Management Preparedness Hazard Reduction Hazard Reduction Hazard Reduction Hazard Reduction Hazard Reduction	2 Undertake Community Engagement Activity 38 Inspect & Maintain SFAZ - Crown Land 21 Prepare & implement Ignition Management Plan @ WTS 39 Undertake Community Engagement Activity 20 Undertake Conmunity Engagement Activity 39 Undertake Community Engagement Activity 39 Undertake Community Engagement Activity 30 Inspect and maintain LMZ 36 Inspect and maintain LMZ 37 Undertake Community Engagement Activity 38 Inspect and maintain SFAZ 40 Undertake burning in SFAZ 41 Inspect & maintain SFAZ 42 Undertake burning in SFAZ 43 Implement remote area solid fuel fire ban in BFDP 44 Maintain Fire Trails 40 Prepare & implement Fire Management Plan 40 Undertake Community Engagement Activity 41 Undertake Community Engagement Activity 42 Undertake Community Engagement Activity 43 Inspect & maintain SFAZ 44 Implement remote area solid fuel fire ban in BFDP 44 Inspect & maintain SFAZ 45 Inspect & maintain SFAZ 46 Inspect & maintain SFAZ 47 Inspect & maintain SFAZ 48 Inspect & maintain APZ 49 Inspect & maintain APZ 40 Undertake Community Engagement Activity 40 Undertake Community Engagement Activity 41 Undertake Community Engagement Activity 42 Undertake Community Engagement Activity 43 Inspect and maintain APZ 44 Undertake Community Engagement Activity 45 Undertake Community Engagement Activity 46 Undertake Community Engagement Activity 47 Undertake Community Engagement Activity 48 Undertake Durning in SFAZ 49 Undertake burn in LMZ 40 Undertake burn in LMZ 41 Undertake burn in LMZ 42 Undertake burn in LMZ 43 Undertake burn in SFAZ 44 Undertake burn in SFAZ 45 Undertake burn in SFAZ 46 Undertake burn in SFAZ 47 Undertake burn in SFAZ 48 Undertake burn in SFAZ 49 Undertake burn in SFAZ 40 Undertake burn in SFAZ 41 Undertake burn in SFAZ 42 Undertake burn in SFAZ 43 Undertake burn in SFAZ 44 Undertake burn in SFAZ 45 Undertake burn in SFAZ 46 Undertake burn in SFAZ 47 Undertake burn in SFAZ 48 Undertake burn in SFAZ 49 Undertake burn in SFAZ 40 Undertake burn in SFAZ 41 Undertake burn in SFAZ 41 Undertake burn in SFAZ 42 Undertake b	Undertake Community Engagement activity as required. Activities include adult and youth awareness and planning programs. Prepare & implement Ignition Management & Prevention Plan at Waste Transfer Stations / Tips. Undertake Community Engagement activity as required. Activities include adult and youth awareness and planning programs. These areas are to be monitored for fuel hazard development. Fuel management options will be considered in consultation with the BFMC and adjoining land owners. Undertake Community Engagement activity as required. Activities include adult and youth awareness and planning programs. Undertake Community Engagement activity as required. Activities include adult and youth awareness and planning programs. Check & maintain fire and management trails as per relevant policies. Access FAFT for key trails that protect NPWS and nearby assets. Maintain fire trails as per Fire Trail Register and relevant BFCC polices. Ensure plan is in place, is acted upon and reviewed annually, for "Mudgee Common": Undertake Community Engagement activity as required. Activities include adult and youth awareness and planning programs. Undertake Community Engagement activity as required. Activities include adult and youth awareness and planning programs. Undertake Community Engagement activity as required. Activities include adult and youth awareness and planning programs. Check & maintain fire and management trails as per relevant policies. Access FAFT for key trails that protect NPWS and nearby assets. Inspect AFZ and carry out maintenance when required in spect AFZ and carry out maintenance when required in spect AFZ and carry out maintenance when required in spect AFZ and carry out maintenance when required in spect AFZ and carry out maintenance when required in spect AFZ and carry out maintenance when required in spect AFZ and carry out maintenance when required in spect AFZ and carry out maintenance when required in spect AFZ and carry out maintenance when required in spect AFZ and carry out mai	RFS CL CL LGA FRNSW Private FRNSW Private FRNSW FCNSW CL RFS NPWS LGA NPWS NPWS NPWS NPWS LGA LGA NPWS LGA LGA RFS RFS RFS RFS RFS RFS RFS LGA NPWS NPWS NPWS NPWS NPWS NPWS NPWS NPWS	RFS	2021 2122 2223 2021 2122 2233 2021 2122 2233 2021 2122 2233 2021
ery High)	18 19 20 21 22 23 24 25 26 27 28 29 30 30 31 31 32	Charbon village Common Road Residential Area Charles, Roberts & Anderson Roads Rural Development Sawpit Road Residential Area Mt Bocoble Communications Site Meroo Public Hall Crudine Hall Cooks Gap Community Hall Bungaba - Community Hall Mt Vincent Road Isolated Rural Properties Mailland Bar Road Isolated Rural Properties Uralba - Frog Rock Rural Development Nullo Mountain Isolated Rural Properties	Human Settlement Human Settlement Human Settlement Human Settlement Human Settlement Economic Cultural Heritage Cultural Heritage Cultural Heritage Human Settlement Human Settlement Human Settlement Human Settlement Human Settlement Economic	Community Education Hazard Reduction Ignition Management Community Education Hazard Reduction Hazard Reduction Hazard Reduction Community Education Hazard Reduction Gommunity Education Hazard Reduction Ignition Management Preparedness Property Planning Community Education Gommunity Education Hazard Reduction Ignition Management Preparedness Hazard Reduction Hazard Reduction Hazard Reduction Hazard Reduction Hazard Reduction Community Education Lagrad Reduction Hazard Reduction	2 Undertake Community Engagement Activity 38 Inspect & Maintain SFAZ - Crown Land 21 Prepare & Implement Ignition Management Plan @ WTS 39 Undertake Community Engagement Activity 20 Undertake Community Engagement Activity 16 Inspect & maintain LMZ 36 Inspect and maintain LMZ 37 Undertake Community Engagement Activity 18 Inspect and maintain SFAZ 2 Undertake Community Engagement Activity 22 Undertake Community Engagement Activity 23 Undertake Community Engagement Activity 24 Undertake burning in SFAZ 2 Undertake Durning in SFAZ 2 Undertake Community Engagement Activity 24 Inspect & maintain SFAZ 37 Maintain Fire Trails 40 Prepare & implement Fire Management Plan 40 Undertake Community Engagement Activity 41 Undertake Community Engagement Activity 42 Undertake Community Engagement Activity 43 Inspect & maintain SFAZ 44 Inspect & maintain SFAZ 45 Implement remote area solld fuel fire ban in BFDP 46 Maintain Fire Trails 47 Inspect & maintain APZ 48 Implement remote area solld fuel fire ban in BFDP 48 Inspect & maintain APZ 49 Inspect & maintain APZ 40 Undertake Community Engagement Activity 40 Undertake Community Engagement Activity 41 Undertake Undertake Community Engagement Activity 42 Undertake Community Engagement Activity 43 Undertake Community Engagement Activity 44 Undertake Unmunity Engagement Activity 45 Undertake Community Engagement Activity 46 Undertake burn in LMZ in 2223 47 Undertake burn in LMZ in 2223 48 Undertake burn in LMZ in 2223 49 Undertake burn in LMZ in 2223 40 Undertake burn in LMZ in 2223 41 Undertake burn in LMZ in 2223 42 Undertake burn in LMZ in 2223 43 Inspect & maintain APZ 44 Undertake burn in LMZ in 2223 45 Undertake burn in LMZ in 2223 46 Undertake burn in LMZ in 2223 47 Undertake burn in LMZ in 2223 48 Implement remote area solid fuel fire ban in BFDP 49 Maintain Fire Trails 40 Undertake burn in LMZ in 2223 40 Undertake burn in LMZ in 2223 41 Undertake burn in LMZ in 2223 42 Undertake burn in LMZ in 2223 43 Undertake burn in LMZ in 2223 44 Undertake burn in LMZ in 2223 45 Undertak	Undertake Community Engagement activity as required. Activities include adult and youth awareness and planning programs. Prepare & implement lignition Management & Prevention Plan at Waste Transfer Stations / Tips. Undertake Community Engagement activity as required. Activities include adult and youth awareness and planning programs. These areas are to be monitored for fuel hazard development. Fuel management options will be considered in consultation with the BFMC and adjoining land owners. Undertake Community Engagement activity as required. Activities include adult and youth awareness and planning programs. Undertake Community Engagement activity as required. Activities include adult and youth awareness and planning programs. Check & maintain fire and management trails as per relevant policies. Access FAFT for key trails that protect NPWS and nearby assets. Maintain fire trails as per Fire Trail Register and relevant BFCC polices. Ensure plan is in place, is acted upon and reviewed annually, for "Mudgee Common". Undertake Community Engagement activity as required. Activities include adult and youth awareness and planning programs. Undertake Community Engagement activity as required. Activities include adult and youth awareness and planning programs. Check & maintain fire and management trails as per relevant policies. Access FAFT for key trails that protect NPWS and nearby assets. Inspect and maintain APZ around sites (communication towers, radio huts) inspect APZ and carry out maintenance when required inspect APZ and carry out maintenan	RFS CL LGA FRNSW Private FRNSW Private FRNSW FCNSW CL RFS NPWS LGA NPWS NPWS NPWS NPWS LGA LGA LGA LGA RFS	RFS	2021 2122 2223 2021
ery High)	18 19 20 21 22 23 24 25 26 27 27 28 29 30 30	Charbon village Common Road Residential Area Charles, Roberts & Anderson Roads Rural Development Sawpit Road Residential Area Mt Bocoble Communications Site Meroo Public Hall Crudine Hall Cooks Gap Community Hall Bungaba - Community Hall Mt Vincent Road Isolated Rural Properties Maitland Bar Road isolated Rural Properties Uralba - Frog Rock Rural Development Nullo Mountain Isolated Rural Properties	Human Settlement Human Settlement Human Settlement Human Settlement Human Settlement Economic Cultural Heritage Cultural Heritage Cultural Heritage Human Settlement Human Settlement Human Settlement Human Settlement	Community Education Hazard Reduction Ignition Management Community Education Hazard Reduction Hazard Reduction Hazard Reduction Hazard Reduction Gommunity Education Hazard Reduction Ignition Management Preparedness Property Planning Community Education Community Education Hazard Reduction Ignition Management Preparedness Hazard Reduction Community Education Community Education Community Education Community Education Community Education Lignition Management Preparedness Hazard Reduction Hazard Reduction Hazard Reduction Hazard Reduction Hazard Reduction	2 Undertake Community Engagement Activity 38 Inspect & Maintain SFAZ - Crown Land 21 Prepare & implement Ignition Management Plan @ WTS 39 Undertake Community Engagement Activity 20 Undertake Community Engagement Activity 39 Undertake Community Engagement Activity 39 Undertake Community Engagement Activity 36 Inspect and maintain LMZ 36 Inspect and maintain SFAZ 40 Undertake Durming in SFAZ 41 Inspect & maintain SFAZ 41 Inspect & maintain SFAZ 42 Undertake burning in SFAZ 43 Implement remote area solid fuel fire ban in BFDP 44 Maintain Fire Trails 40 Prepare & implement Fire Management Activity 41 Undertake Community Engagement Activity 42 Undertake Community Engagement Activity 43 Undertake Community Engagement Activity 44 Inspect & maintain SFAZ 45 Implement remote area solid fuel fire ban in BFDP 46 Implement remote area solid fuel fire ban in BFDP 47 Maintain Fire Trails 48 Implement remote area solid fuel fire ban in BFDP 48 Implement remote area solid fuel fire ban in BFDP 49 Maintain Fire Trails 40 Inspect & maintain SFAZ 41 Inspect & maintain SFAZ 42 Inspect & maintain APZ 43 Inspect and maintain APZ 44 Inspect & maintain APZ 45 Inspect & maintain APZ 46 Undertake Community Engagement Activity 47 Undertake Community Engagement Activity 48 Undertake Community Engagement Activity 49 Undertake Community Engagement Activity 40 Undertake Community Engagement Activity 51 Undertake burn in LMZ In 2122 52 Undertake burn in LMZ In 2122 53 Undertake burn in LMZ In 2122 54 Undertake burn in LMZ In 2122 55 Undertake burn in LMZ In 2122 56 Undertake burn in LMZ In 2122 57 Undertake burn in LMZ In 2122 58 Undertake burn in LMZ In 2122 59 Undertake burn in LMZ In 2122 50 Undertake burn in LMZ In 2122 51 Undertake burn in LMZ In 2122 52 Undertake burn in LMZ In 2122 53 Undertake burn in LMZ In 2122 54 Undertake burn in LMZ In 2122 55 Undertake burn in LMZ In 2122 56 Undertake burn in LMZ In 2122 57 Undertake burn in LMZ In 2122 58 Undertake burn in LMZ In 2122 59 Undertake burn in LMZ In 2122 50 Undertake burn in LMZ I	Undertake Community Engagement activity as required. Activities include adult and youth awareness and planning programs. Prepare & implement lignition Management & Prevention Plan at Waste Transfer Stations / Tips. Undertake Community Engagement activity as required. Activities include adult and youth awareness and planning programs. These areas are to be monitored for fuel hazard development. Fuel management options will be considered in consultation with the BFMC and adjoining land owners. Undertake Community Engagement activity as required. Activities include adult and youth awareness and planning programs. Undertake Community Engagement activity as required. Activities include adult and youth awareness and planning programs. Undertake Community Engagement activity as required. Activities include adult and youth awareness and planning programs. Check & maintain fire and management trails as per relevant policies. Access FAFT for key trails that protect NPWS and nearby assets. Maintain fire trails as per Fire Trail Register and relevant BFCC policies. Ensure plan is in place, is acted upon and reviewed annually, for "Mudgee Common". Undertake Community Engagement activity as required. Activities include adult and youth awareness and planning programs. Undertake Community Engagement activity as required. Activities include adult and youth awareness and planning programs. Check & maintain fire and management trails as per relevant policies. Access FAFT for key trails that protect NPWS and nearby assets. Inspect APZ and carry out maintenance when required. Undertake Community Engagement activity as required. Activities include adult and youth awareness and planning programs. Undertake Community Engagement activity as required. Activities include adult and youth awareness and planning programs. Undertake Community Engagement activity as r	RFS CL CL LGA FRNSW Private FRNSW Private FRNSW FCNSW CL RFS NPWS LGA NPWS NPWS NPWS NPWS LGA LGA NPWS LGA LGA RFS RFS RFS RFS RFS RFS RFS LGA NPWS NPWS NPWS NPWS NPWS NPWS NPWS NPWS	RFS	2021 2122 2223 2021
/ery High)	18 19 20 21 22 23 24 25 26 27 28 29 30 30 31 32 33 33	Charbon village Common Road Residential Area Charles, Roberts & Anderson Roads Rural Development Sawpit Road Residential Area Mt Bocoble Communications Site Meroo Public Hall Coudine Hall Coudine Hall Coudine Hall Mt Vincent Road Isolated Rural Properties Maitland Bar Road Isolated Rural Properties Uralba - Frog Rock Rural Development Nullo Mountain Isolated Rural Properties Three Poles Communications Site Coricudgy Communications Site Coricudgy Communications Site	Human Settlement Human Settlement Human Settlement Human Settlement Human Settlement Economic Cultural Heritage Cultural Heritage Cultural Heritage Cultural Heritage Cultural Heritage Human Settlement Human Settlement Human Settlement Human Settlement Human Settlement Human Settlement	Community Education Hazard Reduction Ignition Management Community Education Hazard Reduction Hazard Reduction Hazard Reduction Hazard Reduction Gommunity Education Hazard Reduction Ignition Management Preparedness Property Planning Community Education Hazard Reduction Ignition Management Preparedness Hazard Reduction Ignition Management Preparedness Hazard Reduction Community Education Community Education Community Education Community Education Community Education Community Education Hazard Reduction Hazard Reduction Hazard Reduction Hazard Reduction Community Education Community Education Community Education Preparedness Hazard Reduction	2 Undertake Community Engagement Activity 38 Inspect & Maintain SFAZ - Crown Land 21 Prepare & implement Ignition Management Plan @ WTS 39 Undertake Community Engagement Activity 20 Undertake Community Engagement Activity 39 Undertake Community Engagement Activity 39 Undertake Community Engagement Activity 30 Inspect and maintain LMZ 36 Inspect and maintain LMZ 37 Undertake Community Engagement Activity 38 Inspect and maintain SFAZ 40 Undertake burning in SFAZ 41 Inspect & maintain SFAZ 41 Inspect & maintain SFAZ 42 Undertake Demonstration of the STAZ 43 Implement remote area solid fuel fire ban in BFDP 44 Maintain Fire Trails 45 Undertake Community Engagement Activity 46 Undertake Community Engagement Activity 47 Undertake Community Engagement Activity 48 Inspect & maintain SFAZ 49 Implement remote area solid fuel fire ban in BFDP 40 Maintain Fire Trails 40 Inspect & maintain SFAZ 41 Inspect & maintain SFAZ 42 Inspect and maintain SFAZ 43 Inspect and maintain APZ 44 Inspect and maintain APZ 45 Inspect and maintain APZ 46 Undertake Community Engagement Activity 40 Undertake Community Engagement Activity 41 Undertake Community Engagement Activity 42 Undertake Community Engagement Activity 43 Undertake Community Engagement Activity 44 Undertake Community Engagement Activity 55 Undertake Durin In LMZ 56 Undertake burn in LMZ in 2122 57 Undertake burn in LMZ in 2122 58 Undertake burn in LMZ in 2223 59 Undertake burn in LMZ in 2223 50 Undertake burn in LMZ in 2223 51 Undertake burn in SFAZ in 2223 52 Undertake burn in SFAZ in 2223 53 Undertake burn in SFAZ in 2223 54 Undertake burn in SFAZ in 2223 55 Undertake burn in SFAZ in 2223 56 Undertake burn in SFAZ in 2223 57 Undertake burn in SFAZ in 2223 58 Undertake burn in SFAZ in 2223 59 Undertake burn in SFAZ in 2223 50 Undertake burn in SFAZ in 2223 51 Undertake burn in SFAZ in 2223 52 Undertake burn in SFAZ in 2223 53 Undertake burn in SFAZ in 2223 54 Undertake burn in SFAZ in 2223 55 Undertake burn in SFAZ in 2223 56 Undertake burn in SFAZ in 2223 57 Undertake burn	Undertake Community Engagement activity as required. Activities include adult and youth awareness and planning programs. Prepare & Implement Ignition Management & Prevention Plan at Waste Transfer Stations / Tips. Undertake Community Engagement activity as required. Activities include adult and youth awareness and planning programs. Undertake Community Engagement activity as required. Activities include adult and youth awareness and planning programs. These areas are to be monitored for fuel hazard development. Fuel management options will be considered in consultation with the BFMC and adjoining land owners. Undertake Community Engagement activity as required. Activities include adult and youth awareness and planning programs. Check & maintain fire and management trails as per relevant policies. Access FAFT for key trails that protect NPWS and nearby assets. Maintain fire trails as per Fire Trail Register and relevant BFCC polices. Ensure plan is in place, is acted upon and reviewed annually, for "Mudgee Common". Undertake Community Engagement activity as required. Activities include adult and youth awareness and planning programs. Undertake Community Engagement activity as required. Activities include adult and youth awareness and planning programs. Council land in vicinity of Three Poles Check & maintain fire and management trails as per relevant policies. Access FAFT for key trails that protect NPWS and nearby assets. Inspect APZ and carry out maintenance when required. Undertake Community Engagement activity as required. Activities include adult and youth awareness and	RFS CL LGA FRNSW Private FRNSW Private FRNSW FCNSW CL RFS NPWS LGA NPWS NPWS NPWS NPWS LGA LGA LGA RFS RFS RFS RFS RFS RFS LGA NPWS NPWS NPWS NPWS NPWS NPWS NPWS NPWS	RFS	2021 2122 2223 2021
ery High)	18 19 20 21 22 23 24 25 26 27 28 29 30 30 31 32 33 34	Charbon village Common Road Residential Area Charles, Roberts & Anderson Roads Rural Development Sawpit Road Residential Area Mt Bocoble Communications Site Meroo Public Hall Crudine Hall Cooks Gap Community Hall Bungaba - Community Hall Mt Vincent Road Isolated Rural Properties Mailland Bar Road Isolated Rural Properties Uralba - Froq Rock Rural Development Nullo Mountain Isolated Rural Properties Three Poles Communications Site Coricudgy Communications Site Coricudgy Communications Site Dry Creek/ Upper Botobolar Isolated Rural Properties Running Stream Isolated Rural Properties	Human Settlement Human Settlement Human Settlement Human Settlement Human Settlement Economic Cultural Heritage Cultural Heritage Cultural Heritage Cultural Heritage Human Settlement	Community Education Hazard Reduction Ignition Management Community Education Hazard Reduction Community Education Hazard Reduction Hazard Reduction Gommunity Education Hazard Reduction Gommunity Education Hazard Reduction Ignition Management Preparedness Property Planning Community Education Community Education Hazard Reduction Ignition Management Preparedness Hazard Reduction Community Education Community Education Community Education Community Education Hazard Reduction Hazard Reduction Hazard Reduction Hazard Reduction Community Education Community Education Lagnition Management Preparedness Hazard Reduction Hazard Reduction Hazard Reduction Preparedness Hazard Reduction Hazard Reduction Lagrad Reduction Hazard Reduction Lagrad Reduction Lag	2 Undertake Community Engagement Activity 38 Inspect & Maintain SFAZ - Crown Land 21 Prepare & implement Ignition Management Plan @ WTS 39 Undertake Community Engagement Activity 20 Undertake Community Engagement Activity 39 Undertake Community Engagement Activity 39 Undertake Community Engagement Activity 30 Inspect and maintain LMZ 36 Inspect and maintain LMZ 37 Undertake Community Engagement Activity 38 Undertake During in SFAZ 40 Undertake During in SFAZ 41 Inspect & maintain SFAZ 42 Undertake burning in SFAZ 43 Implement remote area solid fuel fire ban in BFDP 44 Maintain Fire Trails 40 Prepare & implement Fire Management Plan 41 Undertake Community Engagement Activity 42 Undertake Community Engagement Activity 43 Undertake Community Engagement Activity 44 Inspect & maintain SFAZ 45 Implement remote area solid fuel fire ban in BFDP 46 Maintain Fire Trails 57 Maintain Fire Trails 58 Inspect & maintain APZ 59 Maintain Fire Trails 50 Inspect & maintain APZ 50 Inspect & maintain APZ 51 Inspect & maintain APZ 52 Undertake Community Engagement Activity 53 Inspect and maintain APZ 64 Undertake Community Engagement Activity 65 Undertake Community Engagement Activity 67 Undertake Community Engagement Activity 68 Undertake Community Engagement Activity 69 Undertake Community Engagement Activity 60 Undertake Community Engagement Activity 61 Undertake Uning In SFAZ 61 Undertake Uning In SFAZ 62 Undertake Durn in LMZ in 2223 63 Undertake Durn in LMZ in 2223 64 Undertake burn in LMZ in 2223 65 Undertake burn in LMZ in 2223 66 Undertake burn in SFAZ 67 Undertake burn in SFAZ 68 Undertake burn in SFAZ 69 Undertake burn in SFAZ 60 Undertake burn in SFAZ 60 Undertake burn in SFAZ 61 Undertake burn in SFAZ 62 Undertake burn in SFAZ 63 Undertake burn in SFAZ 64 Undertake burn in SFAZ 65 Undertake burn in SFAZ 66 Undertake burn in SFAZ 67 Undertake burn in SFAZ 68 Undertake burn in SFAZ 69 Undertake burn in SFAZ 60 Undertake burn in SFAZ 60 Undertake burn in SFAZ 61 Undertake burn in SFAZ 62 Undertake burn in SFAZ 63 Undertake	Undertake Community Engagement activity as required. Activities include adult and youth awareness and planning programs. Prepare & implement funition Management & Prevention Plan at Waste Transfer Stations / Tips. Undertake Community Engagement activity as required. Activities include adult and youth awareness and planning programs. Undertake Community Engagement activity as required. Activities include adult and youth awareness and planning programs. These areas are to be monitored for fuel hazard development. Fuel management options will be considered in consultation with the BFMC and adjoining land owners. Undertake Community Engagement activity as required. Activities include adult and youth awareness and planning programs. Check & maintain fire and management trails as per relevant. policies. Access FAFT for key trails that protect NPWS and nearby assets. Maintain fire trails as per Fire Trail Register and relevant BFCC polices. Ensure plan is in place is acted upon and reviewed annually, for "Mudgee Common". Undertake Community Engagement activity as required. Activities include adult and youth awareness and planning programs. Undertake Community Engagement activity as required. Activities include adult and youth awareness and planning programs. Undertake Community Engagement activity as required. Activities include adult and youth awareness and planning programs. Council land in vicinity of Three Poles Check & maintain fire and management trails as per relevant, policies. Access FAFT for key trails that protect NPWS and nearby assets. Inspect APZ and carry out maintenance when required. Inspect APZ and carry out maintenance when required inspect APZ and carry out maintenance when req	RFS CL LGA FRNSW Private FRNSW Private FRNSW FCNSW CL RFS NPWS LGA NPWS NPWS NPWS NPWS NPWS NPWS NPWS NPWS	RFS	2021 2122 2223 2021 2122 2233 2021 2122 2233 2021 2122 2233 2021
ery High)	18 19 20 21 22 23 24 25 26 27 28 29 30 30 31 32 33 34 34 35	Charbon village Charbon village Common Road Residential Area Charles, Roberts & Anderson Roads Rural Development Sawpit Road Residential Area Mt Bocoble Communications Site Meroo Public Hall Crudine Hall Cooks Gap Community Hall Bungaba - Community Hall Mt Vincent Road Isolated Rural Properties Mailland Bar Road Isolated Rural Properties Uralba - Frog Rock Rural Development Nullo Mountain Isolated Rural Properties Three Poles Communications Site Coricudgy Communications Site Dry Creek/ Upper Botobolar Isolated Rural Properties Baldy Peak Communications Site	Human Settlement Human Settlement Human Settlement Human Settlement Human Settlement Economic Cultural Heritage Cultural Heritage Human Settlement Economic	Community Education Hazard Reduction Ignition Management Community Education Hazard Reduction Hazard Reduction Hazard Reduction Hazard Reduction Gommunity Education Hazard Reduction Ignition Management Preparedness Property Planning Community Education Hazard Reduction Ignition Management Preparedness Hazard Reduction Ignition Management Preparedness Hazard Reduction Community Education Community Education Community Education Community Education Community Education Community Education Hazard Reduction Hazard Reduction Hazard Reduction Hazard Reduction Community Education Community Education Community Education Preparedness Hazard Reduction	2 Undertake Community Engagement Activity 38 Inspect & Maintain SFAZ - Crown Land 21 Prepare & implement Ignition Management Plan @ WTS 39 Undertake Community Engagement Activity 20 Undertake Conmunity Engagement Activity 39 Undertake Community Engagement Activity 39 Undertake Community Engagement Activity 39 Inspect and maintain LMZ 36 Inspect and maintain LMZ 37 Undertake Community Engagement Activity 38 Inspect and maintain SFAZ 40 Undertake burning in SFAZ 41 Inspect & maintain SFAZ 41 Inspect & maintain SFAZ 42 Undertake burning in SFAZ 43 Implement remote area solid fuel fire ban in BFDP 44 Maintain Fire Trails 40 Prepare & implement Fire Management Plan 40 Undertake Community Engagement Activity 41 Undertake Community Engagement Activity 42 Undertake Community Engagement Activity 43 Inspect & maintain SFAZ 43 Inspect as maintain SFAZ 44 Inspect as maintain SFAZ 45 Inspect and maintain APZ 46 Inspect & maintain APZ 47 Inspect and maintain APZ 48 Inspect and maintain APZ 49 Undertake Community Engagement Activity 40 Undertake Community Engagement Activity 41 Undertake Community Engagement Activity 42 Undertake Community Engagement Activity 43 Inspect and maintain APZ 44 Undertake Community Engagement Activity 45 Undertake Community Engagement Activity 46 Undertake Durn in LMZ Undertake Durn in LMZ 47 Undertake burn in LMZ in 2122 48 Undertake burn in LMZ in 2122 49 Undertake burn in LMZ in 2223 40 Undertake burn in SFAZ in 2223 41 Undertake burn in SFAZ in 2223 42 Undertake burn in SFAZ in 2223 43 Inspect & maintain APZ 44 Undertake burn in SFAZ in 2223 45 Undertake burn in SFAZ in 2223 46 Undertake burn in SFAZ in 2223 47 Undertake burn in SFAZ in 2223 48 Implement remote area solid fuel fire ban in BFDP 49 Maintain Fire Trails 40 Undertake burn in SFAZ in 2223 41 Undertake burn in SFAZ in 2223 42 Undertake burn in SFAZ in 2223 43 Inspect & maintain APZ 44 Undertake burn in SFAZ in 2223 45 Undertake burn in SFAZ in 2223 46 Undertake burn in SFAZ in 2223 47 Undertake burn in SFAZ in 2223 48 Implement remot	Undertake Community Engagement activity as required. Activities include adult and youth awareness and planning programs. Prepare & Implement Ignition Management & Prevention Plan at Waste Transfer Stations / Tips. Undertake Community Engagement activity as required. Activities include adult and youth awareness and planning programs. Undertake Community Engagement activity as required. Activities include adult and youth awareness and planning programs. These areas are to be monitored for fuel hazard development. Fuel management options will be considered in consultation with the BFMC and adjoining land owners. Undertake Community Engagement activity as required. Activities include adult and youth awareness and planning programs. Check & maintain fire and management trails as per relevant policies. Access FAFT for key trails that protect NPWS and nearby assets. Maintain fire trails as per Fire Trail Register and relevant BFCC polices. Ensure plan is in place, is acted upon and reviewed annually, for "Mudgee Common". Undertake Community Engagement activity as required. Activities include adult and youth awareness and planning programs. Undertake Community Engagement activity as required. Activities include adult and youth awareness and planning programs. Council land in vicinity of Three Poles Check & maintain fire and management trails as per relevant policies. Access FAFT for key trails that protect NPWS and nearby assets. Inspect APZ and carry out maintenance when required. Undertake Community Engagement activity as required. Activities include adult and youth awareness and	RFS CL LGA FRNSW Private FRNSW Private FRNSW FCNSW CL RFS NPWS LGA NPWS NPWS NPWS NPWS LGA LGA LGA LGA RFS	RFS	2021 2122 2223 2021

	Couldn't title in Camping Areas		Preparedness	19 Maintain Fire Trails 52 Maintain closure gates	Check & maintain fire and management trails as per relevant policies. Access FAFT for key trails that protect NPWS and nearby assets. To enable site evacuation and closure during severe/catastrophic weather conditions.	NPWS NPWS			[2122] [2223] [3 [2122] [2223] [3
37	Gulgong North Rural Development	Human Settlement	Community Education	Undertake Community Engagement Activity	Undertake Community Engagement activity as required. Activities include adult and youth awareness and planning programs.	RFS		[2021] [2	[2122] [2223] [3
			Hazard Reduction Community Education	49 Inspect & maintain SFAZ lineal breaks 51 Maintain onsite public information	Inspect & maintain SFAZs along Tippings Road & southern section of Barneys Reef Road Provide informatin reagriding fire safety, TOBANs and Park fire bans.	LGA NPWS	RFS	[2021] [2	[2122] [2223] [3 [2122] [2223] [3
				46 Undertake burn in SFAZ in 2223	1 Totale anomalar regarding the solety, 1 Option and 1 are the battle.	NPWS		[2021]	[2223]
38	Dunne Swamp Camping & Visitor Area	Economic	Hazard Reduction	47 Undertake burn in SFAZ in 2324		NPWS NPWS		[2021]	
30	Dunns Swamp Camping & Visitor Area	Loononiic	Ignition Management	53 Undertake burn in SFAZ 50 Implement TOBANs with signage & visitor info		NPWS		[2021] [2	[2122] [2223]
			Preparedness	19 Maintain Fire Trails	Check & maintain fire and management trails as per relevant policies. Access FAFT for key trails that protect NPWS and nearby assets.	NPWS		[2021] [7	
-			Community Education	52 Maintain closure gates 51 Maintain onsite public information	To enable site evacuation and closure during severe/catastrophic weather conditions. Provide informatin regarding fire safety,TOBANs and Park fire bans.	NPWS NPWS		[2021] [2	[2122] [2223] [2122] [2223] [2122] [2223]
39	The Drip	Economic	Ignition Management	50 Implement TOBANs with signage & visitor info	Trovace shortmann regarding me sarety, rounded and train me band.	NPWS		[2021]	[2122] [2223]
	Aboriginal Sites of Low Vulnerability	Cultural Heritage	Community Education	2 Undertake Community Engagement Activity	Hedadala Campunitu Canagamant activity as sourced Activities include adult and with our expanses and algority and accomp	DEC		[2024]	[2422] [2222]
	General Farming Land	Economic	Community Education Community Education	2 Undertake Community Engagement Activity 39 Undertake Community Engagement Activity	Undertake Community Engagement activity as required. Activities include adult and youth awareness and planning programs. Undertake Community Engagement activity as required. Activities include adult and youth awareness and planning programs.	RFS FRNSW	RFS		[2122] [2223] [2122] [2223]
			Hazard Reduction	54 Maintain SFAZ along rail line.	Maintain SFAZ along non operational rail line from Castlereagh Hwy to Burrundulla Road.	Other	John Holland Rail RFS	[2021]	[2122] [2223]
0	Mudgee Western Interface	Human Settlement		18 Implement remote area solid fuel fire ban in BFDP	Ob all 8 minutes from a grant policy of the state of the	NPWS NPWS		[2021] [2021] [2021] [2021]	[2122] [2223]
			Preparedness Property Planning	19 Maintain Fire Trails 57 Implement Fire Management Plan for Flirtation Hill	Check & maintain fire and management trails as per relevant policies. Access FAFT for key trails that protect NPWS and nearby assets.	LGA	FRNSW	[2021]	[2122] [2223]
	Telstra Exchanges	Economic		43 Inspect & maintain APZ	Inspect APZ and carry out maintenance when required.	Private		[2021]	[2122] [2223]
40	Windamere Dam	Economic Human Settlement	Property Planning	68 Develop & implement Bush Fire Preparedness Plan	Hadastaka Cammunity Engagement activity as equired. Activities include adult and youth augrences and alaming programs	Other RFS	State Water	[2021] [2021]	
41	Green Gully Rural Development Botobolar Communications Site	Economic		2 Undertake Community Engagement Activity 67 Inspect & maintain APZ	Undertake Community Engagement activity as required. Activities include adult and youth awareness and planning programs.	RFS		[2021]	[2122] [2223]
42	Glencore Ulan Coal Mines	Economic	Hazard Reduction	44 Undertake burn in LMZ		NPWS		[2021]	[2122] [2223]
			Property Planning Community Education	Develop & implement Bush Fire Preparedness Plan Undertake Community Engagement Activity	Undertake Community Engagement activity as required. Activities include adult and youth awareness and planning programs.	Private RFS		[2021]	[2122] [2223] [2122] [2223] [2122] [2223]
43	Ironbarks Road Rural Development	Human Settlement	Hazard Reduction	70 Inspect & maintain SFAZ lineal breaks	Inspect & maintain SFA2s along Wollar Road and Kains Flat Road.	LGA	RFS	[2021]	[2122] [2223]
			Ignition Management	21 Prepare & implement Ignition Management Plan @ WTS	Prepare & implement Ignition Management & Prevention Plan at Waste Transfer Stations / Tips.	LGA	RFS	[2021]	[2122] [2223]
44	Suzzane Road Rural Development	Human Settlement	Community Education Preparedness	2 Undertake Community Engagement Activity 19 Maintain Fire Trails	Undertake Community Engagement activity as required. Activities include adult and youth awareness and planning programs. Check & maintain fire and management trails as per relevant policies. Access FAFT for key trails that protect NPWS and nearby assets.	RFS NPWS	 	[2021]	[2122] [2223] [2122] [2223]
45	Mudgee Tin and Recycling Contro	Economic	Hazard Reduction	56 Inspect and maintain APZ	Unex. a manifering facilities to enter managed fuel loads Inspect and maintain facilities to enter managed fuel loads	LGA		[2021]	[2122] [2223]
40	Mudgee Tip and Recycling Centre	LCONOTTIC	Property Planning	61 Prepare & implement Fire Management Plan	Ensure plan is in place, is acted upon and reviewed annually.	LGA	RFS	[2021] [2021]	[2122] [2223]
46	Governor Road Rural Development	Human Settlement	Community Education Preparedness	2 Undertake Community Engagement Activity 15 Maintain Fire Trails	Undertake Community Engagement activity as required. Activities include adult and youth awareness and planning programs. Maintain fire trails as per Fire Trail Register and relevant BFCC policies.	RFS FCNSW	RES	[2021]	[2122] [2223]
			Hazard Reduction	38 Inspect & Maintain SFAZ - Crown Land	The state of the s	CL	RFS	[2021]	[2122] [2223]
47	Hargraves Public School	Human Settlement	Ignition Management	21 Prepare & implement Ignition Management Plan @ WTS	Prepare & implement Ignition Management & Prevention Plan at Waste Transfer Stations / Tips.	LGA	RFS	[2021]	
	 		Property Planning Community Education	Emergency Management & Evacuation Plans Undertake Community Engagement Activity	Review or prepare Emergency Management & Evacuations Plans Undertake Community Engagement activity as required. Activities include adult and youth awareness and planning programs.	Private RFS	RFS	[2021] [2021]	
			- Laudation	22 Undertake burning in SFAZ	and a resource area poets area poets area presenting programs.	NPWS		[2021]	[2122] [2223]
48	Wollar village	Human Settlement	Hazard Reduction	38 Inspect & Maintain SFAZ - Crown Land		CL	RFS	[2021]	[2122] [2223] [2122] [2223] [2122] [2223]
			 	44 Undertake burn in LMZ 62 Inspect and maintain APZ	Inspect APZ and carry out maintenance when required	NPWS CL	RES	[2021]	[2122] [2223]
			Ignition Management	21 Prepare & implement Ignition Management Plan @ WTS	Prepare & implement Ignition Management & Prevention Plan at Waste Transfer Stations / Tips.	LGA	RFS RFS	[2021]	[2122] [2223]
			Community Education	2 Undertake Community Engagement Activity	Undertake Community Engagement activity as required. Activities include adult and youth awareness and planning programs.	RFS	John Heller J Dell 1950	[2021]	[2122] [2223]
49	Lue village	Human Settlement	Hazard Reduction	55 Inspect & maintain SFAZ along rail line 59 Inspect and maintain APZs on road verges	Inspect & maintain SFAZ along non-active rail line through Lue village Inspect & maintain SFAZs on the wide road verges throughout the village: Cox, Dowling, Bayly, Harpur and Barry Streets.	Other LGA	John Holland Rail RFS RFS	[2021]	[2122] [2223]
			Ignition Management	21 Prepare & implement Ignition Management Plan @ WTS	Prepare & implement Ignition Management & Prevention Plan at Waste Transfer Stations / Tips.	LGA	RFS	[2021]	[2122] [2223] [2122] [2223] [2122] [2223]
50	Goolma village	Human Settlement	Community Education	Undertake Community Engagement Activity	Undertake Community Engagement activity as required. Activities include adult and youth awareness and planning programs.	RFS CI	RES	[2021] [2021]	[2122] [2223]
E4	Turill village	Human Settlement	Hazard Reduction Community Education	38 Inspect & Maintain SFAZ - Crown Land 2 Undertake Community Engagement Activity	Undertake Community Engagement activity as required. Activities include adult and youth awareness and planning programs.	RFS	, RF9		[2122] [2223]
51	Turill village		Hazard Reduction	44 Undertake burn in LMZ		NPWS		[2021]	[2122] [2223]
52	Eurunderee provisional school Cudgegong Waters Park	Cultural Heritage	 	43 Inspect & maintain APZ 65 Emergency Management & Evacuation Plans	Inspect APZ and carry out maintenance when required. Review or prepare Emergency Management & Evacuations Plans	Private Private	RFS	[2021]	[2122] [2223]
53 54	Cudgegong Waters Park Carramar Rural Development	Economic Human Settlement	Property Planning Community Education	Emergency Management & Evacuation Plans Undertake Community Engagement Activity	Review or prepare Emergency Management & Evacuations Plans Undertake Community Engagement activity as required. Activities include adult and youth awareness and planning programs.	RFS	RFS	[2021]	[2122] [2223] [2122] [2223] [2122] [2223] [2122] [2223]
55	Ilford Public School	Human Settlement	Hazard Reduction	43 Inspect & maintain APZ	Inspect APZ and carry out maintenance when required.	Private		[2021]	[2122] [2223]
·			Property Planning	65 Emergency Management & Evacuation Plans 38 Inspect & Maintain SFAZ - Crown Land	Review or prepare Emergency Management & Evacuations Plans	Private CI.	RFS RFS	[2021]	[2122] [2223] [2122] [2223]
56	Goolma Public School	Human Settlement	Hazard Reduction	43 Inspect & maintain APZ	Inspect APZ and carry out maintenance when required.	Private	14.0	[2021]	[2122] [2223]
		0	Property Planning	65 Emergency Management & Evacuation Plans	Review or prepare Emergency Management & Evacuations Plans	Private	RFS	[2021]	[2122] [2223]
57 58	The camp tree Kandos East Residential Area	Cultural Heritage Human Settlement	Hazard Reduction Community Education	33 Inspect and maintain APZ 39 Undertake Community Engagement Activity	Inspect APZ and carry out maintenance when required Indertake Community Engagement activity as required Indertake Community Engagement activity as required. Activities include adult and youth awareness and planning programs.	LGA FRNSW	RFS	[2021]	[2122] [2223]
59	Rylstone Rural Development	Human Settlement		Undertake Community Engagement Activity Undertake Community Engagement Activity	Undertake Community Engagement activity as required. Activities include adult and youth awareness and planning programs. Undertake Community Engagement activity as required. Activities include adult and youth awareness and planning programs.	RFS	IN 3	[2021] [2021] [2021]	[2122] [2223]
			Community Education	Undertake Community Engagement Activity	Undertake Community Engagement activity as required. Activities include adult and youth awareness and planning programs.	RFS			
60	Pinnacle Swamp Rural Development	Human Settlement		60 Inspect & maintain LMZ 15 Maintain Fire Trails	These areas are to be monitored for fuel hazard development. Fuel management options will be considered in consultation with the BFMC and adjoining landowners. Maintain fire trails as per Fire Trail Register and relevant BFCC policies.	FCNSW FCNSW	RFS	[2021]	[2122] [2223] [2122] [2223]
61	Triamble & Research Roads Rural Development	Human Settlement	Preparedness Community Education	2 Undertake Community Engagement Activity	Maintain life trains as per rire I rain register and relevant proc policies. Maintain life trains as per rire I rain register and relevant proc policies. Undertake Community Engagement activity as required. Activities include adult and youth awareness and planning programs.	RFS	RFS	[2021]	
62	Ridge, Winchester & Wyaldra Rural Development	Human Settlement	Community Education	Undertake Community Engagement Activity	Undertake Community Engagement activity as required. Activities include adult and youth awareness and planning programs.	RFS		[2021]	[2122] [2223]
	1		Hazard Reduction Community Education	69 Inspect & maintain SFAZ lineal break 2 Undertake Community Engagement Activity	Inspect & maintain SFA2s along Ridge Road & Winchester Crescent Undertake Community Engagement activity as required. Activities include adult and youth awareness and planning programs.	LGA RFS	RFS	[2021] [2021] [2021]	[2122] [2223]
				20 Undertake mechanical works in APZs as identified	the state of the s	Private	RFS	[2021]	[2122] [2223]
63	Yarrawonga Rural Development	Human Settlement	Hazard Reduction	58 Inspect & maintain LMZ	These areas are to be monitored for fuel hazard development. Fuel management options will be considered in consultation with the BFMC and adjoining landowners.	CL LGA	RFS RFS	[2021]	[2122] [2223]
			Ignition Management	71 Inspect & maintain SFAZ lineal breaks 21 Prepare & implement Ignition Management Plan @ WTS	Inspect & maintain SFAZs along Yarrawonga Road and Spring Creek Road. Prepare & implement Ignition Management & Prevention Plan at Waste Transfer Stations / Tips.	LGA	IRFS	[2021]	
64	Ulan Public School (NSP)	Human Settlement	Hazard Reduction	64 Maintain fuels in accordance with guidelines	Maintain bush fire fuels at or below the level that meets the Essential Selection Criteria specified in the Neighbourhood Safer Places Guidelines prepared by RFS.	Other	Dept of Education RFS	[2021]	[2122] [2223]
65	Lue Road Bus Stop (NSP)	Human Settlement Human Settlement		Maintain fuels in accordance with guidelines	Maintain bush fire fuels at or below the level that meets the Essential Selection Criteria specified in the Neighbourhood Safer Places Guidelines prepared by RFS.	LGA I GA	RFS	[2021]	[2122] [2223]
66	Cooyal RFS Station (NSP) Goolma Tennis Courts (NSP)	Human Settlement Human Settlement		63 Maintain fuels in accordance with guidelines 63 Maintain fuels in accordance with guidelines	Maintain bush fire fuels at or below the level that meets the Essential Selection Criteria specified in the Neighbourhood Safer Places Guidelines prepared by RFS. Maintain bush fire fuels at or below the level that meets the Essential Selection Criteria specified in the Neighbourhood Safer Places Guidelines prepared by RFS.	LGA	RFS	[2021]	[2122] [2223]
68	Mullamuddy RFS Station (NSP)	Human Settlement	Hazard Reduction	63 Maintain fuels in accordance with guidelines	Maintain bush fire fuels at or below the level that meets the Essential Selection Criteria specified in the Neighbourhood Safer Places Guidelines prepared by RFS.	LGA	RFS	[2021]	[2122] [2223]
69 70	Bushlands Tourist Park Windeyer	Economic Economic	Property Planning	65 Emergency Management & Evacuation Plans	Review or prepare Emergency Management & Evacuations Plans	Private RFS	RFS	[2021]	[2122] [2223] [2122] [2223] [2122] [2223] [2122] [2223] [2122] [2223] [2122] [2223]
70	Bald Mountain Communications Site Ulan Mine Communications Site	Economic	Hazard Reduction Hazard Reduction	67 Inspect & maintain APZ 67 Inspect & maintain APZ		RFS RFS	+ +	[2021]	[2122] [2223]
72	Putta Bucca Wetlands	Economic	Hazard Reduction	56 Inspect and maintain APZ	Inspect and maintain facilities to ensure managed fuel loads	LGA		[2021]	[2122] [2223] [2122] [2223]
73 74	Mudgee Sewage Treatment Plant	Economic Economic	Hazard Reduction	56 Inspect and maintain APZ 56 Inspect and maintain APZ	Inspect and maintain facilities to ensure managed fuel loads	LGA LGA		[2021]	[2122] [2223] [2122] [2223] [2122] [2223]
75	Gulgong Sewage Treatment Plant Gulgong Water Treatment Plant	Economic	Hazard Reduction Hazard Reduction	56 Inspect and maintain APZ 56 Inspect and maintain APZ	Inspect and maintain facilities to ensure managed fuel loads Inspect and maintain facilities to ensure managed fuel loads	LGA	+ +	[2021]	[2122] [2223]
76	Rylstone Water Treatment Plant	Economic	Hazard Reduction	56 Inspect and maintain APZ	Inspect and maintain facilities to ensure managed fuel loads	LGA		[2021]	[2122] [2223]
77	Moolarben Coal Mine	Economic		44 Undertake burn in LMZ 66 Develop & implement Bush Fire Preparedness Plan		NPWS Private		[2021]	[2122] [2223] [2122] [2223]
			Property Planning	22 Undertake burning in SFAZ		NPWS			[2122] [2223]
78	Wilpinjong Coal Mine	Economic	Hazard Reduction	26 Undertake burn in SFAZ in 2425		NPWS		1 1	
			Property Planning	44 Undertake burn in LMZ 66 Develop & implement Bush Fire Preparedness Plan		NPWS Private	 	[2021]	[2122] [2223] [2122] [2223] [2122] [2223]
79	Sibelco Australia Charbon	Economic	Property Planning	66 Develop & implement Bush Fire Preparedness Plan		Private		[2021]	[2122] [2223]
80	Bowdens Silver Mine	Economic	Property Planning	66 Develop & implement Bush Fire Preparedness Plan	Inspect AD7 and corrust maintenance when required	Private Private		[2021]	[2122] [2223]
81 82	Windamere Regional Shooting Complex Olinda Public Hall	Economic Cultural Heritage		43 Inspect & maintain APZ 43 Inspect & maintain APZ	Inspect APZ and carry out maintenance when required. Inspect APZ and carry out maintenance when required.	Private Private	+ +	[2021]	[2122] [2223]
83	Ilford Community Hall	Cultural Heritage	Hazard Reduction	43 Inspect & maintain APZ	Inspect APZ and carry out maintenance when required.	Private		[2021]	[2122] [2223]
84 85	Grattai CWA Hall	Cultural Heritage Economic	Hazard Reduction Hazard Reduction	43 Inspect & maintain APZ 43 Inspect & maintain APZ	Inspect APZ and carry out maintenance when required. Inspect APZ and carry out maintenance when required.	Private Private		[2021]	[2122] [2223] [2122] [2223] [2122] [2223] [2122] [2223] [2122] [2223] [2122] [2223] [2122] [2223] [2122] [2223] [2122] [2223] [2122] [2223]
86	Scouts NSW - Camp Cudgegong Beryl Solar Farm	Economic	Property Planning	66 Develop & implement Bush Fire Preparedness Plan	impoor a 2 and only our maintenance when required.	Private		[2021]	[2122] [2223]
87	Yarrabin Road Rural Properties	Human Settlement	Community Education	Undertake Community Engagement Activity	Undertake Community Engagement activity as required. Activities include adult and youth awareness and planning programs.	RFS		[2021]	[2122] [2223]
	Piambong Rural Development Rylstone South West Rural Development		Community Education Community Education	2 Undertake Community Engagement Activity 2 Undertake Community Engagement Activity	Undertake Community Engagement activity as required. Activities include adult and youth awareness and planning programs. Undertake Community Engagement activity as required. Activities include adult and youth awareness and planning programs.	RFS RFS		[2021]	[2122] [2223]
88	St Fillans - Lowes Peak Rural Development		Community Education	2 Undertake Community Engagement Activity 2	Undertake Community Engagement activity as required. Activities include adult and youth awareness and planning programs. Undertake Community Engagement activity as required. Activities include adult and youth awareness and planning programs.	RFS		[2021]	[2122] [2223] [2122] [2223] [2122] [2223]
88 89 90	Bara Rural Development	Human Settlement		Undertake Community Engagement Activity	Undertake Community Engagement activity as required. Activities include adult and youth awareness and planning programs.	RFS		[2021]	[2122] [2223]
89	Bara Harar Borolopinone	_	Hazard Reduction	23 Undertake burn in LMZ in 2021 24 Undertake burn in LMZ in 2122		NPWS NPWS	 	[2021]	[2122]
90 91		Economic		44 Undertake burn in LMZ		NPWS		[2021]	[2122] [2223] [2122] [2223]
89 90	Kepco Bylong Valley Coal Mine		Property Planning	Develop & implement Bush Fire Preparedness Plan	Hedardaka Communitu Engagomant activitu ar required Activities include adult and models accommon and al-	Private		[2021] [7	[2122] [2223] [2122] [2223]
89 90 91			Community Education	2 Undertake Community Engagement Activity 46 Undertake burn in SFAZ in 2223	Undertake Community Engagement activity as required. Activities include adult and youth awareness and planning programs.	RFS NPWS			
89 90 91		Human Settlement		2 Undertake Community Engagement Activity	Undertake Community Engagement activity as required. Activities include adult and youth awareness and planning programs.	RFS		[2021]	[2122] [2223]
89 90 91	Kepco Bylong Valley Coal Mine	Human Settlement	Hazard Reduction Community Education			NPWS NPWS		[2021] [7	[2122] [2223] [2122] [2223] [2122] [2223] [2122]
89 90 91 92 93	Kepco Bylong Valley Coal Mine Greenhills Lane Isolated Rural Properties		Community Education	22 Undertake burning in SFAZ		UNEANO	1 1	[[2021] [7	L 144 [4443]
89 90 91	Kepco Bylong Valley Coal Mine	Human Settlement	Community Education Hazard Reduction			NPWS		-	[2122]
89 90 91 92 93	Kepco Bylong Valley Coal Mine Greenhills Lane Isolated Rural Properties		Community Education Hazard Reduction	22 Undertake burnin in SFAZ 44 Undertake burn in LMZ 45 Undertake burn in SFAZ 46 Undertake burn in SFAZ in 2223		NPWS NPWS			2223
89 90 91 92 93	Kepco Bylong Valley Coal Mine Greenhills Lane Isolated Rural Properties		Community Education Hazard Reduction Community Education	22 Undertake burn in In MZ 41 Undertake burn in LMZ 45 Undertake burn in SFAZ 46 Undertake burn in SFAZ in Z223 2 Undertake Community Engagement Activity	Undertake Community Engagement activity as required. Activities include adult and youth awareness and planning programs.	NPWS NPWS RFS			[2223]
99 90 91 92 93 94	Kepco Bylong Valley Coal Mine Greenhills Lane Isolated Rural Properties Durridgere Road Isolated Rural Properties Cooyal Rural Development	Human Settlement	Community Education Hazard Reduction Community Education Hazard Reduction	22 Undertake burn in LMZ 44 Undertake burn in LMZ 45 Undertake burn in SFAZ 46 Undertake burn in SFAZ in 2223 2 Undertake Community Engagement Activity 53 Undertake burn in SFAZ	Undertake Community Engagement activity as required. Activities include adult and youth awareness and planning programs.	NPWS NPWS RFS NPWS NPWS		[2021] [2021]	[2122] [2223]
99 91 92 93	Kepco Bylong Valley Coal Mine Greenhills Lane Isolated Rural Properties Durridgere Road Isolated Rural Properties Cooyal Rural Development Brogans Creek Isolated Rural Properties	Human Settlement Human Settlement Human Settlement	Community Education Hazard Reduction Community Education Hazard Reduction Hazard Reduction	22 Undertake burn in LMZ 44 Undertake burn in LMZ 45 Undertake burn in SFAZ 46 Undertake burn in SFAZ in 2223 2 Undertake Comminity Engagement Activity 53 Undertake burn in SFAZ 22 Undertake burning in SFAZ 23 Undertake burn in LMZ in 2021	Undertake Community Engagement activity as required. Activities include adult and youth awareness and planning programs.	NPWS NPWS RFS NPWS NPWS NPWS NPWS		[2021] [2021] [2021] [2021] [2021]	[2122] [2223] [2122] [2223]
99 90 91 92 93 94	Kepco Bylong Valley Coal Mine Greenhills Lane Isolated Rural Properties Durridgere Road Isolated Rural Properties Cooyal Rural Development Brogans Creek Isolated Rural Properties Private Plantations	Human Settlement Human Settlement Human Settlement Economic	Community Education Hazard Reduction Community Education Hazard Reduction Hazard Reduction Property Planning	22 Undertake burnin in SFAZ 44 Undertake burn in LMZ 45 Undertake burn in SFAZ in 2223 2 Undertake burn in SFAZ in 2223 3 Undertake Community Engagement Activity 53 Undertake burn in SFAZ 22 Undertake burning in SFAZ 23 Undertake burning in SFAZ 23 Undertake burning in SFAZ 65 Develop & implement Bush Fire Preparedness Plan		NPWS NPWS RFS NPWS NPWS NPWS NPWS NPWS Private		[2021] [2021] [2021] [2021] [2021]	[2122] [2223] [2122] [2223]
99 90 91 92 93 94 95 96 97	Kepco Bylong Valley Coal Mine Greenhills Lane Isolated Rural Properties Durridgere Road Isolated Rural Properties Cooyal Rural Development Brogans Creek Isolated Rural Properties	Human Settlement Human Settlement Human Settlement	Community Education Hazard Reduction Community Education Hazard Reduction Hazard Reduction	22 Undertake burn in LMZ 44 Undertake burn in LMZ 45 Undertake burn in SFAZ 46 Undertake burn in SFAZ in 2223 2 Undertake Comminity Engagement Activity 53 Undertake burn in SFAZ 22 Undertake burning in SFAZ 23 Undertake burn in LMZ in 2021	Undertake Community Engagement activity as required. Activities include adult and youth awareness and planning programs. Undertake Community Engagement activity as required. Activities include adult and youth awareness and planning programs.	NPWS NPWS RFS NPWS NPWS NPWS NPWS		[2021] [20	[2122] [2223] [2122] [2223] [2122] [2223] [2122] [2223] [2122] [2223] [2122] [2122] [2223] [2122] [2122] [2223] [2122] [2223] [2122] [2223] [2122] [2223] [2122] [2223] [2122] [2223] [2122] [2223] [2122] [2223] [2122] [2223] [2122] [2223] [2122] [2223] [2223] [2122] [2223] [2122] [2223] [2122] [2223] [2122] [2223] [2223] [2122] [2223] [2223] [2122] [2223] [2222] [2223] [2223] [2222] [2222] [2222] [2222] [2222] [2222] [2222] [2222] [2222] [2222] [2222] [2222] [2222] [2222] [2222] [2

	. <u> </u>												
		Rylstone	Economic										
		Rylstone township	Human Settlement	Hazard Reduction	72	Inspect & maintain SFAZ along rail line	Inspect and maintain SFAZ along rail line on north east urban interface of Rylstone, from Mudgee Street to Glen Alice Road	Other	John Holland Rail	RFS r	2021] [21	22] [2223	3] [2324] [2
	99	Running Stream village	Human Settlement										
	100	Bylong village & Rural Properties	Human Settlement	Hazard Reduction	23	Undertake burn in LMZ in 2021		NPWS		T T	[2021]		
	100	bylong village & Rural Properties	Tiuman octacinent	Hazaru Neduction	24	Undertake burn in LMZ in 2122		NPWS			[21	221	
	101	Birriwa village	Human Settlement										T = T
	102	Ulan village	Human Settlement							1			
	103	Aviation Beacons	Economic						_	1	-		-
	104	Wyoming Road Rural Development	Human Settlement								-		+
	104 105	Rathdowney Rural Development	Human Settlement						+	1	-		+-+
4 (Medium)	106	Gowrie Early Education & Care Centre	Human Settlement	 					+	+	-		+
+ (Mcdidill)	106 107	Caerleon Residential Area	Human Settlement						+	+			++
				U D	70	Maintain foots in accordance with moidalines	Maintain book for foots at a ballow the book that the foots the Colorian confied in the Maintain book of Color Discuss Coldeling and the DEC	Dai: and a	+	RFS f:	20041 [0	001 10000	01 [0004]
	108	288 Riverlea Road (NSP)	Human Settlement	Hazard Reduction	73	Maintain fuels in accordance with guidelines	Maintain bush fire fuels at or below the level that meets the Essential Selection Criteria specified in the Neighbourhood Safer Places Guidelines prepared by RFS.	Private Private		RFS	20211 121	22 2223	3] [2324] [2 3] [2324] [2
	109	Orica Explosives Plant	Economic	Property Planning	66	Develop & implement Bush Fire Preparedness Plan		Private		+	2021] [21	22] [2223	J [2324] [
	110	Mudgee Pistol Club	Economic								-	_	+
	111	Mudgee Regional Saleyards	Economic								-		
	112	Australian Rural Education Centre (AREC)	Economic										\rightarrow
	113	Glen Willow Regional Sports Complex	Economic										
	114	Putta Bucca Residential Area	Human Settlement	Hazard Reduction	74	Inspect & maintain SFAZ lineal break	Inspect & maintain SFAZ along Putta Bucca Road, Tinja Lane and Wilbertree Road.	LGA LGA		RFS [2021] [21	22] [2223	3] [2324] [2
	115	Burrundulla & Mt Frome Rural Development	Human Settlement	Hazard Reduction	75	Inspect & maintain SFAZ lineal break	Inspect and maintain SFAZ along Rocky Waterhole Road	LGA		RFS 7	2021] [2"	22] [2223	3] [2324] [
	116	Spring Flat Rural Development	Human Settlement	Hazard Reduction	76	Inspect & maintain SFAZ lineal breaks	Inspect and maintain SFAZs along Broadhead, Bruce and Spring Flat Roads.	LGA	T	RFS [2021] [2	22] [2223	3] [2324] [2 3] [2324] [2
				Hazard Reduction	45	Undertake burn in SFAZ		NPWS	1	T .			T
	117	Murrumbo Isolated Rural Properties	Human Settlement	Ignition Management	18	Implement remote area solid fuel fire ban in BFDP		NPWS	1	1	20211 [2	22] [2223	3] [2324] [2
		· ·		Preparedness	19	Maintain Fire Trails	Check & maintain fire and management trails as per relevant policies. Access FAFT for key trails that protect NPWS and nearby assets.	NPWS	+	1 1	20211 [2	221 [2223	3] [2324] [2
	118	Ulan Stone (Quarry)	Economic	1 Toparounoss	10	The state of the s	Shows a manual me and management salid as por referrall, policies, recess i zir i for toy trails trac protect in the analytic assets.	13.115	+	+			
		Botobolar Church	Cultural Heritage						+	+	-		+-+
	0								+	+		_	++
	440	Ilford Village	Human Settlement							+	-	_	+
	119	Beragoo Rural Development	Human Settlement	 				NEWO		+	20042 104	100000	1 1000 11
	120	Montaza Rural Properties	Human Settlement	Hazard Reduction	44	Undertake burn in LMZ		NPWS		1 12	J21] [[217	[2223]	[2324]
	121	Gulgong Urban Interface	Human Settlement	Community Education	39	Undertake Community Engagement Activity	Undertake Community Engagement activity as required. Activities include adult and youth awareness and planning programs.	FRNSW		RFS [2 RFS [2	021] [21:	22] [2223]	[2324] [2324] [2324] [2324] [2324]
				Hazard Reduction	78	Inspect & maintain SFAZ lineal breaks	Inspect & maintain SFAZs along Old Mill Road, Homer Street, Canadian Lead Road, Ridout Lane and Henry Lawson Drive.	LGA		RFS [2	021] [[212	22] [[2223]	j [[2324] [*
	122	Windeyer village	Human Settlement										
	123	Pyramul village	Human Settlement										
	124	Wollar Public School	Human Settlement										
	125	Ulan Public School	Human Settlement										
	126	Lue Public School	Human Settlement								-		\top
	127	Havilah Church & Cemetery	Cultural Heritage										
	128	Mudgee Cemetery	Cultural Heritage						+		-		+
	129	Gulgong Cemetery	Cultural Heritage						+		-		+-+
	130	Cudgegong General Cemetery	Cultural Heritage						+	+	-		+
	130		Cultural Heritage						+	+		_	+
	131	Tannabutta Cemetery										_	+
	132	Clarkes Stone Quarry	Economic							+	-	_	+-+
	133	MDL Mudgee Dolomite & Lime	Economic								-	_	++
	134	W J Murdoch & Co	Economic	 		<u> </u>	<u> </u>	1.2.					
NA (Low)	135	Mudgee Airport	Economic	Hazard Reduction	79	Inspect & maintain SFAZ lineal breaks	Inspect & maintain SFAZ along Henry Lawson Drive	LGA		RFS [2021] [21	22] [2223	3] [2324] [2
	136	liford Cemetery	Cultural Heritage							+	-	_	\bot
	137	Magpie Hill Communications Site	Economic	Hazard Reduction	67	Inspect & maintain APZ		RFS			2021] [21	22] [2223	3] [2324] [2
	138	Rylstone Hospital	Human Settlement										
	139	Ingenia Holidays Caravan Park	Human Settlement										
	140	Windeyer Oval (NSP)	Human Settlement	Hazard Reduction	63	Maintain fuels in accordance with guidelines	Maintain bush fire fuels at or below the level that meets the Essential Selection Criteria specified in the Neighbourhood Safer Places Guidelines prepared by RFS.	LGA		RFS /	2021] [2"	22] [2223	3] [2324] [
	141	Victoria Park Mudgee (NSP)	Human Settlement	Hazard Reduction	63	Maintain fuels in accordance with guidelines	Maintain bush fire fuels at or below the level that meets the Essential Selection Criteria specified in the Neighbourhood Safer Places Guidelines prepared by RFS.	LGA	T	RFS [2021] [2	22] [2223	3] [2324] [
	142	Simpkins Park Kandos (NSP)	Human Settlement	Hazard Reduction	63	Maintain fuels in accordance with guidelines	Maintain bush fire fuels at or below the level that meets the Essential Selection Criteria specified in the Neighbourhood Safer Places Guidelines prepared by RFS.	LGA	_	TRFS	20211 12	221 [2223	3] [2324] [3] [2324] [3] [2324] [3] [2324] [3] [2324] [3] [2324] [3]
	143	Rylstone Showground (NSP)	Human Settlement	Hazard Reduction	63	Maintain fuels in accordance with guidelines	Maintain bush fire fuels at or below the level that meets the Essential Selection Criteria specified in the Neighbourhood Safer Places Guidelines prepared by RFS.	LGA	1	RFS [20211 12	221 12223	31 [2324]
	144	Billy Dunn Oval Gulgong (NSP)	Human Settlement	Hazard Reduction	63	Maintain fuels in accordance with guidelines	Maintain bush fire fuels at or below the level that meets the Essential Selection Criteria specified in the Neighbourhood Safer Places Guidelines prepared by RFS.	I GA	+	RFS I	20211 12	221 [2223	31 [2324]
	145	Rylstone Sewage Treatment Plant	Economic	Hazard Reduction	56	Inspect and maintain APZ	Inspect and maintain facilities to ensure managed fuel loads	I GA	+	+	20211 12	221 [2223	31 [2324]
	146	Kandos Sewage Treatment Plant	Economic	Hazard Reduction	56	Inspect and maintain APZ Inspect and maintain APZ	Inspect and maintain ractifies to ensure managed the loads Inspect and maintain facilities to ensure managed the loads	I GA	+	+	20211 12	221 [2223	3] [2324] [2 3] [2324] [2
	147		Economic	Hazard Reduction Hazard Reduction	56	Inspect and maintain APZ Inspect and maintain APZ	Inspect and maintain radinies to ensure managed ruler loads Inspect and maintain facilities to ensure managed fuel loads	I GA	+	+	2021] [2	221 [2223	3] [2324] [2
		Mudgee Water Treatment Plant		riazaru Reduction	30	mapeu anu mailitain APZ	inspect and maintain facilities to ensure malifaged fuer todas	LGA	+	+	<u>:021] [2</u> 1	22] [2223	<u>/] [2324] [</u>
	148	Kandos Industrial Area	Economic	 		<u> </u>			+	++	-+	-	+
	149	Ulan Concrete	Economic							+	-		+
	150	Cooyal Hall	Cultural Heritage							+	-		+
	151	TAFE Mudgee	Human Settlement										\perp
	152	Bombira Residential Area	Human Settlement								\bot		\perp
	102												
	153 154	Gulgong MPS	Human Settlement										



				Treatm	ents		
	km	@ A0		ID	Treatment strategy	Action	Agencies (Support)
	Assets		^	T2	Community Education	Undertake Community Engagement Activity	RFS
	<u> </u>	Human - Residential	Commercial Forests	Т8	Hazard Reduction	Inspect & Maintain SFAZ Lineal break- Mogo Rd	LGA (RFS)
		Human - Other	Drinking Water Catchments	T12	Hazard Reduction	Undertake HR burn in LMZ	CL (RFS)
		Special Fire	Environmental -	T14	Preparedness	Maintain Fire Trails	CL (RFS)
		Protection	Locally Important	T18	Ignition Management	Implement remote area solid fuel fire ban in	NPWS
		Economic - Agricultural	Environmental - Vulnerable	T19	Preparedness	Maintain fire trails	NPWS
		Economic - Commercial	(Species) Environmental -	T21	Ignition Management	Prepare & implement Ignition Management Plan	LGA (RFS)
]		Economic -	Endagered (Species)	T22	Hazard Reduction	Undertake burning in SFAZ	NPWS
	<u> </u>	Infrastructure Economic -	Cultural - Aboriginal Heritage	T23	Hazard Reduction	Undertake burn in LMZ in 2021	NPWS
		Tourism and Recreational	Cultural -Other	T24	Hazard Reduction	Undertake burn in LMZ in 2122	NPWS
		Economic - Mines	Cultural -	T25	Hazard Reduction	Undertake burn in LMZ in 2223	NPWS
		<u> </u>	Non Indigenous	T26	Hazard Reduction	Undertake burn in SFAZ in 2425	NPWS
	Bush Fire M	anagement Zones		T28	Hazard Reduction	Inspect & Maintain APZ	NPWS
		Fire Exclusion Zone (FEZ)	Land Management Zone (LMZ)	T38	Hazard Reduction	Inspect & Maintain SFAZ - Crown Land	CL (RFS)
		Asset Protection Zone	Strategic Fire	T43	Hazard Reduction	Inspect & maintain APZ	Private
		(APZ)	Advantage Zone (SFAZ)	T44	Hazard Reduction	Undertake burn in LMZ	NPWS
	Base Data	Layers		T45	Hazard Reduction	Undertake burn in SFAZ	NPWS
		Major Roads Sealed	Drainage Perennial Drainage Non Perennial	T46	Hazard Reduction	Undertake burn in SFAZ in 2223	NPWS
		Major Roads Unsealed Secondary Road Sealed	Drainage Non Perennial Hydro-Line Perennial	T47	Hazard Reduction	Undertake burn in SFAZ in 2324	NPWS
		Secondary Road Unsealed	Hydro-Line Non Perennial	T48	Hazard Reduction	Inspect & maintain SFAZ lineal breaks	LGA (RFS)
		Local Road Sealed	Contour (100m)	T50	Ignition Management	Implement TOBANs with signage & visitor info	NPWS
		Local Road Unsealed Local Road Unspecified	Contour (10m)	T51	Community Education	Maintain onsite public information	NPWS
		4WD Track Unspecified	Map Display Area Local Government Area	T52	Preparedness	Maintain closure gates	NPWS
		Path	Crown Land	T53	Hazard Reduction	Undertake burn in SFAZ	NPWS

T62 Hazard Reduction

T63 Hazard Reduction

Inspect and maintain APZ

Maintain fuels in accordance with guidelines

CL (RFS)

Heavy Rail

⊷ Light Rail

Heavy Rail Siding

*Note – Some base data layers may not be displayed on map

State Forests

National Park

Treatm	nents		
ID	Treatment strategy	Action	Agencies (Support)
T64	Hazard Reduction	Maintain fuels in accordance with guidelines	Dept of Education (RFS)
T66	Property Planning	Develop & implement Bush Fire Preparedness	Private
T67	Hazard Reduction	Inspect & maintain APZ	RFS
T70	Hazard Reduction	Inspect & maintain SFAZ lineal breaks	LGA (RFS)
T77	Hazard Reduction	Inspect & maintain SFAZ lineal break	LGA (RFS)

Cudgegong BFMC Bush Fire Risk Management Plan 2020

NorthEast - Map Display Area Map 1 of 4

This Bush Fire Risk Management Plan (BFRMP) has been prepared by the Cudgegong Bush Fire Management Committee (BFMC) pursuant to section 52 of the Rural Fires Act 1997.

The aim of this BFRMP is to reduce the adverse impact of bush fires on life, property and the environment.

The **objectives** of this BFRMP are to:

Agricultural

Tourist and

Tourist and

Agricultural

nfrastructure High

nfrastructure High

Residential

Commercial

Medium 4

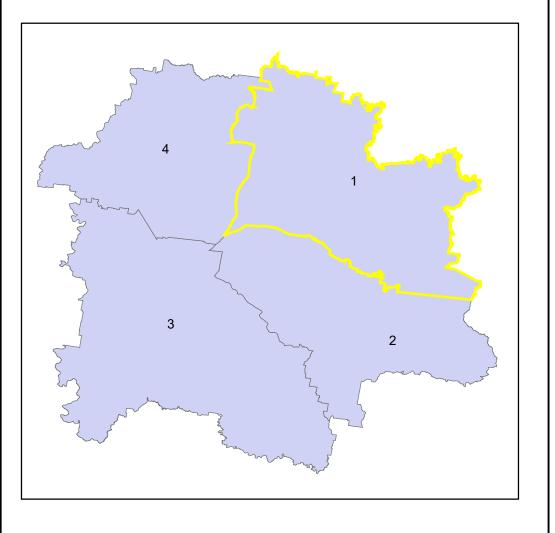
Medium 4

Economic

reduce the number of human-induced bush fire ignitions that cause damage to life, property or the environment; manage fuel to reduce the spread and intensity of bush fires while minimising environmental/ecological impacts; reduce the community's vulnerability to bush fires by improving its preparedness;

effectively contain fires with a potential to cause damage to life, property and the

This map forms part of the BFRMP for the Cudgegong BFMC, covering the local government area(s) of Mid-Western Regional. It should be viewed in conjunction with the accompanying BFRMP document which provides further details on the BFMC area, the assets assessed and the risk assessment process used.



Under the Rural Fires Act 1997 this plan must be reviewed and updated within each successive five year period following the constitution of the BFMC. The Cudgegong BFMC will also review this plan as necessary. This may be triggered by a range of circumstances, including but not limited to:
- changes to the BFMC area, organisational reponsibilities or legislation;
- changes to the bush fire risk in the area; or - following a major fire event.

This BFRMP identifies the assets that are considered by the Cudgegong BFMC and community to be at risk from bush fires, assesses the bush fire risk to each asset and assigns treatments designed to mitigate the risk. Assets in the BFMC area identified as requiring treatments are listed in the assets table. Other assets within the BFMC area that were assessed as not requiring treatments within the life of this plan are listed in the appendix to the BFRMP document. The Map Ref number "NA" denotes non-spatial

Specific treatments assigned to assets in the Cudgegong area are listed in the treatments table and linked to the assets which they are designed to protect. Standard BFMC wide treatments (i.e. not linked to a specific asset) which occur on an ongoing basis within the BFMC area are: - reviewing the bush fire prone land map;

- ensuring developments in the bush fire prone land comply with Planning for Bush - using the Local Environment Plan/s (LEPs) to control development in areas with a bush fire risk; - varying the standard bush fire danger period as required; - requiring permits during bush fire danger periods

- prosecution of arsonists/offenders - investigation of bush fire cause;

- normal fire suppression activities;

- assessing and managing compliance with strategic fire-fighting resource allocation management systems; - preparation of a S52 Operations Coordination Plan;

Note on LMZ: All areas not specifically mapped as an APZ, SFAZ or FEZ are considered as LMZ for this risk management plan. For areas identified by an LMZ polygon on the map, please refer to the BFRMP document for the specific land management objectives.

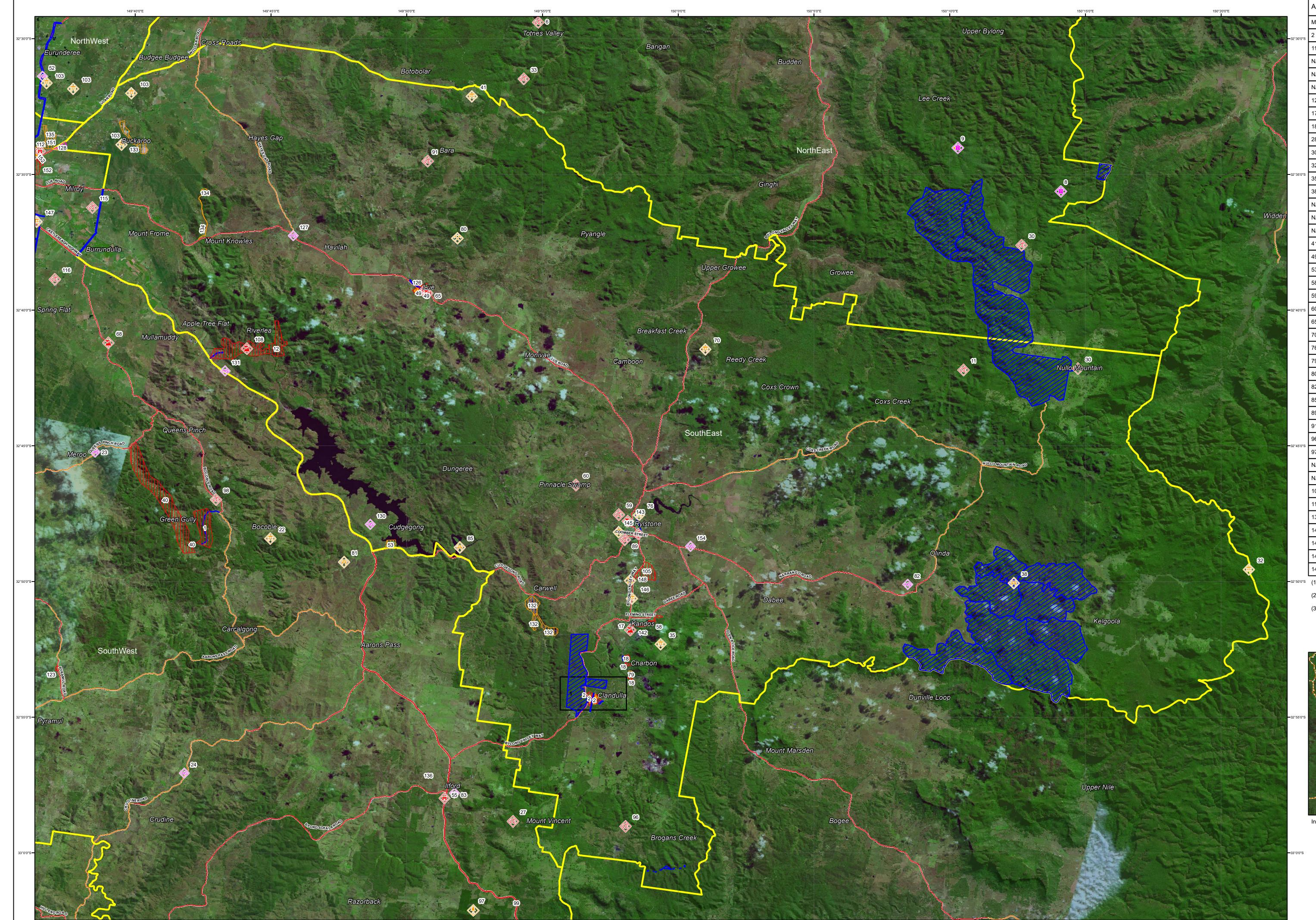
one	Purpose	Suppression	Zone
sset rotection one	To protect human life, property and highly valued public assets and values.	To enable the safe use of Direct Attack supression strategies within the zone. To minimise bush fire impacts on undefended assets.	As per RFS document Standards for Asset Protection Zones.
trategic re dvantage one	To provide strategic areas of fire protection advantage which will reduce the speed and intensity of bush fires, and reduce the potential for spot fire development. To aid containment of wildfires to existing management boudnaries.	To improve the likelihood and safe use of: Parallel Attack suppression strategies within the zone. and/or Indirect Attack (back burning) in high to very high fire weather conditions within the zone. To reduce the likelihood of: Crown fire development within the zone. and/or Spot fire ignition potential from the zone.	Zone width related to suppression objectives and dependant upon: - Topography - Aspect - Spotting propensity - Location of adjacent fire breaks - Mosaic pattern of treatment Assess Overall Fuel Hazard (OFH) once vegetation communities reach minimum fire thresholds within this plan. Management practices should aim to achieve mosaic fuel reduction patterns so that the majority of the SFAZ has an OFH of less than high
and anagement one	To meet relevant land management objectives in area where APZs or SFAZs are not appropriate.	As per the land management and fire protection objectives of the responsible land management agency. To reduce the likelihood of spread of fires. To undertake mosaic burning.	As appropriate to achieve land management, e.g. heritage and/or fire protection e.g. broad scale mosaic burning objectives.
re xclusion one	To exclude bush fires.	N/A	Variable dependant on size of fire sensitive area requiring protection.

The Cudgegong BFMC makes every effort to ensure the quality of the information available on this map. Before relying on the information on this map, users should carefully evaluate its accuracy, completeness and relevance for their purposes, and should obtain any appropriate professional advice relevant to their particular

The Cudgegong BFMC can not guarantee and assumes no legal liability or responsibility for the accuracy, currency or completeness of the information. Copyright: Cudgegong BFMC 2020.

BFRR version 2.1.28.0

Authorized by of Cudgegong BFMC. Date created: Tuesday, 1 September 2020



	11	Heffrons Hole Isolated Rural Properties	Human	Residential	Extreme	1C	T18;19
	NA	Electricity Infrastructure (Transmission	Economic	Infrastructure	Very High	2A	T28
	NA	Vineyards	Economic	Agricultural	Very High	2A	T2;48
	NA	Olinda Isolated Rural Properties	Human	Residential	Very High	2A	T2;44
	12	Riverlea Road Rural Development	Human	Residential	Very High	2A	T2;34
	17	Kandos South Residential Area	Human	Residential	Very High	2A	T39;20
	18	Charbon village	Human	Residential	Very High	2A	T36;16;39
	28	Maitland Bar Road Isolated Rural	Human	Residential	Very High	2A	T2
	30	Nullo Mountain Isolated Rural Properties	Human	Residential	Very High	2A	(2)
	32	Coricudgy Communications Site	Economic	Infrastructure	Very High	2A	T15;44;28
"S	35	Baldy Peak Communications Site	Economic	Infrastructure	Very High	2A	T43
	38	Dunns Swamp Camping & Visitor Area	Economic	Tourist and	Very High	2C	(3)
	NA	General Farming Land	Economic	Agricultural	High	ЗА	T2
	NA	Telstra Exchanges	Economic	Infrastructure	High	ЗА	T43
	NA	Windamere Dam	Economic	Drinking	High	ЗА	T68
	41	Botobolar Communications Site	Economic	Infrastructure	High	ЗА	T67
	49	Lue village	Human	Residential	High	ЗА	T2;55;59;21
	53	Cudgegong Waters Park	Economic	Tourist and	High	3A	T65
	58	Kandos East Residential Area	Human	Residential	High	3A	T39
	59	Rylstone Rural Development	Human	Residential	High	3A	T2
'S	60	Pinnacle Swamp Rural Development	Human	Residential	High	3A	T60;15;2
	65	Lue Road Bus Stop (NSP)	Human	Other	High	3A	T63
	70	Bald Mountain Communications Site	Economic	Infrastructure	High	3A	T67
	76	Rylstone Water Treatment Plant	Economic	Infrastructure	High	3A	T56
	79	Sibelco Australia Charbon	Economic	Commercial	High	ЗА	T66
	80	Bowdens Silver Mine	Economic	Mines	High	3A	T66
	82	Olinda Public Hall	Cultural	Other	High	3A	T43
	85	Scouts NSW - Camp Cudgegong	Economic	Tourist and	High	3A	T43
	89	Rylstone South West Rural	Human	Residential	High	3A	T2
	91	Bara Rural Development	Human	Residential	High	3A	T2
"S	96	Brogans Creek Isolated Rural Properties	Human	Residential	High	3A	T23;22
	97	Private Plantations	Economic	Commercial	High	3A	T66
	NA	Rylstone township	Human	Residential	Medium	4	T72
	NA	Electricity Substations	Economic	Infrastructure	Medium	4	T43
	108	288 Riverlea Road (NSP)	Human	Other	Medium	4	T73
	115	Burrundulla & Mt Frome Rural	Human	Residential	Medium	4	T75
	135	Mudgee Airport	Economic	Infrastructure	Low	NA	T79
	142	Simpkins Park Kandos (NSP)	Human	Other	Low	NA	T63
	143	Rylstone Showground (NSP)	Human	Other	Low	NA	T63
		Rylstone Sewage Treatment Plant	Economic	Infrastructure	Low	NA	T56
	145						

Clandulla village



Inset map 1. Clandulla

		Treatm	nents			Treatr	nents	
km @ A0		ID	Treatment strategy	Action	Agencies (Support)	ID	Treatment strategy	Action
Assets	•	T2	Community Education	Undertake Community Engagement Activity	RFS	T48	Hazard Reduction	Inspect
Human - Residential	Commercial Forests	T5	Hazard Reduction	Inspect SFAZ & maintain as required	FCNSW (RFS)	T50	Ignition Management	Implem
Human - Other	Drinking Water	Т6	Hazard Reduction	Inspect & Maintain SFAZ	CL (RFS)	T51	Community Education	Maintai
	Catchments	T7	Hazard Reduction	Inspect & maintain SFAZ along rail line	John Holland Rail (RFS)	T52	Preparedness	Maintai
Special Fire Protection	Environmental - Locally Important	T11	Hazard Reduction	Inspect & Maintain APZ on road easments	CL (RFS)	T53	Hazard Reduction	Underta
Economic - Agricultural	Environmental - Vulnerable	T15	Preparedness	Maintain Fire Trails	FCNSW (RFS)	T55	Hazard Reduction	Inspect
Economic - Commercial	(Species) Environmental -	T16	Hazard Reduction	Inspect & maintain LMZ	FCNSW	T56	Hazard Reduction	Inspect
Feonomic -	Endagered (Species)	T17	Hazard Reduction	Undertake burn in SFAZ	FCNSW (RFS)	T59	Hazard Reduction	Inspect
Infrastructure Economic -	Cultural - Aboriginal Heritage	T18	Ignition Management	Implement remote area solid fuel fire ban in	NPWS	T60	Hazard Reduction	Inspect
Tourism and Recreational	Cultural -Other	T19	Preparedness	Maintain fire trails	NPWS	T63	Hazard Reduction	Maintai
Economic - Mines	Cultural -	T20	Hazard Reduction	Undertake mechanical works in APZs as	Private (RFS)	T65	Property Planning	Emerge
	Non Indigenous	T21	Ignition Management	Prepare & implement Ignition Management Plan	LGA (RFS)	T66	Property Planning	Develop
Bush Fire Management Zones		T22	Hazard Reduction	Undertake burning in SFAZ	NPWS	T67	Hazard Reduction	Inspect
Fire Exclusion Zone (FEZ)	Land Management Zone (LMZ)	T23	Hazard Reduction	Undertake burn in LMZ in 2021	NPWS	T68	Property Planning	Develop
Asset Protection Zone	Strategic Fire	T24	Hazard Reduction	Undertake burn in LMZ in 2122	NPWS	T72	Hazard Reduction	Inspect
(APZ)	Advantage Zone (SFAZ)	T25	Hazard Reduction	Undertake burn in LMZ in 2223	NPWS	T73	Hazard Reduction	Maintai
Base Data Layers		T26	Hazard Reduction	Undertake burn in SFAZ in 2425	NPWS	T75	Hazard Reduction	Inspect
Major Roads Sealed	Drainage Perennial	T28	Hazard Reduction	Inspect & Maintain APZ	NPWS	T79	Hazard Reduction	Inspect
Major Roads Unsealed	Drainage Non Perennial Hydro-Line Perennial	T34	Hazard Reduction	Inspect & maintain SFAZ lineal break	LGA (RFS)		•	•
Secondary Road Sealed Secondary Road Unsealed	Hydro-Line Non Perennial	T36	Hazard Reduction	Inspect and maintain SFAZ	CL (RFS)			
Local Road Sealed	Contour (100m)	T39	Community Education	Undertake Community Engagement Activity	FRNSW (RFS)			
Local Road Unsealed	Contour (10m)	T43	Hazard Reduction	Inspect & maintain APZ	Private			
Local Road Unspecified 4WD Track Unspecified	Map Display Area	T44	Hazard Reduction	Undertake burn in LMZ	NPWS			
4000 Track Unspecified	Local Government Area	—	+					

Undertake burn in SFAZ in 2223

Undertake burn in SFAZ in 2324

T46 Hazard Reduction

T47 Hazard Reduction

Heavy Rail

⊷ Light Rail

*Note – Some base data layers may not be displayed on map

State Forests

National Park

D	Treatment strategy	Action	Agencies (Support)
48	Hazard Reduction	Inspect & maintain SFAZ lineal breaks	LGA (RFS)
Г50	Ignition Management	Implement TOBANs with signage & visitor info	NPWS
T51	Community Education	Maintain onsite public information	NPWS
T52	Preparedness	Maintain closure gates	NPWS
T53	Hazard Reduction	Undertake burn in SFAZ	NPWS
T55	Hazard Reduction	Inspect & maintain SFAZ along rail line	John Holland Rail (RFS)
T56	Hazard Reduction	Inspect and maintain APZ	LGA
T59	Hazard Reduction	Inspect and maintain APZs on road verges	LGA (RFS)
T60	Hazard Reduction	Inspect & maintain LMZ	FCNSW
T63	Hazard Reduction	Maintain fuels in accordance with guidelines	LGA (RFS)
T65	Property Planning	Emergency Management & Evacuation Plans	Private (RFS)
T66	Property Planning	Develop & implement Bush Fire Preparedness	Private
T67	Hazard Reduction	Inspect & maintain APZ	RFS
T68	Property Planning	Develop & Implement Bush Fire Preparedness	State Water
T72	Hazard Reduction	Inspect & maintain SFAZ along rail line	John Holland Rail (RFS)
T73	Hazard Reduction	Maintain fuels in accordance with guidelines	Private (RFS)
T75	Hazard Reduction	Inspect & maintain SFAZ lineal break	LGA (RFS)
T79	Hazard Reduction	Inspect & maintain SFAZ lineal breaks	LGA (RFS)

Cudgegong BFMC Bush Fire Risk Management Plan 2020

SouthEast - Map Display Area

Map 2 of 4

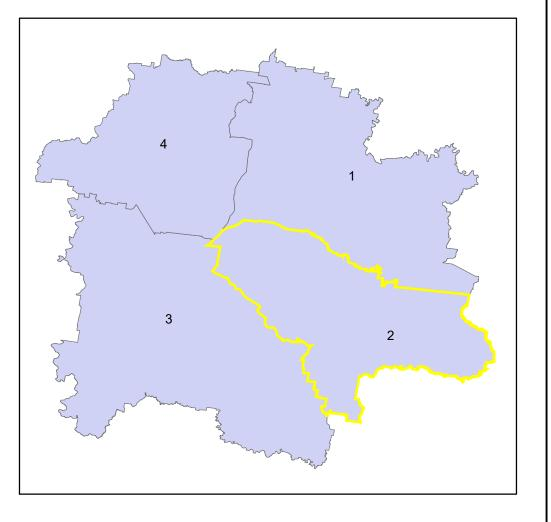
This Bush Fire Risk Management Plan (BFRMP) has been prepared by the Cudgegong Bush Fire Management Committee (BFMC) pursuant to section 52 of the Rural Fires Act 1997.

The **aim** of this BFRMP is to reduce the adverse impact of bush fires on life, property and the environment.

The **objectives** of this BFRMP are to:
- reduce the number of human-induced bush fire ignitions that cause damage to life, property or the environment;
- manage fuel to reduce the spread and intensity of bush fires while minimising environmental/ecological impacts; reduce the community's vulnerability to bush fires by improving its preparedness;

- effectively contain fires with a potential to cause damage to life, property and the

This map forms part of the BFRMP for the Cudgegong BFMC, covering the local government area(s) of Mid-Western Regional. It should be viewed in conjunction with the accompanying BFRMP document which provides further details on the BFMC area, the assets assessed and the risk assessment process used.



Under the *Rural Fires Act 1997* this plan must be reviewed and updated within each successive five year period following the constitution of the BFMC. The Cudgegong BFMC will also review this plan as necessary. This may be triggered by a range of circumstances, including but not limited to:
- changes to the BFMC area, organisational reponsibilities or legislation;
- changes to the bush fire risk in the area; or
- following a major fire event.

This BFRMP identifies the assets that are considered by the Cudgegong BFMC and community to be at risk from bush fires, assesses the bush fire risk to each asset and assigns treatments designed to mitigate the risk. Assets in the BFMC area identified as requiring treatments are listed in the assets table. Other assets within the BFMC area that were assessed as not requiring treatments within the life of this plan are listed in the appendix to the BFRMP document. The Map Ref number "NA" denotes non-spatial

Specific treatments assigned to assets in the Cudgegong area are listed in the treatments table and linked to the assets which they are designed to protect. Standard BFMC wide treatments (i.e. not linked to a specific asset) which occur on an ongoing basis within the BFMC area are: - reviewing the bush fire prone land map;

ensuring developments in the bush fire prone land comply with Planning for Bush - using the Local Environment Plan/s (LEPs) to control development in areas with a bush fire risk;

varying the standard bush fire danger period as required;
requiring permits during bush fire danger periods
prosecution of arsonists/offenders

 investigation of bush fire cause; · normal fire suppression activities;

- assessing and managing compliance with strategic fire-fighting resource allocation management systems;
- preparation of a S52 Operations Coordination Plan;

Note on LMZ: All areas not specifically mapped as an APZ, SFAZ or FEZ are considered as LMZ for this risk management plan. For areas identified by an LMZ polygon on the map, please refer to the BFRMP document for the specific land management objectives.

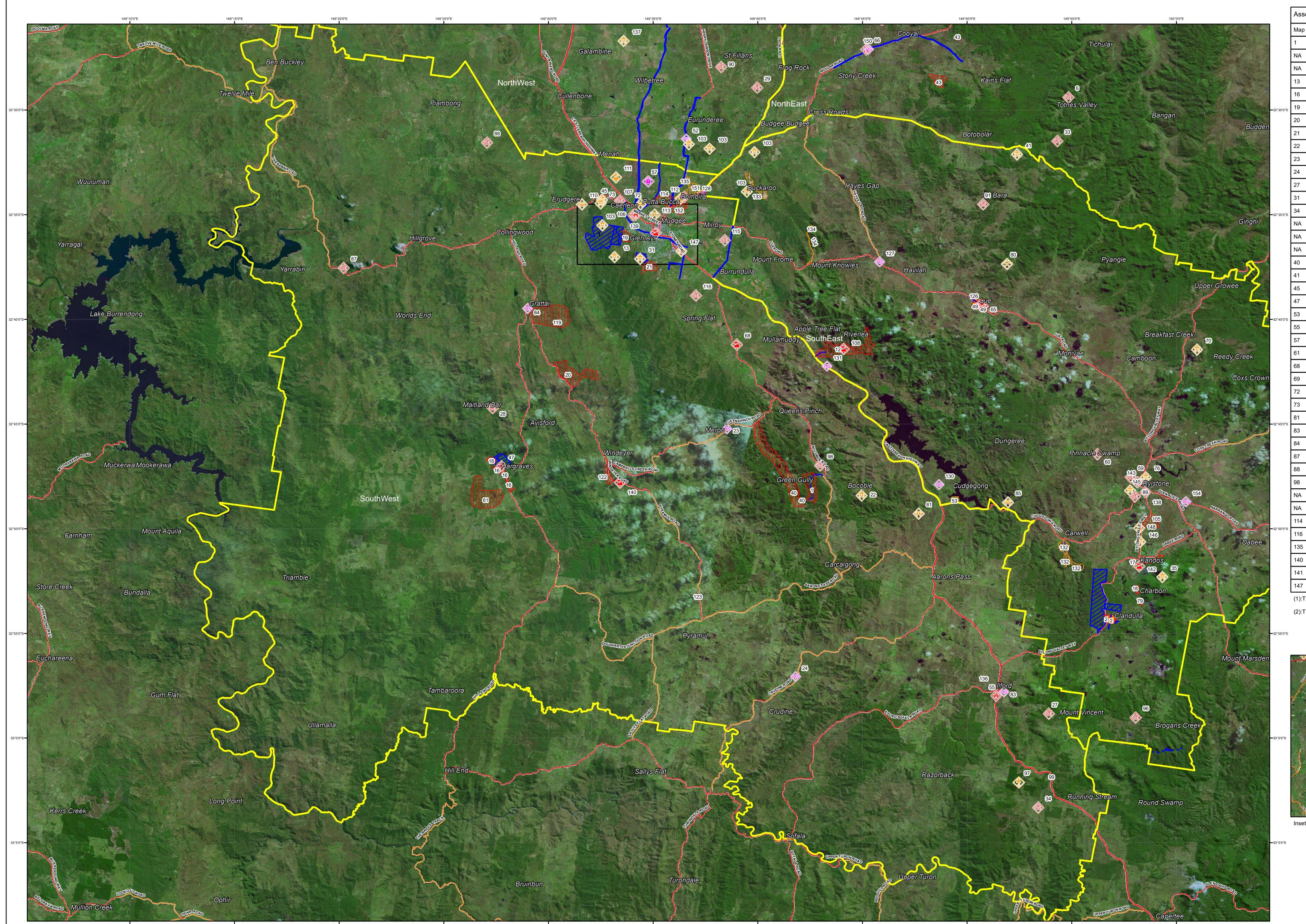
Zone	Purpose	Suppression	Zone
Asset Protection Zone	To protect human life, property and highly valued public assets and values.	To enable the safe use of Direct Attack supression strategies within the zone. To minimise bush fire impacts on undefended assets.	As per RFS document Standards for Asset Protection Zones.
Strategic Fire Advantage Zone	To provide strategic areas of fire protection advantage which will reduce the speed and intensity of bush fires, and reduce the potential for spot fire development. To aid containment of wildfires to existing management boudnaries.	To improve the likelihood and safe use of: Parallel Attack suppression strategies within the zone. and/or Indirect Attack (back burning) in high to very high fire weather conditions within the zone. To reduce the likelihood of: Crown fire development within the zone. and/or Spot fire ignition potential from the zone.	Zone width related to suppression objectives and dependant upon: - Topography - Aspect - Spotting propensity - Location of adjacent fire breaks - Mosaic pattern of treatment Assess Overall Fuel Hazard (OFH) once vegetation communities reach minimum fire thresholds within this plan. Management practices should aim to achieve mosaic fuel reduction patterns so that the majority of the SFAZ has an OFH of less than high
Land Management Zone	To meet relevant land management objectives in area where APZs or SFAZs are not appropriate.	As per the land management and fire protection objectives of the responsible land management agency. To reduce the likelihood of spread of fires. To undertake mosaic burning.	As appropriate to achieve land management, e.g. heritage and/or fire protection e.g. broad scale mosaic burning objectives.
Fire Exclusion Zone	To exclude bush fires.	N/A	Variable dependant on size of fire sensitive area requiring protection.

The Cudgegong BFMC makes every effort to ensure the quality of the information available on this map. Before relying on the information on this map, users should carefully evaluate its accuracy, completeness and relevance for their purposes, and should obtain any appropriate professional advice relevant to their particular

The Cudgegong BFMC can not guarantee and assumes no legal liability or responsibility for the accuracy, currency or completeness of the information. Copyright: Cudgegong BFMC 2020.

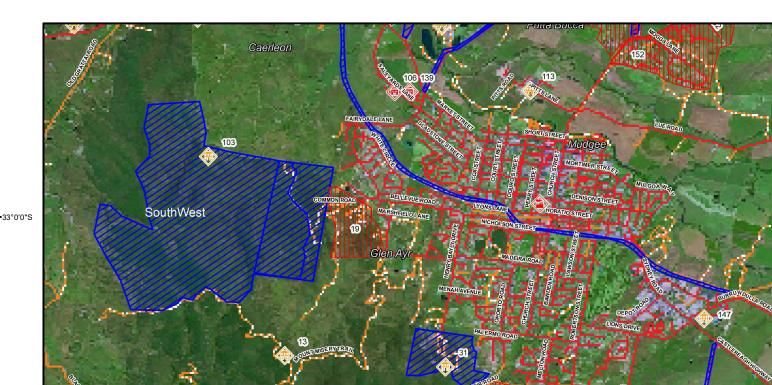
Date created: Tuesday, 1 September 2020 BFRR version 2.1.28.0

Authorized by of Cudgegong BFMC.



Assets						
Map Ref	Asset name	Asset type	Subtype	Risk level	Priority	Treatment
1	Triangle Swamp Road Rural	Human	Residential	Extreme	1B	T2;4;9;20
NA	Vineyards	Economic	Agricultural	Very High	2A	T2;48
NA	Electricity Infrastructure (Transmission	Economic	Infrastructure	Very High	2A	T28
13	Mt.Misery Communications Site	Economic	Infrastructure	Very High	2A	T32
16	Hargraves village	Human	Residential	Very High	2A	T38;2;21
19	Common Road Residential Area	Human	Residential	Very High	2A	(1)
20	Charles, Roberts & Anderson Roads	Human	Residential	Very High	2A	T2
21	Sawpit Road Residential Area	Human	Residential	Very High	2A	T2;42;19;18
22	Mt Bocoble Communications Site	Economic	Infrastructure	Very High	2A	T32
23	Meroo Public Hall	Cultural	Other	Very High	2A	T43
24	Crudine Hall	Cultural	Other	Very High	2A	T33
27	Mt Vincent Road Isolated Rural	Human	Residential	Very High	2A	T2
31	Three Poles Communications Site	Economic	Infrastructure	Very High	2A	T32
34	Running Stream Isolated Rural	Human	Residential	Very High	2A	T2
NA	General Farming Land	Economic	Agricultural	High	3A	T2
NA	Mudgee Western Interface	Human	Residential	High	3A	(2)
NA	Telstra Exchanges	Economic	Infrastructure	High	3A	T43
40	Green Gully Rural Development	Human	Residential	High	3A	T2
41	Botobolar Communications Site	Economic	Infrastructure	High	3A	T67
45	Mudgee Tip and Recycling Centre	Economic	Infrastructure	High	3A	T56;61
47	Hargraves Public School	Human	Special Fire	High	3A	T38;21;65
53	Cudgegong Waters Park	Economic	Tourist and	High	3A	T65
55	Ilford Public School	Human	Special Fire	High	3A	T65;43
57	The camp tree	Cultural	Non	High	3A	T33
61	Triamble & Research Roads Rural	Human	Residential	High	3A	T2
68	Mullamuddy RFS Station (NSP)	Human	Other	High	3A	T63
69	Bushlands Tourist Park Windeyer	Economic	Tourist and	High	3A	T65
72	Putta Bucca Wetlands	Economic	Tourist and	High	3A	T56
73	Mudgee Sewage Treatment Plant	Economic	Infrastructure	High	3A	T56
81	Windamere Regional Shooting Complex	Economic	Tourist and	High	3A	T43
83	Ilford Community Hall	Cultural	Other	High	3A	T43
84	Grattai CWA Hall	Cultural	Other	High	3A	T43
87	Yarrabin Road Rural Properties	Human	Residential	High	3A	T2
88	Piambong Rural Development	Human	Residential	High	3A	T2
98	Bocoble Rd	Human	Residential	High	3A	T2
NA	Electricity Substations	Economic	Infrastructure	Medium	4	T43
NA	Mudgee North, East, & South East	Human	Residential	Medium	4	T39
114	Putta Bucca Residential Area	Human	Residential	Medium	4	T74
116	Spring Flat Rural Development	Human	Residential	Medium	4	T76
135	Mudgee Airport	Economic	Infrastructure	Low	NA	T79
140	Windeyer Oval (NSP)	Human	Other	Low	NA	T63
141	Victoria Park Mudgee (NSP)	Human	Other	Low	NA	T63
	Mudgee Water Treatment Plant	Economic	Infrastructure	Low	NA	T56

(2):T54;57;39;19;18



Inset map 1. Mudgee

149°30'0"E	
	I Treatments

	Treatn	nents			
	ID	Treatment stra	tegy	Action	Agencies (Support)
	T2	Community Ed	lucation	Undertake Community Engagement Activity	RFS
Commercial Forests	T4	Hazard Reduc	tion	Inspect & maintain LMZ	Private (RFS)
Drinking Water	Т9	Hazard Reduc	tion	Inspect & maintain SFAZ lineal break	LGA (RFS)
Catchments	T18	Ignition Manag	jement	Implement remote area solid fuel fire ban in	NPWS
Environmental - Locally Important	T19	Preparedness		Maintain fire trails	NPWS
Environmental - Vulnerable	T20	Hazard Reduc	tion	Undertake mechanical works in APZs as	Private (RFS)
(Species) Environmental -	T21	Ignition Manag	gement	Prepare & implement Ignition Management Plan	LGA (RFS)
Endagered (Species)	T22	Hazard Reduc	tion	Undertake burning in SFAZ	NPWS
Cultural - Aboriginal Heritage	T28	Hazard Reduc	tion	Inspect & Maintain APZ	NPWS
Cultural -Other	T32	Hazard Reduc	tion	Inspect & maintain APZ	LGA
Cultural -	T33	Hazard Reduc	tion	Inspect and Maintain APZ	LGA
Non Indigenous	T37	Preparedness		Maintain FIre Trails	LGA (RFS)
	T38	Hazard Reduc	tion	Inspect & Maintain SFAZ - Crown Land	CL (RFS)
Land Management Zone (LMZ)	T39	Community Ed	lucation	Undertake Community Engagement Activity	FRNSW (RFS)
Strategic Fire	T40	Property Plann	ning	Prepare & implement fire management plan	LGA (RFS)
Advantage Zone (SFAZ)	T41	Hazard Reduction		Inspect & maintain SFAZ	LGA (RFS)
	T42	Hazard Reduc	tion	Inspect & maintain SFAZ	LGA (RFS)
Drainage Perennial	T43	Hazard Reduc	tion	Inspect & maintain APZ	Private
Drainage Non Perennial Hydro-Line Perennial	T48	Hazard Reduc	tion	Inspect & maintain SFAZ lineal breaks	LGA (RFS)
Hydro-Line Non Perennial	T54	Hazard Reduc	tion	Maintain SFAZ along rail line.	John Holland Rail (RFS)
Contour (100m)	T56	Hazard Reduc	tion	Inspect and maintain APZ	LGA
Contour (10m)	T57	Property Plann	ning	Implement Fire Management Plan for Flirtation	LGA (FRNSW)
Map Display Area	T61	Property Plann	ning	Prepare & implement Fire Management Plan	LGA (RFS)
Local Government Area Crown Land	T63	Hazard Reduc	tion	Maintain fuels in accordance with guidelines	LGA (RFS)
Clown Land	T65	Property Plann	nina	Emergency Management & Evacuation Plans	Private (RFS)

Inspect & maintain APZ

Special Fire Protection

Commercial

Economic - Mines

Bush Fire Management Zones

Major Roads Sealed Major Roads Unsealed

Secondary Road Sealed

Local Road Sealed

Local Road Unsealed

Local Road Unspecified

Heavy Rail

⊷ Light Rail

4WD Track Unspecified

*Note – Some base data layers may not be displayed on map

Secondary Road Unsealed

Base Data Layers

Agricultural

Infrastructure

Recreational

T67 Hazard Reduction

Treatm	ents			
ID	Treatment strat	tegy	Action	Agencies (Support)
T74	Hazard Reduct	tion	Inspect & maintain SFAZ lineal break	LGA (RFS)
T76	Hazard Reduct	tion	Inspect & maintain SFAZ lineal breaks	LGA (RFS)
T79	Hazard Reduct	tion	Inspect & maintain SFAZ lineal breaks	LGA (RFS)

Cudgegong BFMC Bush Fire Risk Management Plan 2020

SouthWest - Map Display Area

Map 3 of 4

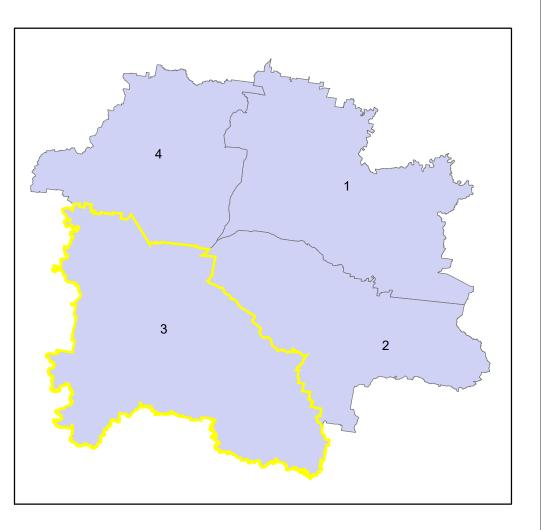
This Bush Fire Risk Management Plan (BFRMP) has been prepared by the Cudgegong Bush Fire Management Committee (BFMC) pursuant to section 52 of the Rural Fires Act 1997.

The **aim** of this BFRMP is to reduce the adverse impact of bush fires on life, property and the environment.

The **objectives** of this BFRMP are to:
- reduce the number of human-induced bush fire ignitions that cause damage to life, property or the environment; manage fuel to reduce the spread and intensity of bush fires while minimising environmental/ecological impacts; reduce the community's vulnerability to bush fires by improving its preparedness;

- effectively contain fires with a potential to cause damage to life, property and the

This map forms part of the BFRMP for the Cudgegong BFMC, covering the local government area(s) of Mid-Western Regional. It should be viewed in conjunction with the accompanying BFRMP document which provides further details on the BFMC area, the assets assessed and the risk assessment process used.



Under the Rural Fires Act 1997 this plan must be reviewed and updated within each successive five year period following the constitution of the BFMC. The Cudgegong BFMC will also review this plan as necessary. This may be triggered by a range of circumstances, including but not limited to: - changes to the BFMC area, organisational reponsibilities or legislation; changes to the bush fire risk in the area; orfollowing a major fire event.

This BFRMP identifies the assets that are considered by the Cudgegong BFMC and community to be at risk from bush fires, assesses the bush fire risk to each asset and assigns treatments designed to mitigate the risk. Assets in the BFMC area identified as requiring treatments are listed in the assets table. Other assets within the BFMC area that were assessed as not requiring treatments within the life of this plan are listed in the appendix to the BFRMP document. The Map Ref number "NA" denotes non-spatial

Specific treatments assigned to assets in the Cudgegong area are listed in the treatments table and linked to the assets which they are designed to protect. Standard BFMC wide treatments (i.e. not linked to a specific asset) which occur on an ongoing basis within the BFMC area are: - reviewing the bush fire prone land map;

ensuring developments in the bush fire prone land comply with Planning for Bush - using the Local Environment Plan/s (LEPs) to control development in areas with a bush fire risk;

varying the standard bush fire danger period as required;requiring permits during bush fire danger periods - prosecution of arsonists/offenders

 investigation of bush fire cause; normal fire suppression activities;

assessing and managing compliance with strategic fire-fighting resource allocation - preparation of a S52 Operations Coordination Plan;

Note on LMZ: All areas not specifically mapped as an APZ, SFAZ or FEZ are considered as LMZ for this risk management plan. For areas identified by an LMZ polygon on the map, please refer to the BFRMP document for the specific land management objectives.

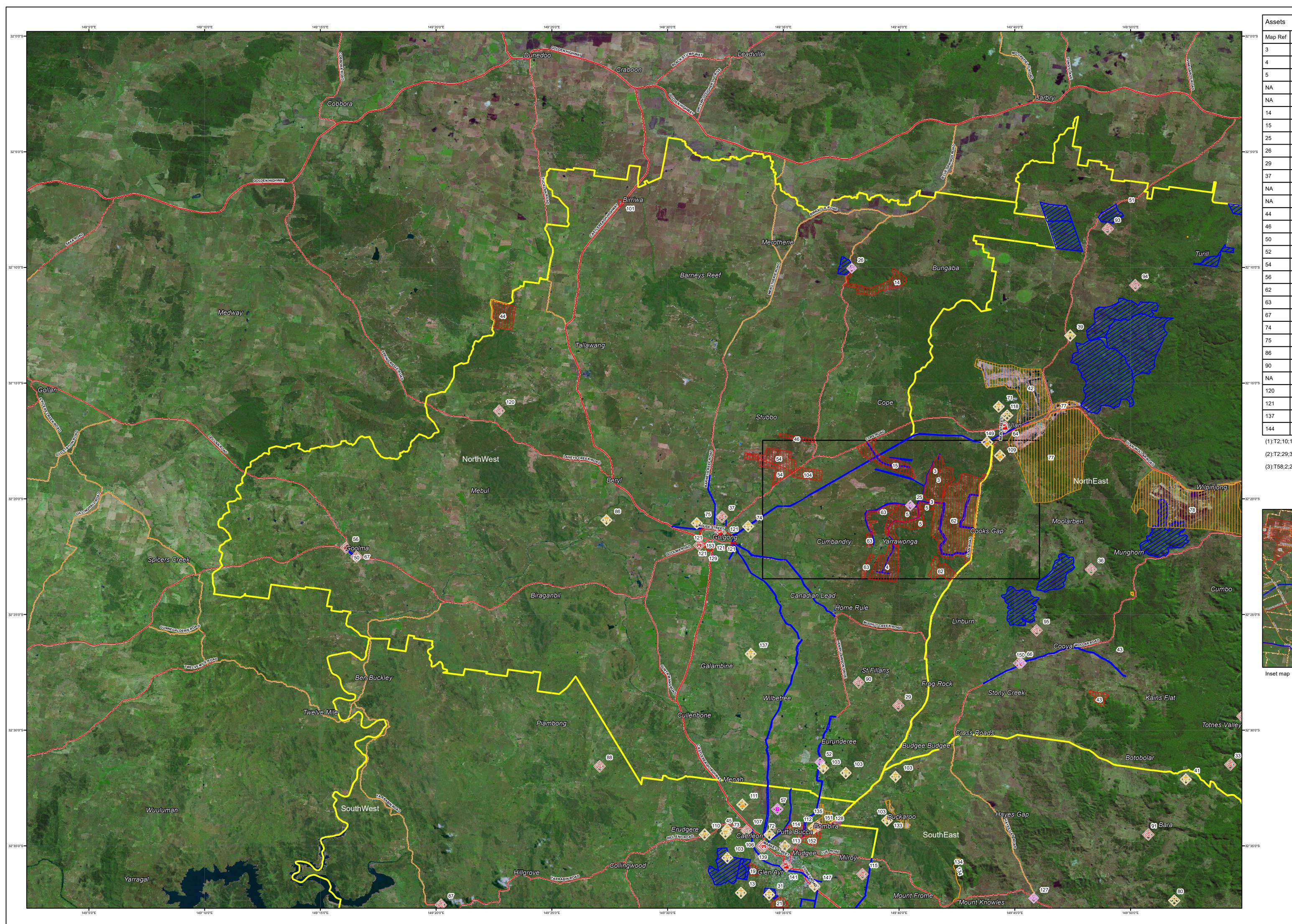
one	Purpose	Suppression	Zone	
sset otection one	To protect human life, property and highly valued public assets and values.	To enable the safe use of Direct Attack supression strategies within the zone. To minimise bush fire impacts on undefended assets.	As per RFS document Standards for Asset Protection Zones.	
rategic re dvantage one	To provide strategic areas of fire protection advantage which will reduce the speed and intensity of bush fires, and reduce the potential for spot fire development. To aid containment of wildfires to existing management boudnaries.	To improve the likelihood and safe use of: Parallel Attack suppression strategies within the zone. and/or Indirect Attack (back burning) in high to very high fire weather conditions within the zone. To reduce the likelihood of: Crown fire development within the zone. and/or Spot fire ignition potential from the zone.	Zone width related to suppression objectives and dependant upon: - Topography - Aspect - Spotting propensity - Location of adjacent fire breaks - Mosaic pattern of treatment Assess Overall Fuel Hazard (OFH) once vegetation communities reach minimum fire thresholds within this plan. Management practices should aim to achieve mosaic fuel reduction patterns so that the majority of the SFAZ has an OFH of less than high	
and anagement one	To meet relevant land management objectives in area where APZs or SFAZs are not appropriate.	As per the land management and fire protection objectives of the responsible land management agency. To reduce the likelihood of spread of fires. To undertake mosaic burning.	As appropriate to achieve land management, e.g. heritage and/or fire protection e.g. broad scale mosaic burning objectives.	
re cclusion one	To exclude bush fires.	N/A	Variable dependant on size of fire sensitive area requiring protection.	

The Cudgegong BFMC makes every effort to ensure the quality of the information available on this map. Before relying on the information on this map, users should carefully evaluate its accuracy, completeness and relevance for their purposes, and should obtain any appropriate professional advice relevant to their particular

The Cudgegong BFMC can not guarantee and assumes no legal liability or responsibility for the accuracy, currency or completeness of the information. Copyright: Cudgegong BFMC 2020.

Authorized by Date created: Tuesday, 1 September 2020 BFRR version 2.1.28.0

... of Cudgegong BFMC.



3	Maiala Road Rural Development	Human	Residential	Extreme	1B	(1)
4	Pine Close Rural Development	Human	Residential	Extreme	1B	T3;2;20;21
5	Cypress Drive Rural Development	Human	Residential	Extreme	1B	T2;3;20;27
NA	Electricity Infrastructure (Transmission	Economic	Infrastructure	Very High	2A	T28
NA	Vineyards	Economic	Agricultural	Very High	2A	T2;48
14	Wonga Roo Road Rural Development	Human	Residential	Very High	2A	T2;6
15	Springwood Park Rural Development	Human	Residential	Very High	2A	(2)
25	Cooks Gap Community Hall	Cultural	Other	Very High	2A	T33
26	Bungaba - Community Hall	Cultural	Other	Very High	2A	T33
29	Uralba - Frog Rock Rural Development	Human	Residential	Very High	2A	T2
37	Gulgong North Rural Development	Human	Residential	Very High	2C	T2;49
NA	General Farming Land	Economic	Agricultural	High	3A	T2
NA	Telstra Exchanges	Economic	Infrastructure	High	3A	T43
44	Suzzane Road Rural Development	Human	Residential	High	3A	T2;19
46	Governor Road Rural Development	Human	Residential	High	3A	T15;2
50	Goolma village	Human	Residential	High	3A	T2;38
52	Eurunderee provisional school	Cultural	Other	High	3A	T43
54	Carramar Rural Development	Human	Residential	High	3A	T2
56	Goolma Public School	Human	Special Fire	High	3A	T65;43;38
62	Ridge, Winchester & Wyaldra Rural	Human	Residential	High	3A	T2;69
63	Yarrawonga Rural Development	Human	Residential	High	3A	(3)
67	Goolma Tennis Courts (NSP)	Human	Other	High	3A	T63
74	Gulgong Sewage Treatment Plant	Economic	Infrastructure	High	3A	T56
75	Gulgong Water Treatment Plant	Economic	Infrastructure	High	3A	T56
86	Beryl Solar Farm	Economic	Infrastructure	High	3A	T66
90	St Fillans - Lowes Peak Rural	Human	Residential	High	3A	T2
NA	Electricity Substations	Economic	Infrastructure	Medium	4	T43
	Montaza Rural Properties	Human	Residential	Low	NA	T44
120			1		I	I
120 121	Gulgong Urban Interface	Human	Residential	Low	NA	T39;78
	<u>'</u>	Human Economic	Residential Infrastructure	Low	NA NA	T39;78



Inset map 1. Cooks Gap

T	reatm	ents			
IC)	Treatment strat	egy	Action	Agencies (Support)
T	63	Hazard Reduct	ion	Maintain fuels in accordance with guidelines	LGA (RFS)
T	65	Property Planni	ing	Emergency Management & Evacuation Plans	Private (RFS)
Te	66	Property Planni	ing	Develop & implement Bush Fire Preparedness	Private
T	67	Hazard Reduct	ion	Inspect & maintain APZ	RFS
T	69	Hazard Reduct	ion	Inspect & maintain SFAZ lineal break	LGA (RFS)
T	71	Hazard Reduct	ion	Inspect & maintain SFAZ lineal breaks	LGA (RFS)
T	78	Hazard Reduct	ion	Inspect & maintain SFAZ lineal breaks	LGA (RFS)
					-

Cudgegong BFMC Bush Fire Risk Management Plan 2020

NorthWest - Map Display Area

Map 4 of 4

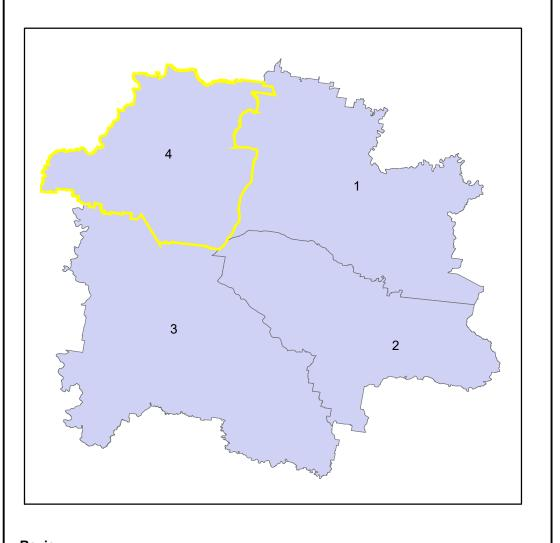
This Bush Fire Risk Management Plan (BFRMP) has been prepared by the Cudgegong Bush Fire Management Committee (BFMC) pursuant to section 52 of the Rural Fires Act 1997.

The **aim** of this BFRMP is to reduce the adverse impact of bush fires on life, property and the environment.

The **objectives** of this BFRMP are to:
- reduce the number of human-induced bush fire ignitions that cause damage to life, property or the environment; - manage fuel to reduce the spread and intensity of bush fires while minimising environmental/ecological impacts; reduce the community's vulnerability to bush fires by improving its preparedness;

effectively contain fires with a potential to cause damage to life, property and the

This map forms part of the BFRMP for the Cudgegong BFMC, covering the local government area(s) of Mid-Western Regional. It should be viewed in conjunction with the accompanying BFRMP document which provides further details on the BFMC area, the assets assessed and the risk assessment process used.



Under the Rural Fires Act 1997 this plan must be reviewed and updated within each successive five year period following the constitution of the BFMC. The Cudgegong BFMC will also review this plan as necessary. This may be triggered by a range of circumstances, including but not limited to:
- changes to the BFMC area, organisational reponsibilities or legislation;
- changes to the bush fire risk in the area; or following a major fire event.

This BFRMP identifies the assets that are considered by the Cudgegong BFMC and community to be at risk from bush fires, assesses the bush fire risk to each asset and assigns treatments designed to mitigate the risk. Assets in the BFMC area identified as requiring treatments are listed in the assets table. Other assets within the BFMC area that were assessed as not requiring treatments within the life of this plan are listed in the appendix to the BFRMP document. The Map Ref number "NA" denotes non-spatial

Specific treatments assigned to assets in the Cudgegong area are listed in the treatments table and linked to the assets which they are designed to protect. Standard BFMC wide treatments (i.e. not linked to a specific asset) which occur on an ongoing basis within the BFMC area are: - reviewing the bush fire prone land map;

- ensuring developments in the bush fire prone land comply with Planning for Bush - using the Local Environment Plan/s (LEPs) to control development in areas with a bush fire risk;

varying the standard bush fire danger period as required;
requiring permits during bush fire danger periods

- prosecution of arsonists/offenders - investigation of bush fire cause;

- normal fire suppression activities; - assessing and managing compliance with strategic fire-fighting resource allocation management systems; - preparation of a S52 Operations Coordination Plan;

Note on LMZ: All areas not specifically mapped as an APZ, SFAZ or FEZ are considered as LMZ for this risk management plan. For areas identified by an LMZ polygon on the map, please refer to the BFRMP document for the specific land management objectives.

one	Purpose	Suppression	Zone	
sset otection one	To protect human life, property and highly valued public assets and values.	To enable the safe use of Direct Attack supression strategies within the zone. To minimise bush fire impacts on undefended assets.	As per RFS document Standards for Asset Protection Zones.	
rategic re dvantage one	To provide strategic areas of fire protection advantage which will reduce the speed and intensity of bush fires, and reduce the potential for spot fire development. To aid containment of wildfires to existing management boudnaries.	To improve the likelihood and safe use of: Parallel Attack suppression strategies within the zone. and/or Indirect Attack (back burning) in high to very high fire weather conditions within the zone. To reduce the likelihood of: Crown fire development within the zone. and/or Spot fire ignition potential from the zone.	Zone width related to suppression objectives and dependant upon: - Topography - Aspect - Spotting propensity - Location of adjacent fire breaks - Mosaic pattern of treatment Assess Overall Fuel Hazard (OFH) once vegetation communities reach minimum fire thresholds within this plan. Management practices should aim to achieve mosaic fuel reduction patterns so that the majority of the SFAZ has an OFH of less than high	
and anagement one	To meet relevant land management objectives in area where APZs or SFAZs are not appropriate.	As per the land management and fire protection objectives of the responsible land management agency. To reduce the likelihood of spread of fires. To undertake mosaic burning.	As appropriate to achieve land management, e.g. heritage and/or fire protection e.g. broad scale mosaic burning objectives.	
re cclusion one	To exclude bush fires.	N/A	Variable dependant on size of fire sensitive area requiring protection.	

The Cudgegong BFMC makes every effort to ensure the quality of the information available on this map. Before relying on the information on this map, users should carefully evaluate its accuracy, completeness and relevance for their purposes, and should obtain any appropriate professional advice relevant to their particular

The Cudgegong BFMC can not guarantee and assumes no legal liability or responsibility for the accuracy, currency or completeness of the information. Copyright: Cudgegong BFMC 2020.

Date created: Tuesday, 1 September 2020 BFRR version 2.1.28.0

Authorized by of Cudgegong BFMC.

*Note – Some base data layers may not be displayed on map

Special Fire Protection

Commercial

Economic - Mines

Bush Fire Management Zones

Major Roads Sealed

Secondary Road Sealed

Local Road Sealed

Heavy Rail

⊷ Light Rail

Local Road Unsealed

Local Road Unspecified

4WD Track Unspecified

----- Secondary Road Unsealed

Base Data Layers

Agricultural

Infrastructure

Recreational

Treatment strategy

Hazard Reduction

Hazard Reduction

Hazard Reduction

Hazard Reduction

Hazard Reduction

Preparedness

Hazard Reduction

Preparedness

Ignition Management

Hazard Reduction

T39 Community Education

T49 Hazard Reduction

T56 Hazard Reduction

T58 Hazard Reduction

T20 Hazard Reduction

T30 Hazard Reduction

Environmental -Locally Important

Cultural -Aboriginal Heritage

Vulnerable (Species)

Cultural -Other

HS Cultural -Non Indigenous

Land Management Zone (LMZ)

Strategic Fire Advantage Zone (SFAZ)

Drainage Perennial

---- Hydro-Line Non Perennial

Map Display Area

Crown Land

Local Government Area

----- Contour (100m)

———— Contour (10m)

Drainage Non Perennial

Hydro-Line Perennial

Community Education

Agencies (Support)

LGA (RFS)

FCNSW (RFS)

FCNSW

CL (RFS)

LGA (RFS)

CL (RFS)

FRNSW (RFS)

Undertake Community Engagement Activity

Inspect & maintain SFAZ lineal break - Maiala

Inspect & maintain lineal SFAZs Maiala Rd

Undertake mechanical works in APZs as

Maintain SFAZ along Gulgong-Ulan railway

Maintain SFAZ on sthn edge of Cope Forest

Inspect & maintain SFAZ lineal break

Inspect & maintain SFAZ lineal break

Inspect & Maintain SFAZ - Crown Land

Inspect & maintain SFAZ lineal breaks

Inspect & maintain SFAZ lineal breaks

Undertake Community Engagement Activity

Prepare & implement Ignition Management Plan LGA (RFS)

Maintain SFAZ on borders of Cope Forest Cpt FCNSW

Inspect and maintain SFAZ lineal break.

Inspect SFAZ & maintain as required

Maintain Fire Trails

Inspect & maintain LMZ

Inspect & Maintain APZ

Inspect and Maintain APZ

Inspect & maintain APZ

Undertake burn in LMZ

Inspect and maintain APZ

Inspect & maintain LMZ