# **Eurobodalla Bush Fire Management Committee**

2019

**Bush Fire Risk Management Plan** 

## **Table of Contents**

Chapter	1. Introduction	?
1.1	Background	7
1.2	Aim and Objectives	7
1.3	Description of the Eurobodalla BFMC Area	8
1.3.1	Location and land tenure	8
1.3.2	Climate and bush fire season	8
1.3.3	Population and demographic information	Ģ
1.3.4	History of bush fire frequency and ignition cause	g
Chapter	2. Identifying and Assessing the Bush Fire Risk	11
2.1	Process	11
2.2	Communication and Consultation	11
2.3	Identifying the Bush Fire Risk	11
2.3.1	Assets	12
2.3.2	Assessing the bush fire risk - Consequence	13
2.3.3	Assessing the bush fire risk - Likelihood	14
2.3.4	Identifying the level of risk	14
2.3.5	Evaluating the bush fire risk	14
2.3.6	Prioritising Treatments	14
2.3.7	Risk Acceptability	14
Chapter	3. Treating the Risk	10
3.1	Bush Fire Management Zones	10
3.2	BFMC Wide Treatments	17
3.3	Asset Specific Treatments	19
3.4	Fire Thresholds	20
3.5	Annual Works Programs	21
3.6	Implementation	21
Chapter 4	4 Performance Monitoring and Reviewing	22
4.1	Review	22
4.2	Monitoring	22
4.3	Reporting	22
4.4	Performance Measurements	22
Appendix	c 1 Community Participation Strategy	23
Appendix	c 2 Asset Register	24
Appendix	c 3 Treatment Register	22
Appendix	k 4 Map Display Areas	32

### **List of Tables**

Table 1.1 Land tenure	8
Table 3.1 Bush Fire Management Zones: Purpose, objectives and characteristics	16
Table 3.2 Asset specific treatments used in the (insert name here) BFMC area	19
Table 3.3 Fire Thresholds for Vegetation Categories	20
<u>List of Figures</u>	
Figure 2.1 Overview of the risk assessment process	11

#### **Authorisation**

In accordance with Part 3 Division 4 of the Rural Fires Act 1997, this Plan has been prepared by the Eurobodalla Bush Fire Management Committee and has been endorsed at the BFMC meeting on 7<sup>th</sup> March 2019 for submission to the Bush Fire Coordinating Committee.

#### Recommended

Trevor Fletcher

Chairperson

Eurobodalla Bush Fire Management Committee

ApprovedS/18 S3/MM/77ERO

On behalf of the NSW Bush Fire Coordinating Committee

## **Amendment List**

Amendment		Entered					
Number	Date	Signature	Date				

## **Glossary**

**Assets:** anything valued by the community which includes houses, crops, heritage buildings and places, infrastructure, the environment, businesses, and forests, that may be at risk from bush fire.

Bush Fire: a general term used to describe fire in vegetation, includes grass fire.

**Bush Fire Hazard:** the potential severity of a bush fire, which is determined by fuel load, fuel arrangement and topography under a given climatic condition.

**Bush Fire Risk:** the chance of a bush fire igniting, spreading and causing damage to the community or the assets they value.

**Bush Fire Risk Management:** a systematic process that provides a range of treatments which contribute to the well-being of communities and the environment, which suffer the adverse effects of wildfire/bush fire.

**Bush Fire Threat:** potential bush fire exposure of an asset due to the proximity and type of a hazard and the slope on which the hazard is situated.

**Consequence:** outcome or impact of a bush fire event.

**Fire-fighting Authorities:** the NSW Rural Fire Service, NSW Fire Brigades, the National Parks and Wildlife Service and Forests NSW.

**Likelihood:** the chance of a bush fire igniting and spreading.

**Major Bush Fire:** A bush fire which requires the attendance of multiple brigades, or causes damage to property or injury to one or more persons.

**Display area:** geographic area determined by the Bush Fire Management Committee which is used to provide a suitable area and scale for community participation and mapping display purposes.

**Recovery costs:** the capacity of an asset to recover from the impacts of a bush fire.

**Risk Acceptance:** an informed decision to accept the consequences and the likelihood of a particular risk.

**Risk Analysis:** a systematic process to understand the nature of and to deduce the level of risk.

**Risk Assessment:** the overall process of risk identification, risk analysis and risk evaluation.

**Risk Identification:** the process of determining what, where, when, why, and how something could happen.

**Risk Treatment:** the process of selection and implementation of measures to modify risk.

**Vulnerability:** the susceptibility of an asset to the impacts of bush fire.

## **Chapter 1. Introduction**

### 1.1 Background

Under the *Rural Fires Act 1997* the Bush Fire Coordinating Committee (BFCC) must constitute a Bush Fire Management Committee (BFMC) for each area in the State, which is subject to the risk of bush fires. Each BFMC is required to prepare and submit to the BFCC a draft Bush Fire Risk Management Plan (BFRMP).

A BFRMP is a strategic document that identifies community assets at risk and sets out a fiveyear program of coordinated multi-agency treatments to reduce the risk of bush fire to the assets. Treatments may include such things as hazard reduction burning, grazing, community education, fire trail maintenance and establishing community fireguard groups.

Annual programs to implement the treatments identified in this plan will be undertaken by the relevant land managers and fire-fighting authorities.

In exercising its functions under the *Rural Fires Act 1997*, including the preparation of a draft bush fire risk management plan, the Eurobodalla BFMC is required to have regard to the principles of ecologically sustainable development (ESD).

This document and the accompanying maps together form the BFRMP for the Eurobodalla BFMC area.

This BFRMP has been prepared by the Eurobodalla BFMC and covers both public and private lands. This BFRMP must be reviewed and updated within each successive five-year period from the constitution of the BFMC.

The BFCC recognises that climate change has the potential to increase bush fire risk. The risk assessment process applied in this BFRMP is based on current climatic conditions. The BFCC will monitor information on climate change and will modify the process when necessary.

## 1.2 Aim and Objectives

The **aim** of this BFRMP is to minimise the risk of adverse impact of bush fires on life, property and the environment.

The **objectives** of this BFRMP are to:

- reduce the number of human-induced bush fire ignitions that cause damage to life, property and the environment;
- manage fuel to reduce the rate of spread and intensity of bush fires, while minimising environmental/ecological impacts;
- reduce the community's vulnerability to bush fires by improving its preparedness; and
- effectively contain fires with a potential to cause damage to life, property and the environment.

#### 1.3 Description of the Eurobodalla BFMC Area

#### 1.3.1 Location and land tenure

The Eurobodalla BFMC area is located on the South East coast of New South Wales and includes the Local Government Area of Eurobodalla. The Eurobodalla Shire is 280km from Sydney, 760km from Melbourne and 150km from Canberra. It is approximately 110km in length and 50km in width.

Most of the area consists of uninhabited mountains and hills which fall from the rim of the plateau of the Southern Tablelands at about 1000 - 1100m above sea level to a narrow coastal lowland where settlement and economic activity are concentrated.

The area covered by the Eurobodalla BFMC is 342,173 hectares and includes the land tenures outlined in Table 1.1.

Land Manager	% of BFMC area
National Parks & Wildlife Service	41.07
Forests NSW	30.9
Local Government	0.98
Crown Land	5.26
All other	21.79

**Table 1.1 Land Tenure** 

#### 1.3.2 Climate and bush fire season

The typical climate in the Eurobodalla BFMC area is temperate and rainfall is not predominantly seasonal. The fire season generally commences on 1 September and continues until 31 March. Dry winter and spring seasons are not infrequent on the Far South Coast bringing an early start to the fire season. This can be followed by rain in February/March which tends to bring an end to the worst of the bushfire danger. Spring rains can also be followed by rapid drying of pastures and bush, in the summer months. On occasion the Shire is subject to very high temperatures and low humidity. Such conditions can last for days in succession. During the bushfire danger period we can expect numerous dry lightning storms with minimal rainfall. Very strong and dry hot winds are often experienced in the Shire. Winds of concern are from the north west and west. Southerly changes following hot westerly winds have also been a problem. Coastal areas are also subject to the influence of a north east sea breeze but this is usually associated with higher humidity.

Prolonged drought conditions are another climatic factor affecting the Shire. The central and northern areas of the Shire can be much drier than the Southern areas at times. The terrain extends from the coast to the mountainous escarpment with elevations over 1100m resulting in a variety of weather conditions across the landscape that can be difficult to forecast. All the coastal towns abut onto the coastal range.

The onset of low rainfall may be predicted from analysis of the trends of the Southern Oscillation Index and bush fire behaviour can correlate to a degree with these times particularly in the escarpment areas.

Extreme fire seasons are determined largely by the incidence of strong, hot, westerly wind blowing from the centre of the continent during drought conditions.

The combination of weather conditions with topography, access, forest type and fuel loads make the South Coast, particularly susceptible to severe bush fire seasons. Most of the Eurobodalla Shire has been burnt by high intensity bush fires.

### 1.3.3 Population and demographic information

The population of the Eurobodalla BFMC area is approximately 38,083 people (2017 census figures). The major population centres are Moruya, Batemans Bay, Narooma/Dalmeny and Tuross.

The area experiences a major tourist influx during the fire danger period. This influx is mostly concentrated in coastal towns and involves recreation in forested areas with increased fire risks. The unfamiliar territory and lack of fire knowledge amongst this holiday population potentially impacts on the ability of the community to prepare themselves for bush fire. Seventy-two percent of the Shire area is vested in the management of Forests NSW and the National Parks & Wildlife Service. Coastal towns are expanding faster than hinterland counterparts and expand either along the coast, by increased density or into surrounding rural or bushland areas. Where inland development has occurred it is usually rural residential, with forested areas adjacent. The population increase and demographic change can result in a less fire aware community.

#### 1.3.4 History of bush fire frequency and ignition cause

Historically, the Eurobodalla BFMC area has on average 60 bushfires a year of which three to four can be considered significant. Major fires in extreme conditions are rare but can be devastating.

The most significant and devastating fires in the region occurred during the summer of 2019-20. From late November the Currowan Fire in the Shoalhaven Local Government Area pushed relentlessly southwards and the southern component of this fire became known as the Clyde Mt fire as it became established in the northern end of the Eurobodalla LGA. New fires that started in the western areas of the LGA were not able to be contained prior to extreme weather events which resulted in the rapid escalation of fire behaviour and spread. The fires of the 2019-20 fire season consumed over 200,00ha of mainly forested land and destroyed more than 500 homes. There has been already been much written about these fires and several research projects have commenced. The findings of this research will inform fire management in the future.

During the previous 50 years, at least 11 devastating fires have occurred in the area. The fires of 1939 and 1952 are generally regarded as having been the most widespread, but those of 1927-28, 1953 and 1968, did major damage over more localised areas. More recently major fires in 1994 burnt in urban interface areas around Batemans Bay and North Moruya. In 2002 fires burnt a large portion of the more remote areas of the Eurobodalla around the Deua River. Most of the severe outbreaks have occurred when fires, which had been burning steadily for a long time, spread rapidly with the advent of conditions of high fire danger. In general, this has occurred when the spring dry, failed to break, as happened in 1968, or when a wet spring has been followed by a dry summer, as happened in 1939 and 1952. The most

common direction of fire travel is from the west towards the coast, posing a serious threat to coastal settlements and more remote areas.

The coastal lowlands house most of the population and smaller high intensity fires in this area can pose a greater threat than much larger fires in the more remote areas to the west.

Preventing the ignition of bush fires by human activities, particularly on days when severe weather conditions prevail, is an important strategy for managing bush fires. To put effective ignition management programs in place, it is important to understand the patterns and major sources of ignition in the area.

The major ignition sources within the Eurobodalla Shire Fire District are:

#### Negligence/Accidental

New residents and non-fire aware visitors do not understand fire behaviour especially around new developments. Erratic weather patterns early in the fire season can compound this problem.

#### Legal Burns – late Winter/Spring

Frosted dry grass and warm breezy weather producing fire behaviour more lively than expected, result in fire escapes throughout the rural areas of the Shire at the end of the Hazard Reduction season.

#### Arson

Arson is an increasing problem, particularly around coastal towns.

#### Lightning

Lightning can be a major problem especially during drought conditions with summer heat and dry storms. Dry hollow trees can catch alight and smoulder for indefinite periods.

#### Power Lines

Windy Weather periodically causes clashing of power lines or power poles to be brought down by falling trees, resulting in a fire.

## Chapter 2. Identifying and Assessing the Bush Fire Risk

#### 2.1 Process

The Australia/New Zealand Standard *AS/NZS 4360: 2004 Risk Management* was used as the basis for the risk assessment process. See Figure 2.1 for the steps involved. For a detailed description of the process undertaken see the Bush Fire Risk Management Planning Guidelines for Bush Fire Management Committees on the RFS website: <a href="www.rfs.nsw.gov.au">www.rfs.nsw.gov.au</a>.

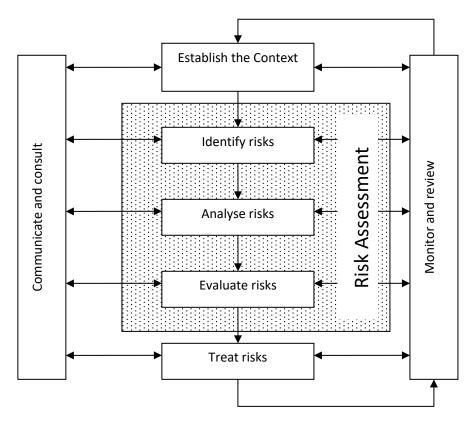


Figure 2.1 Overview of the risk assessment process

#### 2.2 Communication and Consultation

Community participation is an integral part of risk management. The Community Participation Strategy involved developing and implementing a process to address the needs, issues and concerns of stakeholders within the BFMC area in regards to the BFRMP. See Appendix 1 for the Community Participation Strategy used by the Eurobodalla BFMC in preparing this BFRMP.

## 2.3 Identifying the Bush Fire Risk

Identifying the level of bush fire risk firstly involved identifying important community assets considered to be at risk from bush fire in the Eurobodalla BFMC area, and then assessing the likelihood and consequence ratings.

#### **2.3.1** Assets

BFMC members and the community, including RFS volunteers, identified assets within the Eurobodalla BFMC that they believed were at risk of bush fire.

The assets were divided into four asset types:

#### **Human settlement**

- Residential areas including urban bushland interface areas and rural properties;
- Special Fire Protection areas including schools, hospitals, nursing homes, and tourist facilities; and
- Other human settlement areas including commercial and industrial areas where distinct from major towns.

#### **Economic**

- Agricultural; e.g. major silos, regional saleyards, cropping/grazing land;
- Commercial/industrial e.g. major industries, waste treatment plants, sawmills;
- Infrastructure e.g. large power lines, gas and oil pipelines, railway lines, electricity substations, communication facilities;
- Tourist and recreational e.g. tourist sites and facilities, resorts, retreats;
- Mines;
- Commercial forests e.g. pine plantations, eucalypt plantations and commercial native forests; and
- Drinking water catchments.

#### **Environmental**

- Threatened species, populations and ecological communities and Ramsar wetlands; and
- Locally important species and ecological communities, such as species and ecological communities especially sensitive to fire.

#### Cultural

 Aboriginal significance – Aboriginal places and items of significance exist throughout the Shire including along the edges of lakes and water-courses where food utilisation was likely and along ridgelines which formed movement pathways. The area is likely to have been settled and tracked by Aboriginal people for thousands of years. An AHIMS (DECC data base) search for site records was undertaken for the general area and numerous sites that could be impacted by bush fire were identified, including scarred trees, artefact scatters and places of burial.

Potential areas of Aboriginal significance include:

- Areas within 40m of a stream, lake or lagoon.
- Landscape features such as sandstone outcrops, rock shelters and overhangs, old growth trees and sand bodies/dune systems,
- Any area not disturbed by urban development,

Other areas of importance to Aboriginal people such as art sites, story places, movement pathways, places of burial, spiritual significant areas are just a few of the sites Aboriginal people are interested in preserving.

These sites were addressed where identified as important in relation to fire, however, no comprehensive detailed survey has been done. It is also considered that the risk of hazard reduction activities may outweigh the protection provided against wildfire in most cases. Local consultation is important when managing hazard reduction in the Eurobodalla.

- Non-indigenous heritage places and items arising from the early occupation of NSW by European or other non-indigenous settlers; and
- Other cultural assets community halls, clubs and recreational facilities.

See Appendix 2 for the full list of assets identified in the Eurobodalla BFMC area. See maps 1-5 for the location of assets to be treated under this BFRMP.

#### 2.3.2 Assessing the bush fire risk - Consequence

Once the assets were identified, the consequence of a bush fire impacting on these assets was assessed.

See Appendix 2 for the consequence ratings assigned to each asset identified in the Eurobodalla BFMC area.

The different asset types had different assessment processes used to determine the consequence. These processes are identified below.

#### **Human settlement**

A potential fire behaviour model using vegetation type, slope and separation distance was used to produce a threat rating for human settlement assets. The vulnerability of the asset to a bush fire was also assessed and a rating assigned. These ratings were then used to assess the consequence of a bush fire impacting upon a human settlement asset.

Special Fire Protection (SFP) assets were considered inherently more vulnerable to bush fire due to mobility capacity, knowledge or other issues relating to their inhabitants, (e.g. the elderly, infirm, children or tourists) and therefore stricter requirements for vulnerability assessment and rating were applied.

#### **Economic**

The level of economic impact e.g. local, regional or state, as well as the economic recovery costs (how long and complicated a financial recovery will be) of the asset were identified. These ratings were used to assess the consequence of a bush fire impacting upon an economic asset.

#### **Environmental**

Environmental assets with known minimum fire threshold were assessed to determine if they were at risk of a bush fire within the five year life of the BFRMP using fire history and fire threshold data. Those environmental assets which were within or above the fire threshold were not assessed in the BFRMP, as the negative impact of a fire within the five year period was determined as being low and may even be of benefit to the asset and surrounding habitat.

The vulnerability of an environmental asset was determined by its conservation status and its geographic extent (distribution across the landscape). Vulnerability and potential impact of bush fire were used to assess the consequence of a bush fire impacting upon an environmental asset.

#### **Cultural**

For non-indigenous historical, Aboriginal and other cultural assets a potential fire behaviour model using fuel load, slope and proximity was used to produce a threat rating. The physical vulnerability of the asset to a bush fire was also assessed. These ratings were then used to assess the consequence of a bush fire impacting upon a cultural asset.

#### 2.3.3 Assessing the bush fire risk - Likelihood

For all asset types the likelihood of a bush fire occurring was assessed. This involves considering fire history, including ignition cause and patterns, known fire paths, access, containment potential and potential fire run (size of the vegetated area). See Appendix 2 for the likelihood ratings assigned to each asset identified in the Eurobodalla BFMC area.

### 2.3.4 Identifying the level of risk

The consequence and likelihood ratings were then used to identify the level of risk. See Appendix 2 for the risk ratings assigned to each asset identified in the Eurobodalla BFMC area.

#### 2.3.5 Evaluating the bush fire risk

Once the risk ratings for each asset were identified, they were evaluated to:

- confirm that risk levels identified in the risk analysis process are appropriate and reflect the relative seriousness of the bush fire risk;
- identify which assets require treatments; and
- identify treatment priorities.

#### 2.3.6 Prioritising Treatments

No organisation has limitless resources to deal with adverse risk. It is therefore necessary to define priorities. The bush fire risk ratings determined were used to prioritise the risk treatments, i.e. areas of extreme risk were considered first for treatment, then very high, then high then medium then low.

#### 2.3.7 Risk Acceptability

Risks below a certain level were assessed as not requiring treatment within the life of this plan. This is due to a combination of risk priority and capacity to undertake the works. Within the Eurobodalla BFMC area the level of acceptability is medium. Areas of medium and low risk assets are likely to be managed by routine and legislated procedures and so do not require a specific application of resources. Where possible and practicable the BFMC will also develop strategies to mitigate ephemeral risks as they arise.

Cultural and environmental assets are often more difficult to treat at a strategic level due to challenges with the identification of asset locations and the risks associated with implementing mitigation strategies. In this instance only those environmental assets with a risk rating of very high or above have been assigned specific treatments. The BFMC will

periodically review protocols around the protection of these assets to ensure the best use of available knowledge.

## **Chapter 3. Treating the Risk**

### 3.1 Bush Fire Management Zones

Bush Fire Management Zones were identified within the Eurobodalla BFMC area and mapped (see maps 1-7). These zones identify the fire management intent for a specific area. See Table 3.1 for descriptions of the zones and their purposes. The four categories of Bush Fire Management Zones are:

- Asset Protection Zone (APZ);
- Strategic Fire Advantage Zone (SFAZ);
- Land Management Zone (LMZ); and
- Fire Exclusion Zone (FEZ).

Zone	Purpose	Suppression Objective(s)	Zone characteristics
Asset Protection Zone	To protect human life, property and highly valued public assets and values.	To enable the safe use of <b>Direct Attack</b> suppression strategies within the zone.  To minimise bush fire impacts on undefended assets.	As per RFS document Standards for Asset Protection Zones.
Strategic Fire Advantage Zone	To provide strategic areas of fire protection advantage which will reduce the speed and intensity of bush fires, and reduce the potential for spot fire development;  To aid containment of wildfires to existing management boundaries.	To improve the likelihood and safe use of:  Parallel Attack suppression strategies within the zone.  and/or  Indirect Attack (back burning) in high to very high fire weather conditions within the zone.  To reduce the likelihood of:  Crown fire development within the zone.  and/or  Spot fire ignition potential from the zone.	Zone width related to suppression objectives and dependent upon:  Topography Aspect Spotting propensity Location of adjacent firebreaks Mosaic pattern of treatment Assess Overall Fuel Hazard (OFH) once vegetation communities reach minimum fire thresholds within this plan.  Management practices should aim to achieve mosaic fuel reduction patterns so that the majority of the SFAZ has an OFH of less than high.
Land Management Zone	To meet relevant land management objectives in areas where APZs or SFAZs are not appropriate.	As per the land management and fire protection objectives of the responsible land management agency.  To reduce the likelihood of spread of fires.  To undertake mosaic burning.	As appropriate to achieve land management e.g. heritage and/or fire protection e.g. broad scale mosaic burning objectives.
Fire Exclusion Zone	To exclude bush fires.	N/A	Variable dependant on size of fire sensitive area requiring protection.

Table 3.1 Bush Fire Management Zones: Purpose, objectives and characteristics

NB: OFH refers the Overall Fuel Hazard Guide as described in the document published by (Dept. of Sustainability and Environment 3<sup>rd</sup> ed. 1999 & NPWS version); State-wide procedures for assessment of fuel hazard will be developed in conjunction with the BFCC.

**Note:** All areas that are not mapped, or described, as APZs or SFAZs are considered to be LMZs.

The scope of this plan does not allow for the detailed mapping of all prescribed APZs. For developments initiated after the introduction of *Planning for Bush Fire Protection* (PBP) details of any prescribed APZ should be found in the relevant approval documents.

Developments prior to the introduction of PBP will have APZ distances as prescribed in *Bush Fire Protection for Existing Development (2016)*.

Mapped APZs on public land are indicative and not intended to show the scope or extent of works. These APZs are valid for the life of the plan and should not necessarily be taken into account for development control purposes.

For the purpose of the Bush Fire Environmental Assessment Code:

- 1. Plantations that are approved under the *Plantations & Reafforestation Act 1999* after closure of the public exhibition period for this BFRMP are considered to be identified in this BFRMP; and
- Retained vegetation within the aforementioned plantations is considered to be a Strategic Fire Advantage Zone identified in the text of this BFRMP as long as it meets the suppression objectives for SFAZs included in the BFRMP, and is not mapped or otherwise described as a Fire Exclusion Zone in the BFRMP.

#### 3.2 BFMC Wide Treatments

BFMC wide treatments are activities which reduce the overall bush fire risk within the BFMC area and are undertaken on an ongoing basis as part of normal business. These treatments are not linked to specific assets in the BFRMP, rather they are applied across all or part of the BFMC area as designated by legislation or agency policy. BFMC wide treatments include the following:

Reviewing the bush fire prone land map

These maps identify bush fire prone land and are used to trigger whether a development application is assessed using *Planning for Bush Fire Protection*<sup>1</sup>.

• Ensuring developments in bush fire prone land comply with *Planning for Bush Fire Protection*<sup>1</sup>.

This assessment process requires new applications for development to include bush fire protection measures.

 Using the Local Environment Plan/s (LEPs) to control developments in areas with a bush fire risk

<sup>&</sup>lt;sup>1</sup> NSW Rural Fire Service 2006 *Planning for Bush Fire Protection: A guide for councils, planners, fire authorities and developers.* 

LEPs can be used to exclude development in extreme bush fire risk areas or where bush fire protection measures cannot be incorporated.

#### Varying the standard bush fire danger period as required

In years where the weather is particularly adverse the bush fire danger period may be brought in early or extended. This is assessed every year by the BFMC.

#### Requiring permits during the bush fire danger period

In the bush fire danger period a fire safety permit is required to light a fire in the open. Permits specify conditions such as fire-fighting equipment that must be on site, or restrict burns based on weather conditions.

#### Prosecution of offenders in relation to deliberate ignitions

Under the *Rural Fires Act 1997* persons may be prosecuted for breaching the conditions on a fire permit, lighting a fire during a Total Fire Ban, allowing fire to escape their property, or other breaches of the Act.

The member agencies of the BFMC will co-operate with the NSW Police in relation to the prosecution of arsonists under the Crimes Act 1900.

#### Investigation of bush fire cause

All bush fires which do not have a known cause are investigated to identify how they started.

#### Normal fire suppression activities

Responding to bush fire is a normal business activity for the fire-fighting authorities.

### Assessing and managing compliance with strategic fire-fighting resource allocation provisions

Strategic fire-fighting resource allocation provisions is the process used to identify the number of stations, brigades and appliances required in an area, and considers members, training, assets and hazards.

#### Preparation of a S52 Operations Coordination Plan

The Operations Coordination Plan is prepared biannually and sets out how coordinated fire-fighting will occur. It includes specific operational restrictions on fire-fighting techniques in certain areas, where fires will be managed from, and how agencies involved can communicate during operations.

#### Fire Management Plans or Plans of Management

Some land management agencies have developed fire management plans or plans of management with specific fire or fuel management strategies, for example a Forests NSW Regional Fuel Management Risk Plan, a NPWS Fire Management Strategy. These publicly exhibited plans form the basis for operational fire planning on public parks, reserves and forests.

#### Bush Fire Hazard Complaints

If someone is concerned about possible bush fire hazards on a neighbouring property or any other land, then this can be reported to the RFS Commissioner or their local RFS Fire Control Centre. The complaint will be investigated and may result in a notice being issued to the landowner or manager to reduce the hazard.

### 3.3 Asset Specific Treatments

There are five broad strategy groups available to treat the bush fire risk to assets identified in the BFRMP.

The types of asset specific treatments in each strategy group used in the Eurobodalla BFMC area are listed below. A full list of the treatment strategies in the Eurobodalla BFMC area are in Appendix 3.

Strategy	Examples of treatments used in the Eurobodalla BFMC area
Ignition Management	Operate fire towers on days with elevated fire risk. Enforce Agency policy re campfires on public land. Consider access restrictions where appropriate. Suspend fire generating activities on days of very high to extreme fire danger. Local fire permit arrangements.
Hazard Reduction	Maintain APZ around assets.  Monitor and maintain SFAZ to prescribed standards.
Community Education	Targeted community engagement to support property preparation and Survival Planning. Provide information on campfires and associated restrictions.
Property Planning	Facilitate workshops to assist landholders to plan and prepare their properties.
Preparedness	Ensure effective Emergency Management Guidelines are in place.  Maintain Fire trails and fire access to standards.  Develop Emergency Management Plan for campgrounds.  Develop and implement Fire Access and Fire Trail (FAFT) plan.

Table 3.2 Asset specific treatments used in the Eurobodalla BFMC area

## 3.4 Fire Thresholds

The vegetation in the Eurobodalla BFMC area was classified into fire threshold categories (Table 3.3).

Vegetation formation	Minimum SFAZ Threshold	Minimum LMZ Threshold	Maximum Threshold	Notes
Rainforest	NA	NA	NA	Fire should be avoided.
Alpine complex	NA	NA	NA	Fire should be avoided.
Wet Sclerophyll forest (shrubby sub formation)	25	30	60	Crown fires should be avoided in the lower end of the interval range.
Wet Sclerophyll forest (grassy sub formation)	10	15	50	Crown fires should be avoided in the lower end of the interval range.
Grassy woodland	5	8	40	Minimum interval of 10 years should apply in the southern Tablelands area. Occasional intervals greater than 15 years may be desirable.
Grassland	2	3	10	Occasional intervals greater than 7 years should be included in coastal areas. There was insufficient data to give a maximum interval; available evidence indicates maximum intervals should be approximately 10 years.
Dry sclerophyll forest (shrub/grass sub formation)	5	8	50	Occasional intervals greater than 25 years may be desirable.
Dry sclerophyll forest (shrub sub formation)	7	10	30	Occasional intervals greater than 25 years may be desirable.
Heathlands	7	10	30	Occasional intervals greater than 20 years may be desirable.
Freshwater wetlands	6	10	35	Occasional intervals greater than 30 years may be desirable.
Forested wetlands	7	10	35	Some intervals greater than 20 years may be desirable.
Saline wetlands	NA	NA	NA	Fire should be avoided.
Semi-arid woodlands (grassy sub formation)	6	9	No max	Not enough data for a maximum fire interval.
Semi-arid woodlands (shrubby sub formation)	10	15	No Max	Not enough data for a maximum fire interval.
Arid shrublands (chenopod sub formation	NA	NA	NA	Fire should be avoided.
Arid shrublands (acacia sub formation)	10	15	No Max	Not enough data for a maximum fire interval.

**Table 3.2 Fire Thresholds for Vegetation Categories** 

### 3.5 Annual Works Programs

The land management agencies and fire-fighting authorities responsible for implementing the treatments identified in this plan will include those treatments in their annual works programs detailing how, when, and where the required activities will be undertaken.

### 3.6 Implementation

When the treatments identified in this BFRMP are implemented there are a number of issues that need to be considered by the responsible agency including environmental assessments and approvals, smoke management and prescribed burn plans.

#### Local permit issuing/hazard reduction burning exclusion periods

In the Eurobodalla BFMC area the issuing of permits is required between September and March each year.

## **Chapter 4** Performance Monitoring and Reviewing

#### 4.1 Review

This BFRMP must be reviewed and updated within each successive five-year period from the constitution of the BFMC. The Eurobodalla BFMC will also review this plan as necessary to account for any changes in context or risk. This may be triggered by a range of circumstances, including but not limited to:

- changes to the BFMC area, organisational responsibilities or legislation;
- changes to the bush fire risk in the area; or
- following a major fire event.

### 4.2 Monitoring

The BFMC is required to monitor progress towards the completion of treatment works listed in the BFRMP, and the timeliness of the works.

### 4.3 Reporting

The BFMC is required to report annually to the BFCC on its progress in implementing the bush fire risk management activities identified in this plan.

#### 4.4 Performance Measurements

State wide performance measurements which are linked to the BFRMP have been identified by the BFCC. All BFMCs must use these to monitor and report on their success in reducing the bush fire risk in their BFMC area.

## **Appendix 1 Community Participation Strategy**

Date	Target Audience	Method of communication	Method of notification	Key messages/purpose	Resources required	Responsibility
17/11/15	All	Public Kiosk –Malua Bay	Paper, ABC radio, Local Brigade, ESC website, social media	BFRMP and works on all land tenure	RFS, FNSW, NPWS, Council & Lands Staff as appropriate	BFMC
18/11/2015	All	Public Kiosk –Bodalla	Paper, ABC radio, Local Brigade, ESC website, social media, Nerrigundah website	BFRMP and works on all land tenure	RFS, FNSW, NPWS, Council & Lands Staff as appropriate	BFMC
19/11/2015	All	Public Kiosk - Dalmeny	Paper, ABC radio, Local Brigade, ESC website, social media	BFRMP and works on all land tenure	RFS, FNSW, NPWS, Council & Lands Staff as appropriate	BFMC
24/11/2015	All	Public Kiosk –Long Beach	Paper, ABC radio, Local Brigade, ESC website, social media	BFRMP and works on all land tenure	RFS, FNSW, NPWS, Council & Lands Staff as appropriate	BFMC
25/11/2015	All	Public Kiosk -Moruya	Paper, ABC radio, Local Brigade, ESC website, social media	BFRMP and works on all land tenure	RFS, FNSW, NPWS, Council & Lands Staff as appropriate	BFMC
26/11/2015	All	Public Kiosk –Deua River	Paper, ABC radio, Local Brigade, ESC website, social media	BFRMP and works on all land tenure	RFS, FNSW, NPWS, Council & Lands Staff as appropriate	BFMC

	I	T	T		1	I=	I	1-	I= I=		
	Asset type	Asset sub type	Asset name	Asset Location	LGA	Display area	Likelihood	Consequence			Treatment number
	Human Settlement	Residential	Guerilla Bay		Eurobodalla	North	Likely	Catastrophic		В	2;5;6;7;3;13
	Human Settlement	Residential	South Durras		Eurobodalla	North	Likely	Catastrophic			8;10;2;3;5;12;13;4;1
	Human Settlement	Special Fire Protection	Dalmeny Pre-School and Long Day Care Centre		Eurobodalla	South	Likely	Catastrophic			2;5;6;7;14
	Human Settlement	Special Fire Protection	South Durras Tourist Park		Eurobodalla	North	Likely	Catastrophic			5;6;12;14;15;16
	Human Settlement	Special Fire Protection	The Bowers		Eurobodalla	East	Likely	Catastrophic			5;7;14;16
	Human Settlement	Residential	Rosedale		Eurobodalla	North	Likely	Catastrophic			13;2;3;5;6;7
	Human Settlement	Residential	Tinpot		Eurobodalla	South West	Likely	Catastrophic		В	11;12;5;7;8;9;13
	Human Settlement	Residential	Lilli Pilli Rd/Denise Dr		Eurobodalla	North	Likely	Catastrophic			2;3;5;6;7;13
	Human Settlement	Residential	Wallaga Lake Community		Eurobodalla	South	Almost certain	Major			5;7;8;9;13
	Human Settlement	Residential	Dalmeny		_	South	Likely	Major	Very High 2		17;18;33;19;20
	Human Settlement	Residential	Moruya Heads/The Anchorage		Eurobodalla	East	Likely	Major	Very High 2		17;18;33;19;20;21;23
12	Human Settlement	Residential	Deua River Valley		Eurobodalla	West	Likely	Major	Very High 2		33;20;21;22;24;25
13	Human Settlement	Residential	Ridge Road/Corunna/Punkella		Eurobodalla	South	Likely	Major	Very High 2	2A	33;20;21;24;25
14	Human Settlement	Residential	Nerrigundah village		Eurobodalla	South West	Likely	Major	Very High 2	2A	17;18;33;19;20;21;24;25;26
15	Human Settlement	Residential	Nelligen		Eurobodalla	North	Likely	Major	Very High 2	2A	17;18;33;19;20;21;24;25;26
16	Human Settlement	Residential	Long Beach		Eurobodalla	North	Likely	Major	Very High 2	2A	17;33;19;20;21;25
17	Human Settlement	Residential	Currowan		Eurobodalla	North	Likely	Major	Very High 2	2A	33;20;21;24
18	Human Settlement	Residential	Lilli Pilli/Malua Bay Residential		Eurobodalla	North	Likely	Major	Very High 2	2A	17;33;19;21;24;25;26
19	Human Settlement	Special Fire Protection	Carroll College		Eurobodalla	East	Likely	Major	Very High 2		33;21;31
	Human Settlement	Special Fire Protection	Surfside Child Care Centre		Eurobodalla	North	Likely	Maior	Very High 2		33;31
	Human Settlement	Special Fire Protection	Northside Long Day Care Centre		Eurobodalla	North	Likely	Major	Very High 2		33;31
	Human Settlement	Special Fire Protection	Cullendalla Caravan Park		Eurobodalla	North	Likely	Major	Very High 2		33;21;22;31;32
	Human Settlement	Special Fire Protection	Lakesea	+	Eurobodalla	North	Likely	Maior	Very High 2		18;33;26;31;32
	Human Settlement	Special Fire Protection	Murramarang Beachfront Nature Resort	+	Eurobodalla	North	Likely	Major	Very High 2		33;22;31;32
	Human Settlement	Special Fire Protection	Barlings Beach Caravan Park			East	Likely	Major	Very High 2		27;31
			1 0		Eurobodalla		,	,			
	Human Settlement	Special Fire Protection	River Haven Caravan Park		Eurobodalla	East	Likely	Major	Very High 2		33;31;32
	Human Settlement	Special Fire Protection	Broulee Caravan Park		Eurobodalla	East	Likely	Major	Very High 2		33;31;32
	Human Settlement	Special Fire Protection	Beachcomber Holiday Park		Eurobodalla	South	Likely	Major	Very High 2		28;29;35;31
	Human Settlement	Special Fire Protection	Mystery Bay Camp Ground		Eurobodalla	South	Likely	Major	Very High 2		17;31;32
	Human Settlement	Special Fire Protection	Eurobodalla Regional Botanic Gardens		Eurobodalla	North	Likely	Major	Very High 2		17;24;31
	Human Settlement	Special Fire Protection	Maranatha Lodge		Eurobodalla	North	Likely	Major	Very High 2		30;27;34
32	Human Settlement	Special Fire Protection	Dalmeny Retirement Village		Eurobodalla	South	Likely	Major	Very High 2	2A	33;19;17;31
33	Human Settlement	Special Fire Protection	Dozogchen Community Couria Creek		Eurobodalla	South	Likely	Major	Very High 2	2A	33;21;31;32
34	Human Settlement	Residential	Congo		Eurobodalla	East	Likely	Major	Very High 2	2A	17;33;20;21;22;23
35	Human Settlement	Special Fire Protection	Island View Caravan Park		Eurobodalla	South	Likely	Major	Very High 2	2A	27;35;31
36	Human Settlement	Special Fire Protection	The Manor Aged Care		Eurobodalla	North	Likely	Maior	Very High 2		27;31
37	Human Settlement	Special Fire Protection	Opal Aged Care (Edgewood Park)		Eurobodalla	North	Likely	Major	Very High 2		27;31
	Human Settlement	Residential	Mogo		Eurobodalla	North	Likely	Major	Very High 2		17;18;33;19;20;21;24;25;26
	Human Settlement	Residential	Bingie/Meringo		Eurobodalla	East	Likely	Major	Very High 2		33;25
	Human Settlement	Residential	Pollwombra		Eurobodalla	East	Likely	Major	Very High 2		17;18;33;19;20;21;24;25;26
	Human Settlement	Residential	Malabar/Garland Town/Racetrack			East	Likely	Major	Very High 2		33;19;20;21
	Human Settlement	Special Fire Protection	Old Mogo Town		Eurobodalla	North	Likely	Major	Very High 2		33;21;31;32
		<u> </u>	ŭ				,	,	Very High 2		
	Human Settlement	Special Fire Protection	Mogo Zoo		Eurobodalla	North	Likely	Major	, ,		27;31
	Human Settlement	Special Fire Protection	North Head (Moruya) Campground		Eurobodalla	East	Likely	Major	Very High 2		31;32
	Human Settlement	Residential	Kianga		Eurobodalla	South	Likely	Major	Very High 2	2A	17;18;33;19;20;21;25;26
		Residential	North Narooma		Eurobodalla		Likely	Major	Very High 2		17;18;33;19;20;21;26
	Human Settlement	Residential	Maloneys Beach		Eurobodalla		Likely	Major	Very High 2		17;33;20;21;22;23;25
	Human Settlement	Residential	Malua Bay Environmental Living		Eurobodalla		Likely	Major	Very High 2		33;20;21;24;25
	Human Settlement	Special Fire Protection	Congo Campground			East	Likely	Major	Very High 2		23;31;32
	Human Settlement	Special Fire Protection	Dolphin Beach Easts Caravan Park		_	East	Likely	Major	Very High 2		33;31;32
	Human Settlement	Special Fire Protection	North Head Campground		Eurobodalla	North	Likely	Major	Very High 2		23;31;32
52	Economic	Infrastructure	Dalmeny Exchange		Eurobodalla	South	Likely	Major	Very High 2		17
53	Human Settlement	Special Fire Protection	Chalet Swisse Spa		Eurobodalla	North	Likely	Major	Very High 2		33;21;31
54	Human Settlement	Special Fire Protection	Malua Bay Community Centre		Eurobodalla	North	Likely	Major	Very High 2		17;21;31
55	Human Settlement	Special Fire Protection	Eurobodalla Croatian Bocce Club		Eurobodalla	North	Likely	Major	Very High 2		17;21;31
56	Human Settlement	Special Fire Protection	Wilbur Wombat Child Care		Eurobodalla	East	Likely	Major	Very High 2		33;31
57	Economic	Infrastructure	Deep Ck Dam infrastructure		Eurobodalla	North	Likely	Major	Very High 2		17
			Endangered Ecological Community 3		Eurobodalla	East	Likely	Major	Very High 2		42
58	Environment	Endangered	TETIGRINGCICG Ecological Community 5	1	Laroboadila		_	Major	Very High 2		43;42;41;40
	Environment		3 3 7			South	Likely	liviajui	I A CI A I III II I I I		
59		Endangered Endangered Endangered	Endangered Ecological Community 4  Endangered Ecological Community 6		Eurobodalla	South South	Likely	Major	, ,	2A	
59 60	Environment Environment Environment	Endangered Endangered	Endangered Ecological Community 4 Endangered Ecological Community 6		Eurobodalla Eurobodalla	South	Likely	Major	Very High 2		40;41;42
59 60 61	Environment Environment Environment Environment	Endangered Endangered Endangered	Endangered Ecological Community 4 Endangered Ecological Community 6 Endangered Ecological Community 10		Eurobodalla Eurobodalla Eurobodalla	South South West	Likely Likely	Major Major	Very High 2 Very High 2	2A	40;41;42 42
59 60 61 62	Environment Environment Environment Environment Environment Environment	Endangered Endangered Endangered Endangered Endangered	Endangered Ecological Community 4 Endangered Ecological Community 6 Endangered Ecological Community 10 Threatened species fauna 1		Eurobodalla Eurobodalla Eurobodalla Eurobodalla	South South West North	Likely Likely Likely	Major Major Major	Very High 2 Very High 2 Very High 2	2A 2A	40;41;42 42 40;42;43
59 60 61 62 63	Environment Environment Environment Environment Environment Environment Economic	Endangered Endangered Endangered Endangered Infrastructure	Endangered Ecological Community 4 Endangered Ecological Community 6 Endangered Ecological Community 10 Threatened species fauna 1 Transmission line - North MDA		Eurobodalla Eurobodalla Eurobodalla Eurobodalla Eurobodalla	South South West North North	Likely Likely Likely Likely	Major Major Major Major	Very High 2 Very High 2 Very High 2 Very High 2	2A 2A 2A	40;41;42 42 40;42;43 44;45
59 60 61 62 63 64	Environment Environment Environment Environment Environment Environment Economic Economic	Endangered Endangered Endangered Endangered Infrastructure Infrastructure	Endangered Ecological Community 4 Endangered Ecological Community 6 Endangered Ecological Community 10 Threatened species fauna 1 Transmission line - North MDA Transmission lines - South		Eurobodalla Eurobodalla Eurobodalla Eurobodalla Eurobodalla Eurobodalla	South South West North North South	Likely Likely Likely Likely Likely	Major Major Major Major Major	Very High 2 Very High 2 Very High 2 Very High 2 Very High 2	2A 2A 2A	40;41;42 42 40;42;43 44;45 44;45
59 60 61 62 63 64 65	Environment Environment Environment Environment Environment Economic Economic Economic	Endangered Endangered Endangered Endangered Infrastructure Infrastructure Commercial Forest	Endangered Ecological Community 4 Endangered Ecological Community 6 Endangered Ecological Community 10 Threatened species fauna 1 Transmission line - North MDA Transmission lines - South Badja State Forest - native forest		Eurobodalla Eurobodalla Eurobodalla Eurobodalla Eurobodalla Eurobodalla Eurobodalla	South South West North North South South South South	Likely Likely Likely Likely Likely Likely	Major Major Major Major Major Major	Very High 2	2A 2A 2A 2A 2A	40;41;42 42 40;42;43 44;45 44;45 36;38
59 60 61 62 63 64 65 66	Environment Environment Environment Environment Environment Economic Economic Economic Economic	Endangered Endangered Endangered Endangered Infrastructure Infrastructure Commercial Forest Commercial Forest	Endangered Ecological Community 4 Endangered Ecological Community 6 Endangered Ecological Community 10 Threatened species fauna 1 Transmission line - North MDA Transmission lines - South Badja State Forest - native forest Benandarah State Forest - native forest		Eurobodalla Eurobodalla Eurobodalla Eurobodalla Eurobodalla Eurobodalla Eurobodalla Eurobodalla Eurobodalla	South South West North North South South South West North	Likely Likely Likely Likely Likely Likely Likely Likely	Major Major Major Major Major Major Major	Very High 2	2A 2A 2A 2A 2A	40;41;42 42 40;42;43 44;45 44;45 36;38 36;37;38;39
59 60 61 62 63 64 65 66 67	Environment Environment Environment Environment Environment Economic Economic Economic Economic Economic Economic	Endangered Endangered Endangered Endangered Infrastructure Infrastructure Commercial Forest Commercial Forest	Endangered Ecological Community 4 Endangered Ecological Community 6 Endangered Ecological Community 10 Threatened species fauna 1 Transmission line - North MDA Transmission lines - South Badja State Forest - native forest Benandarah State Forest - native forest Bodalla State Forest - native forest		Eurobodalla	South South West North North South South South West North South South South	Likely Likely Likely Likely Likely Likely Likely Likely Likely	Major	Very High 2	2A 2A 2A 2A 2A 2A	40;41;42 42 40;42;43 44;45 44;45 36;38 36;37;38;39 36;37;38;39
59 60 61 62 63 64 65 66 67 68	Environment Environment Environment Environment Environment Economic Economic Economic Economic Economic Economic Economic	Endangered Endangered Endangered Endangered Infrastructure Infrastructure Commercial Forest Commercial Forest Commercial Forest Commercial Forest	Endangered Ecological Community 4 Endangered Ecological Community 6 Endangered Ecological Community 10 Threatened species fauna 1 Transmission line - North MDA Transmission lines - South Badja State Forest - native forest Benandarah State Forest - native forest Bodalla State Forest - native forest Bolaro State Forest - native forest		Eurobodalla	South South West North North South South South South West North South North	Likely	Major	Very High 2	2A 2A 2A 2A 2A 2A 2A	40;41;42 42 40;42;43 44;45 44;45 36;38 36;37;38;39 36;37;38;39 36;38
59 60 61 62 63 64 65 66 67 68 69	Environment Environment Environment Environment Environment Economic Economic Economic Economic Economic Economic Economic Economic Economic	Endangered Endangered Endangered Endangered Infrastructure Infrastructure Commercial Forest Commercial Forest Commercial Forest Commercial Forest Commercial Forest Commercial Forest	Endangered Ecological Community 4 Endangered Ecological Community 6 Endangered Ecological Community 10 Threatened species fauna 1 Transmission line - North MDA Transmission lines - South Badja State Forest - native forest Benandarah State Forest - native forest Bodalla State Forest - native forest Bolaro State Forest - native forest Boyne State Forest - native forest		Eurobodalla	South South West North North South South South West North South North North North	Likely	Major	Very High 2	2A 2A 2A 2A 2A 2A 2A 2A	40;41;42 42 40;42;43 44;45 44;45 36;38 36;37;38;39 36;37;38;39 36;37;38;39
59 60 61 62 63 64 65 66 67 68 69 70	Environment Environment Environment Environment Environment Economic	Endangered Endangered Endangered Endangered Infrastructure Infrastructure Commercial Forest	Endangered Ecological Community 4 Endangered Ecological Community 6 Endangered Ecological Community 10 Threatened species fauna 1 Transmission line - North MDA Transmission lines - South Badja State Forest - native forest Benandarah State Forest - native forest Bodalla State Forest - native forest Bolaro State Forest - native forest Boyne State Forest - native forest Buckenbowra State Forest - native forest		Eurobodalla	South South West North North South South South West North South North North North North North	Likely	Major	Very High 2	2A 2A 2A 2A 2A 2A 2A 2A 2A	40;41;42 42 40;42;43 44;45 44;45 36;38 36;37;38;39 36;37;38;39 36;37;38;39 36;37;38 36;37;38
59 60 61 62 63 64 65 66 67 68 69 70 71	Environment Environment Environment Environment Environment Economic	Endangered Endangered Endangered Endangered Endangered Infrastructure Infrastructure Commercial Forest	Endangered Ecological Community 4 Endangered Ecological Community 6 Endangered Ecological Community 10 Threatened species fauna 1 Transmission line - North MDA Transmission lines - South Badja State Forest - native forest Benandarah State Forest - native forest Bodalla State Forest - native forest Bolaro State Forest - native forest Boyne State Forest - native forest Buckenbowra State Forest - native forest Corunna State Forest - native forest		Eurobodalla	South South West North North South South South West North South North North North North North North South North South	Likely	Major	Very High 2	2A 2A 2A 2A 2A 2A 2A 2A 2A 2A	40;41;42 42 40;42;43 44;45 44;45 36;38 36;37;38;39 36;37;38;39 36;37;38 36;37;38 36;37;38 36;37;38
59 60 61 62 63 64 65 66 67 68 69 70 71	Environment Environment Environment Environment Environment Environment Economic	Endangered Endangered Endangered Endangered Endangered Infrastructure Infrastructure Commercial Forest	Endangered Ecological Community 4 Endangered Ecological Community 6 Endangered Ecological Community 10 Threatened species fauna 1 Transmission line - North MDA Transmission lines - South Badja State Forest - native forest Benandarah State Forest - native forest Bodalla State Forest - native forest Bolaro State Forest - native forest Boyne State Forest - native forest Buckenbowra State Forest - native forest Corunna State Forest - native forest Currowan State Forest - native forest		Eurobodalla	South South West North North South South West North South West North	Likely	Major	Very High 2	2A 2A 2A 2A 2A 2A 2A 2A 2A 2A 2A 2A 2A 2	40;41;42 42 40;42;43 44;45 44;45 36;38 36;37;38;39 36;37;38;39 36;37;38 36;37;38 36;37;38 36;37;38 36;37;38
59 60 61 62 63 64 65 66 67 68 69 70 71 72 73	Environment Environment Environment Environment Environment Economic	Endangered Endangered Endangered Endangered Endangered Infrastructure Infrastructure Commercial Forest	Endangered Ecological Community 4 Endangered Ecological Community 6 Endangered Ecological Community 10 Threatened species fauna 1 Transmission line - North MDA Transmission lines - South Badja State Forest - native forest Benandarah State Forest - native forest Boalla State Forest - native forest Bolaro State Forest - native forest Bolaro State Forest - native forest Boyne State Forest - native forest Buckenbowra State Forest - native forest Corunna State Forest - native forest Currowan State Forest - native forest Dampier State Forest - native forest		Eurobodalla	South South West North North South South West North South West North South North North North North North North South North East	Likely	Major	Very High 2	2A 2A 2A 2A 2A 2A 2A 2A 2A 2A 2A 2A 2A 2	40;41;42 42 40;42;43 44;45 44;45 36;38 36;37;38;39 36;37;38;39 36;37;38 36;37;38 36;37;38 36;37;38 36;37;38 36;37;38 36;37;38
59 60 61 62 63 64 65 66 67 68 69 70 71 72 73	Environment Environment Environment Environment Environment Environment Economic	Endangered Endangered Endangered Endangered Endangered Infrastructure Infrastructure Commercial Forest	Endangered Ecological Community 4 Endangered Ecological Community 6 Endangered Ecological Community 10 Threatened species fauna 1 Transmission line - North MDA Transmission lines - South Badja State Forest - native forest Benandarah State Forest - native forest Bodalla State Forest - native forest Bolaro State Forest - native forest Boyne State Forest - native forest Buckenbowra State Forest - native forest Corunna State Forest - native forest Currowan State Forest - native forest		Eurobodalla	South South West North North South South West North South West North	Likely	Major	Very High 2	2A 2A 2A 2A 2A 2A 2A 2A 2A 2A 2A 2A 2A 2	40;41;42 42 40;42;43 44;45 44;45 36;38 36;37;38;39 36;37;38;39 36;37;38 36;37;38 36;37;38 36;37;38 36;37;38 36;37;38 36;37;38 36;37;38 36;37;38;39 39;36;37;38;39
59 60 61 62 63 64 65 66 67 68 69 70 71 72 73	Environment Environment Environment Environment Environment Environment Economic	Endangered Endangered Endangered Endangered Endangered Infrastructure Infrastructure Commercial Forest	Endangered Ecological Community 4 Endangered Ecological Community 6 Endangered Ecological Community 10 Threatened species fauna 1 Transmission line - North MDA Transmission lines - South Badja State Forest - native forest Benandarah State Forest - native forest Boalla State Forest - native forest Bolaro State Forest - native forest Bolaro State Forest - native forest Boyne State Forest - native forest Buckenbowra State Forest - native forest Corunna State Forest - native forest Currowan State Forest - native forest Dampier State Forest - native forest		Eurobodalla	South South West North North South South West North South West North South North North North North North North South North East	Likely	Major	Very High 2	2A 2	40;41;42 42 40;42;43 44;45 44;45 36;38 36;37;38;39 36;37;38;39 36;37;38 36;37;38 36;37;38 36;37;38 36;37;38 36;37;38 36;37;38

77	Te	lo	Wandalla Chata Farrat and S. S.	1	F	Court Wood	Ir n	Ina-:-	N/2 2 11 1	10.4	Tag.ag
77 78	Economic	Commercial Forest	Wandella State Forest - native forest		Eurobodalla	South West	Likely	Major	Very High		36;38
	Economic	Commercial Forest	Wandera State Forest - native forest		Eurobodalla	North	Likely	Major	Very High		36;37;38;39
79 80	Human Settlement Human Settlement	Special Fire Protection Special Fire Protection	Broulee Primary School Little Yuin Aboriginal Day Care Centre	+	Eurobodalla Eurobodalla	East South	Possible Possible	Catastrophic Catastrophic	Very High Very High		33;19;31 33;21;31
81	Human Settlement	Residential	Eurobodalla Rural Holdings	+	Eurobodalla	South West	Almost certain	Moderate	Very High		33;20
82	Human Settlement	Special Fire Protection	Deua River Camping Ground		Eurobodalla	West	Almost certain	Moderate	Very High		23;31;32
83	Economic	Infrastructure	Moruya River Pump Station Araluen Rd		Eurobodalla	East	Almost certain	Moderate	Very High		17
84	Environment	Endangered	Endangered Ecological Community 2		Eurobodalla	East:North:South	Almost certain	Moderate	Very High	_	40;41;42;43
85	Environment	Endangered	Endangered Ecological Community 9		Eurobodalla	East;North;South;South West;West	Almost certain	Moderate	Very High		40;42;43
86	Environment	Endangered	Endangered Ecological Community 14		Eurobodalla	East;North;South	Almost certain	Moderate	Very High		46
0	Economic	Agricultural	Agricultural fencing		Eurobodalla	East:North:South:South West:West	Likely	Moderate	High	3A	57;58
0	Economic	Agricultural	Livestock		Eurobodalla	undefined	Likely	Moderate	High	3A	84
0	Economic	Agricultural	Agricultural shedding		Eurobodalla	East:North:South:South West:West	Likely	Moderate	High	3A	57;58
87	Human Settlement	Special Fire Protection	Narooma High School		Eurobodalla	South	Likely	Moderate	High	3A	27;34
88	Human Settlement	Residential	Bodalla		Eurobodalla	South	Likely	Moderate	High	3A	27;47;48;50
89	Human Settlement	Residential	Broulee		Eurobodalla	East	Likely	Moderate	High	3A	27;47;49;30;51;48
90	Human Settlement	Residential	Akolele		Eurobodalla	South	Likely	Moderate	High	3A	27;47;48
91	Human Settlement	Residential	Batemans Bay and Surrounding Coastal Areas		Eurobodalla	North	Likely	Moderate	High	3A	27;47;48;49;50;52
92	Human Settlement	Residential	Bimbimbie/Jeremandra/Woodlands		Eurobodalla	North	Likely	Moderate	High	3A	27;47;48;50;52
93	Human Settlement	Residential	Merricurribene/Neringla		Eurobodalla	West	Likely	Moderate	High	3A	27;48;28;52
94	Human Settlement	Residential	Dignams Creek		Eurobodalla	South	Likely	Moderate	High	3A	27;47;48;28;50;52
95	Economic	Commercial	Batemans Bay Industrial Area		Eurobodalla	North	Likely	Moderate	High	3A	27;47;28;49;26
96	Economic	Commercial	North Moruya Industrial Area		Eurobodalla	East	Likely	Moderate	High	3A	27
97	Economic	Commercial	Narooma Industrial Area		Eurobodalla	South	Likely	Moderate	High	3A	47;27
98	Economic	Infrastructure	Wandera Mountain Comms Tower		Eurobodalla	West	Likely	Moderate	High	3A	18;24
99	Economic	Infrastructure	Gollarribee Comms Tower		Eurobodalla	West	Likely	Moderate	High	3A	22;23
100	Economic	Infrastructure	Tinpot Communications Tower		Eurobodalla	South West	Likely	Moderate	High	3A	24;54
101	Economic	Drinking Water Catchment	Deep Creek Dam Catchment		Eurobodalla	North	Likely	Moderate	High	3A	50
102	Human Settlement	Special Fire Protection	Banksia Retirement Village		Eurobodalla	East	Likely	Moderate	High	3A	27;47;34
103	Economic	Commercial	Dalmeny Industrial Area		Eurobodalla	South	Likely	Moderate	High	3A	27;47;49;53
104	Human Settlement	Residential	Potato Point		Eurobodalla	South	Likely	Moderate	High	3A	27;47;48;28;49;29;50;30;51
105	Human Settlement	Residential	Mystery Bay		Eurobodalla	South	Likely	Moderate	High	3A	47;28;49;52
106	Human Settlement	Residential	Belowra		Eurobodalla	South West	Likely	Moderate	High	3A	27;47;48;28
107	Human Settlement	Residential	Wamban		Eurobodalla	East	Likely	Moderate	High	3A	27;47;48;28;52
108	Human Settlement	Residential	Benandarah		Eurobodalla	North	Likely	Moderate	High	3A	27;48;28;52
109	Human Settlement	Residential	Mossy Point		Eurobodalla	North	Likely	Moderate	High	3A	27;47;30;51
110	Human Settlement	Residential	Tomakin		Eurobodalla	East	Likely	Moderate	High	3A	27;47;49;50
111	Human Settlement	Special Fire Protection	Bendethra Camping Area		Eurobodalla	West	Likely	Moderate	High	3A	23;31;32
112	Economic	Infrastructure	Mossy Point Exchange		Eurobodalla	East	Likely	Moderate	High	3A	49
113	Human Settlement	Other	Place Of Worship/JEHOVAHS WITNESSES	Dalmeny	Eurobodalla	South	Likely	Moderate	High	3A	27;14
114	Economic	Infrastructure	Buckeridge Lookout Comms Tower		Eurobodalla	South	Likely	Moderate	High	3A	56
115	Economic	Infrastructure	Surf Beach Sewer Treatment Plant		Eurobodalla	North	Likely	Moderate	High	3A	49;55
116	Environment	Endangered	Endangered Ecological Community 11		Eurobodalla	East;North;South;South West;West	Likely	Moderate	High	3A	40;41;46
117	Environment	Endangered	Endangered Ecological Community 12		Eurobodalla	East;North;South	Likely	Moderate	High	3A	40;41;46
118	Environment	Endangered	Endangered Ecological Community 13		Eurobodalla	East;North;South	Likely	Moderate	High	3A	40;41
119	Human Settlement	Other	NSP - Nerrigundah RFS Station	RFS station	Eurobodalla	South West	Possible	Major	High	3B	62
120		Other	NSP - Tin Pot Farm			South West	Possible	Major	High	3B	63
121	Environment	Endangered	Endangered Ecological Community 8			East;North;South	Possible	Major	High	3B	40;41
122	Environment	Endangered	Threatened species fauna 3			South West	Possible	Major	High	3B	40;42
123	Environment	Endangered	Threatened species flora 4		Eurobodalla	East	Possible	Major	High	3B	42
124	Cultural	Aboriginal Significance	Aboriginal Heritage High Vulnerability - South			South	Possible	Major	High	3B	59;60;61
125	Cultural	Aboriginal Significance	Aboriginal Heritage Mod Vulnerability - SW		Eurobodalla	South West	Possible	Major	High	3B	59;60;61
126	Economic	Infrastructure	Transmission lines - East			East	Possible	Major	High	3B	44;45
127	Human Settlement	Special Fire Protection	SDN Childrens Services	1	Eurobodalla		Unlikely	Catastrophic	High	3C	34
128	Human Settlement	Special Fire Protection	Surf Beach Childcare Centre		Eurobodalla	North	Unlikely	Catastrophic	High	3C	19;33;34
129	Human Settlement	Special Fire Protection	IRT Ruth Place	Dalmeny	Eurobodalla	South	Unlikely	Catastrophic	High	3C	33;19;17;34
130	Human Settlement	Special Fire Protection	Farnboro Motel	Narooma	Eurobodalla	South	Unlikely	Catastrophic	High	3C	33;34
131	Economic	Infrastructure	Carl's Mountain		Eurobodalla	North	Almost certain	Minor	High	3D	29;28
132	Economic	Infrastructure	South Durras Telstra Tower		Eurobodalla	North	Almost certain	Minor	High	3D	56;64
133	Economic	Infrastructure	Boundary Comms Tower	1		North	Almost certain	Minor	High	3D	29
134	Economic	Infrastructure	Plumwood Fire Tower	1		West	Almost certain	Minor	High	3D	29
135	Economic	Infrastructure	Big Bit Comms Tower		Eurobodalla	North	Almost certain	Minor	High	3D	56
136	Economic	Infrastructure	Filtration Plant - Tilba		Eurobodalla	South	Almost certain	Minor	High	3D	49
137	Human Settlement	Special Fire Protection	Mogo Public School	+	Eurobodalla	North	Possible	Moderate	Medium	4	+
138	Human Settlement	Special Fire Protection	St Peter's Catholic School	+	Eurobodalla	East	Possible	Moderate	Medium	4	0.5
139	Human Settlement	Residential	Turlinjah/Coila/Bergalia	+		East	Likely	Minor	Medium	4	65
140	Human Settlement	Special Fire Protection	Sunshine Bay Public School	+	Eurobodalla	North	Unlikely	Major	Medium	4	+
141	Economic	Infrastructure	Kianga Telstra Site	+	Eurobodalla	South	Likely	Minor	Medium	4	+
142	Economic	Infrastructure	Grants Telstra Tower	+	Eurobodalla	South	Likely	Minor	Medium	4	+
143	Economic	Infrastructure	Beashels Telstra Tower	+	Eurobodalla	East	Likely	Minor	Medium	4	+
144	Economic	Infrastructure	Round Hill Communications Site	+	Eurobodalla	North	Likely	Minor	Medium	4	+
145	Economic Settlement	Infrastructure	Bolaro Telstra Tower	+	Eurobodalla	North	Likely	Minor	Medium	4	65,66,67,00,00,70,71
146	Human Settlement	Residential	Narooma (South of Bridge)	+	Eurobodalla	South	Likely	Minor	Medium	4	65;66;67;68;69;70;71
	Human Settlement	Residential	Moruya Batemans Bay High School	+	Eurobodalla Eurobodalla	North East	Likely	Minor Major	Medium Medium	4	65
	11 0 00		LEGIOMORE HOV HIGH SCHOOL			INORF	Unlikely	IN/IDIOR	IN/IOdillim	171	
147 148	Human Settlement	Special Fire Protection					- ,			4	60.65.70
	Human Settlement Human Settlement Human Settlement	Residential Special Fire Protection	Borang Lake/Potato Point Rd/Horse Island Rd  Tuross Beach Holiday park	Tuross Head	Eurobodalla Eurobodalla	South East	Likely Unlikely	Minor Major	Medium Medium	4	68;65;72

51	Human Settlement	Special Fire Protection	Tuross Lakeside Tourist Park		Eurobodalla	East	Unlikely	Major	Medium	4	
52	Human Settlement	Special Fire Protection	Pleasurelea Tourist Resort	Sunshine Bay		North	Unlikely	Major	Medium	4	27;34;35
3	Human Settlement	Special Fire Protection	Casevs Beach Holiday Park	Ourishine Bay	Eurobodalla	North	Unlikely	Major	Medium	1	27,04,00
4	Human Settlement	Special Fire Protection	Batemans Bay Beach Resort		Eurobodalla	North	Unlikely	Major	Medium	1	
5	Human Settlement	Special Fire Protection	THE GLEN RESIDENTIAL CARE SERVICE		Eurobodalla	North	Unlikely	Major	Medium	1	
<u> </u>	Economic	Infrastructure	EUROBODALLA NORTHERN SYSTEM WATER TREATMENT PLANT		Eurobodalla	North	Possible	Moderate	Medium	4	
	Human Settlement	Special Fire Protection	IRT Crown Gardens			North	Unlikely	Major	Medium	4	
7					Eurobodalla					4	
8	Human Settlement	Special Fire Protection	Nippersville Childcare and Preschool Centre		Eurobodalla	North	Unlikely	Major	Medium	4	
9	Human Settlement	Special Fire Protection	St Bernards Primary School		Eurobodalla	North	Unlikely	Major	Medium	4	
0	Economic	Infrastructure	Buckenbowra Pump Station		Eurobodalla	North	Possible	Moderate	Medium	4	
1	Economic	Tourist and Recreational	MORUYA BATEMANS BAY PISTOL CLUB		Eurobodalla	East	Likely	Minor	Medium	4	
2	Economic	Infrastructure	Filtration Plant / Eurobodalla Road		Eurobodalla	South	Likely	Minor	Medium	4	
3	Economic	Tourist and Recreational	NAROOMA DISTRICT PONY CLUB		Eurobodalla	South	Likely	Minor	Medium	4	
4	Economic	Infrastructure	Kianga Sewage treatment plant		Eurobodalla	South	Likely	Minor	Medium	4	
5	Human Settlement	Other	NSP - NSW RFS Training Building, Mogo		Eurobodalla	North	Possible	Moderate	Medium	4	73
3	Economic	Infrastructure	Bingie Sewer Treatment plant		Eurobodalla	East	Unlikely	Major	Medium	4	
7	Economic	Infrastructure	Tomakin Sewer Treatment Plant		Eurobodalla	North	Possible	Moderate	Medium	4	
3	Economic	Infrastructure	Transfer reservoir Turnbulls Lane Moruya		Eurobodalla	North	Unlikely	Major	Medium	1	
<del>)</del>	Environment	Endangered	Endangered Ecological Community 1			West	Possible	Moderate	Medium	1	
)		ŭ	,							4	
	Environment	Vulnerable	Endangered Ecological Community 5		Eurobodalla	East;North;South	Possible	Moderate	Medium	4	
	Environment	Endangered	Endangered Ecological Community 7		Eurobodalla	East;North;South;West	Unlikely	Major	Medium	4	
	Environment	Endangered	Endangered Ecological Community 15	1	Eurobodalla	South West	Likely	Minor	Medium	4	
3	Environment	Endangered	Threatened species fauna 2			South	Unlikely	Major	Medium	4	
	Environment	Endangered	Threatened species flora 1		Eurobodalla	South	Unlikely	Major	Medium	4	
;	Environment	Endangered	Threatened species flora 2		Eurobodalla	South	Unlikely	Major	Medium	4	
i	Environment	Endangered	Threatened species flora 3		Eurobodalla	East	Unlikely	Major	Medium	4	
7	Cultural	Aboriginal Significance	Aboriginal Heritage Low Vulnerability - South		Eurobodalla	South	Possible	Moderate	Medium	4	
}	Cultural	Aboriginal Significance	Aboriginal Heritage Low Vulnerability - SW	<u> </u>		South West	Possible	Moderate	Medium	4	+
)	Cultural	Aboriginal Significance	Aboriginal Heritage Low Vulnerability - 500  Aboriginal Heritage - Mod Vulnerability East	+	Eurobodalla	East	Possible	Moderate	Medium	4	+
)	Cultural	Aboriginal Significance	Aboriginal Heritage - Wood Vulnerability East  Aboriginal Heritage Low Vulnerability - East	+	Eurobodalla	East	Possible	Moderate	Medium	4	+
										4	
	Cultural	Aboriginal Significance	Aboriginal Heritage Mod Vulnerability - West			West	Possible	Moderate	Medium	4	
	Cultural	Aboriginal Significance	Aboriginal Heritage Low Vulnerability - West		Eurobodalla	West	Possible	Moderate	Medium	4	
	Cultural	Aboriginal Significance	Aboriginal Heritage Mod Vulnerability - North		Eurobodalla	North	Possible	Moderate	Medium	4	
	Cultural	Aboriginal Significance	Aboriginal Heritage Low Vulnerability - North		Eurobodalla	North	Possible	Moderate	Medium	4	
	Human Settlement	Other	NSP - Moruya Heads, Preddy's Wharf		Eurobodalla	East	Unlikely	Major	Medium	4	
	Human Settlement	Residential	Tilba		Eurobodalla	South	Unlikely	Major	Medium	4	74;75;76
	Human Settlement	Residential	Tuross Head		Eurobodalla	East	Unlikely	Minor	Low	NA	74;75;76
	Human Settlement	Special Fire Protection	Batemans Bay Public School		Eurobodalla	North	Unlikely	Moderate	Low	NA	14,70,70
	Human Settlement	Special Fire Protection	Bodalla Public School			South	Unlikely	Moderate	Low	NA	
<u>)                                    </u>		•			Eurobodalla		,				
	Human Settlement	Special Fire Protection	Narooma Public School		Eurobodalla	South	Unlikely	Moderate	Low	NA	
	Human Settlement	Special Fire Protection	Tilba Public School		Eurobodalla	South	Unlikely	Moderate	Low	NA	
!	Economic	Commercial	Moruya Industrial Area (Araluen Rd)		Eurobodalla	East	Unlikely	Moderate	Low	NA	
3	Economic	Commercial	Bodalla Industrial Area		Eurobodalla	South	Unlikely	Minor	Low	NA	
ļ	Economic	Commercial	Moruya Industrial area (John St)		Eurobodalla	East	Unlikely	Moderate	Low	NA	
	Economic	Tourist and Recreational	The Oaks Ranch And Country Club		Eurobodalla	North	Unlikely	Moderate	Low	NA	
	Economic	Infrastructure	MOSSY POINT ZONE SUBSTATION		Eurobodalla	North	Unlikely	Moderate	Low	NA	
	Economic	Infrastructure	Mogo Training Facility		Eurobodalla		Unlikely	Minor	Low	NA	
	Economic	Tourist and Recreational	MORUYA AERO CLUB		Eurobodalla		Unlikely	Minor	Low	NA	
	Economic	Infrastructure	METEOROLOGICAL STATION	Moruya Heads		East	Unlikely	Minor	_	NA	
									Low		44.07
	Human Settlement	Other	Place Of Worship/Catholic	Dalmeny	Eurobodalla		Unlikely	Minor	Low	NA	14;27
	Economic	Infrastructure	Pumping Station -Tilba	1	Eurobodalla		Possible	Minor	Low	NA	1
	Human Settlement	Other	NSP - Wharf St Car Park, Nelligen			North	Unlikely	Moderate	Low	NA	81
	Human Settlement	Other	NSP -Hanging Rock Oval	Batemans Bay		North	Unlikely	Moderate	Low	NA	82
	Human Settlement	Other	NSP - Malua Bay Beach Reserve	George Bass Dr, Malua Bay	Eurobodalla	North	Unlikely	Moderate	Low	NA	83
	Human Settlement	Other	NSP - Jack Buckley Park, Tomakin	Jack Buckley Park		East	Unlikely	Moderate	Low	NA	83
	Human Settlement	Other	NSP - Mossy Point Foreshore			East	Unlikely	Moderate	Low	NA	83
	Human Settlement	Other	NSP - Moruya Showgrounds			East	Unlikely	Moderate	Low	NA	82
	Human Settlement	Other	NSP - Bodalla Bowling Club		Eurobodalla		Unlikely	Moderate	Low	NA	62
			U	+		East	,			_	
	Human Settlement	Other	NSP - Kyla Oval, Tuross Head	-			Unlikely	Moderate	Low	NA	82
	Human Settlement	Other	NSP - Potato Point	1		South	Unlikely	Moderate	Low	NA	83
	Human Settlement	Other	NSP - Dalmeny Campground			South	Unlikely	Moderate	Low	NA	82
	Human Settlement	Other	NSP - Bill Smythe Oval			South	Unlikely	Moderate	Low	NA	83
	Human Settlement	Other	NSP - Tilba Tilba Sports Ground			South	Unlikely	Moderate	Low	NA	82
	Human Settlement	Other	NSP - Maloneys Beach		Eurobodalla	North	Unlikely	Moderate	Low	NA	83
	Economic	Infrastructure	Moruya Sewer Treatment Plant			East	Unlikely	Moderate	Low	NA	
	Human Settlement	Residential	Surfside			North	Unlikely	Minor	Low	NA	74;75;77
	Human Settlement	Residential	Batemans Bay	1		North	Unlikely	Minor	_	NA	76;75;74;78
				-					Low		
	Human Settlement	Residential	Catalina		Eurobodalla	North	Unlikely	Minor	Low	NA	74;75;76;78;79;80
	Human Settlement	Residential	Surf Beach to Denhams residential area	1	Eurobodalla	North	Unlikely	Minor	Low	NA	74;75;76;78;79
	Cultural	Aboriginal Significance	Aboriginal Heritage Mod Vulnerability - South			South	Unlikely	Moderate	Low	NA	
	Cultural	Non Indigenous	Stonemasons Lathe		Eurobodalla	East	Unlikely	Minor	Low	NA	
	Cultural	Non Indigenous	Lakeview Homestead Complex		Eurobodalla	East	Unlikely	Minor	Low	NA	
	Cultural	Non Indigenous	Mechanics Institute - Moruya			East	Unlikely	Minor	Low	NA	
	_	ŭ	NSP - Tuross Head Country Club car park	i		East	Unlikely	Moderate	Low	NA	83
	Human Settlement	Other	INSP - Tuross Head Country Club car park		Eurobodalla	IEasi	runiikeiv	livioderale	ILOW	IIIV	100

Priority (Risk Rating)	Asset ID	Asset Name	Asset Location	Class	Subclass	Strategy	Treatment ID	Action Description	Responsible Agencies	Other RA	Support Agencies	1718 1819 1920 20	021 2122
r nonty (Nisk Raulig)	V996( ID	Asset Maille	ASSEL EUCHLION	Giass	Subciass	Strategy	2	Monitor/maintain LGA APZs in Extreme risk areas	LGA	Julef RA	Support Agencies	[1718] [1819] [1920] [203	021] [2122]
				]		Hazard Reduction	3	Monitor/maintain TI CL APZ in Extreme risk areas  Monitor/maintain Private APZ in Extreme Risk areas	CL Private		RFS	[1718] [1819] [1920] [20: [1718] [1819] [1920] [20:	
	1	Guerilla Bay		Human Settlement	Residential	Hazaru Neducijon	6	Monitor/maintain LGA SFAZ in Extreme Risk Area	LGA		RFS	[1718] [1819] [1920] [20	
							7	Monitor/maintain private SFAZ in Extreme Risk area	Private;RFS		Private	[1718] [1819] [1920] [20	J21] [2122]
						Property Planning	13	Develop/maintain CPP for Extreme Risk Areas  Monitor/ maintain Private APZs in Sth Durras	RFS Private	+	CL;LGA;NPWS;FRNSW;Private;FCNSW RFS	[1718] [1819] [1920] [203	0211 [2122]
							2	Monitor/maintain LGA APZs in Extreme risk areas	LGA		IN O	[1718] [1819] [1920] [20	
						Hazard Reduction	3	Monitor/maintain TI CL APZ in Extreme risk areas	CL			[1718] [1819] [1920] [20	
	2	South Durras		Human Settlement	t Residential		4	Monitor/maintain APZs on NP in Extreme Risk areas  Monitor/maintain Private APZ in Extreme Risk areas	NPWS Private	+	RFS	[1718] [1819] [1920] [20 [1718] [1819] [1920] [20	
	_	oou Sunas		Tidilian Settlement			12	Monitor/maintain NPWS SFAZ in Extreme Risk areas	NPWS		RFS;FCNSW	[1718] [1819] [1920] [20	
						Preparedness	8	Inspect and Maintain Fire Trails	CL;NPWS;Private;RFS;FCNSW			[1718] [1819] [1920] [20	
						Property Planning	10	Ensure tourist parks have Emergency Plans Develop/maintain CPP for Extreme Risk Areas	LGA;Private RFS	1	RFS CL;LGA;NPWS;FRNSW;Private;FCNSW	[1718] [1819] [1920] [20	021] [2122]
						r roperty r laming	2	Monitor/maintain LGA APZs in Extreme risk areas	LGA		oe,eo/,ni wo,i nivow,i nivale,i onow	[1718] [1819] [1920] [203	J21] [2122]
	3	Dalmeny Pre-School and Long Day Care Centre		Human Settlement	Special Fire Protection	Hazard Reduction	5	Monitor/maintain Private APZ in Extreme Risk areas  Monitor/maintain LGA SFAZ in Extreme Risk Area	Private LGA		RFS RFS	[1718] [1819] [1920] [20	
	3	Daillieny Fie-School and Long Day Care Centile		riuman Settlement	Special File Flotection		7	Monitor/maintain EGA SPAZ in Extreme Risk Area  Monitor/maintain private SFAZ in Extreme Risk area	Private;RFS	+	Private	[1718] [1819] [1920] [20 [1718] [1819] [1920] [20	
						Preparedness	14	Develop Emergency Management Plan for Extreme Risk	Private		RFS	[1718] [1819] [1920] [20	
							5	Monitor/maintain Private APZ in Extreme Risk areas  Monitor/maintain LGA SFAZ in Extreme Risk Area	Private LGA	+	RFS RFS	[1718] [1819] [1920] [20 [1718] [1819] [1920] [20	
	4	South Durras Tourist Park		Human Settlement	Special Fire Protection	Hazard Reduction	12	Monitor/maintain NPWS SFAZ in Extreme Risk areas	NPWS		RFS;FCNSW	[1718] [1819] [1920] [20	
40 (5 )	4	South Dullas Tourist Faix		Tiuman Settlement	Special File Flotection		15	Monitor/maintain TI CL SFAZ in Extreme risk areas	CL		RFS	[1718] [1819] [1920] [20	
1B (Extreme)						Ignition Management Preparedness	16 14	Manage use of open fires in Extreme risk areas  Develop Emergency Management Plan for Extreme Risk	Private Private	+	RFS RFS	[1718] [1819] [1920] [20 [1718] [1819] [1920] [20	
						Hazard Reduction	5	Monitor/maintain Private APZ in Extreme Risk areas	Private		RFS	[1718] [1819] [1920] [20	021] [2122]
	5	The Bowers		Human Settlement	Special Fire Protection		7	Monitor/maintain private SFAZ in Extreme Risk area	Private;RFS		Private	[1718] [1819] [1920] [20	
						Ignition Management Preparedness	16 14	Manage use of open fires in Extreme risk areas  Develop Emergency Management Plan for Extreme Risk	Private Private		RFS RFS	[1718] [1819] [1920] [20 [1718] [1819] [1920] [20	
							2	Monitor/maintain LGA APZs in Extreme risk areas	LGA			[1718] [1819] [1920] [20:	021] [2122]
						Hazard Reduction	3	Monitor/maintain TI CL APZ in Extreme risk areas	CL Private		DEC	[1718] [1819] [1920] [201 [1718] [1819] [1920] [201	
	6	Rosedale		Human Settlement	Residential	nazard Reduction	5	Monitor/maintain Private APZ in Extreme Risk areas  Monitor/maintain LGA SFAZ in Extreme Risk Area	Private LGA	+	RFS RFS	[1718] [1819] [1920] [20 [1718] [1819] [1920] [20	
							7	Monitor/maintain private SFAZ in Extreme Risk area	Private;RFS		Private	[1718] [1819] [1920] [20	
			1	-		Property Planning Community Education	13 9	Develop/maintain CPP for Extreme Risk Areas  Meet with community prior to BFDP	RFS RFS		CL;LGA;NPWS;FRNSW;Private;FCNSW CL;LGA;NPWS;Private	[1718] [1819] [1920] [203	0241 [2400]
						Community Education	5	Monitor/maintain Private APZ in Extreme Risk areas	Private		CL;LGA;NPWS;Private RFS	[1718] [1819] [1920] [20.	
						Hazard Reduction	7	Monitor/maintain private SFAZ in Extreme Risk area	Private;RFS		Private	[1718] [1819] [1920] [20	021] [2122]
	7	Tinpot		Human Settlement	Residential		11	Monitor/maintain FCNSW SFAZ in Extreme Risk area Monitor/maintain NPWS SFAZ in Extreme Risk areas	FCNSW NPWS	1	NPWS;RFS RFS:FCNSW	[1718] [1819] [1920] [20 [1718] [1819] [1920] [20	
						Preparedness	8	Inspect and Maintain Fire Trails	CL;NPWS;Private;RFS;FCNSW	+	Kro,rcinow	[1718] [1819] [1920] [20	
						Property Planning	13	Develop/maintain CPP for Extreme Risk Areas	RFS		CL;LGA;NPWS;FRNSW;Private;FCNSW	[1718]	
							2	Monitor/maintain LGA APZs in Extreme risk areas  Monitor/maintain TI CL APZ in Extreme risk areas	LGA CL			[1718] [1819] [1920] [203 [1718] [1819] [1920] [203	
		Lilli Billi Bd/Danisa Dr		Human Settlement	Residential	Hazard Reduction	5	Monitor/maintain Private APZ in Extreme Risk areas	Private		RFS	[1718] [1819] [1920] [20	
	8	Lilli Pilli Rd/Denise Dr		Human Settlement	Residential		6	Monitor/maintain LGA SFAZ in Extreme Risk Area	LGA		RFS	[1718] [1819] [1920] [20	
						Property Planning	7 13	Monitor/maintain private SFAZ in Extreme Risk area  Develop/maintain CPP for Extreme Risk Areas	Private;RFS RFS		Private  CL;LGA;NPWS;FRNSW;Private;FCNSW	[1718] [1819] [1920] [20	)21] [2122]
						Community Education		Meet with community prior to BFDP	RFS		CL;LGA;NPWS;Private	[1718] [1819] [1920] [203	021] [2122]
10 (5.1		W.II. 1.1.0			5	Hazard Reduction	5	Monitor/maintain Private APZ in Extreme Risk areas	Private		RFS	[1718] [1819] [1920] [20	
1C (Extreme)	9	Wallaga Lake Community		Human Settlement	Residential	Preparedness	7 8	Monitor/maintain private SFAZ in Extreme Risk area Inspect and Maintain Fire Trails	Private;RFS CL;NPWS;Private;RFS;FCNSW	+	Private	[1718] [1819] [1920] [20 [1718] [1819] [1920] [20	
						Property Planning	13	Develop/maintain CPP for Extreme Risk Areas	RFS		CL;LGA;NPWS;FRNSW;Private;FCNSW	[1718]	211 [2122]
		Dalmeny					17	Monitor/maintain LGA APZs in Very High risk areas	LGA			[1718] [1819] [1920] [203	
	10			Human Settlement	Residential	Hazard Reduction	18 19	Monitor/maintain TI CL APZ in Very High risk areas  Monitor/maintain LGA SFAZ in Very High Risk Area	CL LGA	+	RFS	[1718] [1819] [1920] [20 [1718] [1819] [1920] [20	
							33	Monitor/maintain Private APZ Very High Risk areas	Private		RFS	[1718] [1819] [1920] [20	021] [2122]
						Preparedness	20	Inspect and Maintain Fire Trails	CL;LGA			[1718] [1819] [1920] [20	
				Human Settlement	Residential		17 18	Monitor/maintain LGA APZs in Very High risk areas  Monitor/maintain TI CL APZ in Very High risk areas	LGA CL			[1718] [1819] [1920] [20 [1718] [1819] [1920] [20	
						Hazard Reduction	19	Monitor/maintain LGA SFAZ in Very High Risk Area	LGA		RFS	[1718] [1819] [1920] [20	021] [2122]
	11	Moruya Heads/The Anchorage					21 23	Monitor/maintain private SFAZ in VH Risk area  Monitor/maintain APZs on NP in VH Risk areas	Private NPWS	+	RFS	[1718] [1819] [1920] [20 [1718] [1819] [1920] [20	
							33	Monitor/maintain Private APZ Very High Risk areas	Private		RFS	[1718] [1819] [1920] [20	
						Preparedness	20	Inspect and Maintain Fire Trails	CL;LGA			[1718] [1819] [1920] [20	
						Community Education	25 21	Community meetings in VH Risk areas prior to BFDP  Monitor/maintain private SFAZ in VH Risk area	RFS Private	+	CL;LGA;NPWS;FRNSW;Private;FCNSW RFS	[1819] [20] [1718] [1819] [1920] [20]	
	12	Deua River Valley		Human Settlement	Residential	Hazard Reduction	22	Monitor/maintain NPWS SFAZ in Very High Risk areas	NPWS		RFS	[1718] [1819] [1920] [20	021] [2122]
	14	Deda Nivel Valley		riaman octionicili	i residential	i idzaru Neducijori	24	Monitor/maintain FCNSW SFAZ in Very High Risk area	FCNSW		NPWS;RFS	[1718] [1819] [1920] [20: [1718] [1819] [1920] [20:	
						Preparedness	33 20	Monitor/maintain Private APZ Very High Risk areas Inspect and Maintain Fire Trails	Private CL;LGA	+	RFS	[1718] [1819] [1920] [20: [1718] [1819] [1920] [20:	
						Community Education	25	Community meetings in VH Risk areas prior to BFDP	RFS		CL;LGA;NPWS;FRNSW;Private;FCNSW	[1819] [20	021]
	13	Ridge Road/Corunna/Punkella		Human Settlement	Residential	Hazard Reduction	21 24	Monitor/maintain private SFAZ in VH Risk area  Monitor/maintain FCNSW SFAZ in Very High Risk area	Private FCNSW	+	RFS NPWS;RFS	[1718] [1819] [1920] [20 [1718] [1819] [1920] [20	
	13	rago road/oblaman unicila		aaii ootteiliellt	coldonidal	i idzaru Neducijori	33	Monitor/maintain Private APZ Very High Risk areas	Private	1	RFS	[1718] [1819] [1920] [20	
						Preparedness	20	Inspect and Maintain Fire Trails	CL;LGA		CI LOA NEWS TOWN	[1718] [1819] [1920] [20	021] [2122]
						Community Education	25 17	Community meetings in VH Risk areas prior to BFDP  Monitor/maintain LGA APZs in Very High risk areas	RFS LGA	+	CL;LGA;NPWS;FRNSW;Private;FCNSW	[1819] [20. [1718] [1819] [1920] [20.	
							18	Monitor/maintain TI CL APZ in Very High risk areas	CL	<u> </u>		[1718] [1819] [1920] [20	
		N		Humer Craff	Desident 1		19	Monitor/maintain LGA SFAZ in Very High Risk Area	LGA		RFS	[1718] [1819] [1920] [20	021] [2122]
	14	Nerrigundah village		Human Settlement	Residential	Hazard Reduction	21 24	Monitor/maintain private SFAZ in VH Risk area  Monitor/maintain FCNSW SFAZ in Very High Risk area	Private FCNSW	+	RFS NPWS;RFS	[1718] [1819] [1920] [20: [1718] [1819] [1920] [20:	
							26	Monitor/maintain TI CL SFAZ in VH risk areas	CL		FRNSW;RFS	[1819] [1920] [20	021] [2122]
						Decreed	33	Monitor/maintain Private APZ Very High Risk areas	Private		RFS	[1718] [1819] [1920] [20	
			1			Preparedness Community Education	20 25	Inspect and Maintain Fire Trails  Community meetings in VH Risk areas prior to BFDP	CL;LGA RFS	1	CL;LGA;NPWS;FRNSW;Private;FCNSW	[1718] [1819] [1920] [20 [1819] [20	
							17	Monitor/maintain LGA APZs in Very High risk areas	LGA		,,,,,,	[1718] [1819] [1920] [20	021] [2122]
							18 19	Monitor/maintain TI CL APZ in Very High risk areas  Monitor/maintain LGA SFAZ in Very High Risk Area	CL LGA	+	RFS	[1718] [1819] [1920] [20: [1718] [1819] [1920] [20:	
	15	Nelligen		Human Settlement	Residential	Hazard Reduction	21	Monitor/maintain LGA SFAZ in Very High Risk Area  Monitor/maintain private SFAZ in VH Risk area	LGA Private	+	RFS RFS	[1718] [1819] [1920] [20:	
		-					24	Monitor/maintain FCNSW SFAZ in Very High Risk area	FCNSW		NPWS;RFS	[1718] [1819] [1920] [20	021] [2122]
							26 33	Monitor/maintain TI CL SFAZ in VH risk areas  Monitor/maintain Private APZ Very High Risk areas	CL Private	<del> </del>	FRNSW;RFS RFS	[1819] [1920] [20 [1718] [1819] [1920] [20	
						Preparedness	20	Inspect and Maintain Fire Trails	CL;LGA	1	NF O	[1718] [1819] [1920] [20	
						Community Education	25	Community meetings in VH Risk areas prior to BFDP	RFS		CL;LGA;NPWS;FRNSW;Private;FCNSW	[1819] [20	021]
							17 19	Monitor/maintain LGA APZs in Very High risk areas  Monitor/maintain LGA SFAZ in Very High Risk Area	LGA LGA	+	RFS	[1718] [1819] [1920] [20 [1718] [1819] [1920] [20	
	16	Long Beach		Human Settlement	Residential	Hazard Reduction	21	Monitor/maintain LGA SFAZ in Very High Risk Area  Monitor/maintain private SFAZ in VH Risk area	Private	1	RFS	[1718] [1819] [1920] [20	
							33	Monitor/maintain Private APZ Very High Risk areas	Private		RFS	[1718] [1819] [1920] [20	021] [2122]
	-		-	-		Preparedness	20 21	Inspect and Maintain Fire Trails  Monitor/maintain private SFAZ in VH Risk area	CL;LGA Private	-	RFS	[1718] [1819] [1920] [20 [1718] [1819] [1920] [20	
1	1 1		ı	1	i	į.	- 41	monitor/maintain private of AZ in VII Nisk area	i iivate	1	1 14 0		1 [4:44]

Company	17	Currowan	Human Settlement	Residential	Hazard Reduction		onitor/maintain FCNSW SFAZ in Very High Risk area Monitor/maintain Private APZ Very High Risk areas	FCNSW Private	NPWS;RFS RFS	[1718] [1819] [1920] [2021] [2122] [1718] [1819] [1920] [2021] [2122]
Description					Preparedness				, KFS	
March   Marc					Community Education				CL;LGA;NPWS;FRNSW;Private;FCNSW	
Description					<del>                                   </del>				RFS	
Description	18	Lilli Pilli/Malua Bay Residential	Human Settlement	Residential	Hazard Reduction	21	Monitor/maintain private SFAZ in VH Risk area			
Barting					<u>-</u>					
Company   Comp						33	Monitor/maintain Private APZ Very High Risk areas	Private	RFS	[1718] [1819] [1920] [2021] [2122]
March   Control   March   Ma	19	Carroll College	Human Settlement	Special Fire Protection	Hazard Reduction					
Company   Comp	15	Gallon Gonege	Tiaman ootiomon	opedial Fire Froteodori	Preparedness					
Material Spicial Control Control	20	Surfside Child Care Centre	Human Settlement	Special Fire Protection						
Process   Proc	24	N # : I		0 :15: 5 : "			1 3 7 3			
March Section   March Sectio	21	Northside Long Day Care Centre	Human Settlement	Special Fire Protection		31 De	velop Emergency Management Plan for VH Risk area			[1718] [1819] [1920] [2021] [2122]
1					Hazard Reduction					
Part	22	Cullendalla Caravan Park	Human Settlement	Special Fire Protection	Tidzara readottori	33	Monitor/maintain Private APZ Very High Risk areas	Private	RFS	[1718] [1819] [1920] [2021] [2122]
Part   March   Company										
Company   Comp					Preparedness				RFS	
Marcolly North Earth on Ford   North Control					Hazard Reduction				,	[1819] [1920] [2021] [2122]
March   Marc	23	Lakesea	Human Settlement	Special Fire Protection	Ignition Management					
Management   Man								Private	RFS	
Authorities					Hazard Reduction					
Table	24	Murramarang Beachfront Nature Resort	Human Settlement	Special Fire Protection	Ignition Management		, ,			
Accordance   Color   Processor   Color   Pro							velop Emergency Management Plan for VH Risk area			[1718] [1819] [1920] [2021] [2122]
March Greater Fro.	25	Barlings Beach Caravan Park	Human Settlement	Special Fire Protection						
Processor   Proc					Hazard Reduction	33	Monitor/maintain Private APZ Very High Risk areas	Private	RFS	[1718] [1819] [1920] [2021] [2122]
December 1998   Section of Processing State and P	26	River Haven Caravan Park	Human Settlement	Special Fire Protection			3 1 7 3			
Process   Proc										
Proceedings	27	Broulee Caravan Park	Human Settlement	Special Fire Protection	Ignition Management	32	Manage use of open fires in Very High risk areas	Private	RFS	[1718] [1819] [1920] [2021] [2122]
Proceedings   Proceedings   Procedings   P	<del>                                     </del>				i i					
March Schools   March School	28	Beachcomber Holiday Park	Human Settlement	Special Fire Protection		29	Monitor/maintain APZs on NP in High Risk areas	NPWS		[1718] [1819] [1920] [2021] [2122]
Mythy Epi Carry Group   Method States   Meth	20	Bederiooniber Floriday Fank	Tidinali octionicit	Openial File Fioleogon						
Pagestrate   Pag									Nr3	
Page	29	Mystery Bay Camp Ground	Human Settlement	Special Fire Protection						
Description   Property   Proper					1 ' 1				RFS	
Mounte for Entered   Mount   Mounte	30	Eurobodalla Regional Botanic Gardens	Human Settlement	Special Fire Protection		24 M	onitor/maintain FCNSW SFAZ in Very High Risk area	FCNSW	,	[1718] [1819] [1920] [2021] [2122]
Monowhole days					Preparedness					<del></del>
Part	31	Maranatha Lodge	Human Settlement	Special Fire Protection	Hazard Reduction				N 0	
Particular Processor					Preparedness				RFS	
Proceedings	22	Dolmany Patirament Village	Human Sattlement	Cassial Fire Protection	Hazard Reduction				RFS	
Poster   P	32	Daimeny Retirement Village	Human Settlement	Special File Protection		33	Monitor/maintain Private APZ Very High Risk areas			[1718] [1819] [1920] [2021] [2122]
Special Family Course Creek   Human Settlemen   Special Family Course Creek   Special Family C										
Second	33	Dozoachen Community Couria Creek	Human Settlement	Special Fire Protection	Hazard Reduction			Private	RFS	[1718] [1819] [1920] [2021] [2122]
Composition		Dozogonon community count creek	Tidinali octionicit	opedial File Froteodori						
Number Residential   Personal Congress   Per					riepaieuliess				N O	
Part   Code   Part					Hannel Dadwating	00	" / ' · · · · NDMO 0547: W II: I D: I		DE0	[1718] [1819] [1920] [2021] [2122]
Proceedings	34	Congo	Human Settlement	Residential	Hazaru Reduction				RFS	
Special Flag Floridation   Special Floridation   Special Flag Floridation									RFS	[1718] [1819] [1920] [2021] [2122]
Particular Selforment   Special Fire Protection   Particular Selforment   Particular S									RES	
The Matter Aged Card   Human Settlement   Special Fire Protection   Fire Protectio	35	Island View Caravan Park	Human Settlement	t Special Fire Protection	Ignition Management	35	Manage use of open fires in High risk areas	NPWS	RFS	[1718] [1819] [1920] [2021] [2122]
Project   Proj										[1718] [1819] [1920] [2021] [2122]
Author   Special Per Protection   Special Fire Protection   Special	36	The Manor Aged Care	Human Settlement	Special Fire Protection					RFS	[1718] [1819] [1920] [2021] [2122]
Project   Proj	37	Opal Aged Care (Edgewood Park)	Human Settlement	Special Fire Protection		27	Monitor/maintain Private APZ High Risk areas			
Montportmarker   Mont		* * * * * * * * * * * * * * * * * * * *								
Mago						17	Monitor/maintain LGA APZs in Very High risk areas	LGA	, , , , , , , , , , , , , , , , , , , ,	[1718] [1819] [1920] [2021] [2122]
Residential   Human Settlement					<u> </u>				RES	
26   Monitorimanianian TiCL SFAZ in VH risk areas	38	Mogo	Human Settlement	Residential	Hazard Reduction	21	Monitor/maintain private SFAZ in VH Risk area	Private	RFS	[1718] [1819] [1920] [2021] [2122]
Septiment   Sept										[1718] [1819] [1920] [2021] [2122]
Preparedness   20   Inspect and Maintain Fire Tails   C.L.CA   C										
Hazard Reduction   Hazard Redu						20	Inspect and Maintain Fire Trails	CL;LGA		[1718] [1819] [1920] [2021] [2122]
Community Education   25   Community meetings in VHz in its areas prior in star areas   C.	39	Bingie/Meringo	Human Settlement	Residential						
August   Pollwombra   Pollwom						25 (	Community meetings in VH Risk areas prior to BFDP	RFS		[1819] [2021]
Pollwombra   Human Settlement   Hazard Reduction										[1718] [1819] [1920] [2021] [2122]
Human Settlement   Human Settlement   Human Settlement   Hazard Reduction   Fire Protection   Hazard Reduction   Special Fire Protection   Hazard Reduction   Fire Protection   Hazard Reduction   Fire Protection   Hazard Reduction   Fire Protection   Hazard Reduction   Hazard Reduction   Fire Protection   Hazard Reduction   Fir					-				RFS	[1718] [1819] [1920] [2021] [2122] [1718] [1819] [1920] [2021] [2122]
Preparedness   Propertion   Propert	40	Pollwombra	Human Settlement	Residential	Hazard Reduction	21	Monitor/maintain private SFAZ in VH Risk area	Private	RFS	[1718] [1819] [1920] [2021] [2122]
Malabar/Garland Town/Racetrack					-					
Human Settlement   Human Settl						33	Monitor/maintain Private APZ Very High Risk areas	Private		[1718] [1819] [1920] [2021] [2122]
Human Settlement   Human Settl					Preparedness				DEC	
1	41	Malahar/Garland Town/Pacetrock	Lluman Cattlement	Residential	Hazard Reduction			Private	RFS	[1718] [1819] [1920] [2021] [2122]
Human Settlement   Special Fire Protection   Human Settlement   Human Settlement   Human Settlement   Special Fire Protection   Hazard Reduction   Hazard Reduc	41	maiabai/Gailallu Towii/Nacettack	numan settlement	residential	Drongradness		Monitor/maintain Private APZ Very High Risk areas		RFS	[1718] [1819] [1920] [2021] [2122]
42 Old Mogo Town Human Settlement 4 Per Protection 5 Pecial Fire Protection 4 Protection 4 Protection 5 Protection 5 Protection 5 Protection 6 Protection 6 Protection 6 Protection 7 Protection 7 Protection 7 Protection 8 Protection 9 Private 9 Pr									RFS	[1718] [1819] [1920] [2021] [2122] [1718] [1819] [1920] [2021] [2122]
Ignition Management 32   Manage use of open fires in Very High for Ver	42	Old Mogo Town	Human Settlement	Special Fire Protection		33	Monitor/maintain Private APZ Very High Risk areas	Private	RFS	[1718] [1819] [1920] [2021] [2122]
43 Mono 700 Human Settlement Special Fire Protection Hazard Reduction 27 Monitor/maintain Private APZ High Risk areas Private RFS [1718] [1819] [1920] [2021] [2122]		· I								
Preparedness   31   Develop Emergency Management Plan for VH Risk area   Private   RFS   [1718]   [1819]   [1920]   [2021]   [2122]	43	Mogo Zoo	Human Sattlement	Special Fire Protection		27	Monitor/maintain Private APZ High Risk areas	Private	RFS	[1718] [1819] [1920] [2021] [2122]
	70	110g0 200	numan oetuenent	5p00.0.1 110 1 101000011	Preparedness	31 De	velop Emergency Management Plan for VH Risk area	Private	RFS	[1718] [1819] [1920] [2021] [2122]

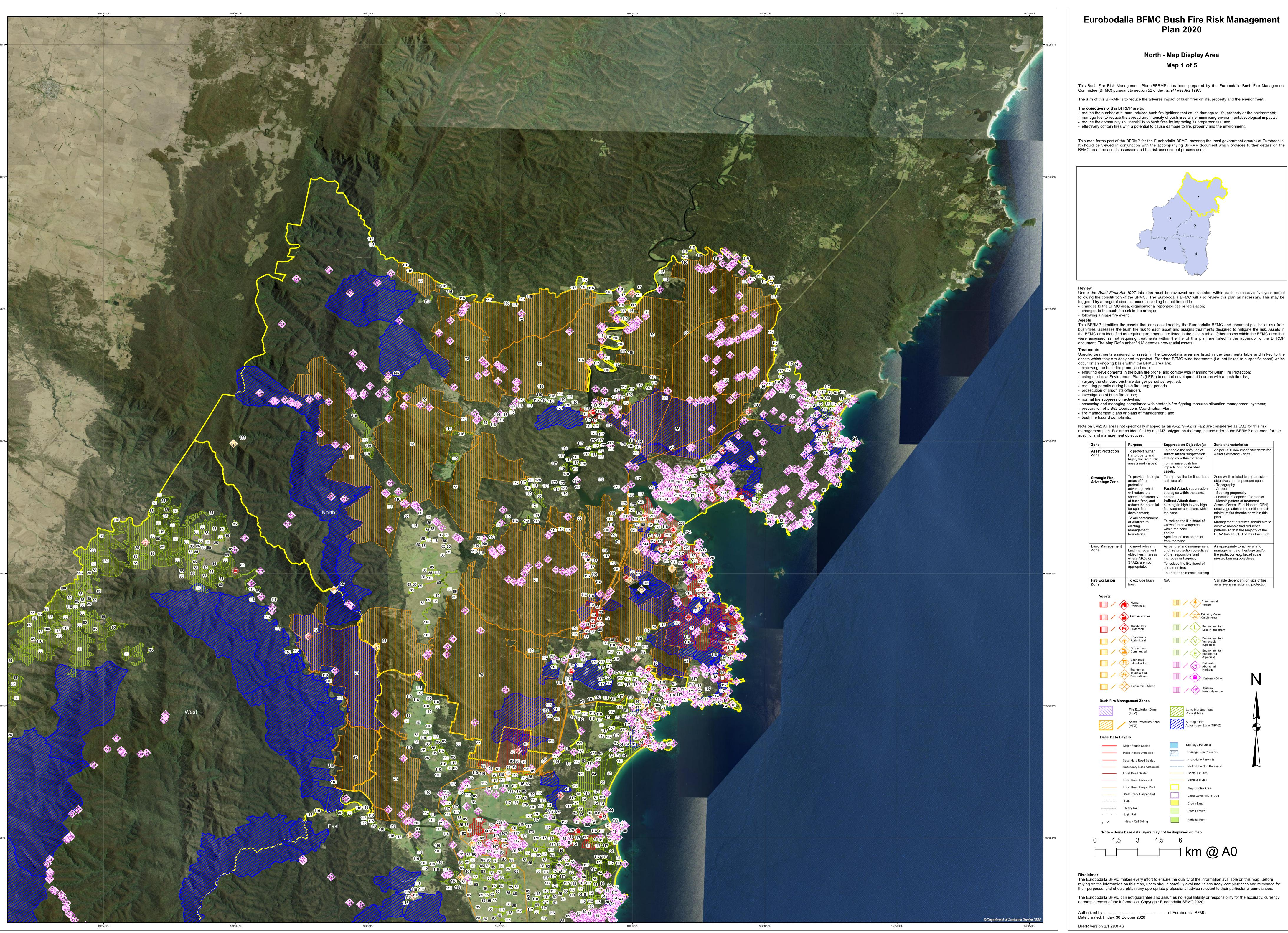
2A (Very High)

Mary State	44	North Head (Moruya) Campground	Human Settlement	Special Fire Protection	Ignition Management	32	Manage use of open fires in Very High risk areas	Private		RFS	[1718]	1819] [	1920] [7	2021]
Part	44	ivorum read (wordya) Campground	numan Settlement	Special File Protection	Preparedness	31	Develop Emergency Management Plan for VH Risk area		1	RFS	[1718]	1819] [	1920] [2	2021]
Part					Community Education				+	CL;LGA;NPWS;FKNSW;Private;FCNSW				
March   Marc						18	Monitor/maintain TI CL APZ in Very High risk areas	CL			[1718]	1819] [	1920] [2	2021]
Manual Separate	45	Kianga	Human Settlement	Residential	Hazard Reduction				<del>                                     </del>		<u> </u>			
Part									+					
Management   Man					D :	33	Monitor/maintain Private APZ Very High Risk areas	Private			[1718]	1819] [	1920] [2	2021]
Part		+			Preparedness									
Mathematical Registration   Property   Pro											[]			
Part	46	North Narooma	Human Settlement	Pacidential	Hazard Reduction				1			.0.0]	.020] [2	
Part	40	Notui Natoonia	Human Settlement	Residential					+					
Part   Mark   Part						33	Monitor/maintain Private APZ Very High Risk areas	Private		RFS		, .	, .	2021]
Marcel Park   Marcel Calester   Marcel Caleste										CI ·I GA·NPWS·FRNSW·Private·FCNSW				
March State					Community Education					CL,LOA,NI WO,I KNOW,I IIVate,I GNOW				
Property of the control of the con	47		II Calliana at	Desidential										
Property of the content of the con	47	Maioneys Beach	Human Settlement	Residential	Hazard Reduction				+	RFS				
Manufacture						33	Monitor/maintain Private APZ Very High Risk areas	Private		RFS	[1718]			
Mart Rig Section   Mart Rig Se										CL.L.CA.NDWS.FDNSW.Drivete.FCNSW	1 1			
Part					Community Education				+					
Cong Conground	48	Malua Bay Environmental Living	Human Settlement	Residential	Hazard Reduction	24	Monitor/maintain FCNSW SFAZ in Very High Risk area			NPWS;RFS				2021]
Part   Property   Part   Property   Part   Property   Part   Part   Property   Part   Part					Prenaredness					RFS				
Commence   Commence													1920] [2	
March Bearing   March Bearin	49	Congo Campground	Human Settlement	Special Fire Protection									.020] [2	
Caper Content From Section Section   Section Section Section   Section Section Section   Section Sec	+						1 3 7 3		+					
March March March   March March March   Ma	50	Dolphin Beach Easts Caravan Park	Human Settlement	Special Fire Protection	Ignition Management	32	Manage use of open fires in Very High risk areas	Private		RFS	[1718]	1819] [	1920] [2	2021]
Math the of Company of Many Services   Ser	+								<del> </del>	RFS				
Comment products   Comment   Comme	51	North Head Campground	Human Settlement	Special Fire Protection						RFS				
Control Cont	F0	Dolmory		Infot						RFS				
Content   Cont	52	Dairrieny Exchange	Economic	inirastructure	i i				+	RFS				
Mail De De Comunity Community Comm	53	Chalet Swisse Spa	Human Settlement	Special Fire Protection		33	Monitor/maintain Private APZ Very High Risk areas	Private		RFS	[1718]	1819] [	1920] [2	2021]
Mail and Sp. Committy Center   Mail And Sp. Committed   M					Preparedness				-	RFS				
Proceedings	54	Malua Bay Community Centre	Human Settlement	Special Fire Protection	Hazard Reduction					RFS				
Function   Page   Pag					Preparedness					RFS				
Programmer   Pro	55	Eurobodalla Croatian Bocce Club	Human Settlement	Special Fire Protection	Hazard Reduction				+	RES				
Second   Control   Contr	00	Ediobodalia Giodalari Bosso Glab			Preparedness									
Page	56	Wilbur Wombat Child Care	Human Settlement	Special Fire Protection										
Part	57	Deep Ck Dam infrastructure	Economic	Infrastructure					+	RFS				
Entropment   Ent	58	Endangered Ecological Community 3	Environmental	Endangered										
Properties   Pro					Hazard Reduction									
Processor Conference   Processor Conference	59	Endangered Ecological Community 4	Environmental	Endangered	Preparedness								1920] [2	2021]
Engage   Company   Contracted   Contracted					Harand Badontina					- / / -				
Project	60	Endangered Ecological Community 6	Environmental	Endangered				*						
Projection   Project   P				-	· ·	42	Identify post fire remedial measures	Private;RFS			1	1819] [	1920] [2	2021]
Private Private   Private Private   Private	61	Endangered Ecological Community 10	Environmental	Endangered			71							
Transmission line North MOA   Coronic   Principle   February   F	62	Threatened enecies found 1									I 1 f			
Management   Man		Tilleaterieu species fauria 1	Environmental	Endangered						NPWS		1819] [	1920] [2	
Process		Tilleaterieu species rauria T	Environmental	Endangered		42 43	Identify post fire remedial measures Protect species during operations	Private;RFS CA;NPWS	Davis and arite	*** ***	1	1819] [	1920] [2	
Badap State Forest - native forest   Economic Commental Forest	63				Preparedness	42 43 44	Identify post fire remedial measures Protect species during operations Monitor and Maintain vegetation clearances	Private;RFS CA;NPWS Other		*** ***	]	1819] [ 1819] [	1920] [2 1920] [2	2021]
Description   Commercial Forest   Commercial Forest   Commercial Forest   Economic   Ec		Transmission line - North MDA	Economic	Infrastructure	Preparedness Hazard Reduction	42 43 44 45 44	Identify post fire remedial measures Protect species during operations Monitor and Maintain vegetation clearances Maintain APZs for infrastructure Monitor and Maintain vegetation clearances	Private;RFS CA;NPWS Other Other Other	Power authority Power authority	*** ***		1819] [ 1819] [ 1819] [ 1819] [	1920] [2 1920] [2 1920] [2 1920] [2	2021] 2021] 2021]
Heart Robuston   Economic   Eco	64	Transmission line - North MDA  Transmission lines - South	Economic Economic	Infrastructure Infrastructure	Preparedness  Hazard Reduction  Hazard Reduction	42 43 44 45 44 45	Identify post fire remedial measures Protect species during operations Monitor and Maintain vegetation clearances Maintain APZs for infrastructure Monitor and Maintain vegetation clearances Maintain APZs for infrastructure	Private;RFS CA;NPWS Other Other Other Other	Power authority Power authority	LGA;RFS;FCNSW		1819] [ 1819] [ 1819] [ 1819] [ 1819] [	1920]     [2       1920]     [2       1920]     [2       1920]     [2       1920]     [2       1920]     [2	2021] 2021] 2021] 2021]
Poster   P	64	Transmission line - North MDA  Transmission lines - South	Economic Economic	Infrastructure Infrastructure	Preparedness  Hazard Reduction  Hazard Reduction  Ignition Management	42 43 44 45 44 45 36 38	Identify post fire remedial measures Protect species during operations Monitor and Maintain vegetation clearances Maintain APZs for infrastructure Monitor and Maintain vegetation clearances Maintain APZs for infrastructure Operate fire towers Inspect and Maintain Fire Trails	Private;RFS CA;NPWS Other Other Other Other FCNSW OTHER OTHE	Power authority Power authority	LGA;RFS;FCNSW  NPWS CL;LGA;NPWS;Private;RFS		1819] [ 1819] [ 1819] [ 1819] [ 1819] [ 1819] [ 1819] [	1920] [2 1920] [2 1920] [2 1920] [2 1920] [2 1920] [2 1920] [2	2021] 2021] 2021] 2021] 2021] 2021]
Propagations   Prop	64 65	Transmission line - North MDA  Transmission lines - South  Badja State Forest - native forest	Economic Economic Economic	Infrastructure Infrastructure Commercial Forests	Preparedness Hazard Reduction Hazard Reduction Ignition Management Preparedness	42 43 44 45 44 45 36 38 37	Identify post fire remedial measures Protect species during operations Monitor and Maintain vegetation clearances Maintain APZs for infrastructure Monitor and Maintain vegetation clearances Maintain APZs for infrastructure Operate fire towers Inspect and Maintain Fire Trails Maintain SFAZ on adjacent lands	Private;RFS CA;NPWS Other Other Other Other FCNSW OTHER OTHE	Power authority Power authority	LGA;RFS;FCNSW  NPWS CL;LGA;NPWS;Private;RFS FCNSW		1819] [ 1819] [ 1819] [ 1819] [ 1819] [ 1819] [ 1819] [ 1819] [	1920] [2 1920] [2 1920] [2 1920] [2 1920] [2 1920] [2 1920] [2 1920] [2	2021] 2021] 2021] 2021] 2021] 2021] 2021]
Bodala State Forest - native forest   Economic   Spinton Management   39   Monitor and maintems FAZ   F(NSW   RFS   1819)   [1930]   [2021]   [20	64 65	Transmission line - North MDA  Transmission lines - South  Badja State Forest - native forest	Economic Economic Economic	Infrastructure Infrastructure Commercial Forests	Preparedness Hazard Reduction Hazard Reduction Ignition Management Preparedness Hazard Reduction	42 43 44 45 44 45 36 38 37 39	Identify post fire remedial measures Protect species during operations Monitor and Maintain vegetation clearances Maintain APZs for infrastructure Monitor and Maintain vegetation clearances Maintain APZs for infrastructure Coperate fire towers Inspect and Maintain Fire Trails Maintain SFAZ on adjacent lands Monitor and maintain SFAZ	Private;RFS CA;NPWS Other Other Other Other Other FCNSW FCNSW Private;RFS FCNSW	Power authority Power authority	LGA;RFS;FCNSW  NPWS CL;LGA;NPWS;Private;RFS FCNSW RFS		1819] [ 1819] [ 1819] [ 1819] [ 1819] [ 1819] [ 1819] [ 1819] [ 1819] [	1920] [2 1920] [2 1920] [2 1920] [2 1920] [2 1920] [2 1920] [2 1920] [2 1920] [2	2021] 2021] 2021] 2021] 2021] 2021] 2021] 2021]
Commercial Forest   Commercial Forest   Economic   Commercial Forest   Figure   Fi	64 65	Transmission line - North MDA  Transmission lines - South  Badja State Forest - native forest	Economic Economic Economic	Infrastructure Infrastructure Commercial Forests	Preparedness Hazard Reduction Hazard Reduction Ignition Management Preparedness Hazard Reduction Ignition Management	42 43 44 45 44 45 36 38 37 39 36 38	Identify post fire remedial measures Protect species during operations Monitor and Maintain vegetation clearances Maintain APZs for infrastructure Monitor and Maintain vegetation clearances Maintain APZs for infrastructure Operate fire towers Inspect and Maintain Fire Trails Maintain SFAZ on adjacent lands Monitor and maintain SFAZ Operate fire towers Inspect and Maintain Fire Trails	Private;RFS CA;NPWS Other Other Other Other FCNSW FCNSW Private;RFS FCNSW FCNSW FCNSW FCNSW FCNSW FCNSW	Power authority Power authority	LGA;RFS;FCNSW  NPWS CL;LGA;NPWS;Private;RFS FCNSW RFS NPPVS CL;LGA;NPWS;Private;RFS		1819] [ 1819] [ 1819] [ 1819] [ 1819] [ 1819] [ 1819] [ 1819] [ 1819] [ 1819] [ 1819] [ 1819] [	1920   2 1920   2	2021] 2021] 2021] 2021] 2021] 2021] 2021] 2021] 2021] 2021]
Bolato Slate Forest - native forest   Economic   Commercial Forest   Economic   Economic   Commercial Forest   Economic   Economi	64 65 66	Transmission line - North MDA  Transmission lines - South  Badja State Forest - native forest  Benandarah State Forest - native forest	Economic Economic Economic Economic	Infrastructure Infrastructure Commercial Forests Commercial Forests	Preparedness Hazard Reduction Hazard Reduction Ignition Management Preparedness Hazard Reduction Ignition Management Preparedness	42 43 44 45 45 36 38 37 39 36 38 37	Identify post fire remedial measures Protect species during operations Monitor and Maintain vegetation clearances Maintain APZs for infrastructure Monitor and Maintain vegetation clearances Maintain APZs for infrastructure Operate fire towers Inspect and Maintain Fire Trails Maintain SFAZ on adjacent lands Monitor and maintain SFAZ Operate fire towers Inspect and Maintain SFAZ Maintain SFAZ on adjacent lands Monitor and maintain SFAZ Operate fire towers Inspect and Maintain Fire Trails Maintain SFAZ on adjacent lands	Private;RFS CA;NPWS Other Other Other Other Other FCNSW FCNSW FCNSW Private;RFS FCNSW Private;RFS	Power authority Power authority	LGA;RFS;FCNSW  NPWS  CL;LGA;NPWS;Private;RFS FCNSW RFS NPWS CL;LGA;NPWS;Private;RFS FCNSW		1819] [ 1819] [ 1819] [ 1819] [ 1819] [ 1819] [ 1819] [ 1819] [ 1819] [ 1819] [ 1819] [ 1819] [ 1819] [ 1819] [ 1819] [ 1819] [	1920] 2 1920] 2	[2021] [2021] [2021] [2021] [2021] [2021] [2021] [2021] [2021] [2021] [2021] [2021]
Description   Commercial Forest   Commercial Forest   Preparandness   Section   Sect	64 65 66	Transmission line - North MDA  Transmission lines - South  Badja State Forest - native forest  Benandarah State Forest - native forest	Economic Economic Economic Economic	Infrastructure Infrastructure Commercial Forests Commercial Forests	Preparedness Hazard Reduction Hazard Reduction Ignition Management Preparedness Hazard Reduction Ignition Management Preparedness Hazard Reduction Ignition Management Ignition Management Ignition Management	42 43 44 45 44 45 36 38 37 39 36 38 37 39 36 38 37	Identify post fire remedial measures Protect species during operations Monitor and Maintain vegetation clearances Maintain APZs for infrastructure Monitor and Maintain vegetation clearances Maintain APZs for infrastructure Operate fire towers Inspect and Maintain Fire Trails Maintain SFAZ on adjacent lands Monitor and maintain SFAZ Operate fire towers Inspect and Maintain Fire Trails Maintain SFAZ on adjacent lands Monitor and maintain SFAZ Operate fire towers Inspect and Maintain Fire Trails Maintain SFAZ on adjacent lands Monitor and maintain SFAZ Operate fire towers	Private;RFS CA;NPWS Other Other Other Other Other FCNSW FCNSW Private;RFS FCNSW	Power authority Power authority	LGA;RFS;FCNSW  NPWS CL;LGA;NPWS;Private;RFS FCNSW RFS NPWS CL;LGA;NPWS;Private;RFS FCNSW RFS NPWS RFS NPWS RFS NPWS		1819] [ 1819] [	1920    2   2   1920    2   2   2   2   2   2   2   2   2	2021] 2021]
Hazard Reduction   37   Maintan SFAZ on adjacent lands   Private RFS   FONSW   [189] (1902) [2021]   [1902] (2021]   [1902]	64 65 66 67	Transmission line - North MDA  Transmission lines - South  Badja State Forest - native forest  Benandarah State Forest - native forest  Bodalla State Forest - native forest	Economic Economic Economic Economic Economic	Infrastructure Infrastructure Commercial Forests Commercial Forests Commercial Forests	Preparedness Hazard Reduction Hazard Reduction Ignition Management Preparedness Hazard Reduction Ignition Management Preparedness Hazard Reduction Ignition Management Ignition Management Preparedness	42 43 44 45 45 36 38 37 39 36 38 37 39 36 38 37 39	Identify post fire remedial measures Protect species during operations Monitor and Maintain vegetation clearances Maintain APZs for infrastructure Monitor and Maintain vegetation clearances Maintain APZs for infrastructure Operate fire towers Inspect and Maintain Fire Trails Maintain SFAZ on adjacent lands Monitor and maintain SFAZ Operate fire towers Inspect and Maintain Fire Trails Maintain SFAZ on adjacent lands Monitor and maintain SFAZ Operate fire towers Inspect and Maintain Fire Trails Maintain SFAZ on adjacent lands Monitor and maintain SFAZ Operate fire towers Inspect and Maintain Fire Trails	Private;RFS CA;NPWS Other Other Other Other Other FCNSW FCNSW FCNSW Private;RFS FCNSW	Power authority Power authority	LGA;RFS;FCNSW  NPWS CL;LGA;NPWS;Private;RFS FCNSW RFS NPWS CL;LGA;NPWS;Private;RFS FCNSW RFS L;LGA;NPWS;Private;RFS NPWS CL;LGA;NPWS;Private;RFS		1819] [ 1819] [	1920    22   1920    23   1920    24   1920    25   1920    26   1920    27   192	2021] 2021]
Preparedness   38   Inspect and Maintain Fire Trails   FCNSW   CLLGANPWS-Private RFS   [1819] [1920] [2021]	64 65 66 67	Transmission line - North MDA  Transmission lines - South  Badja State Forest - native forest  Benandarah State Forest - native forest  Bodalla State Forest - native forest	Economic Economic Economic Economic Economic	Infrastructure Infrastructure Commercial Forests Commercial Forests Commercial Forests	Preparedness Hazard Reduction Hazard Reduction Ignition Management Preparedness Hazard Reduction Ignition Management Preparedness Hazard Reduction Ignition Management Preparedness Ignition Management Preparedness Ignition Management	42 43 44 45 45 46 36 38 37 39 36 38 37 39 36 38 37 39 36 38	Identify post fire remedial measures Protect species during operations Monitor and Maintain vegetation clearances Maintain APZs for infrastructure Monitor and Maintain vegetation clearances Maintain APZs for infrastructure Operate fire towers Inspect and Maintain Fire Trails Maintain SFAZ on adjacent lands Monitor and maintain SFAZ Operate fire towers Inspect and Maintain Fire Trails Maintain SFAZ on adjacent lands Monitor and maintain SFAZ Operate fire towers Inspect and Maintain Fire Trails Maintain SFAZ on adjacent lands Monitor and maintain SFAZ Operate fire towers Inspect and Maintain Fire Trails Operate fire towers Inspect and Maintain Fire Trails	Private;RFS CA;NPWS Other Other Other Other Other FCNSW FCNSW Private;RFS FCNSW	Power authority Power authority	LGA;RFS;FCNSW  NPWS  CL;LGA;NPWS;Private;RFS FCNSW RFS NPWS CL;LGA;NPWS;Private;RFS FCNSW RFS NPWS CL;LGA;NPWS;Private;RFS NPWS CL;LGA;NPWS;Private;RFS NPWS		1819] [ 1819] [	1920    1920	[2021] [2
Hazard Reduction   ST   Maintain SFAZ on adjacent lands   Private, FFS   FCNSW   [1819]   1920    2021   1   1   1   1   1   1   1   1   1	64 65 66 67 68	Transmission line - North MDA  Transmission lines - South  Badja State Forest - native forest  Benandarah State Forest - native forest  Bodalla State Forest - native forest  Bolaro State Forest - native forest	Economic Economic Economic Economic Economic Economic	Infrastructure Infrastructure Commercial Forests Commercial Forests Commercial Forests Commercial Forests	Preparedness Hazard Reduction Hazard Reduction Ignition Management Preparedness Hazard Reduction Ignition Management Preparedness Hazard Reduction Ignition Management Preparedness Ignition Management Preparedness Ignition Management Preparedness Hazard Reduction	42 43 44 45 45 36 38 37 39 36 38 37 39 36 38 37 39 36 38 37	Identify post fire remedial measures Protect species during operations Monitor and Maintain vegetation clearances Maintain APZs for infrastructure Monitor and Maintain vegetation clearances Maintain APZs for infrastructure Operate fire towers Inspect and Maintain Fire Trails Maintain SFAZ on adjacent lands Monitor and maintain SFAZ Operate fire towers Inspect and Maintain Fire Trails Maintain SFAZ on adjacent lands Monitor and maintain Fire Trails Maintain SFAZ on adjacent lands Monitor and maintain Fire Trails Monitor and maintain Fire Trails Operate fire towers Inspect and Maintain Fire Trails	Private;RFS  CA;NPWS  Other  Other  Other  Other  Other  Other  FCNSW  FCNSW  Private;RFS  FCNSW  Private;RFS  FCNSW  FCNSW  Private;RFS  FCNSW  FCNSW  Private;RFS  FCNSW	Power authority Power authority	LGA;RFS;FCNSW  NPWS CL;LGA;NPWS;Private;RFS FCNSW RFS NPWS CL;LGA;NPWS;Private;RFS FCNSW RFS FCNSW RFS NPWS CL;LGA;NPWS;Private;RFS NPWS CL;LGA;NPWS;Private;RFS NPWS CL;LGA;NPWS;Private;RFS NPWS CL;LGA;NPWS;Private;RFS		1819] [ 1819] [	1920    22   1920    2   192	[2021] [2
Preparedness   38   Inspect and Maintain Fire Trails   FCNSW   CLLGANPWS_Private,RFS   199   1920   2021   2021	64 65 66 67 68	Transmission line - North MDA  Transmission lines - South  Badja State Forest - native forest  Benandarah State Forest - native forest  Bodalla State Forest - native forest  Bolaro State Forest - native forest	Economic Economic Economic Economic Economic Economic	Infrastructure Infrastructure Commercial Forests Commercial Forests Commercial Forests Commercial Forests	Preparedness Hazard Reduction Hazard Reduction Ignition Management Preparedness Hazard Reduction Ignition Management Preparedness Hazard Reduction Ignition Management Preparedness Ignition Management Preparedness Ignition Management Preparedness Hazard Reduction Ignition Management Preparedness Hazard Reduction Ignition Management	42 43 44 45 45 46 36 38 37 39 36 38 37 39 36 38 37 39 36 38 37 39 36 38 37 39 36 38 37 39 36 38 38 38 38 38 38 38 38 38 38 38 38 38	Identify post fire remedial measures Protect species during operations Monitor and Maintain vegetation clearances Maintain APZs for infrastructure Monitor and Maintain vegetation clearances Maintain APZs for infrastructure Operate fire towers Inspect and Maintain Fire Trails Maintain SFAZ on adjacent lands Monitor and maintain SFAZ Operate fire towers Inspect and Maintain Fire Trails Maintain SFAZ on adjacent lands Monitor and maintain SFAZ Operate fire towers Inspect and Maintain Fire Trails Monitor and maintain SFAZ Operate fire towers Inspect and Maintain Fire Trails Maintain SFAZ on adjacent lands Operate fire towers	Private;RFS  CA;NPWS  Other  Other  Other  Other  Other  Other  FCNSW  FCNSW  Private;RFS  FCNSW  FCNSW  Private;RFS  FCNSW  FCNSW  FCNSW  Private;RFS  FCNSW	Power authority Power authority	LGA;RFS;FCNSW  NPWS  CL;LGA;NPWS;Private;RFS FCNSW RFS NPWS CL;LGA;NPWS;Private;RFS FCNSW RFS FCNSW RFS NPWS CL;LGA;NPWS;Private;RFS NPWS CL;LGA;NPWS;Private;RFS NPWS CL;LGA;NPWS;Private;RFS NPWS NPWS NPWS NPWS NPWS NPWS		1819] [ 1819] [	1920    22   1920    2   192	[2021] [2
Commercial Forest	64 65 66 67 68 69	Transmission line - North MDA  Transmission lines - South  Badja State Forest - native forest  Benandarah State Forest - native forest  Bodalla State Forest - native forest  Bolaro State Forest - native forest  Boyne State Forest - native forest	Economic  Economic  Economic  Economic  Economic  Economic  Economic  Economic	Infrastructure Infrastructure Commercial Forests Commercial Forests Commercial Forests Commercial Forests Commercial Forests	Preparedness Hazard Reduction Hazard Reduction Ignition Management Preparedness Hazard Reduction Ignition Management Preparedness Hazard Reduction Ignition Management Preparedness Ignition Management Preparedness Hazard Reduction Ignition Management Preparedness Hazard Reduction Ignition Management Preparedness Hazard Reduction Ignition Management	42 43 44 45 44 45 36 38 37 39 36 38 37 39 36 38 37 39 36 38 37 39 36 38 37 39 36 38 37 39 36 38 37 37 39 30 30 30 30 30 30 30 30 30 30 30 30 30	Identify post fire remedial measures Protect species during operations Monitor and Maintain vegetation clearances Maintain APZs for infrastructure Monitor and Maintain vegetation clearances Maintain APZs for infrastructure Operate fire towers Inspect and Maintain Fire Trails Maintain SFAZ on adjacent lands Monitor and maintain SFAZ Operate fire towers Inspect and Maintain Fire Trails Maintain SFAZ on adjacent lands Monitor and maintain Fire Trails Maintain SFAZ on adjacent lands Monitor and maintain Fire Trails Monitor and maintain Fire Trails Operate fire towers Inspect and Maintain Fire Trails Maintain SFAZ on adjacent lands Operate fire towers Inspect and Maintain Fire Trails Maintain SFAZ on adjacent lands Operate fire towers Inspect and Maintain Fire Trails	Private;RFS  CA;NPWS  Other  Other  Other  Other  Other  Other  FCNSW  Private;RFS  FCNSW  Private;RFS  FCNSW  FCNSW  Private;RFS	Power authority Power authority	LGA;RFS;FCNSW  NPWS CL;LGA;NPWS;Private;RFS FCNSW RFS NPWS CL;LGA;NPWS;Private;RFS FCNSW RFS NPWS CL;LGA;NPWS;Private;RFS NPWS CL;LGA;NPWS;Private;RFS NPWS CL;LGA;NPWS;Private;RFS NPWS CL;LGA;NPWS;Private;RFS FCNSW NPWS CL;LGA;NPWS;Private;RFS FCNSW NPWS		1819] [ 1819] [	1920    1920	[2021] [2
Commercial Forest   Economic   Commercial Forest   Economic   Commercial Forest   Economic   Commercial Forest   Economic   Commercial Forest   Preparedness   38   Inspect and Maintain FFT Trails   FCNSW   CL_LGA,PMVS,Private,RFS   [1819]   [1920]   [2021]   [20	64 65 66 67 68 69	Transmission line - North MDA  Transmission lines - South  Badja State Forest - native forest  Benandarah State Forest - native forest  Bodalla State Forest - native forest  Bolaro State Forest - native forest  Boyne State Forest - native forest	Economic  Economic  Economic  Economic  Economic  Economic  Economic  Economic	Infrastructure Infrastructure Commercial Forests Commercial Forests Commercial Forests Commercial Forests Commercial Forests	Preparedness Hazard Reduction Ignition Management Preparedness Ignition Management Preparedness Hazard Reduction Ignition Management Preparedness Hazard Reduction Ignition Management Preparedness Hazard Reduction Ignition Management Idaged Reduction Ignition Management	42 43 44 45 45 36 38 37 39 36 38 37 39 36 38 37 39 36 38 37 39 36 38 37 39 36 38 37 39 36 38 37 39 39 30 30 30 30 30 30 30 30 30 30 30 30 30	Identify post fire remedial measures Protect species during operations Monitor and Maintain vegetation clearances Maintain APZs for infrastructure Monitor and Maintain vegetation clearances Maintain APZs for infrastructure Operate fire towers Inspect and Maintain Fire Trails Maintain SFAZ on adjacent lands Monitor and maintain SFAZ Operate fire towers Inspect and Maintain Fire Trails Maintain SFAZ on adjacent lands Monitor and maintain Fire Trails Maintain SFAZ on adjacent lands Monitor and maintain Fire Trails Operate fire towers Inspect and Maintain Fire Trails Maintain SFAZ on adjacent lands Operate fire towers Inspect and Maintain Fire Trails Maintain SFAZ on adjacent lands Operate fire towers Inspect and Maintain Fire Trails	Private;RFS  CA;NPWS  Other  Other  Other  Other  Other  Other  Other  FCNSW  FCNSW  Private;RFS  FCNSW	Power authority Power authority	LGA;RFS;FCNSW  NPWS CL;LGA;NPWS;Private;RFS FCNSW RFS NPWS CL;LGA;NPWS;Private;RFS FCNSW RFS NPWS CL;LGA;NPWS;Private;RFS NPWS CL;LGA;NPWS;Private;RFS NPWS CL;LGA;NPWS;Private;RFS NPWS CL;LGA;NPWS;Private;RFS FCNSW NPWS CL;LGA;NPWS;Private;RFS FCNSW NPWS NPWS		1819] 1819]	1920    12   1920    2   192	2021   2021
Commercial Forest   Economic   Economic   Commercial Forest   Economic   Commercial Forest   Economic   E	64 65 66 67 68 69 70	Transmission line - North MDA  Transmission lines - South  Badja State Forest - native forest  Benandarah State Forest - native forest  Bodalla State Forest - native forest  Bolaro State Forest - native forest  Boyne State Forest - native forest  Buckenbowra State Forest - native forest	Economic  Economic  Economic  Economic  Economic  Economic  Economic  Economic  Economic	Infrastructure Infrastructure Commercial Forests Commercial Forests Commercial Forests Commercial Forests Commercial Forests Commercial Forests	Preparedness Hazard Reduction Hazard Reduction Ignition Management Preparedness Hazard Reduction Ignition Management Preparedness Hazard Reduction Ignition Management Preparedness Ignition Management Preparedness Hazard Reduction Ignition Management Preparedness	42 43 44 45 45 46 36 38 37 39 36 38 37 39 36 38 37 39 36 38 37 39 36 38 37 39 36 38 37 39 36 38 37 39 36 38 37 39 30 30 30 30 30 30 30 30 30 30 30 30 30	Identify post fire remedial measures Protect species during operations Monitor and Maintain vegetation clearances Maintain APZs for infrastructure Monitor and Maintain vegetation clearances Maintain APZs for infrastructure Operate fire towers Inspect and Maintain Fire Trails Maintain SFAZ on adjacent lands Monitor and maintain SFAZ Operate fire towers Inspect and Maintain Fire Trails Maintain SFAZ on adjacent lands Monitor and maintain SFAZ Operate fire towers Inspect and Maintain Fire Trails Maintain SFAZ on adjacent lands Operate fire towers Inspect and Maintain Fire Trails Maintain SFAZ on adjacent lands Operate fire towers Inspect and Maintain Fire Trails Maintain SFAZ on adjacent lands Operate fire towers Inspect and Maintain Fire Trails Maintain SFAZ on adjacent lands Operate fire towers Inspect and Maintain Fire Trails	Private;RFS	Power authority Power authority	LGA;RFS;FCNSW  NPWS CL;LGA;NPWS;Private;RFS FCNSW RFS NPWS CL;LGA;NPWS;Private;RFS FCNSW RFS NPWS CL;LGA;NPWS;Private;RFS FCNSW CL;LGA;NPWS;Private;RFS NPWS CL;LGA;NPWS;Private;RFS FCNSW NPWS		1819] 1819]	1920    1920    2   1920	[2021] [2
Preparedness   Prep	64 65 66 67 68 69 70	Transmission line - North MDA  Transmission lines - South  Badja State Forest - native forest  Benandarah State Forest - native forest  Bodalla State Forest - native forest  Bolaro State Forest - native forest  Boyne State Forest - native forest  Buckenbowra State Forest - native forest	Economic  Economic  Economic  Economic  Economic  Economic  Economic  Economic  Economic	Infrastructure Infrastructure Commercial Forests Commercial Forests Commercial Forests Commercial Forests Commercial Forests Commercial Forests	Preparedness Hazard Reduction Ignition Management Preparedness Ignition Management Preparedness Hazard Reduction Ignition Management Preparedness Hazard Reduction Ignition Management Preparedness Hazard Reduction Ignition Management Preparedness Ignition Management Preparedness Ignition Management Preparedness	42 43 44 45 45 36 38 37 39 36 38 37 39 36 38 37 39 36 38 37 39 36 38 37 39 36 38 37 39 36 38 37 39 39 36 37 39 39 30 30 30 30 30 30 30 30 30 30 30 30 30	Identify post fire remedial measures Protect species during operations Monitor and Maintain vegetation clearances Maintain APZs for infrastructure Monitor and Maintain vegetation clearances Maintain APZs for infrastructure Operate fire towers Inspect and Maintain Fire Trails Maintain SFAZ on adjacent lands Monitor and maintain SFAZ Operate fire towers Inspect and Maintain Fire Trails Maintain SFAZ on adjacent lands Monitor and maintain SFAZ Operate fire towers Inspect and Maintain Fire Trails Maintain SFAZ on adjacent lands Monitor and maintain FFAZ Operate fire towers Inspect and Maintain Fire Trails Operate fire towers Inspect and Maintain Fire Trails Operate fire towers Inspect and Maintain Fire Trails Maintain SFAZ on adjacent lands Operate fire towers Inspect and Maintain Fire Trails Maintain SFAZ on adjacent lands Operate fire towers Inspect and Maintain Fire Trails Maintain SFAZ on adjacent lands Operate fire towers Inspect and Maintain Fire Trails	Private;RFS  CA;NPWS  Other  Other  Other  Other  Other  Other  Other  Other  Other  FCNSW  FCNSW  Private;RFS  FCNSW	Power authority Power authority	LGA;RFS;FCNSW  NPWS CL;LGA;NPWS;Private;RFS FCNSW RFS NPWS CL;LGA;NPWS;Private;RFS FCNSW RFS NPWS CL;LGA;NPWS;Private;RFS NPWS CL;LGA;NPWS;Private;RFS NPWS CL;LGA;NPWS;Private;RFS FCNSW NPWS CL;LGA;NPWS;Private;RFS FCNSW NPWS CL;LGA;NPWS;Private;RFS FCNSW NPWS CL;LGA;NPWS;Private;RFS NPWS CL;LGA;NPWS;Private;RFS NPWS CL;LGA;NPWS;Private;RFS		1819	1920    1920	2021   2021
Paragraph   Para	64 65 66 67 68 69 70 71	Transmission line - North MDA  Transmission lines - South  Badja State Forest - native forest  Benandarah State Forest - native forest  Bodalla State Forest - native forest  Bolaro State Forest - native forest  Boyne State Forest - native forest  Buckenbowra State Forest - native forest  Corunna State Forest - native forest	Economic	Infrastructure Infrastructure Commercial Forests	Preparedness Hazard Reduction Ignition Management Preparedness Ignition Management Preparedness Hazard Reduction Ignition Management Preparedness Hazard Reduction Ignition Management Preparedness Hazard Reduction Ignition Management Preparedness Ignition Management Preparedness Ignition Management Preparedness Ignition Management	42 43 44 45 44 45 36 38 37 39 36 38 37 39 36 38 37 39 36 38 37 39 36 38 37 39 36 38 37 39 36 38 37 39 39 30 30 30 30 30 30 30 30 30 30 30 30 30	Identify post fire remedial measures Protect species during operations Monitor and Maintain vegetation clearances Maintain APZs for infrastructure Monitor and Maintain vegetation clearances Maintain APZs for infrastructure Operate fire towers Inspect and Maintain Fire Trails Maintain SFAZ on adjacent lands Monitor and maintain SFAZ Operate fire towers Inspect and Maintain Fire Trails Maintain SFAZ on adjacent lands Monitor and maintain SFAZ Operate fire towers Inspect and Maintain Fire Trails Maintain SFAZ Operate fire towers Inspect and Maintain Fire Trails Maintain SFAZ on adjacent lands Operate fire towers Inspect and Maintain Fire Trails Maintain SFAZ on adjacent lands Operate fire towers Inspect and Maintain Fire Trails Maintain SFAZ on adjacent lands Operate fire towers Inspect and Maintain Fire Trails Maintain SFAZ on adjacent lands Operate fire towers Inspect and Maintain Fire Trails	Private;RFS  CA;NPWS  Other  Other  Other  Other  Other  Other  Other  FCNSW  FCNSW  Private;RFS  FCNSW	Power authority Power authority	LGA;RFS;FCNSW  NPWS CL;LGA;NPWS;Private;RFS FCNSW RFS NPWS CL;LGA;NPWS;Private;RFS FCNSW RFS NPWS CL;LGA;NPWS;Private;RFS FCNSW CL;LGA;NPWS;Private;RFS NPWS CL;LGA;NPWS;Private;RFS FCNSW NPWS CL;LGA;NPWS;Private;RFS FCNSW NPWS CL;LGA;NPWS;Private;RFS FCNSW NPWS CL;LGA;NPWS;Private;RFS NPWS CL;LGA;NPWS;Private;RFS NPWS CL;LGA;NPWS;Private;RFS NPWS CL;LGA;NPWS;Private;RFS NPWS CL;LGA;NPWS;Private;RFS NPWS CL;LGA;NPWS;Private;RFS		1819	1920    1920    2   1920	10021   1002
Dampier State Forest - native forest   Dampier State Fo	64 65 66 67 68 69 70 71	Transmission line - North MDA  Transmission lines - South  Badja State Forest - native forest  Benandarah State Forest - native forest  Bodalla State Forest - native forest  Bolaro State Forest - native forest  Boyne State Forest - native forest  Buckenbowra State Forest - native forest  Corunna State Forest - native forest	Economic	Infrastructure Infrastructure Commercial Forests	Preparedness Hazard Reduction Ignition Management Preparedness Ignition Management Preparedness Hazard Reduction Ignition Management Preparedness Hazard Reduction Ignition Management Preparedness Hazard Reduction Ignition Management Preparedness Ignition Management	42 43 44 45 45 46 36 38 37 39 36 38 37 39 36 38 37 39 36 38 37 39 36 38 37 39 36 38 37 39 36 38 37 39 36 38 37 39 30 30 30 30 30 30 30 30 30 30 30 30 30	Identify post fire remedial measures Protect species during operations Monitor and Maintain vegetation clearances Maintain APZs for infrastructure Monitor and Maintain vegetation clearances Maintain APZs for infrastructure Operate fire towers Inspect and Maintain Fire Trails Maintain SFAZ on adjacent lands Monitor and maintain SFAZ Operate fire towers Inspect and Maintain Fire Trails Maintain SFAZ on adjacent lands Monitor and maintain SFAZ Operate fire towers Inspect and Maintain Fire Trails Maintain SFAZ on adjacent lands Monitor and maintain SFAZ Operate fire towers Inspect and Maintain Fire Trails Operate fire towers Inspect and Maintain Fire Trails Operate fire towers Inspect and Maintain Fire Trails Maintain SFAZ on adjacent lands Operate fire towers Inspect and Maintain Fire Trails Maintain SFAZ on adjacent lands Operate fire towers Inspect and Maintain Fire Trails Maintain SFAZ on adjacent lands Operate fire towers Inspect and Maintain Fire Trails Maintain SFAZ on adjacent lands Operate fire towers Inspect and Maintain Fire Trails	Private;RFS	Power authority Power authority	LGA;RFS;FCNSW  NPWS CL;LGA;NPWS;Private;RFS FCNSW RFS NPWS CL;LGA;NPWS;Private;RFS FCNSW RFS NPWS CL;LGA;NPWS;Private;RFS NPWS CL;LGA;NPWS;Private;RFS FCNSW NPWS CL;LGA;NPWS;Private;RFS FCNSW NPWS CL;LGA;NPWS;Private;RFS FCNSW NPWS CL;LGA;NPWS;Private;RFS FCNSW NPWS CL;LGA;NPWS;Private;RFS NPWS CL;LGA;NPWS;Private;RFS FCNSW NPWS CL;LGA;NPWS;Private;RFS FCNSW NPWS		1819	1920    1920	10021   1002
Preparedness   Preparedness   Preparedness   Preparedness   Preparedness   Preparedness   Private;RFS   Private;	64 65 66 67 68 69 70 71	Transmission line - North MDA  Transmission lines - South  Badja State Forest - native forest  Benandarah State Forest - native forest  Bodalla State Forest - native forest  Bolaro State Forest - native forest  Boyne State Forest - native forest  Buckenbowra State Forest - native forest  Corunna State Forest - native forest	Economic	Infrastructure Infrastructure Commercial Forests	Preparedness Hazard Reduction Hazard Reduction Ignition Management Preparedness Hazard Reduction Ignition Management Preparedness Hazard Reduction Ignition Management Preparedness Ignition Management Preparedness Hazard Reduction Ignition Management Preparedness Hazard Reduction Ignition Management Preparedness Hazard Reduction Ignition Management Preparedness Ignition Management Preparedness Ignition Management Preparedness Hazard Reduction Ignition Management Preparedness Hazard Reduction Ignition Management Preparedness	42 43 44 45 45 46 36 38 37 39 36 38 37 39 36 38 37 39 36 38 37 39 36 38 37 39 36 38 37 39 36 38 37 39 36 38 37 37 39 30 30 30 30 30 30 30 30 30 30 30 30 30	Identify post fire remedial measures Protect species during operations Monitor and Maintain vegetation clearances Maintain APZs for infrastructure Monitor and Maintain vegetation clearances Maintain APZs for infrastructure Operate fire towers Inspect and Maintain Fire Trails Maintain SFAZ on adjacent lands Monitor and maintain SFAZ Operate fire towers Inspect and Maintain Fire Trails Maintain SFAZ on adjacent lands Monitor and maintain SFAZ Operate fire towers Inspect and Maintain Fire Trails Maintain SFAZ on adjacent lands Monitor and maintain SFAZ Operate fire towers Inspect and Maintain Fire Trails Operate fire towers Inspect and Maintain Fire Trails Operate fire towers Inspect and Maintain Fire Trails Maintain SFAZ on adjacent lands Operate fire towers Inspect and Maintain Fire Trails Maintain SFAZ on adjacent lands Operate fire towers Inspect and Maintain Fire Trails Maintain SFAZ on adjacent lands Operate fire towers Inspect and Maintain Fire Trails Maintain SFAZ on adjacent lands Operate fire towers Inspect and Maintain Fire Trails Maintain SFAZ on adjacent lands	Private;RFS  CA;NPWS  Other  Other  Other  Other  Other  Other  Other  FCNSW  FCNSW  Private;RFS  FCNSW  Private;RFS  FCNSW  Private;RFS  FCNSW  FCNSW  Private;RFS  FCNSW  FCNSW  Private;RFS  FCNSW  Private;RFS  FCNSW  Private;RFS  FCNSW  FCNSW  Private;RFS	Power authority Power authority	LGA;RFS;FCNSW  NPWS CL;LGA;NPWS;Private;RFS FCNSW RFS NPWS CL;LGA;NPWS;Private;RFS FCNSW RFS NPWS CL;LGA;NPWS;Private;RFS FCNSW CL;LGA;NPWS;Private;RFS FCNSW NPWS CL;LGA;NPWS;Private;RFS FCNSW NPWS CL;LGA;NPWS;Private;RFS FCNSW NPWS CL;LGA;NPWS;Private;RFS FCNSW NPWS CL;LGA;NPWS;Private;RFS NPWS CL;LGA;NPWS;Private;RFS NPWS CL;LGA;NPWS;Private;RFS NPWS CL;LGA;NPWS;Private;RFS FCNSW NPWS CL;LGA;NPWS;Private;RFS FCNSW NPWS CL;LGA;NPWS;Private;RFS FCNSW NPWS CL;LGA;NPWS;Private;RFS FCNSW		1819	1920    1920    2   1920	10021   1002
Hazard Reduction   Fonomic   Fonom	64 65 66 67 68 69 70 71	Transmission line - North MDA  Transmission lines - South  Badja State Forest - native forest  Benandarah State Forest - native forest  Bodalla State Forest - native forest  Bolaro State Forest - native forest  Boyne State Forest - native forest  Buckenbowra State Forest - native forest  Corunna State Forest - native forest  Currowan State Forest - native forest	Economic	Infrastructure Infrastructure Commercial Forests	Preparedness Hazard Reduction Hazard Reduction Ignition Management Preparedness Hazard Reduction Ignition Management Preparedness Hazard Reduction Ignition Management Preparedness Ignition Management Preparedness Hazard Reduction Ignition Management Preparedness Ignition Management Preparedness Ignition Management Preparedness Hazard Reduction Ignition Management Preparedness Hazard Reduction Ignition Management Preparedness Hazard Reduction	42 43 44 44 45 45 36 38 37 39 36 38 37 39 36 38 37 39 36 38 37 36 38 37 36 38 37 39 36 38 37 39 36 38 37 39 36 37 39 30 30 30 30 30 30 30 30 30 30 30 30 30	Identify post fire remedial measures Protect species during operations Monitor and Maintain vegetation clearances Maintain APZs for infrastructure Monitor and Maintain vegetation clearances Maintain APZs for infrastructure Operate fire towers Inspect and Maintain Fire Trails Maintain SFAZ on adjacent lands Monitor and maintain Fire Trails Maintain SFAZ on adjacent lands Monitor and maintain Fire Trails Maintain SFAZ on adjacent lands Monitor and maintain Fire Trails Maintain SFAZ on adjacent lands Monitor and maintain Fire Trails Maintain SFAZ on adjacent lands Operate fire towers Inspect and Maintain Fire Trails Operate fire towers Inspect and Maintain Fire Trails Operate fire towers Inspect and Maintain Fire Trails Maintain SFAZ on adjacent lands Operate fire towers Inspect and Maintain Fire Trails Maintain SFAZ on adjacent lands Operate fire towers Inspect and Maintain Fire Trails Maintain SFAZ on adjacent lands Operate fire towers Inspect and Maintain Fire Trails Operate fire towers Inspect and Maintain Fire Trails Maintain SFAZ on adjacent lands Operate fire towers Inspect and Maintain Fire Trails Maintain SFAZ on adjacent lands Operate fire towers Inspect and Maintain Fire Trails Maintain SFAZ on adjacent lands Operate fire towers Inspect and Maintain Fire Trails Maintain SFAZ on adjacent lands Operate fire towers Inspect and Maintain Fire Trails Maintain SFAZ on adjacent lands Operate fire towers Inspect and Maintain Fire Trails	Private;RFS	Power authority Power authority	LGA;RFS;FCNSW  NPWS CL;LGA;NPWS;Private;RFS FCNSW RFS NPWS CL;LGA;NPWS;Private;RFS FCNSW RFS NPWS CL;LGA;NPWS;Private;RFS NPWS CL;LGA;NPWS;Private;RFS FCNSW NPWS CL;LGA;NPWS;Private;RFS NPWS CL;LGA;NPWS;Private;RFS NPWS CL;LGA;NPWS;Private;RFS FCNSW NPWS CL;LGA;NPWS;Private;RFS FCNSW NPWS CL;LGA;NPWS;Private;RFS FCNSW NPWS CL;LGA;NPWS;Private;RFS FCNSW NPWS		1819	1920    1920    2   1920	021] 021] 021] 021] 021] 021] 021] 021]
Mogo State Forest - native forest   Economic   Econom	64 65 66 67 68 69 70 71	Transmission line - North MDA  Transmission lines - South  Badja State Forest - native forest  Benandarah State Forest - native forest  Bodalla State Forest - native forest  Bolaro State Forest - native forest  Boyne State Forest - native forest  Buckenbowra State Forest - native forest  Corunna State Forest - native forest  Currowan State Forest - native forest	Economic	Infrastructure Infrastructure Commercial Forests	Preparedness Hazard Reduction Hazard Reduction Ignition Management Preparedness Hazard Reduction Ignition Management Preparedness Hazard Reduction Ignition Management Preparedness Ignition Management Preparedness Idnition Management Preparedness Hazard Reduction Ignition Management	42 43 44 45 44 45 36 38 37 39 36 38 37 39 36 38 37 36 38 37 36 38 37 39 36 38 37 39 36 38 37 39 36 38 37 39 36 38 37 39 36 38 38 37 39 36 38 38 37 39 36 38 38 37 39 36 38 38 37 39 36 38 38 38 38 38 38 38 38 38 38	Identify post fire remedial measures Protect species during operations Monitor and Maintain vegetation clearances Maintain APZs for infrastructure Monitor and Maintain vegetation clearances Maintain APZs for infrastructure Operate fire towers Inspect and Maintain Fire Trails Maintain SFAZ on adjacent lands Monitor and maintain SFAZ Operate fire towers Inspect and Maintain Fire Trails Maintain SFAZ on adjacent lands Monitor and maintain SFAZ Operate fire towers Inspect and Maintain Fire Trails Monitor and maintain FFAZ Operate fire towers Inspect and Maintain Fire Trails Maintain SFAZ on adjacent lands Operate fire towers Inspect and Maintain Fire Trails Maintain SFAZ on adjacent lands Operate fire towers Inspect and Maintain Fire Trails Maintain SFAZ on adjacent lands Operate fire towers Inspect and Maintain Fire Trails Maintain SFAZ on adjacent lands Operate fire towers Inspect and Maintain Fire Trails Maintain SFAZ on adjacent lands Operate fire towers Inspect and Maintain Fire Trails Maintain SFAZ on adjacent lands Monitor and maintain SFAZ Operate fire towers	Private;RFS  CA;NPWS  Other  Other  Other  Other  Other  Other  Other  Other  FCNSW	Power authority Power authority	LGA;RFS;FCNSW  NPWS CL;LGA;NPWS;Private;RFS FCNSW RFS NPWS CL;LGA;NPWS;Private;RFS FCNSW RFS NPWS CL;LGA;NPWS;Private;RFS NPWS CL;LGA;NPWS;Private;RFS NPWS CL;LGA;NPWS;Private;RFS FCNSW NPWS		1819	1920    1920    2   1920	021] 021] 021] 021] 021] 021] 021] 021]
Preparedness   38	64 65 66 67 68 69 70 71	Transmission line - North MDA  Transmission lines - South  Badja State Forest - native forest  Benandarah State Forest - native forest  Bodalla State Forest - native forest  Bolaro State Forest - native forest  Boyne State Forest - native forest  Buckenbowra State Forest - native forest  Corunna State Forest - native forest  Currowan State Forest - native forest	Economic	Infrastructure Infrastructure Commercial Forests	Preparedness Hazard Reduction Hazard Reduction Ignition Management Preparedness Hazard Reduction Ignition Management Preparedness Hazard Reduction Ignition Management Preparedness Ignition Management Preparedness Idnition Management Preparedness Hazard Reduction Ignition Management Preparedness	42 43 44 44 45 45 44 45 36 38 37 39 36 38 37 39 36 38 37 39 36 38 37 39 36 38 37 39 36 38 37 39 36 38 37 39 36 38 37 39 39 30 30 30 30 30 30 30 30 30 30 30 30 30	Identify post fire remedial measures Protect species during operations Monitor and Maintain vegetation clearances Maintain APZs for infrastructure Monitor and Maintain vegetation clearances Maintain APZs for infrastructure Operate fire towers Inspect and Maintain Fire Trails Maintain SFAZ on adjacent lands Monitor and maintain Fire Trails Maintain SFAZ on adjacent lands Monitor and maintain Fire Trails Maintain SFAZ on adjacent lands Monitor and maintain Fire Trails Maintain SFAZ on adjacent lands Monitor and maintain Fire Trails Maintain SFAZ on adjacent lands Operate fire towers Inspect and Maintain Fire Trails Operate fire towers Inspect and Maintain Fire Trails Operate fire towers Inspect and Maintain Fire Trails Maintain SFAZ on adjacent lands Operate fire towers Inspect and Maintain Fire Trails Maintain SFAZ on adjacent lands Operate fire towers Inspect and Maintain Fire Trails Maintain SFAZ on adjacent lands Operate fire towers Inspect and Maintain Fire Trails Maintain SFAZ on adjacent lands Operate fire towers Inspect and Maintain Fire Trails Maintain SFAZ on adjacent lands Operate fire towers Inspect and Maintain Fire Trails Maintain SFAZ on adjacent lands Operate fire towers Inspect and Maintain Fire Trails Maintain SFAZ on adjacent lands Operate fire towers Inspect and Maintain Fire Trails Maintain SFAZ on adjacent lands Monitor and maintain SFAZ Operate fire towers Inspect and Maintain Fire Trails Maintain SFAZ on adjacent lands Monitor and maintain SFAZ Operate fire towers Inspect and Maintain Fire Trails	Private;RFS  CA;NPWS  Other  Other  Other  Other  Other  Other  Other  FCNSW  FCNSW  Private;RFS  FCNSW  Private;RFS  FCNSW  FCNSW  Private;RFS  FCNSW  FCNSW  Private;RFS  FCNSW  FCNSW  Private;RFS  FCNSW  Private;RFS	Power authority Power authority	LGA;RFS;FCNSW  NPWS CL;LGA;NPWS;Private;RFS FCNSW RFS NPWS CL;LGA;NPWS;Private;RFS FCNSW RFS NPWS CL;LGA;NPWS;Private;RFS NPWS CL;LGA;NPWS;Private;RFS NPWS CL;LGA;NPWS;Private;RFS FCNSW NPWS CL;LGA;NPWS;Private;RFS FCNSW NPWS CL;LGA;NPWS;Private;RFS FCNSW NPWS CL;LGA;NPWS;Private;RFS NPWS CL;LGA;NPWS;Private;RFS NPWS CL;LGA;NPWS;Private;RFS NPWS CL;LGA;NPWS;Private;RFS FCNSW NPWS CL;LGA;NPWS;Private;RFS FCNSW NPWS CL;LGA;NPWS;Private;RFS FCNSW NPWS CL;LGA;NPWS;Private;RFS FCNSW RFS NPWS CL;LGA;NPWS;Private;RFS FCNSW RFS NPWS CL;LGA;NPWS;Private;RFS FCNSW RFS NPWS CL;LGA;NPWS;Private;RFS		1819	1920    1920    2   1920	021] 021] 021] 021] 021] 021] 021] 021]
To   Moruya State Forest - native forest   Economic   Commercial Forests   Ignition Management   36   Operate fire towers   FCNSW   NPWS   [1819]   [1920]   [2021]	64 65 66 67 68 69 70 71 72	Transmission line - North MDA  Transmission lines - South  Badja State Forest - native forest  Benandarah State Forest - native forest  Bodalla State Forest - native forest  Bolaro State Forest - native forest  Boyne State Forest - native forest  Buckenbowra State Forest - native forest  Corunna State Forest - native forest  Currowan State Forest - native forest  Dampier State Forest - native forest	Economic	Infrastructure Infrastructure Commercial Forests	Preparedness Hazard Reduction Ignition Management Preparedness Ignition Management Preparedness Hazard Reduction	42 43 44 45 44 45 36 38 37 39 36 38 37 39 36 38 37 36 38 37 36 38 37 36 38 37 39 36 38 37 39 36 38 37 39 36 38 37 39 30 30 30 30 30 30 30 30 30 30	Identify post fire remedial measures Protect species during operations Monitor and Maintain vegetation clearances Maintain APZs for infrastructure Monitor and Maintain vegetation clearances Maintain APZs for infrastructure Operate fire towers Inspect and Maintain Fire Trails Maintain SFAZ on adjacent lands Monitor and maintain SFAZ Operate fire towers Inspect and Maintain Fire Trails Maintain SFAZ on adjacent lands Monitor and maintain SFAZ Operate fire towers Inspect and Maintain Fire Trails Monitor and maintain FFAZ Operate fire towers Inspect and Maintain Fire Trails Maintain SFAZ on adjacent lands Operate fire towers Inspect and Maintain Fire Trails Maintain SFAZ on adjacent lands Operate fire towers Inspect and Maintain Fire Trails Maintain SFAZ on adjacent lands Operate fire towers Inspect and Maintain Fire Trails Maintain SFAZ on adjacent lands Operate fire towers Inspect and Maintain Fire Trails Maintain SFAZ on adjacent lands Operate fire towers Inspect and Maintain Fire Trails Maintain SFAZ on adjacent lands Operate fire towers Inspect and Maintain Fire Trails Maintain SFAZ on adjacent lands Operate fire towers Inspect and Maintain Fire Trails Maintain SFAZ on adjacent lands Monitor and maintain SFAZ Operate fire towers Inspect and Maintain Fire Trails Maintain SFAZ on adjacent lands Monitor and maintain SFAZ	Private;RFS  CA;NPWS  Other  FCNSW	Power authority Power authority	LGA;RFS;FCNSW  NPWS CL;LGA;NPWS;Private;RFS FCNSW RFS NPWS CL;LGA;NPWS;Private;RFS FCNSW RFS NPWS CL;LGA;NPWS;Private;RFS NPWS CL;LGA;NPWS;Private;RFS FCNSW RFS NPWS CL;LGA;NPWS;Private;RFS FCNSW RFS NPWS CL;LGA;NPWS;Private;RFS FCNSW RFS		1819	1920    1920	10021   1002
Preparedness 38   Inspect and Maintain Fire Trails   FCNSW   CL;LGA;NPWS;Private;RFS   [1819]   [1920]   [2021]	64 65 66 67 68 69 70 71 72	Transmission line - North MDA  Transmission lines - South  Badja State Forest - native forest  Benandarah State Forest - native forest  Bodalla State Forest - native forest  Bolaro State Forest - native forest  Boyne State Forest - native forest  Buckenbowra State Forest - native forest  Corunna State Forest - native forest  Currowan State Forest - native forest  Dampier State Forest - native forest	Economic	Infrastructure Infrastructure Commercial Forests	Preparedness Hazard Reduction Ignition Management Preparedness Ignition Management Preparedness Hazard Reduction Ignition Management Preparedness	42 43 44 45 44 45 36 38 37 39 36 38 37 39 36 38 37 36 38 37 36 38 37 39 36 38 37 39 36 38 37 39 36 38 37 39 30 30 30 30 30 30 30 30 30 30	Identify post fire remedial measures Protect species during operations Monitor and Maintain vegetation clearances Maintain APZs for infrastructure Monitor and Maintain vegetation clearances Maintain APZs for infrastructure Operate fire towers Inspect and Maintain Fire Trails Maintain SFAZ on adjacent lands Monitor and maintain Fire Trails Maintain SFAZ on adjacent lands Monitor and maintain Fire Trails Maintain SFAZ on adjacent lands Monitor and maintain Fire Trails Maintain SFAZ on adjacent lands Monitor and maintain Fire Trails Maintain SFAZ on adjacent lands Operate fire towers Inspect and Maintain Fire Trails Operate fire towers Inspect and Maintain Fire Trails Maintain SFAZ on adjacent lands Operate fire towers Inspect and Maintain Fire Trails Maintain SFAZ on adjacent lands Operate fire towers Inspect and Maintain Fire Trails Maintain SFAZ on adjacent lands Operate fire towers Inspect and Maintain Fire Trails Maintain SFAZ on adjacent lands Operate fire towers Inspect and Maintain Fire Trails Maintain SFAZ on adjacent lands Operate fire towers Inspect and Maintain Fire Trails Maintain SFAZ on adjacent lands Operate fire towers Inspect and Maintain Fire Trails Maintain SFAZ on adjacent lands Operate fire towers Inspect and Maintain Fire Trails Maintain SFAZ on adjacent lands Monitor and maintain SFAZ Operate fire towers Inspect and Maintain Fire Trails Maintain SFAZ on adjacent lands Monitor and maintain SFAZ Operate fire towers Inspect and Maintain Fire Trails	Private;RFS  CA;NPWS  Other  Other  Other  Other  Other  Other  Other  Other  Other  FCNSW  Private;RFS  FCNSW  FCNSW  Private;RFS  FCNSW  FCNSW  Private;RFS  FCNSW  Private;RFS  FCNSW	Power authority Power authority	LGA;RFS;FCNSW  NPWS CL;LGA;NPWS;Private;RFS FCNSW RFS NPWS CL;LGA;NPWS;Private;RFS FCNSW RFS NPWS CL;LGA;NPWS;Private;RFS NPWS CL;LGA;NPWS;Private;RFS FCNSW RFS NPWS CL;LGA;NPWS;Private;RFS		1819	1920    1920    2   1920	10021   1002
76 Sth Brooman State Forest - native forest Fonomic Commercial Forests Ignition Management 36 Operate fire towers FCNSW NPWS [1819] [1920] [2021]	64 65 66 67 68 69 70 71 72 73	Transmission line - North MDA  Transmission lines - South  Badja State Forest - native forest  Benandarah State Forest - native forest  Bodalla State Forest - native forest  Bolaro State Forest - native forest  Boyne State Forest - native forest  Buckenbowra State Forest - native forest  Corunna State Forest - native forest  Currowan State Forest - native forest  Dampier State Forest - native forest  Mogo State Forest - native forest	Economic	Infrastructure Infrastructure Commercial Forests	Preparedness Hazard Reduction Ignition Management Preparedness Ignition Management Preparedness Hazard Reduction Ignition Management	42 43 44 45 44 45 36 38 37 39 36 38 37 39 36 38 37 36 38 37 36 38 37 36 38 37 36 38 37 39 36 38 37 39 36 38 37 39 30 30 30 30 30 30 30 30 30 30	Identify post fire remedial measures Protect species during operations Monitor and Maintain vegetation clearances Maintain APZs for infrastructure Monitor and Maintain vegetation clearances Maintain APZs for infrastructure Operate fire towers Inspect and Maintain Fire Trails Maintain SFAZ on adjacent lands Monitor and maintain SFAZ Operate fire towers Inspect and Maintain Fire Trails Maintain SFAZ on adjacent lands Monitor and maintain Fire Trails Maintain SFAZ on adjacent lands Monitor and maintain Fire Trails Operate fire towers Inspect and Maintain Fire Trails Maintain SFAZ on adjacent lands Operate fire towers Inspect and Maintain Fire Trails Maintain SFAZ on adjacent lands Operate fire towers Inspect and Maintain Fire Trails Maintain SFAZ on adjacent lands Operate fire towers Inspect and Maintain Fire Trails Maintain SFAZ on adjacent lands Operate fire towers Inspect and Maintain Fire Trails Maintain SFAZ on adjacent lands Operate fire towers Inspect and Maintain Fire Trails Maintain SFAZ on adjacent lands Operate fire towers Inspect and Maintain Fire Trails Maintain SFAZ on adjacent lands Monitor and maintain SFAZ Operate fire towers Inspect and Maintain Fire Trails Maintain SFAZ on adjacent lands Monitor and maintain SFAZ Operate fire towers Inspect and Maintain Fire Trails Maintain SFAZ on adjacent lands Monitor and maintain SFAZ Operate fire towers Inspect and Maintain Fire Trails Maintain SFAZ on adjacent lands Monitor and maintain SFAZ Operate fire towers Inspect and Maintain Fire Trails Maintain SFAZ on adjacent lands	Private;RFS  CA;NPWS  Other  FCNSW	Power authority Power authority	LGA;RFS;FCNSW  NPWS CL;LGA;NPWS;Private;RFS FCNSW RFS NPWS CL;LGA;NPWS;Private;RFS FCNSW RFS NPWS CL;LGA;NPWS;Private;RFS CL;LGA;NPWS;Private;RFS FCNSW NPWS CL;LGA;NPWS;Private;RFS FCNSW RFS NPWS CL;LGA;NPWS;Private;RFS FCNSW		1819	1920    1920    2   1920	10021   1002
Preparedness   38   Inspect and Maintain Fire Trails   FCNSW   CL;LGA;NPWS;Private;RFS   [1819] [1920] [2021] [	64 65 66 67 68 69 70 71 72 73	Transmission line - North MDA  Transmission lines - South  Badja State Forest - native forest  Benandarah State Forest - native forest  Bodalla State Forest - native forest  Bolaro State Forest - native forest  Boyne State Forest - native forest  Buckenbowra State Forest - native forest  Corunna State Forest - native forest  Currowan State Forest - native forest  Dampier State Forest - native forest  Mogo State Forest - native forest	Economic	Infrastructure Infrastructure Commercial Forests	Preparedness Hazard Reduction Ignition Management Preparedness Ignition Management Preparedness Hazard Reduction Ignition Management Preparedness Hazard Reduction Ignition Management Preparedness Ignition Management Preparedness Ignition Management Preparedness Hazard Reduction Ignition Management	42 43 44 45 44 45 36 38 37 39 36 38 37 39 36 38 37 36 38 37 36 38 37 36 38 37 39 36 38 37 39 36 38 37 39 36 38 37 39 30 30 30 30 30 30 30 30 30 30	Identify post fire remedial measures Protect species during operations Monitor and Maintain vegetation clearances Maintain APZs for infrastructure Monitor and Maintain vegetation clearances Maintain APZs for infrastructure Operate fire towers Inspect and Maintain Fire Trails Maintain SFAZ on adjacent lands Monitor and maintain SFAZ Operate fire towers Inspect and Maintain Fire Trails Maintain SFAZ on adjacent lands Monitor and maintain SFAZ Operate fire towers Inspect and Maintain Fire Trails Maintain SFAZ on adjacent lands Monitor and maintain SFAZ Operate fire towers Inspect and Maintain Fire Trails Operate fire towers Inspect and Maintain Fire Trails Operate fire towers Inspect and Maintain Fire Trails Maintain SFAZ on adjacent lands Operate fire towers Inspect and Maintain Fire Trails Maintain SFAZ on adjacent lands Operate fire towers Inspect and Maintain Fire Trails Maintain FFAZ on adjacent lands Operate fire towers Inspect and Maintain Fire Trails Maintain SFAZ on adjacent lands Operate fire towers Inspect and Maintain Fire Trails Maintain SFAZ on adjacent lands Operate fire towers Inspect and Maintain Fire Trails Maintain SFAZ on adjacent lands Operate fire towers Inspect and Maintain Fire Trails Maintain SFAZ on adjacent lands Operate fire towers Inspect and Maintain Fire Trails Maintain SFAZ on adjacent lands Monitor and maintain SFAZ Operate fire towers Inspect and Maintain Fire Trails Maintain SFAZ on adjacent lands Monitor and maintain SFAZ Operate fire towers Inspect and Maintain Fire Trails Maintain SFAZ on adjacent lands Monitor and maintain SFAZ Operate fire towers Inspect and Maintain Fire Trails Maintain SFAZ on adjacent lands Monitor and maintain SFAZ Operate fire towers Inspect and Maintain Fire Trails Maintain SFAZ on adjacent lands	Private;RFS	Power authority Power authority	LGA;RFS;FCNSW  NPWS  CL;LGA;NPWS;Private;RFS FCNSW RFS NPWS CL;LGA;NPWS;Private;RFS FCNSW RFS NPWS CL;LGA;NPWS;Private;RFS NPWS CL;LGA;NPWS;Private;RFS FCNSW RFS NPWS CL;LGA;NPWS;Private;RFS FCNSW NPWS		1819	1920    1920    2   1920	10021
	64 65 66 67 68 69 70 71 72 73 74	Transmission line - North MDA  Transmission lines - South  Badja State Forest - native forest  Benandarah State Forest - native forest  Bodalla State Forest - native forest  Bolaro State Forest - native forest  Boyne State Forest - native forest  Buckenbowra State Forest - native forest  Corunna State Forest - native forest  Currowan State Forest - native forest  Dampier State Forest - native forest  Mogo State Forest - native forest	Economic	Infrastructure Infrastructure Commercial Forests	Preparedness Hazard Reduction Ignition Management Preparedness Ignition Management Preparedness Hazard Reduction Ignition Management Preparedness Ignition Management Preparedness Ignition Management	42 43 44 45 44 45 36 38 37 39 36 38 37 39 36 38 37 36 38 37 36 38 37 36 38 37 36 38 37 39 36 38 37 39 36 38 37 39 30 30 30 30 30 30 30 30 30 30	Identify post fire remedial measures Protect species during operations Monitor and Maintain vegetation clearances Maintain APZs for infrastructure Monitor and Maintain vegetation clearances Maintain APZs for infrastructure Operate fire towers Inspect and Maintain Fire Trails Maintain SFAZ on adjacent lands Monitor and maintain SFAZ Operate fire towers Inspect and Maintain Fire Trails Maintain SFAZ on adjacent lands Monitor and maintain Fire Trails Maintain SFAZ on adjacent lands Monitor and maintain Fire Trails Operate fire towers Inspect and Maintain Fire Trails Maintain SFAZ on adjacent lands Operate fire towers Inspect and Maintain Fire Trails Maintain SFAZ on adjacent lands Operate fire towers Inspect and Maintain Fire Trails Maintain SFAZ on adjacent lands Operate fire towers Inspect and Maintain Fire Trails Maintain SFAZ on adjacent lands Operate fire towers Inspect and Maintain Fire Trails Maintain SFAZ on adjacent lands Operate fire towers Inspect and Maintain Fire Trails Maintain SFAZ on adjacent lands Operate fire towers Inspect and Maintain Fire Trails Maintain SFAZ on adjacent lands Monitor and maintain SFAZ Operate fire towers Inspect and Maintain Fire Trails Maintain SFAZ on adjacent lands Monitor and maintain SFAZ Operate fire towers Inspect and Maintain Fire Trails Maintain SFAZ on adjacent lands Monitor and maintain SFAZ Operate fire towers Inspect and Maintain Fire Trails Maintain SFAZ on adjacent lands Monitor and maintain SFAZ Operate fire towers Inspect and Maintain Fire Trails Maintain SFAZ on adjacent lands Operate fire towers Inspect and Maintain Fire Trails	Private;RFS  CA;NPWS  Other  FCNSW	Power authority Power authority	LGA;RFS;FCNSW  NPWS  CL;LGA;NPWS;Private;RFS FCNSW RFS NPWS CL;LGA;NPWS;Private;RFS FCNSW RFS NPWS CL;LGA;NPWS;Private;RFS NPWS CL;LGA;NPWS;Private;RFS FCNSW RFS NPWS CL;LGA;NPWS;Private;RFS FCNSW NPWS CL;LGA;NPWS;Private;RFS FCNSW NPWS		1819	1920    1920    2   1920	10021   1002

			1	Γ	Ignition Management	36	Operate fire towers	FCNSW	NPWS	[1819] [1920] [2021]
	77	Wandella State Forest - native forest	Economic	Commercial Forests	Preparedness	38	Inspect and Maintain Fire Trails	FCNSW	CL;LGA;NPWS;Private;RFS	[1819] [1920] [2021]
					Hazard Reduction	37 39	Maintain SFAZ on adjacent lands	Private;RFS	FCNSW	[1819] [1920] [2021] [1819] [1920] [2021]
	78	Wandera State Forest - native forest	Economic	Commercial Forests	Ignition Management	36	Monitor and maintain SFAZ Operate fire towers	FCNSW FCNSW	RFS NPWS	[1819] [1920] [2021]
					Preparedness	38	Inspect and Maintain Fire Trails	FCNSW	CL;LGA;NPWS;Private;RFS	[1819] [1920] [2021]
	79	Broulee Primary School	Human Settlement	Special Fire Protection	Hazard Reduction	19 33	Monitor/maintain LGA SFAZ in Very High Risk Area  Monitor/maintain Private APZ Very High Risk areas	LGA Private	RFS RFS	[1718] [1819] [1920] [2021] [1718] [1819] [1920] [2021]
2B (Very High)		-			Preparedness	31	Develop Emergency Management Plan for VH Risk area	Private	RFS	[1718] [1819] [1920] [2021]
, , , ,	80	Little Yuin Aboriginal Day Care Centre	Human Settlement	Special Fire Protection	Hazard Reduction	21 33	Monitor/maintain private SFAZ in VH Risk area  Monitor/maintain Private APZ Very High Risk areas	Private Private	RFS RFS	[1718] [1819] [1920] [2021] [1718] [1819] [1920] [2021]
				'	Preparedness	31	Develop Emergency Management Plan for VH Risk area	Private	RFS	[1718] [1819] [1920] [2021]
	81	Eurobodalla Rural Holdings	Human Settlement	Residential	Hazard Reduction Preparedness	33 20	Monitor/maintain Private APZ Very High Risk areas Inspect and Maintain Fire Trails	Private CL:LGA	RFS	[1718] [1819] [1920] [2021] [1718] [1819] [1920] [2021]
					Hazard Reduction	23	Monitor/maintain APZs on NP in VH Risk areas	NPWS		[1718] [1819] [1920] [2021]
	82	Deua River Camping Ground	Human Settlement	Special Fire Protection	Ignition Management Preparedness	32 31	Manage use of open fires in Very High risk areas  Develop Emergency Management Plan for VH Risk area	Private Private	RFS RFS	[1718] [1819] [1920] [2021] [1718] [1819] [1920] [2021]
	83	Moruya River Pump Station Araluen Rd	Economic	Infrastructure	Hazard Reduction	17	Monitor/maintain LGA APZs in Very High risk areas	LGA		[1718] [1819] [1920] [2021]
2C (Very High)					Hazard Reduction	40 41	Maintain SFAZ in adjoining areas Inspect and Maintain Fire Trails	Private;RFS Private;RFS	NPWS NPWS	[1819] [1920] [2021] [1819] [1920] [2021]
	84	Endangered Ecological Community 2	Environmental	Endangered	Preparedness	42	Identify post fire remedial measures	Private;RFS	NPWS	[1819] [1920] [2021]
					Hazard Reduction	43 40	Protect species during operations  Maintain SFAZ in adjoining areas	CA;NPWS Private;RFS	LGA;RFS;FCNSW NPWS	[1819] [1920] [2021] [1819] [1920] [2021]
	85	Endangered Ecological Community 9	Environmental	Endangered	Preparedness	42	Identify post fire remedial measures	Private;RFS	NPWS	[1819] [1920] [2021]
	86	Endangered Ecological Community 14	Environmental	Endangered	Hazard Reduction	43 46	Protect species during operations  Maintain appropriate fire intervals	CA;NPWS Private:RFS	LGA;RFS;FCNSW NPWS	[1819] [1920] [2021] [1819] [1920] [2021]
	00	Agricultural fencing	Economic	Agricultural	Community Education	57	Farmwise programs	Private;RFS;DPI	CL;LGA;NPWS;FCNSW	[1819] [1920] [2021]
	0				Hazard Reduction Community Education	58 57	Maintain APZ for farm assets Farmwise programs	Private Private;RFS;DPI	CL;LGA;NPWS;FCNSW	[1819] [1920] [2021] [1819] [1920] [2021]
	ľ	Agricultural shedding	Economic	Agricultural	Hazard Reduction	58	Maintain APZ for farm assets	Private	OL,EGA,NI WO,I GNOW	[1819] [1920] [2021]
		Livestock	Economic	Agricultural	Community Education Hazard Reduction	59 27	Conduct Farmwise programs  Monitor/maintain Private APZ High Risk areas	Private;RFS;DPI Private	LGA RFS	[2021] [1718] [1819] [1920] [2021]
	87	Narooma High School	Human Settlement	Special Fire Protection	Preparedness	34	Develop Emergency Management Plan for High Risk	Private	RFS	[1718] [1819] [1920] [2021]
					Hazard Reduction	27 47	Monitor/maintain Private APZ High Risk areas Monitor/maintain private SFAZ in High Risk areas	Private Private	RFS FRNSW:RFS	[1718] [1819] [1920] [2021] [1819] [1920] [2021]
	88	Bodalla	Human Settlement	Residential	i iazaru Neducijori	50	Monitor/maintain private SFAZ in High Risk areas  Monitor/maintain FCNSW SFAZ in High Risk area	FCNSW	FRNSW;RFS RFS	[1718] [1819] [1920] [2021]
					Preparedness	48	Inspect and Maintain Fire Trails	LGA;NPWS;Private;RFS;FCNSW	DEC	[1718] [1819] [1920] [2021]
					Hazard Reduction	27 30	Monitor/maintain Private APZ High Risk areas  Monitor/maintain LGA APZs in High risk areas	Private LGA	RFS	[1718] [1819] [1920] [2021] [1718] [1819] [1920] [2021]
	89	Broulee	Human Settlement	Residential	Hazard Reduction	47	Monitor/maintain private SFAZ in High Risk areas	Private	FRNSW;RFS	[1819] [1920] [2021]
					Preparedness	49 48	Monitor/maintain LGA APZs in High risk areas Inspect and Maintain Fire Trails	LGA LGA;NPWS;Private;RFS;FCNSW	RFS	[1718] [1819] [1920] [2021] [1718] [1819] [1920] [2021]
					Property Planning	51	Develop/maintain CPP for High Risk Areas	LGA;NPWS;Private;RFS;FCNSW	550	[1718] [1819] [1920] [2021]
	90	Akolele	Human Settlement	Residential	Hazard Reduction	27 47	Monitor/maintain Private APZ High Risk areas  Monitor/maintain private SFAZ in High Risk areas	Private Private	RFS FRNSW;RFS	[1718] [1819] [1920] [2021] [1819] [1920] [2021]
					Preparedness	48	Inspect and Maintain Fire Trails	LGA;NPWS;Private;RFS;FCNSW		[1718] [1819] [1920] [2021]
					Community Education	52 27	Prepare community newsletter for interface streets  Monitor/maintain Private APZ High Risk areas	FRNSW;RFS Private	LGA;NPWS;Private RFS	[1819] [1920] [2021] [1718] [1819] [1920] [2021]
	91	Batemans Bay and Surrounding Coastal Areas	Human Settlement	Residential	Hazard Reduction	47	Monitor/maintain private SFAZ in High Risk areas	Private	FRNSW;RFS	[1819] [1920] [2021]
						49 50	Monitor/maintain LGA APZs in High risk areas  Monitor/maintain FCNSW SFAZ in High Risk area	LGA FCNSW	RFS RFS	[1718] [1819] [1920] [2021] [1718] [1819] [1920] [2021]
					Preparedness	48	Inspect and Maintain Fire Trails	LGA;NPWS;Private;RFS;FCNSW		[1718] [1819] [1920] [2021]
					Community Education	52 27	Prepare community newsletter for interface streets  Monitor/maintain Private APZ High Risk areas	FRNSW;RFS Private	LGA;NPWS;Private RFS	[1819] [1920] [2021] [1718] [1819] [1920] [2021]
	92	Bimbimbie/Jeremandra/Woodlands	Human Settlement	Residential	Hazard Reduction	47	Monitor/maintain private SFAZ in High Risk areas	Private	FRNSW;RFS	[1819] [1920] [2021]
					Preparedness	50 48	Monitor/maintain FCNSW SFAZ in High Risk area Inspect and Maintain Fire Trails	FCNSW LGA:NPWS:Private:RFS:FCNSW	RFS	[1718] [1819] [1920] [2021] [1718] [1819] [1920] [2021]
		Merricurribene/Neringla			Community Education	52	Prepare community newsletter for interface streets	FRNSW;RFS	LGA;NPWS;Private	[1819] [1920] [2021]
	93		Human Settlement	Residential	Hazard Reduction	27 28	Monitor/maintain Private APZ High Risk areas  Monitor/maintain NPWS SFAZ in High Risk areas	Private NPWS	RFS RFS:FCNSW	[1718] [1819] [1920] [2021] [1718] [1819] [1920] [2021]
					Preparedness	48	Inspect and Maintain Fire Trails	LGA;NPWS;Private;RFS;FCNSW		[1718] [1819] [1920] [2021]
					Community Education	52 27	Prepare community newsletter for interface streets  Monitor/maintain Private APZ High Risk areas	FRNSW;RFS Private	LGA;NPWS;Private RFS	[1819] [1920] [2021] [1718] [1819] [1920] [2021]
	94	Dignams Creek	Human Settlement	Residential	Hazard Reduction	28	Monitor/maintain NPWS SFAZ in High Risk areas	NPWS	RFS;FCNSW	[1718] [1819] [1920] [2021]
						47 50	Monitor/maintain private SFAZ in High Risk areas  Monitor/maintain FCNSW SFAZ in High Risk area	Private FCNSW	FRNSW;RFS RFS	[1819] [1920] [2021] [1718] [1819] [1920] [2021]
					Preparedness	48	Inspect and Maintain Fire Trails	LGA;NPWS;Private;RFS;FCNSW		[1718] [1819] [1920] [2021]
						26 27	Monitor/maintain TI CL SFAZ in VH risk areas  Monitor/maintain Private APZ High Risk areas	CL Private	FRNSW;RFS RFS	[1819] [1920] [2021] [1718] [1819] [1920] [2021]
	95	Batemans Bay Industrial Area	Economic	Commercial	Hazard Reduction	28	Monitor/maintain NPWS SFAZ in High Risk areas	NPWS	RFS;FCNSW	[1718] [1819] [1920] [2021]
						47 49	Monitor/maintain private SFAZ in High Risk areas  Monitor/maintain LGA APZs in High risk areas	Private LGA	FRNSW;RFS RFS	[1819] [1920] [2021] [1718] [1819] [1920] [2021]
	96	North Moruya Industrial Area	Economic	Commercial	Hazard Reduction	27	Monitor/maintain Private APZ High Risk areas	Private	RFS	[1718] [1819] [1920] [2021]
	97	Narooma Industrial Area	Economic	Commercial	Hazard Reduction	27 47	Monitor/maintain Private APZ High Risk areas  Monitor/maintain private SFAZ in High Risk areas	Private Private	RFS FRNSW;RFS	[1718] [1819] [1920] [2021] [1819] [1920] [2021]
	98	Wandera Mountain Comms Tower	Economic	Infrastructure	Hazard Reduction	18	Monitor/maintain TI CL APZ in Very High risk areas	CL		[1718] [1819] [1920] [2021]
	-					24 22	Monitor/maintain FCNSW SFAZ in Very High Risk area  Monitor/maintain NPWS SFAZ in Very High Risk areas	FCNSW NPWS	NPWS;RFS RFS	[1718] [1819] [1920] [2021] [1718] [1819] [1920] [2021]
	99	Gollarribee Comms Tower	Economic	Infrastructure	Hazard Reduction	23	Monitor/maintain APZs on NP in VH Risk areas	NPWS		[1718] [1819] [1920] [2021]
	100	Tinpot Communications Tower	Economic	Infrastructure	Hazard Reduction	24 54	Monitor/maintain FCNSW SFAZ in Very High Risk area  Monitor/maintain FCNSW APZ (Tower) High Risk areas	FCNSW FCNSW	NPWS;RFS	[1718] [1819] [1920] [2021] [1718] [1819] [1920] [2021]
	101	Deep Creek Dam Catchment	Economic	Drinking Water	Hazard Reduction	50	Monitor/maintain FCNSW SFAZ in High Risk area	FCNSW	RFS	[1718] [1819] [1920] [2021]
3A (High)	102	Banksia Retirement Village	Human Settlement	Special Fire Protection	Hazard Reduction	27 47	Monitor/maintain Private APZ High Risk areas  Monitor/maintain private SFAZ in High Risk areas	Private Private	RFS FRNSW;RFS	[1718] [1819] [1920] [2021] [1819] [1920] [2021]
			Tamar Station	1	Preparedness	34	Develop Emergency Management Plan for High Risk	Private	RFS	[1718] [1819] [1920] [2021]
	1 1				l	27 47	Monitor/maintain Private APZ High Risk areas  Monitor/maintain private SFAZ in High Risk areas	Private Private	RFS FRNSW;RFS	[1718] [1819] [1920] [2021] [1819] [1920] [2021]
	103	Dalmeny Industrial Area	Economic	Commercial	Hazard Reduction	49	Monitor/maintain LGA APZs in High risk areas	LGA	RFS	[1718] [1819] [1920] [2021]
			<del>                                     </del>		-	53 27	Monitor/maintain TI CL SFAZ in High risk areas  Monitor/maintain Private APZ High Risk areas	CL Private	RFS RFS	[1718] [1819] [1920] [2021] [1718] [1819] [1920] [2021]
						28	Monitor/maintain NPWS SFAZ in High Risk areas	NPWS	RFS;FCNSW	[1718] [1819] [1920] [2021]
					Hazard Reduction	29 30	Monitor/maintain APZs on NP in High Risk areas  Monitor/maintain LGA APZs in High risk areas	NPWS LGA		[1718] [1819] [1920] [2021] [1718] [1819] [1920] [2021]
	104	Potato Point	Human Settlement	Residential	riazara Neduciion	47	Monitor/maintain LGA APZs in High risk areas  Monitor/maintain private SFAZ in High Risk areas	Private	FRNSW;RFS	[1819] [1920] [2021]
						49	Monitor/maintain LGA APZs in High risk areas Monitor/maintain FCNSW SFAZ in High Risk area	LGA FCNSW	RFS RFS	[1718] [1819] [1920] [2021] [1718] [1819] [1920] [2021]
					Preparedness	50 48	Monitor/maintain FCNSW SFAZ in High Risk area Inspect and Maintain Fire Trails	LGA;NPWS;Private;RFS;FCNSW	KF5	[1718] [1819] [1920] [2021]
					Property Planning	51 52	Develop/maintain CPP for High Risk Areas	LGA;NPWS;Private;RFS;FCNSW FRNSW;RFS	LGA;NPWS;Private	[1718] [1819] [1920] [2021] [1819] [1920] [2021]
	105	Mystery Bay	Human Settlement	Residential	Community Education	28	Prepare community newsletter for interface streets  Monitor/maintain NPWS SFAZ in High Risk areas	FRNSW;RFS NPWS	RFS;FCNSW	[1718] [1819] [1920] [2021]
	105		I Human Settlement	Residential	1	47	Monitor/maintain private SFAZ in High Risk areas	Private	FRNSW;RFS	[1819] [1920] [2021]
	105	Wystery Day			Hazard Reduction	49	Monitor/maintain private 3FAZ in high risk areas	LGA	RFS	[1718] [1819] [1920] [2021]

1	106	Deleven	I	L 11	D ida . et al	Hazard Reduction	28	Monitor/maintain NPWS SFAZ in High Risk areas	NPWS		RFS;FCNSW	[1718] [1819] [1920] [2021]	[2122]
	106	Belowra		Human Settlement	Residential	Droporodpoo	47	Monitor/maintain private SFAZ in High Risk areas	Private LGA;NPWS;Private;RFS;FCNSW		FRNSW;RFS	[1819] [1920] [2021]	] [2122]
						Preparedness Community Education	48 52	Inspect and Maintain Fire Trails  Prepare community newsletter for interface streets	FRNSW;RFS		LGA;NPWS;Private		] [2122] ] [2122]
						,	27	Monitor/maintain Private APZ High Risk areas	Private		RFS	[1718] [1819] [1920] [2021]	] [2122]
	107	Wamban		Human Settlement	Residential	Hazard Reduction	28 47	Monitor/maintain NPWS SFAZ in High Risk areas  Monitor/maintain private SFAZ in High Risk areas	NPWS Private		RFS;FCNSW FRNSW:RFS	[1718] [1819] [1920] [2021] [1819] [1920] [2021]	] [2122] ] [2122]
						Preparedness	48	Inspect and Maintain Fire Trails	LGA;NPWS;Private;RFS;FCNSW		,	[1718] [1819] [1920] [2021]	] [2122]
						Community Education	52 27	Prepare community newsletter for interface streets  Monitor/maintain Private APZ High Risk areas	FRNSW;RFS Private		LGA;NPWS;Private RFS	[1819] [1920] [2021] [1718] [1819] [1920] [2021]	] [2122] ] [2122]
	108	Benandarah		Human Settlement	Residential	Hazard Reduction	28	Monitor/maintain NPWS SFAZ in High Risk areas	NPWS		RFS;FCNSW	[1718] [1819] [1920] [2021]	
						Preparedness	48	Inspect and Maintain Fire Trails	LGA;NPWS;Private;RFS;FCNSW		DEC		] [2122]
	400	M			5	Hazard Reduction	27 30	Monitor/maintain Private APZ High Risk areas  Monitor/maintain LGA APZs in High risk areas	Private LGA		RFS	[1718] [1819] [1920] [2021] [1718] [1819] [1920] [2021]	] [2122] ] [2122]
	109	Mossy Point		Human Settlement	Residential		47	Monitor/maintain private SFAZ in High Risk areas	Private		FRNSW;RFS	[1819] [1920] [2021]	[2122]
						Property Planning	51 27	Develop/maintain CPP for High Risk Areas  Monitor/maintain Private APZ High Risk areas	LGA;NPWS;Private;RFS;FCNSW Private		RFS	[1718] [1819] [1920] [2021] [1718] [1819] [1920] [2021]	] [2122]
	110	Tomakin		Human Settlement	Residential	Hazard Reduction	47	Monitor/maintain private SFAZ in High Risk areas	Private		FRNSW;RFS	[1819] [1920] [2021]	[2122]
		i Sindilii		Traman Cottlement	rtoolaoriaar	Tiazara Trodaosion	49 50	Monitor/maintain LGA APZs in High risk areas  Monitor/maintain FCNSW SFAZ in High Risk area	LGA FCNSW		RFS RFS		] [2122]
						Hazard Reduction	23	Monitor/maintain APZs on NP in VH Risk areas	NPWS		Kro		] [2122] ] [2122]
	111	Bendethra Camping Area		Human Settlement	Special Fire Protection	Ignition Management	32	Manage use of open fires in Very High risk areas	Private		RFS	[1718] [1819] [1920] [2021]	
	112	Mossy Point Exchange		Economic	Infrastructure	Preparedness Hazard Reduction	31 49	Develop Emergency Management Plan for VH Risk area  Monitor/maintain LGA APZs in High risk areas	Private LGA		RFS RFS		] [2122] ] [2122]
	113	Place Of Worship/JEHOVAHS WITNESSES	Dalmeny	Human Settlement	Other	Hazard Reduction	27	Monitor/maintain Private APZ High Risk areas	Private		RFS	[1718] [1819] [1920] [2021]	[2122]
	114	Buckeridge Lookout Comms Tower	,	Economic	Infrastructure	Preparedness Hazard Reduction	14 56	Develop Emergency Management Plan for Extreme Risk  Monitor/maintain TI CL APZ in High risk areas	Private CL		RFS Private	[1718] [1819] [1920] [2021] [1718] [1819] [1920] [2021]	] [2122] ] [2122]
	115	Surf Beach Sewer Treatment Plant		Economic	Infrastructure	Hazard Reduction	49	Monitor/maintain LGA APZs in High risk areas	LGA		RFS	[1718] [1819] [1920] [2021]	
	110	Cur Boadi Cower Froathort Fair		Loonomic	imuotiuotuio	Tiuzura recudulori	55 40	Monitor/maintain LGA SFAZ in High Risk Area  Maintain SFAZ in adjoining areas	LGA Private:RFS		RFS NPWS		] [2122]
	116	Endangered Ecological Community 11		Environmental	Endangered	Hazard Reduction	46	Maintain SPAZ in adjoining areas  Maintain appropriate fire intervals	Private;RFS		NPWS	[1819] [1920] [2021]	] [2122] ] [2122]
				1	-	Preparedness	41	Inspect and Maintain Fire Trails	Private;RFS		NPWS	[1819] [1920] [2021]	[2122]
	117	Endangered Ecological Community 12		Environmental	Endangered	Hazard Reduction	40 46	Maintain SFAZ in adjoining areas  Maintain appropriate fire intervals	Private;RFS Private;RFS		NPWS NPWS	[1819] [1920] [2021] [1819] [1920] [2021]	] [2122] ] [2122]
		- ,		1		Preparedness	41	Inspect and Maintain Fire Trails	Private;RFS		NPWS	[1819] [1920] [2021]	] [2122]
	118	Endangered Ecological Community 13		Environmental	Endangered	Hazard Reduction Preparedness	40 41	Maintain SFAZ in adjoining areas Inspect and Maintain Fire Trails	Private;RFS Private:RFS		NPWS NPWS	[1819] [1920] [2021] [1819] [1920] [2021]	] [2122] ] [2122]
	119	NSP - Nerrigundah RFS Station	RFS station	Human Settlement	Other	Hazard Reduction	63	Maintain fuels in accordance with Guidelines	CL;LGA;Private		RFS	[1819] [1920] [2021]	] [2122]
	120	NSP - Tin Pot Farm		Human Settlement	Other	Hazard Reduction Hazard Reduction	64 40	Maintain fuels in accordance with Guidelines  Maintain SFAZ in adjoining areas	Private Private:RFS		RFS NPWS	[1819] [1920] [2021] [1819] [1920] [2021]	] [2122] ] [2122]
	121	Endangered Ecological Community 8		Environmental	Endangered	Preparedness	40	Inspect and Maintain Fire Trails	Private;RFS Private;RFS		NPWS	[1819] [1920] [2021]	
	122	Threatened species fauna 3		Environmental	Endangered	Hazard Reduction	40	Maintain SFAZ in adjoining areas	Private;RFS		NPWS	[1819] [1920] [2021]	[2122]
	123	Threatened species flora 4		Environmental	Endangered	Preparedness Preparedness	42 42	Identify post fire remedial measures Identify post fire remedial measures	Private;RFS Private:RFS		NPWS NPWS	[1819] [1920] [2021] [1819] [1920] [2021]	] [2122]
3B (High)		•			_	Hazard Reduction	60	Maintain SFAZ to standards	CL;LGA;NPWS;FRNSW;Private;FCNSW		RFS	[1819] [1920] [2021]	] [2122]
	124	Aboriginal Heritage High Vulnerability - South		Cultural Heritage	Aboriginal Significance	Ignition Management	62 61	Consider use of mosaic burning  Consider access restrictions where appropriate	CL;LGA;NPWS;RFS;FCNSW CL;LGA;NPWS;RFS;FCNSW				] [2122] ] [2122]
						Hazard Reduction	60	Maintain SFAZ to standards	CL;LGA;NPWS;FRNSW;Private;FCNSW		RFS		] [2122]
	125	Aboriginal Heritage Mod Vulnerability - SW		Cultural Heritage	Aboriginal Significance		62	Consider use of mosaic burning	CL;LGA;NPWS;RFS;FCNSW CL;LGA;NPWS;RFS;FCNSW				] [2122]
						Ignition Management	61	Consider access restrictions where appropriate	CL;LGA;NPWS;RFS;FCNSW			[1819] [1920] [2021]	
	400						44	Monitor and Maintain vegetation clearances	Other	Power authority		[1819] [1920] [2021]	
	126	Transmission lines - East		Economic	Infrastructure	Hazard Reduction	44 45	Monitor and Maintain vegetation clearances  Maintain APZs for infrastructure	Other Other	Power authority Power authority		[1819] [1920] [2021]	] [2122]
	126	Transmission lines - East  SDN Childrens Services		Economic Human Settlement	Infrastructure Special Fire Protection	Preparedness	45 34	Maintain APZs for infrastructure  Develop Emergency Management Plan for High Risk	Other Private		RFS RFS	[1819] [1920] [2021] [1718] [1819] [1920] [2021]	[2122] [2122]
						Preparedness Hazard Reduction	45 34 19 33	Maintain APZs for infrastructure  Develop Emergency Management Plan for High Risk Monitor/maintain LGA SFAZ in Very High Risk Area Monitor/maintain Private APZ Very High Risk areas	Other Private LGA Private		RFS RFS	[1718] [1819] [1920] [2021] [1718] [1819] [1920] [2021] [1718] [1819] [1920] [2021] [1718] [1819] [1920] [2021]	[2122] [2122] [2122] [2122] [2122]
	127	SDN Childrens Services		Human Settlement	Special Fire Protection	Preparedness	45 34 19 33 34	Maintain APZs for infrastructure  Develop Emergency Management Plan for High Risk Monitor/maintain LGA SFAZ in Very High Risk Area Monitor/maintain Private APZ Very High Risk areas Develop Emergency Management Plan for High Risk	Other Private LGA Private Private		RFS	[1819] [1920] [2021] [1718] [1819] [1920] [2021]	[2122] [2122] [2122] [2122] [2122] [2122]
3C (High)	127	SDN Childrens Services Surf Beach Childcare Centre	Dalmany	Human Settlement Human Settlement	Special Fire Protection  Special Fire Protection	Preparedness Hazard Reduction	45 34 19 33	Maintain APZs for infrastructure  Develop Emergency Management Plan for High Risk Monitor/maintain LGA SFAZ in Very High Risk Area Monitor/maintain Private APZ Very High Risk areas	Other Private LGA Private		RFS RFS RFS RFS	[1819] [1920] [2021] [1718] [1819] [1920] [2021]	[2122] [2122] [2122] [2122] [2122]
3C (High)	127	SDN Childrens Services	Dalmeny	Human Settlement	Special Fire Protection	Preparedness Hazard Reduction Preparedness Hazard Reduction	45 34 19 33 34 17 19 33	Maintain APZs for infrastructure  Develop Emergency Management Plan for High Risk Monitor/maintain LGA SFAZ in Very High Risk Area Monitor/maintain Private APZ Very High Risk areas Develop Emergency Management Plan for High Risk Monitor/maintain LGA APZs in Very High Risk areas Monitor/maintain LGA SFAZ in Very High Risk Area Monitor/maintain LGA SFAZ in Very High Risk Area	Other Private LGA Private Private LGA LGA LGA Private		RFS RFS RFS RFS RFS	[1819] [1920] [2021] [1718] [1819] [1920] [2021] [1718] [1819] [1920] [2021] [1718] [1819] [1920] [2021] [1718] [1819] [1920] [2021] [1718] [1819] [1920] [2021] [1718] [1819] [1920] [2021] [1718] [1819] [1920] [2021] [1718] [1819] [1920] [2021] [1718] [1819] [1920] [2021]	] [2122] ] [2122] ] [2122] ] [2122] ] [2122] ] [2122] ] [2122] ] [2122]
3C (High)	127 128 129	SDN Childrens Services  Surf Beach Childcare Centre  IRT Ruth Place		Human Settlement Human Settlement Human Settlement	Special Fire Protection  Special Fire Protection  Special Fire Protection	Preparedness Hazard Reduction Preparedness	45 34 19 33 34 17	Maintain APZs for infrastructure  Develop Emergency Management Plan for High Risk Monitor/maintain LGA SFAZ in Very High Risk Area  Monitor/maintain Private APZ Very High Risk areas Develop Emergency Management Plan for High Risk Monitor/maintain LGA APZs in Very High Risk areas Monitor/maintain LGA SFAZ in Very High Risk Area	Other Private LGA Private Private Private LGA LGA		RFS RFS RFS RFS	[1819] [1920] [2021] [1718] [1819] [1920] [2021] [1718] [1819] [1920] [2021] [1718] [1819] [1920] [2021] [1718] [1819] [1920] [2021] [1718] [1819] [1920] [2021] [1718] [1819] [1920] [2021] [1718] [1819] [1920] [2021] [1718] [1819] [1920] [2021] [1718] [1819] [1920] [2021] [1718] [1819] [1920] [2021]	[2122]   [2122]   [2122]   [2122]   [2122]   [2122]   [2122]   [2122]   [2122]
3C (High)	127	SDN Childrens Services Surf Beach Childcare Centre	Dalmeny Narooma	Human Settlement Human Settlement	Special Fire Protection  Special Fire Protection	Preparedness Hazard Reduction Preparedness Hazard Reduction Preparedness	45 34 19 33 34 17 19 33 34 34 33 34 34	Maintain APZs for infrastructure  Develop Emergency Management Plan for High Risk Monitor/maintain LGA SFAZ in Very High Risk Area Monitor/maintain LGA SFAZ in Very High Risk Area Monitor/maintain Private APZ Very High Risk areas Develop Emergency Management Plan for High Risk Monitor/maintain LGA APZs in Very High Risk areas Monitor/maintain LGA SFAZ in Very High Risk Area Monitor/maintain Private APZ Very High Risk areas Develop Emergency Management Plan for High Risk Monitor/maintain Private APZ Very High Risk areas Develop Emergency Management Plan for High Risk	Other Private LGA Private Private LGA LGA LGA Private Private Private Private Private Private		RFS	[1819] [1920] [2021] [1718] [1819] [1920] [2021] [1718] [1819] [1920] [2021] [1718] [1819] [1920] [2021] [1718] [1819] [1920] [2021] [1718] [1819] [1920] [2021] [1718] [1819] [1920] [2021] [1718] [1819] [1920] [2021] [1718] [1819] [1920] [2021] [1718] [1819] [1920] [2021] [1718] [1819] [1920] [2021] [1718] [1819] [1920] [2021] [1718] [1819] [1920] [2021] [1718] [1819] [1920] [2021]	[2122]   [2122]
3C (High)	127 128 129	SDN Childrens Services  Surf Beach Childcare Centre  IRT Ruth Place		Human Settlement Human Settlement Human Settlement	Special Fire Protection  Special Fire Protection  Special Fire Protection	Preparedness Hazard Reduction Preparedness Hazard Reduction Preparedness Hazard Reduction	45 34 19 33 34 17 19 33 34 33 34 28	Maintain APZs for infrastructure Develop Emergency Management Plan for High Risk Monitor/maintain LGA SFAZ in Very High Risk Area Monitor/maintain Private APZ Very High Risk areas Develop Emergency Management Plan for High Risk Monitor/maintain LGA APZs in Very High Risk areas Monitor/maintain LGA SFAZ in Very High Risk Area Monitor/maintain Private APZ Very High Risk areas Develop Emergency Management Plan for High Risk Monitor/maintain Private APZ Very High Risk areas Develop Emergency Management Plan for High Risk Monitor/maintain Private APZ Very High Risk areas Develop Emergency Management Plan for High Risk Monitor/maintain NPWS SFAZ in High Risk areas	Other Private LGA Private Private LGA LGA LGA Private Private LGA Private Private Private Private Private Private Private		RFS RFS RFS RFS RFS RFS RFS RFS RFS	[1819] [1920] [2021] [1718] [1819] [1920] [2021] [1718] [1819] [1920] [2021] [1718] [1819] [1920] [2021] [1718] [1819] [1920] [2021] [1718] [1819] [1920] [2021] [1718] [1819] [1920] [2021] [1718] [1819] [1920] [2021] [1718] [1819] [1920] [2021] [1718] [1819] [1920] [2021] [1718] [1819] [1920] [2021] [1718] [1819] [1920] [2021] [1718] [1819] [1920] [2021] [1718] [1819] [1920] [2021] [1718] [1819] [1920] [2021]	[2122]   [2122]
3C (High)	127 128 129 130	SDN Childrens Services  Surf Beach Childcare Centre  IRT Ruth Place  Famboro Motel  Carl's Mountain		Human Settlement Human Settlement Human Settlement Human Settlement Economic	Special Fire Protection  Special Fire Protection  Special Fire Protection  Special Fire Protection  Infrastructure	Preparedness Hazard Reduction	45 34 19 33 34 17 19 33 34 33 34 28 29 56	Maintain APZs for infrastructure  Develop Emergency Management Plan for High Risk Monitor/maintain LGA SFAZ in Very High Risk Area Monitor/maintain Private APZ Very High Risk Area Monitor/maintain Private APZ Very High Risk Areas Develop Emergency Management Plan for High Risk Monitor/maintain LGA APZs in Very High Risk Area Monitor/maintain LGA SFAZ in Very High Risk Area Monitor/maintain Private APZ Very High Risk areas Develop Emergency Management Plan for High Risk Monitor/maintain Private APZ Very High Risk areas Develop Emergency Management Plan for High Risk Monitor/maintain NPWS SFAZ in High Risk areas Monitor/maintain APZs on NP in High Risk areas Monitor/maintain APZs on NP in High Risk areas Monitor/maintain TI CL APZ in High risk areas	Other     Private     LGA     Private     Private     Private     Private     LGA     LGA     LGA     Private     Private     Private     Private     Private     Private     NPWS     NPWS     CL		RFS	[1819] [1920] [2021] [1718] [1819] [1920] [2021] [1718] [1819] [1920] [2021] [1718] [1819] [1920] [2021] [1718] [1819] [1920] [2021] [1718] [1819] [1920] [2021] [1718] [1819] [1920] [2021] [1718] [1819] [1920] [2021] [1718] [1819] [1920] [2021] [1718] [1819] [1920] [2021] [1718] [1819] [1920] [2021] [1718] [1819] [1920] [2021] [1718] [1819] [1920] [2021] [1718] [1819] [1920] [2021] [1718] [1819] [1920] [2021] [1718] [1819] [1920] [2021] [1718] [1819] [1920] [2021] [1718] [1819] [1920] [2021]	
3C (High)	127 128 129 130 131 132	SDN Childrens Services Surf Beach Childcare Centre  IRT Ruth Place Farnboro Motel Carl's Mountain South Durras Telstra Tower		Human Settlement Human Settlement Human Settlement Human Settlement Economic Economic	Special Fire Protection  Special Fire Protection  Special Fire Protection  Special Fire Protection  Infrastructure  Infrastructure	Preparedness Hazard Reduction Hazard Reduction	45 34 19 33 34 17 19 33 34 33 34 28 29 56 65	Maintain APZs for infrastructure  Develop Emergency Management Plan for High Risk Monitor/maintain LGA SFAZ in Very High Risk Area Monitor/maintain Private APZ Very High Risk Area Monitor/maintain Private APZ Very High Risk areas Develop Emergency Management Plan for High Risk Monitor/maintain LGA APZs in Very High Risk Area Monitor/maintain LGA SFAZ in Very High Risk Area Monitor/maintain Private APZ Very High Risk areas Develop Emergency Management Plan for High Risk Monitor/maintain Private APZ Very High Risk areas Develop Emergency Management Plan for High Risk Monitor/maintain NPWS SFAZ in High Risk areas Monitor/maintain TI CL APZ in High Risk areas Monitor/maintain TI CL APZ in High risk areas Monitor/maintain TI CL SFAZ in High risk areas	Other Private LGA Private Private LGA LGA LGA Private Private Private Private Private Private Private Private CL CL CL		RFS	[1819] [1920] [2021] [1718] [1819] [1920] [2021]	
	127 128 129 130 131 132 133 134	SDN Childrens Services  Surf Beach Childcare Centre  IRT Ruth Place  Farnboro Motel  Carl's Mountain  South Durras Telstra Tower  Boundary Comms Tower  Plumwood Fire Tower		Human Settlement Human Settlement Human Settlement Human Settlement Economic Economic Economic Economic	Special Fire Protection  Special Fire Protection  Special Fire Protection  Special Fire Protection  Infrastructure  Infrastructure  Infrastructure  Infrastructure	Preparedness Hazard Reduction Preparedness Hazard Reduction Preparedness Hazard Reduction Preparedness Hazard Reduction Hazard Reduction Hazard Reduction Hazard Reduction Hazard Reduction	45 34 19 33 34 17 19 33 34 33 34 28 29 56 65 29 29	Maintain APZs for infrastructure  Develop Emergency Management Plan for High Risk Monitor/maintain LGA SFAZ in Very High Risk Area Monitor/maintain Private APZ Very High Risk Area Monitor/maintain Private APZ Very High Risk areas Develop Emergency Management Plan for High Risk Monitor/maintain LGA APZs in Very High Risk Area Monitor/maintain LGA SFAZ in Very High Risk Area Monitor/maintain Private APZ Very High Risk areas Develop Emergency Management Plan for High Risk Monitor/maintain Private APZ Very High Risk areas Develop Emergency Management Plan for High Risk Monitor/maintain NPWS SFAZ in High Risk areas Monitor/maintain APZs on NP in High Risk areas Monitor/maintain TI CL APZ in High risk areas Monitor/maintain TI CL SFAZ in High risk areas Monitor/maintain APZs on NP in High Risk areas Monitor/maintain APZs on NP in High Risk areas Monitor/maintain APZs on NP in High Risk areas	Other Private LGA Private Private Private Private LGA LGA LGA Private NPWS NPWS NPWS CL CL NPWS NPWS NPWS		RFS	(1819)   (1920)   (2021)   (1718)   (1819)   (1920)   (1819)   (1920)   (1819)   (1920)   (1819)   (1920)   (1819)   (1920)   (1819)   (1920)   (1819)   (1920)   (1819)   (1819)   (1819)   (1819)   (1819)   (1819)   (1819)   (1819)   (1819)   (	2122       2122       2122
	127 128 129 130 131 132 133 134 135	SDN Childrens Services  Surf Beach Childcare Centre  IRT Ruth Place  Farnboro Motel  Carl's Mountain  South Durras Telstra Tower  Boundary Comms Tower  Plumwood Fire Tower  Big Bit Comms Tower		Human Settlement Human Settlement Human Settlement Human Settlement Economic Economic Economic Economic Economic	Special Fire Protection  Special Fire Protection  Special Fire Protection  Special Fire Protection  Infrastructure  Infrastructure  Infrastructure  Infrastructure  Infrastructure	Preparedness Hazard Reduction Preparedness Hazard Reduction Preparedness Hazard Reduction Preparedness Hazard Reduction	45 34 19 33 34 17 19 33 34 33 34 28 29 56 65 29 56	Maintain APZs for infrastructure  Develop Emergency Management Plan for High Risk Monitor/maintain LGA SFAZ in Very High Risk Area  Monitor/maintain LGA SFAZ in Very High Risk Area  Monitor/maintain Private APZ Very High Risk Areas  Develop Emergency Management Plan for High Risk Monitor/maintain LGA APZs in Very High Risk Area  Monitor/maintain LGA SFAZ in Very High Risk Area  Monitor/maintain Private APZ Very High Risk areas  Develop Emergency Management Plan for High Risk Monitor/maintain Private APZ Very High Risk areas  Develop Emergency Management Plan for High Risk Monitor/maintain Private APZ Very High Risk areas  Develop Emergency Management Plan for High Risk Monitor/maintain TI CL SFAZ in High Risk areas  Monitor/maintain TI CL APZ in High risk areas  Monitor/maintain APZs on NP in High Risk areas  Monitor/maintain TI CL APZ in High risk areas	Other Private LGA Private Private LGA Private Private LGA LGA LGA Private Private Private Private Private Private Private NPWS NPWS CL CL NPWS NPWS CL CL CL NPWS NPWS CCL CL		RFS	[1819] [1920] [2021] [1718] [1819] [1920] [2021]	(2122)
	127 128 129 130 131 132 133 134	SDN Childrens Services  Surf Beach Childcare Centre  IRT Ruth Place  Farnboro Motel  Carl's Mountain  South Durras Telstra Tower  Boundary Comms Tower  Plumwood Fire Tower		Human Settlement Human Settlement Human Settlement Human Settlement Economic Economic Economic Economic	Special Fire Protection  Special Fire Protection  Special Fire Protection  Special Fire Protection  Infrastructure  Infrastructure  Infrastructure  Infrastructure	Preparedness Hazard Reduction Hazard Reduction Hazard Reduction Hazard Reduction	45 34 19 33 34 17 19 33 34 33 34 28 29 56 65 29 29	Maintain APZs for infrastructure  Develop Emergency Management Plan for High Risk Monitor/maintain LGA SFAZ in Very High Risk Area Monitor/maintain Private APZ Very High Risk Area Monitor/maintain Private APZ Very High Risk areas Develop Emergency Management Plan for High Risk Monitor/maintain LGA APZs in Very High Risk Area Monitor/maintain LGA SFAZ in Very High Risk Area Monitor/maintain Private APZ Very High Risk areas Develop Emergency Management Plan for High Risk Monitor/maintain Private APZ Very High Risk areas Develop Emergency Management Plan for High Risk Monitor/maintain NPWS SFAZ in High Risk areas Monitor/maintain APZs on NP in High Risk areas Monitor/maintain TI CL APZ in High risk areas Monitor/maintain TI CL SFAZ in High risk areas Monitor/maintain APZs on NP in High Risk areas Monitor/maintain APZs on NP in High Risk areas Monitor/maintain APZs on NP in High Risk areas	Other Private LGA Private Private Private Private LGA LGA LGA Private NPWS NPWS NPWS CL CL NPWS NPWS NPWS		RFS	(1819)   (1920)   (2021)   (1718)   (1819)   (1920)   (1819)   (1920)   (1819)   (1920)   (1819)   (1920)   (1819)   (1920)   (1819)   (1920)   (1819)   (1920)   (1819)   (1819)   (1819)   (1819)   (1819)   (1819)   (1819)   (1819)   (1819)   (	(2122)
	127 128 129 130 131 132 133 134 135 136 137 138	SDN Childrens Services  Surf Beach Childcare Centre  IRT Ruth Place  Farnboro Motel  Carl's Mountain  South Durras Telstra Tower  Boundary Comms Tower  Plumwood Fire Tower  Big Bit Comms Tower  Filtration Plant - Tilba  Mogo Public School  St Peter's Catholic School		Human Settlement Human Settlement Human Settlement Human Settlement Economic Economic Economic Economic Economic Human Settlement Human Settlement	Special Fire Protection  Special Fire Protection  Special Fire Protection  Special Fire Protection  Infrastructure  Infrastructure  Infrastructure  Infrastructure  Infrastructure  Infrastructure  Special Fire Protection  Special Fire Protection	Preparedness Hazard Reduction Preparedness Hazard Reduction Preparedness Hazard Reduction Preparedness Hazard Reduction	45 34 19 33 34 17 19 33 34 33 34 28 29 56 65 29 29 56 49	Maintain APZs for infrastructure Develop Emergency Management Plan for High Risk Monitor/maintain LGA SFAZ in Very High Risk Area Monitor/maintain Private APZ Very High Risk Area Develop Emergency Management Plan for High Risk Monitor/maintain LGA APZs in Very High Risk Areas Monitor/maintain LGA APZs in Very High Risk Area Monitor/maintain Private APZ Very High Risk Area Monitor/maintain Private APZ Very High Risk areas Develop Emergency Management Plan for High Risk Monitor/maintain Private APZ Very High Risk areas Develop Emergency Management Plan for High Risk Monitor/maintain Private APZ Very High Risk areas Monitor/maintain Ti CL SPZ in High Risk areas Monitor/maintain APZs on NP in High Risk areas Monitor/maintain TI CL SFAZ in High risk areas Monitor/maintain APZs on NP in High Risk areas	Other Private LGA Private Private Private Private LGA LGA LGA Private Private Private Private Private Private Private NPWS NPWS CL CL NPWS NPWS CL LGA		RFS	[1819] [1920] [2021] [1718] [1819] [1920] [2021]	(2122)
	127 128 129 130 131 132 133 134 135 136 137	SDN Childrens Services  Surf Beach Childcare Centre  IRT Ruth Place  Farnboro Motel  Carl's Mountain  South Durras Telstra Tower  Boundary Comms Tower  Plumwood Fire Tower  Big Bit Comms Tower  Filtration Plant - Tilba  Mogo Public School		Human Settlement Human Settlement Human Settlement Human Settlement Economic Economic Economic Economic Economic Human Settlement	Special Fire Protection  Special Fire Protection  Special Fire Protection  Special Fire Protection  Infrastructure  Infrastructure  Infrastructure  Infrastructure  Infrastructure  Infrastructure  Infrastructure  Special Fire Protection	Preparedness Hazard Reduction Preparedness Hazard Reduction Preparedness Hazard Reduction Preparedness Hazard Reduction	45 34 19 33 34 17 19 33 34 33 34 28 29 56 65 29 56	Maintain APZs for infrastructure  Develop Emergency Management Plan for High Risk Monitor/maintain LGA SFAZ in Very High Risk Area  Monitor/maintain LGA SFAZ in Very High Risk Area  Monitor/maintain Private APZ Very High Risk Areas  Develop Emergency Management Plan for High Risk Monitor/maintain LGA APZs in Very High Risk Area  Monitor/maintain LGA SFAZ in Very High Risk Area  Monitor/maintain Private APZ Very High Risk areas  Develop Emergency Management Plan for High Risk Monitor/maintain Private APZ Very High Risk areas  Develop Emergency Management Plan for High Risk Monitor/maintain Private APZ Very High Risk areas  Develop Emergency Management Plan for High Risk Monitor/maintain TI CL SFAZ in High Risk areas  Monitor/maintain TI CL APZ in High risk areas  Monitor/maintain APZs on NP in High Risk areas  Monitor/maintain TI CL APZ in High risk areas	Other Private LGA Private Private LGA Private Private LGA LGA LGA Private Private Private Private Private Private Private NPWS NPWS CL CL NPWS NPWS CL CL CL NPWS NPWS CCL CL		RFS	[1819] [1920] [2021] [1718] [1819] [1920] [2021]	(2122)
	127 128 129 130 131 132 133 134 135 136 137 138 139 140	SDN Childrens Services  Surf Beach Childcare Centre  IRT Ruth Place  Farnboro Motel  Carl's Mountain  South Durras Telstra Tower  Boundary Comms Tower  Plumwood Fire Tower  Big Bit Comms Tower  Filtration Plant - Tilba  Mogo Public School  St Peter's Catholic School  Turlinjah/Coila/Bergalia  Sunshine Bay Public School  Kianga Telstra Site		Human Settlement Human Settlement Human Settlement Human Settlement Economic Economic Economic Economic Economic Human Settlement Human Settlement Human Settlement Human Settlement Human Settlement Human Settlement Economic	Special Fire Protection  Special Fire Protection  Special Fire Protection  Special Fire Protection  Infrastructure  Infrastructure  Infrastructure  Infrastructure  Infrastructure  Infrastructure  Special Fire Protection  Special Fire Protection  Residential  Special Fire Protection  Infrastructure	Preparedness Hazard Reduction Preparedness Hazard Reduction Preparedness Hazard Reduction Preparedness Hazard Reduction	45 34 19 33 34 17 19 33 34 33 34 28 29 56 65 29 29 56 49	Maintain APZs for infrastructure Develop Emergency Management Plan for High Risk Monitor/maintain LGA SFAZ in Very High Risk Area Monitor/maintain Private APZ Very High Risk Area Develop Emergency Management Plan for High Risk Monitor/maintain LGA APZs in Very High Risk Areas Monitor/maintain LGA APZs in Very High Risk Area Monitor/maintain Private APZ Very High Risk Area Monitor/maintain Private APZ Very High Risk areas Develop Emergency Management Plan for High Risk Monitor/maintain Private APZ Very High Risk areas Develop Emergency Management Plan for High Risk Monitor/maintain Private APZ Very High Risk areas Monitor/maintain Ti CL SPZ in High Risk areas Monitor/maintain APZs on NP in High Risk areas Monitor/maintain TI CL SFAZ in High risk areas Monitor/maintain APZs on NP in High Risk areas	Other Private LGA Private Private Private Private LGA LGA LGA Private Private Private Private Private Private Private NPWS NPWS CL CL NPWS NPWS CL LGA		RFS	[1819] [1920] [2021] [1718] [1819] [1920] [2021]	(2122)
	127 128 129 130 131 132 133 134 135 136 137 138 139 140 141 142	SDN Childrens Services  Surf Beach Childcare Centre  IRT Ruth Place  Farnboro Motel  Carl's Mountain  South Durras Telstra Tower  Boundary Comms Tower  Plumwood Fire Tower  Big Bit Comms Tower  Filtration Plant - Tilba  Mogo Public School  St Peter's Catholic School  Turlinjah/Colla/Bergalia  Sunshine Bay Public School  Kianga Telstra Title  Grants Telstra Tower		Human Settlement Human Settlement Human Settlement Human Settlement Economic Economic Economic Economic Economic Economic Human Settlement Human Settlement Human Settlement Human Settlement Human Settlement	Special Fire Protection  Special Fire Protection  Special Fire Protection  Special Fire Protection  Infrastructure  Infrastructure  Infrastructure  Infrastructure  Infrastructure  Infrastructure  Special Fire Protection  Special Fire Protection  Special Fire Protection  Special Fire Protection	Preparedness Hazard Reduction Preparedness Hazard Reduction Preparedness Hazard Reduction Preparedness Hazard Reduction	45 34 19 33 34 17 19 33 34 33 34 28 29 56 65 29 29 56 49	Maintain APZs for infrastructure Develop Emergency Management Plan for High Risk Monitor/maintain LGA SFAZ in Very High Risk Area Monitor/maintain Private APZ Very High Risk Area Develop Emergency Management Plan for High Risk Monitor/maintain LGA APZs in Very High Risk Areas Monitor/maintain LGA APZs in Very High Risk Area Monitor/maintain Private APZ Very High Risk Area Monitor/maintain Private APZ Very High Risk areas Develop Emergency Management Plan for High Risk Monitor/maintain Private APZ Very High Risk areas Develop Emergency Management Plan for High Risk Monitor/maintain Private APZ Very High Risk areas Monitor/maintain Ti CL SPZ in High Risk areas Monitor/maintain APZs on NP in High Risk areas Monitor/maintain TI CL SFAZ in High risk areas Monitor/maintain APZs on NP in High Risk areas Monitor/maintain TI CL APZ in High risk areas Monitor/maintain APZs on NP in High Risk areas Monitor/maintain TI CL APZ in High risk areas Monitor/maintain TI CL APZ in High risk areas Monitor/maintain TI CL APZ in High risk areas	Other Private LGA Private Private Private Private LGA LGA LGA Private Private Private Private Private Private Private NPWS NPWS CL CL NPWS NPWS CL LGA		RFS	[1819] [1920] [2021] [1718] [1819] [1920] [2021]	(2122)
	127 128 129 130 131 132 133 134 135 136 137 138 139 140 141 142 143 144	SDN Childrens Services  Surf Beach Childcare Centre  IRT Ruth Place  Famboro Motel  Carl's Mountain  South Durras Telstra Tower  Boundary Comms Tower  Plumwood Fire Tower  Big Bit Comms Tower  Filtration Plant - Tilba  Mogo Public School  St Peter's Catholic School  Turlinjah/Coila/Bergalia  Sunshine Bay Public School  Kianga Telstra Tower  Beashels Telstra Tower  Beashels Telstra Tower		Human Settlement Human Settlement Human Settlement Human Settlement Economic Economic Economic Economic Economic Human Settlement Human Settlement Human Settlement Human Settlement Economic Economic Economic Economic Economic Economic	Special Fire Protection  Special Fire Protection  Special Fire Protection  Special Fire Protection  Infrastructure  Infrastructure  Infrastructure  Infrastructure  Infrastructure  Special Fire Protection  Special Fire Protection  Special Fire Protection  Infrastructure	Preparedness Hazard Reduction Preparedness Hazard Reduction Preparedness Hazard Reduction Preparedness Hazard Reduction	45 34 19 33 34 17 19 33 34 33 34 28 29 56 65 29 29 56 49	Maintain APZs for infrastructure Develop Emergency Management Plan for High Risk Monitor/maintain LGA SFAZ in Very High Risk Area Monitor/maintain Private APZ Very High Risk Area Develop Emergency Management Plan for High Risk Monitor/maintain LGA APZs in Very High Risk Areas Monitor/maintain LGA APZs in Very High Risk Area Monitor/maintain Private APZ Very High Risk Area Monitor/maintain Private APZ Very High Risk areas Develop Emergency Management Plan for High Risk Monitor/maintain Private APZ Very High Risk areas Develop Emergency Management Plan for High Risk Monitor/maintain Private APZ Very High Risk areas Monitor/maintain Ti CL SPZ in High Risk areas Monitor/maintain APZs on NP in High Risk areas Monitor/maintain TI CL SFAZ in High risk areas Monitor/maintain APZs on NP in High Risk areas Monitor/maintain TI CL APZ in High risk areas Monitor/maintain APZs on NP in High Risk areas Monitor/maintain TI CL APZ in High risk areas Monitor/maintain TI CL APZ in High risk areas Monitor/maintain TI CL APZ in High risk areas	Other Private LGA Private Private Private Private LGA LGA LGA Private Private Private Private Private Private Private NPWS NPWS CL CL NPWS NPWS CL LGA		RFS	[1819] [1920] [2021] [1718] [1819] [1920] [2021]	(2122)
	127 128 129 130 131 132 133 134 135 136 137 138 139 140 141 142 143	SDN Childrens Services  Surf Beach Childcare Centre  IRT Ruth Place  Famboro Motel  Carl's Mountain  South Durras Telstra Tower  Boundary Comms Tower  Plumwood Fire Tower  Big Bit Comms Tower  Filtration Plant - Tilba  Mogo Public School  St Peter's Catholic School  Turlinjah/Coila/Bergalia  Sunshine Bay Public School  Klanga Telstra Site  Grants Telstra Tower  Beashels Telstra Tower		Human Settlement Human Settlement Human Settlement Human Settlement Economic Economic Economic Economic Economic Economic Human Settlement Human Settlement Human Settlement Human Settlement Economic Economic	Special Fire Protection  Special Fire Protection  Special Fire Protection  Special Fire Protection  Infrastructure  Infrastructure  Infrastructure  Infrastructure  Infrastructure  Infrastructure  Special Fire Protection  Special Fire Protection  Residential  Special Fire Protection  Infrastructure  Infrastructure  Infrastructure  Infrastructure  Infrastructure  Infrastructure  Infrastructure  Infrastructure	Preparedness Hazard Reduction Preparedness Hazard Reduction Preparedness Hazard Reduction Preparedness Hazard Reduction	45 34 19 33 34 17 19 33 34 28 29 56 65 29 56 49	Maintain APZs for infrastructure  Develop Emergency Management Plan for High Risk Monitor/maintain LGA SFAZ in Very High Risk Area Monitor/maintain Private APZ very High Risk Area Monitor/maintain Private APZ very High Risk areas Develop Emergency Management Plan for High Risk Monitor/maintain LGA APZs in Very High Risk areas Monitor/maintain Private APZ very High Risk areas Monitor/maintain Private APZ very High Risk areas Develop Emergency Management Plan for High Risk Monitor/maintain Private APZ very High Risk areas Develop Emergency Management Plan for High Risk Monitor/maintain NPWS SFAZ in High Risk areas Monitor/maintain NPWS SFAZ in High Risk areas Monitor/maintain TI CL APZ in High risk areas Monitor/maintain TI CL SFAZ in High risk areas Monitor/maintain APZs on NP in High Risk areas Monitor/maintain APZs on NP in High Risk areas Monitor/maintain TI CL APZ in High risk areas	Other Private LGA Private Private Private Private LGA LGA LGA LGA Private Private Private Private Private NPWS NPWS CL CL CL NPWS NPWS CL LGA Private NPWS NPWS NPWS CL CL CL NPWS NPWS NPWS NPWS NPWS NPWS NPWS NPWS		RFS	[1819] [1920] [2021] [1718] [1819] [1920] [2021]	(2122)
	127 128 129 130 131 132 133 134 135 136 137 138 139 140 141 142 143 144	SDN Childrens Services  Surf Beach Childcare Centre  IRT Ruth Place  Famboro Motel  Carl's Mountain  South Durras Telstra Tower  Boundary Comms Tower  Plumwood Fire Tower  Big Bit Comms Tower  Filtration Plant - Tilba  Mogo Public School  St Peter's Catholic School  Turlinjah/Coila/Bergalia  Sunshine Bay Public School  Kianga Telstra Tower  Beashels Telstra Tower  Beashels Telstra Tower		Human Settlement Human Settlement Human Settlement Human Settlement Economic Economic Economic Economic Economic Human Settlement Human Settlement Human Settlement Human Settlement Economic Economic Economic Economic Economic Economic	Special Fire Protection  Special Fire Protection  Special Fire Protection  Special Fire Protection  Infrastructure  Infrastructure  Infrastructure  Infrastructure  Infrastructure  Special Fire Protection  Special Fire Protection  Special Fire Protection  Infrastructure	Preparedness Hazard Reduction Preparedness Hazard Reduction Preparedness Hazard Reduction Preparedness Hazard Reduction	45 34 19 33 34 17 19 33 34 33 34 28 29 56 65 29 29 56 49	Maintain APZs for infrastructure Develop Emergency Management Plan for High Risk Monitor/maintain LGA SFAZ in Very High Risk Area Monitor/maintain Private APZ Very High Risk Area Develop Emergency Management Plan for High Risk Monitor/maintain LGA APZs in Very High Risk Areas Monitor/maintain LGA APZs in Very High Risk Area Monitor/maintain Private APZ Very High Risk Area Monitor/maintain Private APZ Very High Risk areas Develop Emergency Management Plan for High Risk Monitor/maintain Private APZ Very High Risk areas Develop Emergency Management Plan for High Risk Monitor/maintain Private APZ Very High Risk areas Monitor/maintain Ti CL SPZ in High Risk areas Monitor/maintain APZs on NP in High Risk areas Monitor/maintain TI CL SFAZ in High risk areas Monitor/maintain APZs on NP in High Risk areas Monitor/maintain TI CL APZ in High risk areas Monitor/maintain APZs on NP in High Risk areas Monitor/maintain TI CL APZ in High risk areas Monitor/maintain TI CL APZ in High risk areas Monitor/maintain TI CL APZ in High risk areas	Other Private LGA Private Private Private Private LGA LGA LGA Private Private Private Private Private Private Private NPWS NPWS CL CL NPWS NPWS CL LGA		RFS	(1819) (1920) (2021)     (1718) (1819) (1920) (2021)	[2122]   [2122]
	127 128 129 130 131 132 133 134 135 136 137 138 139 140 141 142 143 144 145	SDN Childrens Services  Surf Beach Childcare Centre  IRT Ruth Place  Famboro Motel  Carl's Mountain  South Durras Telstra Tower  Boundary Comms Tower  Plumwood Fire Tower  Big Bit Comms Tower  Filtration Plant - Tilba  Mogo Public School  St Peter's Catholic School  Turlinjah/Coila/Bergalia  Sunshine Bay Public School  Kianga Telstra Site  Grants Telstra Tower  Beashels Telstra Tower  Round Hill Communications Site  Bolaro Telstra Tower		Human Settlement Human Settlement Human Settlement Human Settlement Economic Economic Economic Economic Economic Human Settlement Human Settlement Human Settlement Economic Economic Economic Economic Economic Economic	Special Fire Protection  Special Fire Protection  Special Fire Protection  Special Fire Protection  Infrastructure  Infrastructure  Infrastructure  Infrastructure  Infrastructure  Infrastructure  Special Fire Protection  Residential  Special Fire Protection  Infrastructure	Preparedness Hazard Reduction	45 34 19 33 34 17 19 33 34 17 19 33 34 28 29 56 65 29 29 56 49 66 66 67 68	Maintain APZs for infrastructure Develop Emergency Management Plan for High Risk Monitor/maintain LGA SFAZ in Very High Risk Area Monitor/maintain Private APZ Very High Risk Area Develop Emergency Management Plan for High Risk Monitor/maintain LGA APZs in Very High Risk Areas Monitor/maintain LGA APZs in Very High Risk Area Monitor/maintain Private APZ Very High Risk Area Monitor/maintain Private APZ Very High Risk areas Develop Emergency Management Plan for High Risk Monitor/maintain Private APZ Very High Risk areas Develop Emergency Management Plan for High Risk Monitor/maintain NPWS SFAZ in High Risk areas Monitor/maintain APZs on NP in High Risk areas Monitor/maintain TI CL SFAZ in High risk areas Monitor/maintain APZs on NP in High Risk areas Monitor/maintain APZs on NP in High Risk areas Monitor/maintain TI CL APZ in High risk areas Monitor/maintain LGA APZs in Medium Risk areas Monitor/maintain Private APZ in Medium Risk areas Monitor/maintain LGA APZs in Medium Risk areas Monitor/maintain TI CL APZ in Medium risk areas	Other Private LGA Private LGA Private Private LGA LGA LGA Private Private Private Private Private Private Private NPWS NPWS CL CL NPWS NPWS NPWS CL LGA Private NPWS NPWS NPWS CL CL LGA Private NPWS NPWS NPWS NPWS NPWS CL LGA		RFS	[1718] [1819] [1920] [2021] [1718] [1819] [1920] [2021]	[2122]   [2122]
	127 128 129 130 131 132 133 134 135 136 137 138 139 140 141 142 143 144	SDN Childrens Services  Surf Beach Childcare Centre  IRT Ruth Place  Famboro Motel  Carl's Mountain  South Durras Telstra Tower  Boundary Comms Tower  Plumwood Fire Tower  Big Bit Comms Tower  Filtration Plant - Tilba  Mogo Public School  St Peter's Catholic School  Turlinjah/Coila/Bergalia  Sunshine Bay Public School  Kianga Telstra Tower  Beashels Telstra Tower  Beashels Telstra Tower		Human Settlement Human Settlement Human Settlement Human Settlement Economic Economic Economic Economic Economic Human Settlement Human Settlement Human Settlement Human Settlement Economic Economic Economic Economic Economic Economic	Special Fire Protection  Special Fire Protection  Special Fire Protection  Special Fire Protection  Infrastructure  Infrastructure  Infrastructure  Infrastructure  Infrastructure  Special Fire Protection  Special Fire Protection  Special Fire Protection  Infrastructure	Preparedness Hazard Reduction Preparedness Hazard Reduction Preparedness Hazard Reduction Preparedness Hazard Reduction	45 34 19 33 34 17 19 33 34 34 33 34 28 29 56 65 29 29 56 65 49 66	Maintain APZs for infrastructure  Develop Emergency Management Plan for High Risk Monitor/maintain LGA SFAZ in Very High Risk Area Monitor/maintain Private APZ Very High Risk Area Develop Emergency Management Plan for High Risk Monitor/maintain LGA APZs in Very High Risk Area Monitor/maintain LGA APZs in Very High Risk Area Monitor/maintain Private APZ Very High Risk Area Monitor/maintain Private APZ Very High Risk areas Develop Emergency Management Plan for High Risk Monitor/maintain Private APZ Very High Risk areas Develop Emergency Management Plan for High Risk Monitor/maintain NPWS SFAZ in High Risk areas Monitor/maintain TI CL APZ in High Risk areas Monitor/maintain TI CL SFAZ in High risk areas Monitor/maintain APZs on NP in High Risk areas Monitor/maintain APZs on NP in High Risk areas Monitor/maintain APZs on NP in High Risk areas Monitor/maintain TI CL APZ in High risk areas Monitor/maintain APZs on NP in High Risk areas Monitor/maintain TI CL APZ in High risk areas Monitor/maintain LGA APZs in High risk areas Monitor/maintain Private APZ in Medium Risk areas  Monitor/maintain Private APZ in Medium Risk areas  Monitor/maintain LGA APZs in Medium Risk areas Monitor/maintain LGA APZs in Medium Risk areas	Other Private LGA Private Private Private Private LGA LGA LGA Private NPWS NPWS CL CL LGA Private Private LGA		RFS	(1819) (1920) (2021)     (1718) (1819) (1920) (2021)	[2122]
	127 128 129 130 131 132 133 134 135 136 137 138 139 140 141 142 143 144 145	SDN Childrens Services  Surf Beach Childcare Centre  IRT Ruth Place  Famboro Motel  Carl's Mountain  South Durras Telstra Tower  Boundary Comms Tower  Plumwood Fire Tower  Big Bit Comms Tower  Filtration Plant - Tilba  Mogo Public School  St Peter's Catholic School  Turlinjah/Coila/Bergalia  Sunshine Bay Public School  Kianga Telstra Site  Grants Telstra Tower  Beashels Telstra Tower  Round Hill Communications Site  Bolaro Telstra Tower		Human Settlement Human Settlement Human Settlement Human Settlement Economic Economic Economic Economic Economic Human Settlement Human Settlement Human Settlement Economic Economic Economic Economic Economic Economic	Special Fire Protection  Special Fire Protection  Special Fire Protection  Special Fire Protection  Infrastructure  Infrastructure  Infrastructure  Infrastructure  Infrastructure  Infrastructure  Special Fire Protection  Residential  Special Fire Protection  Infrastructure	Preparedness Hazard Reduction	45 34 19 33 34 17 19 33 34 17 19 33 34 28 29 56 65 29 29 56 49 66 66 67 68 69 70 71	Maintain APZs for infrastructure Develop Emergency Management Plan for High Risk Monitor/maintain LGA SFAZ in Very High Risk Area Monitor/maintain Private APZ Very High Risk Area Develop Emergency Management Plan for High Risk Monitor/maintain LGA APZs in Very High Risk Area Monitor/maintain LGA APZs in Very High Risk Area Monitor/maintain Private APZ Very High Risk Area Monitor/maintain Private APZ Very High Risk areas Develop Emergency Management Plan for High Risk Monitor/maintain Private APZ Very High Risk areas Develop Emergency Management Plan for High Risk Monitor/maintain Private APZ Very High Risk areas Develop Emergency Management Plan for High Risk Monitor/maintain Tri CL SFAZ in High Risk areas Monitor/maintain APZs on NP in High Risk areas Monitor/maintain TI CL SFAZ in High risk areas Monitor/maintain APZs on NP in High Risk areas Monitor/maintain TI CL APZ in High risk areas Monitor/maintain TI CL APZ in High risk areas Monitor/maintain TI CL APZ in High risk areas Monitor/maintain LGA APZs in High risk areas Monitor/maintain LGA APZs in Medium Risk areas Monitor/maintain Ti CL APZ in Medium Risk areas Monitor/maintain LGA APZs in Medium Risk areas Monitor/maintain LGA APZs in Medium Risk areas Monitor/maintain LGA SPAZ in Medium Risk areas Monitor/maintain LGA SPAZ in Medium Risk Area	Other Private LGA Private LGA Private Private LGA LGA LGA Private NPWS NPWS CL CL LGA LGA Private LGA CL Private LGA CL		RFS	(1819)   (1920)   (2021)   (1718)   (1819)   (1920)   (2021)   (	[2122]   [2122]
	127 128 129 130 131 132 133 134 135 136 137 138 139 140 141 142 143 144 145	SDN Childrens Services  Surf Beach Childcare Centre  IRT Ruth Place  Famboro Motel  Carl's Mountain  South Durras Telstra Tower  Boundary Comms Tower  Plumwood Fire Tower  Big Bit Comms Tower  Filtration Plant - Tilba  Mogo Public School  St Peter's Catholic School  Turlinjah/Coila/Bergalia  Sunshine Bay Public School  Kianga Telstra Site  Grants Telstra Tower  Beashels Telstra Tower  Round Hill Communications Site  Bolaro Telstra Tower		Human Settlement Human Settlement Human Settlement Human Settlement Economic Economic Economic Economic Economic Human Settlement Human Settlement Human Settlement Economic Economic Economic Economic Economic Economic	Special Fire Protection  Special Fire Protection  Special Fire Protection  Special Fire Protection  Infrastructure  Infrastructure  Infrastructure  Infrastructure  Infrastructure  Infrastructure  Special Fire Protection  Residential  Special Fire Protection  Infrastructure	Preparedness Hazard Reduction	45 34 19 33 34 17 19 33 34 17 19 33 34 34 28 29 56 65 29 29 56 49 66 67 66 67 68 69 70	Maintain APZs for infrastructure  Develop Emergency Management Plan for High Risk Monitor/maintain LGA SFAZ in Very High Risk Area  Monitor/maintain Private APZ Very High Risk Area  Develop Emergency Management Plan for High Risk Monitor/maintain LGA APZs in Very High Risk Area  Monitor/maintain LGA APZs in Very High Risk Area  Monitor/maintain Private APZ Very High Risk Area  Monitor/maintain Private APZ Very High Risk areas  Develop Emergency Management Plan for High Risk Monitor/maintain Private APZ Very High Risk areas  Develop Emergency Management Plan for High Risk Monitor/maintain NPWS SFAZ in High Risk areas  Monitor/maintain NPWS SFAZ in High Risk areas  Monitor/maintain TI CL APZ in High risk areas  Monitor/maintain TI CL SFAZ in High risk areas  Monitor/maintain APZs on NP in High Risk areas  Monitor/maintain APZs on NP in High Risk areas  Monitor/maintain TI CL APZ in High risk areas  Monitor/maintain APZs on NP in High Risk areas  Monitor/maintain LGA APZs in High risk areas  Monitor/maintain LGA APZs in Medium Risk areas  Monitor/maintain LGA APZs in Medium Risk areas  Monitor/maintain LGA APZs in Medium risk areas  Monitor/maintain TI CL APZ in Medium Risk areas  Monitor/maintain I LGA APZs in Medium Risk areas  Monitor/maintain I LGA SFAZ in Medium Risk areas  Monitor/maintain private SFAZ in Medium Risk area  Monitor/maintain I LGA SFAZ in Medium Risk Area	Other Private LGA Private Private Private Private LGA LGA LGA Private NPWS NPWS CL CL LGA Private LGA Private LGA		RFS	[1718] [1819] [1920] [2021] [1718] [1819] [1920] [2021]	[2122]   [
	127 128  129  130  131  132  133  134  135  136  137  138  139  140  141  142  143  144  145	SDN Childrens Services  Surf Beach Childcare Centre  IRT Ruth Place  Famboro Motel  Carl's Mountain  South Durras Telstra Tower  Boundary Comms Tower  Plumwood Fire Tower  Big Bit Comms Tower  Filtration Plant - Tilba  Mogo Public School  St Peter's Catholic School  Turlinjah/Colla/Bergalia  Sunshine Bay Public School  Kianga Telstra Tower  Beashels Telstra Tower  Beashels Telstra Tower  Round Hill Communications Site  Bolaro Telstra Tower  Narooma (South of Bridge)		Human Settlement Human Settlement Human Settlement Human Settlement Economic Economic Economic Economic Economic Economic Human Settlement Human Settlement Human Settlement Economic Human Settlement Human Settlement Human Settlement Human Settlement Human Settlement	Special Fire Protection  Special Fire Protection  Special Fire Protection  Special Fire Protection  Infrastructure  Residential	Preparedness Hazard Reduction Preparedness Hazard Reduction Preparedness Hazard Reduction Preparedness Hazard Reduction	45 34 19 33 34 17 19 33 34 17 19 33 34 28 29 56 65 29 29 56 49 66 67 68 69 70 71 72 66	Maintain APZs for infrastructure Develop Emergency Management Plan for High Risk Monitor/maintain LGA SFAZ in Very High Risk Area Monitor/maintain Private APZ Very High Risk Area Develop Emergency Management Plan for High Risk Monitor/maintain LGA SFAZ in Very High Risk Area Monitor/maintain LGA APZs in Very High Risk Area Monitor/maintain Private APZ Very High Risk Area Monitor/maintain Private APZ Very High Risk areas Develop Emergency Management Plan for High Risk Monitor/maintain Private APZ Very High Risk areas Develop Emergency Management Plan for High Risk Monitor/maintain NPWS SFAZ in High Risk areas Monitor/maintain NPWS SFAZ in High Risk areas Monitor/maintain TI CL SPAZ in High Risk areas Monitor/maintain TI CL SFAZ in High risk areas Monitor/maintain APZs on NP in High Risk areas Monitor/maintain TI CL APZ in High risk areas Monitor/maintain LGA APZs in High risk areas Monitor/maintain LGA APZs in Medium Risk areas Monitor/maintain LGA APZs in Medium Risk areas Monitor/maintain LGA SPAZ in Medium Risk areas	Other Private LGA Private Private Private Private LGA LGA LGA Private Private Private Private Private Private Private Private Private NPWS NPWS CL CL LGA LGA  LGA Private Private Private Private Private NPWS NPWS CL CL LGA  Private LGA CL Private LGA CL Private		RFS	[1718] [1819] [1920] [2021] [1718] [1819] [1920] [2021]	[2122]   [2122]
	127 128  129  130  131  132  133  134  135  136  137  138  139  140  141  142  143  144  145  146	SDN Childrens Services  Surf Beach Childcare Centre  IRT Ruth Place  Famboro Motel  Carl's Mountain  South Durras Telstra Tower  Boundary Comms Tower  Plumwood Fire Tower  Big Bit Comms Tower  Filtration Plant - Tilba  Mogo Public School  St Peter's Catholic School  Turlinjah/Colla/Bergalia  Sunshine Bay Public School  Kianga Telstra Tower  Beashels Telstra Tower  Round Hill Communications Site  Bolaro Telstra Tower  Narooma (South of Bridge)  Moruya  Batemans Bay High School		Human Settlement Human Settlement Human Settlement Human Settlement Economic Economic Economic Economic Economic Human Settlement Human Settlement Human Settlement Economic Economic Economic Economic Human Settlement Economic	Special Fire Protection  Special Fire Protection  Special Fire Protection  Special Fire Protection  Infrastructure  Infrastructure  Infrastructure  Infrastructure  Infrastructure  Infrastructure  Special Fire Protection  Residential  Special Fire Protection  Infrastructure  Residential  Special Fire Protection	Preparedness Hazard Reduction	45 34 19 33 34 17 19 33 34 34 33 34 28 29 56 65 29 29 56 66 65 66 66 67 68 69 70 71 72 66 66	Maintain APZs for infrastructure Develop Emergency Management Plan for High Risk Monitor/maintain LGA SFAZ in Very High Risk Area Monitor/maintain Private APZ Very High Risk Area Monitor/maintain GA APZs in Very High Risk areas Develop Emergency Management Plan for High Risk Monitor/maintain LGA APZs in Very High Risk areas Monitor/maintain Private APZ Very High Risk areas Monitor/maintain Private APZ Very High Risk areas Develop Emergency Management Plan for High Risk Monitor/maintain Private APZ Very High Risk areas Develop Emergency Management Plan for High Risk Monitor/maintain NPWS SFAZ in High Risk areas Monitor/maintain NPWS SFAZ in High Risk areas Monitor/maintain TI CL APZ in High Risk areas Monitor/maintain TI CL APZ in High risk areas Monitor/maintain APZs on NP in High Risk areas Monitor/maintain APZs on NP in High Risk areas Monitor/maintain TI CL APZ in Medium Risk areas Monitor/maintain TI CL APZ in Medium Risk areas Monitor/maintain TI CL APZ in Medium Risk areas Monitor/maintain TI CL SFAZ in Medium Risk areas	Other Private LGA Private Private Private Private LGA Private NPWS NPWS CL CL LGA Private LGA CL LGA Private		RFS	(1819)   (1920)   (2021)   (1718)   (1819)   (1920)   (2021)   (	[2122]   [
	127 128  129  130  131  132  133  134  135  136  137  138  139  140  141  142  143  144  145  146	SDN Childrens Services  Surf Beach Childcare Centre  IRT Ruth Place  Famboro Motel  Carl's Mountain  South Durras Telstra Tower  Boundary Comms Tower  Plumwood Fire Tower  Big Bit Comms Tower  Filtration Plant - Tilba  Mogo Public School  St Peter's Catholic School  Turlinjah/Coila/Bergalia  Sunshine Bay Public School  Kianga Telstra Site  Grants Telstra Tower  Beashelis Telstra Tower  Beashelis Telstra Tower  Round Hill Communications Site  Bolaro Telstra Tower  Narooma (South of Bridge)  Moruya  Batemans Bay High School  Borang Lake/Potato Point Rd/Horse Island Rd	Narooma	Human Settlement Human Settlement Human Settlement Human Settlement Economic Economic Economic Economic Economic Human Settlement Human Settlement Human Settlement Economic Economic Economic Economic Economic Human Settlement	Special Fire Protection  Special Fire Protection  Special Fire Protection  Special Fire Protection  Infrastructure  Residential  Residential	Preparedness Hazard Reduction Preparedness Hazard Reduction Preparedness Hazard Reduction Preparedness Hazard Reduction	45 34 19 33 34 17 19 33 34 17 19 33 34 28 29 56 65 29 29 56 49 66 67 68 69 70 71 72 66	Maintain APZs for infrastructure Develop Emergency Management Plan for High Risk Monitor/maintain LGA SFAZ in Very High Risk Area Monitor/maintain Private APZ Very High Risk Area Develop Emergency Management Plan for High Risk Monitor/maintain LGA SFAZ in Very High Risk Area Monitor/maintain LGA APZs in Very High Risk Area Monitor/maintain Private APZ Very High Risk Area Monitor/maintain Private APZ Very High Risk areas Develop Emergency Management Plan for High Risk Monitor/maintain Private APZ Very High Risk areas Develop Emergency Management Plan for High Risk Monitor/maintain NPWS SFAZ in High Risk areas Monitor/maintain NPWS SFAZ in High Risk areas Monitor/maintain TI CL SPAZ in High Risk areas Monitor/maintain TI CL SFAZ in High risk areas Monitor/maintain APZs on NP in High Risk areas Monitor/maintain TI CL APZ in High risk areas Monitor/maintain LGA APZs in High risk areas Monitor/maintain LGA APZs in Medium Risk areas Monitor/maintain LGA APZs in Medium Risk areas Monitor/maintain LGA SPAZ in Medium Risk areas	Other Private LGA Private Private Private Private LGA LGA LGA Private Private Private Private Private Private Private Private Private NPWS NPWS CL CL LGA LGA  LGA Private Private Private Private Private NPWS NPWS CL CL LGA  Private LGA CL Private LGA CL Private		RFS	[1718] [1819] [1920] [2021] [1718] [1819] [1920] [2021]	[2122]   [2122]
	127 128  129  130  131  132  133  134  135  136  137  138  139  140  141  142  143  144  145  146	SDN Childrens Services  Surf Beach Childcare Centre  IRT Ruth Place  Famboro Motel  Carl's Mountain  South Durras Telstra Tower  Boundary Comms Tower  Plumwood Fire Tower  Big Bit Comms Tower  Filtration Plant - Tilba  Mogo Public School  St Peter's Catholic School  Turlinjah/Colla/Bergalia  Sunshine Bay Public School  Kianga Telstra Site  Grants Telstra Tower  Beashels Telstra Tower  Beashels Telstra Tower  Round Hill Communications Site  Bolaro Telstra Tower  Narooma (South of Bridge)  Moruya  Batemans Bay High School  Borang Lake/Potato Point Rd/Horse Island Rd  Tuross Beach Holiday park		Human Settlement Human Settlement Human Settlement Human Settlement Economic Economic Economic Economic Economic Human Settlement Human Settlement Human Settlement Human Settlement Human Settlement Human Settlement Economic Economic Economic Economic Human Settlement Economic Human Settlement	Special Fire Protection  Special Fire Protection  Special Fire Protection  Special Fire Protection  Infrastructure  Infrastructure  Infrastructure  Infrastructure  Infrastructure  Infrastructure  Special Fire Protection  Residential  Special Fire Protection  Infrastructure  Residential  Special Fire Protection  Residential  Special Fire Protection	Preparedness Hazard Reduction	45 34 19 33 34 17 19 33 34 34 33 34 28 29 56 65 29 29 56 49 66 67 68 69 70 71 72 66 66 66 66 66 66	Maintain APZs for infrastructure Develop Emergency Management Plan for High Risk Monitor/maintain LGA SFAZ in Very High Risk Area Monitor/maintain Private APZ Very High Risk Area Develop Emergency Management Plan for High Risk Monitor/maintain LGA APZs in Very High Risk Area Monitor/maintain LGA APZs in Very High Risk Area Monitor/maintain LGA APZs in Very High Risk Area Monitor/maintain Private APZ Very High Risk areas Develop Emergency Management Plan for High Risk Monitor/maintain Private APZ Very High Risk areas Develop Emergency Management Plan for High Risk Monitor/maintain NPWS SFAZ in High Risk areas Monitor/maintain NPWS SFAZ in High Risk areas Monitor/maintain TI CL APZ in High risk areas Monitor/maintain TI CL SFAZ in High risk areas Monitor/maintain APZs on NP in High Risk areas Monitor/maintain APZs on NP in High Risk areas Monitor/maintain TI CL APZ in High risk areas Monitor/maintain TI CL APZ in High risk areas Monitor/maintain LGA APZs in High risk areas Monitor/maintain TI CL APZ in High risk areas Monitor/maintain LGA APZs in Medium Risk areas Monitor/maintain TI CL APZ in Medium Risk areas Monitor/maintain TI CL SFAZ in Medium Risk area Monitor/maintain TI CL SFAZ in Medium Risk area Monitor/maintain TI CL SFAZ in Medium Risk areas Monitor/maintain Trivate APZ in Medium Risk areas	Other Private LGA Private Private Private Private LGA LGA Private  CL CL CL CL Private LGA CL LGA Private		RFS	Triangle   Triangle	[2122]   [2122]
	127 128  129  130  131  132  133  134  135  136  137  138  139  140  141  142  143  144  145  146  147  148  149  150  151	SDN Childrens Services  Surf Beach Childcare Centre  IRT Ruth Place  Famboro Motel  Carl's Mountain  South Durras Telstra Tower  Boundary Comms Tower  Plumwood Fire Tower  Big Bit Comms Tower  Filtration Plant - Tilba  Mogo Public School  St Peter's Catholic School  Turlinjah/Coila/Bergalia  Sunshine Bay Public School  Kianga Telstra Site  Grants Telstra Tower  Beashelis Telstra Tower  Beashelis Telstra Tower  Round Hill Communications Site  Bolaro Telstra Tower  Narooma (South of Bridge)  Moruya  Batemans Bay High School  Borang Lake/Potato Point Rd/Horse Island Rd	Narooma	Human Settlement Human Settlement Human Settlement Human Settlement Economic Economic Economic Economic Economic Human Settlement Human Settlement Human Settlement Economic Economic Economic Economic Economic Human Settlement	Special Fire Protection  Special Fire Protection  Special Fire Protection  Special Fire Protection  Infrastructure  Infrastructure  Infrastructure  Infrastructure  Infrastructure  Infrastructure  Special Fire Protection  Residential  Special Fire Protection  Infrastructure  Residential  Special Fire Protection  Residential  Special Fire Protection	Preparedness Hazard Reduction	45 34 19 33 34 17 19 33 34 34 33 34 28 29 56 65 29 29 56 49 66 67 68 69 70 71 72 66 66 66 66 66 66	Maintain APZs for infrastructure Develop Emergency Management Plan for High Risk Monitor/maintain LGA SFAZ in Very High Risk Area Monitor/maintain Private APZ Very High Risk Area Develop Emergency Management Plan for High Risk Monitor/maintain LGA APZs in Very High Risk Area Monitor/maintain LGA APZs in Very High Risk Area Monitor/maintain LGA APZs in Very High Risk Area Monitor/maintain Private APZ Very High Risk areas Develop Emergency Management Plan for High Risk Monitor/maintain Private APZ Very High Risk areas Develop Emergency Management Plan for High Risk Monitor/maintain NPWS SFAZ in High Risk areas Monitor/maintain NPWS SFAZ in High Risk areas Monitor/maintain TI CL APZ in High risk areas Monitor/maintain TI CL SFAZ in High risk areas Monitor/maintain APZs on NP in High Risk areas Monitor/maintain APZs on NP in High Risk areas Monitor/maintain TI CL APZ in High risk areas Monitor/maintain TI CL APZ in High risk areas Monitor/maintain LGA APZs in High risk areas Monitor/maintain TI CL APZ in High risk areas Monitor/maintain LGA APZs in Medium Risk areas Monitor/maintain TI CL APZ in Medium Risk areas Monitor/maintain TI CL SFAZ in Medium Risk area Monitor/maintain TI CL SFAZ in Medium Risk area Monitor/maintain TI CL SFAZ in Medium Risk areas Monitor/maintain Trivate APZ in Medium Risk areas	Other Private LGA Private Private Private Private LGA LGA Private  CL CL CL CL Private LGA CL LGA Private		RFS	Triangle   Triangle	[2122]   [
	127 128  129  130  131  132  133  134  135  136  137  138  139  140  141  142  143  144  145  146	SDN Childrens Services  Surf Beach Childcare Centre  IRT Ruth Place  Famboro Motel  Carl's Mountain  South Durras Telstra Tower  Boundary Comms Tower  Plumwood Fire Tower  Big Bit Comms Tower  Filtration Plant - Tilba  Mogo Public School  St Peter's Catholic School  Turlinjah/Colla/Bergalia  Sunshine Bay Public School  Kianga Telstra Site  Grants Telstra Tower  Beashels Telstra Tower  Beashels Telstra Tower  Round Hill Communications Site  Bolaro Telstra Tower  Narooma (South of Bridge)  Moruya  Batemans Bay High School  Borang Lake/Potato Point Rd/Horse Island Rd  Tuross Beach Holiday park	Narooma	Human Settlement Human Settlement Human Settlement Human Settlement Economic Economic Economic Economic Economic Human Settlement Human Settlement Human Settlement Human Settlement Human Settlement Human Settlement Economic Economic Economic Economic Human Settlement Economic Human Settlement	Special Fire Protection  Special Fire Protection  Special Fire Protection  Special Fire Protection  Infrastructure  Infrastructure  Infrastructure  Infrastructure  Infrastructure  Infrastructure  Special Fire Protection  Residential  Special Fire Protection  Infrastructure  Residential  Special Fire Protection  Residential  Special Fire Protection	Preparedness Hazard Reduction	45 34 19 33 34 17 19 33 34 34 33 34 33 34 28 29 56 65 29 29 56 49 66 66 67 71 72 66 66 69 73 35	Maintain APZs for infrastructure Develop Emergency Management Plan for High Risk Monitor/maintain LGA SFAZ in Very High Risk Area Monitor/maintain Private APZ Very High Risk Area Monitor/maintain LGA APZs in Very High Risk areas Develop Emergency Management Plan for High Risk Monitor/maintain LGA APZs in Very High Risk Area Monitor/maintain LGA APZs in Very High Risk Area Monitor/maintain Private APZ Very High Risk areas Develop Emergency Management Plan for High Risk Monitor/maintain Private APZ Very High Risk areas Develop Emergency Management Plan for High Risk Monitor/maintain NPWS SFAZ in High Risk areas Monitor/maintain NPWS SFAZ in High Risk areas Monitor/maintain TI CL APZ in High Risk areas Monitor/maintain TI CL APZ in High risk areas Monitor/maintain APZs on NP in High Risk areas Monitor/maintain APZs on NP in High Risk areas Monitor/maintain TI CL APZ in Medium Risk areas Monitor/maintain TI CNSW SFAZ in Medium Risk areas Monitor/maintain Private APZ In Medium Risk areas	Other		RFS	Triangle   Triangle	[2122]   [2122]
	127 128  129  130 131 132 133 134 135 136 137 138 139 140 141 142 143 144 145  146  147 148 149 150 151	SDN Childrens Services  Surf Beach Childcare Centre  IRT Ruth Place  Famboro Motel  Carl's Mountain  South Durras Telstra Tower  Boundary Comms Tower Plumwood Fire Tower Big Bit Comms Tower Filtration Plant - Tilba Mogo Public School St Peter's Catholic School Turlinjah/Coila/Bergalia Sunshine Bay Public School Kianga Telstra Site Grants Telstra Tower Beashels Telstra Tower Round Hill Communications Site Bolaro Telstra Tower  Narooma (South of Bridge)  Moruya Batemans Bay High School  Borang Lake/Potato Point Rd/Horse Island Rd Tuross Beach Holiday park Tuross Beach Holiday park Tuross Lakeside Tourist Park	Narooma  Narooma	Human Settlement Human Settlement Human Settlement Human Settlement Economic Economic Economic Economic Economic Human Settlement Human Settlement Human Settlement Human Settlement Economic Economic Economic Economic Economic Human Settlement	Special Fire Protection  Special Fire Protection  Special Fire Protection  Special Fire Protection  Infrastructure  Residential  Special Fire Protection  Special Fire Protection  Special Fire Protection	Preparedness Hazard Reduction Preparedness Hazard Reduction Preparedness Hazard Reduction Preparedness Hazard Reduction	45 34 19 33 34 17 19 33 34 34 33 34 28 29 56 65 29 29 56 65 49 66 67 68 69 70 71 72 66 66 69 73	Maintain APZs for infrastructure Develop Emergency Management Plan for High Risk Monitor/maintain LGA SFAZ in Very High Risk Area Monitor/maintain Private APZ Very High Risk Area Develop Emergency Management Plan for High Risk Monitor/maintain LGA APZs in Very High Risk Area Monitor/maintain LGA APZs in Very High Risk Area Monitor/maintain Private APZ Very High Risk Area Monitor/maintain Private APZ Very High Risk areas Develop Emergency Management Plan for High Risk Monitor/maintain Private APZ Very High Risk areas Develop Emergency Management Plan for High Risk Monitor/maintain NPWS SFAZ in High Risk areas Monitor/maintain NPWS SFAZ in High Risk areas Monitor/maintain TI CL APZ in High Risk areas Monitor/maintain TI CL SFAZ in High Risk areas Monitor/maintain APZs on NP in High Risk areas Monitor/maintain APZs on NP in High Risk areas Monitor/maintain APZs on NP in High Risk areas Monitor/maintain TI CL APZ in High risk areas Monitor/maintain APZs on NP in High Risk areas Monitor/maintain TI CL APZ in High risk areas Monitor/maintain TI CL APZ in High risk areas Monitor/maintain LGA APZs in High risk areas Monitor/maintain TI CL APZ in Medium Risk areas Monitor/maintain TI CL APZ in Medium Risk areas Monitor/maintain TI CL SFAZ in Medium Risk areas Monitor/maintain TI CL SFAZ in Medium Risk area Monitor/maintain TI CL SFAZ in Medium Risk areas Monitor/maintain TI CL SFAZ in Medium Risk areas Monitor/maintain Trivate APZ in Medium Risk areas	Other Private LGA Private LGA Private Private LGA LGA LGA Private NPWS NPWS CL CL LGA Private LGA CL LGA Private Private LGA CL Private Private LGA CL Private Private RFS;FCNSW Private Private Private Private Private Private Private Private		RFS	Triangle   Triangle	[2122]   [2122]
	127 128  129  130  131  132  133  134  135  136  137  138  139  140  141  142  143  144  145  146  147  148  149  150  151  152	SDN Childrens Services  Surf Beach Childcare Centre  IRT Ruth Place  Famboro Motel  Carl's Mountain  South Durras Telstra Tower  Boundary Comms Tower  Plumwood Fire Tower  Big Bit Comms Tower  Filtration Plant - Tilba  Mogo Public School  St Peter's Catholic School  Turlinjah/Coila/Bergalia  Sunshine Bay Public School  Kianga Telstra Tower  Beashels Telstra Tower  Beashels Telstra Tower  Beashels Telstra Tower  Round Hill Communications Site  Bolaro Telstra Tower  Narooma (South of Bridge)  Moruya  Batemans Bay High School  Borang Lake/Potato Point Rd/Horse Island Rd  Tuross Beach Holiday park  Tuross Lakeside Tourist Park  Pleasurelea Tourist Resort  Caseys Beach Holiday Park  Batemans Bay Beach Resort	Narooma  Narooma	Human Settlement Human Settlement Human Settlement Human Settlement Economic Economic Economic Economic Economic Economic Human Settlement Human Settlement Human Settlement Human Settlement Human Settlement Economic Economic Economic Economic Economic Human Settlement	Special Fire Protection  Special Fire Protection  Special Fire Protection  Special Fire Protection  Infrastructure  Infrastructure  Infrastructure  Infrastructure  Infrastructure  Infrastructure  Special Fire Protection  Residential  Special Fire Protection  Infrastructure  Infrastruct	Preparedness Hazard Reduction	45 34 19 33 34 17 19 33 34 34 33 34 33 34 28 29 56 65 29 29 56 49 66 66 67 71 72 66 66 69 73 35	Maintain APZs for infrastructure Develop Emergency Management Plan for High Risk Monitor/maintain LGA SFAZ in Very High Risk Area Monitor/maintain Private APZ Very High Risk Area Monitor/maintain LGA APZs in Very High Risk areas Develop Emergency Management Plan for High Risk Monitor/maintain LGA APZs in Very High Risk Area Monitor/maintain LGA APZs in Very High Risk Area Monitor/maintain Private APZ Very High Risk areas Develop Emergency Management Plan for High Risk Monitor/maintain Private APZ Very High Risk areas Develop Emergency Management Plan for High Risk Monitor/maintain NPWS SFAZ in High Risk areas Monitor/maintain NPWS SFAZ in High Risk areas Monitor/maintain TI CL APZ in High Risk areas Monitor/maintain TI CL APZ in High risk areas Monitor/maintain APZs on NP in High Risk areas Monitor/maintain APZs on NP in High Risk areas Monitor/maintain TI CL APZ in Medium Risk areas Monitor/maintain TI CNSW SFAZ in Medium Risk areas Monitor/maintain Private APZ In Medium Risk areas	Other		RFS	Triangle   Triangle	[2122]   [2122]
	127 128  129  130 131 132 133 134 135 136 137 138 139 140 141 142 143 144 145  146  147 148 149 150 151 152	SDN Childrens Services  Surf Beach Childcare Centre  IRT Ruth Place  Famboro Motel  Carl's Mountain  South Durras Telstra Tower  Boundary Comms Tower Plumwood Fire Tower Big Bit Comms Tower Filtration Plant - Tilba Mogo Public School St Peter's Catholic School Turlinjah/Coila/Bergalia Sunshine Bay Public School Kianga Telstra Tower Beashels Telstra Tower Round Hill Communications Site Bolaro Telstra Tower  Narooma (South of Bridge)  Moruya Batemans Bay High School  Borang Lake/Potato Point Rd/Horse Island Rd Tuross Beach Holiday park Tuross Lakeside Tourist Park  Pleasurelea Tourist Resort Caseys Beach Holiday Park Batemans Bay Bagach Resort The Glen Residential Care Service	Narooma  Narooma	Human Settlement Human Settlement Human Settlement Human Settlement Economic Economic Economic Economic Economic Economic Human Settlement Human Settlement Human Settlement Human Settlement Human Settlement Economic Economic Economic Economic Economic Human Settlement	Special Fire Protection  Special Fire Protection  Special Fire Protection  Special Fire Protection  Infrastructure  Infrastructure  Infrastructure  Infrastructure  Infrastructure  Infrastructure  Infrastructure  Special Fire Protection  Special Fire Protection  Residential  Special Fire Protection  Infrastructure  Special Fire Protection  Residential  Special Fire Protection	Preparedness Hazard Reduction	45 34 19 33 34 17 19 33 34 34 33 34 33 34 28 29 56 65 29 29 56 49 66 66 67 71 72 66 66 69 73 35	Maintain APZs for infrastructure Develop Emergency Management Plan for High Risk Monitor/maintain LGA SFAZ in Very High Risk Area Monitor/maintain Private APZ Very High Risk Area Monitor/maintain LGA APZs in Very High Risk areas Develop Emergency Management Plan for High Risk Monitor/maintain LGA APZs in Very High Risk Area Monitor/maintain LGA APZs in Very High Risk Area Monitor/maintain Private APZ Very High Risk areas Develop Emergency Management Plan for High Risk Monitor/maintain Private APZ Very High Risk areas Develop Emergency Management Plan for High Risk Monitor/maintain NPWS SFAZ in High Risk areas Monitor/maintain NPWS SFAZ in High Risk areas Monitor/maintain TI CL APZ in High Risk areas Monitor/maintain TI CL APZ in High risk areas Monitor/maintain APZs on NP in High Risk areas Monitor/maintain APZs on NP in High Risk areas Monitor/maintain TI CL APZ in Medium Risk areas Monitor/maintain TI CNSW SFAZ in Medium Risk areas Monitor/maintain Private APZ In Medium Risk areas	Other		RFS	Triangle   Triangle	[2122]   [2122]
3D (High)	127 128  129  130  131  132  133  134  135  136  137  138  139  140  141  142  143  144  145  146  147  148  149  150  151  152  153  154  155  156  157	SDN Childrens Services  Surf Beach Childcare Centre  IRT Ruth Place  Famboro Motel  Carl's Mountain  South Durras Telstra Tower  Boundary Comms Tower  Plumwood Fire Tower  Big Bit Comms Tower  Filtration Plant - Tilba  Mogo Public School  St Peter's Catholic School  Turlinjah/Coila/Bergalia  Sunshine Bay Public School  Kianga Telstra Site  Grants Telstra Tower  Beashels Telstra Tower  Beashels Telstra Tower  Round Hill Communications Site  Bolaro Telstra Tower  Narooma (South of Bridge)  Moruya  Batemans Bay High School  Borang Lake/Potato Point Rd/Horse Island Rd  Tuross Beach Holiday park  Tuross Lakeside Tourist Park  Pleasurelea Tourist Resort  Caseys Beach Holiday Park  Batemans Bay Beach Resort  The Glen Residential Care Service  Eurobodalla Northern System Water Treatment Plant  IRT Crown Gardens	Narooma  Narooma	Human Settlement Human Settlement Human Settlement Human Settlement Economic Economic Economic Economic Economic Economic Human Settlement Human Settlement Human Settlement Human Settlement Economic Economic Economic Economic Economic Human Settlement	Special Fire Protection  Special Fire Protection  Special Fire Protection  Special Fire Protection  Infrastructure  Special Fire Protection  Special Fire Protection  Special Fire Protection  Infrastructure  Special Fire Protection  Special Fire Protection  Special Fire Protection  Special Fire Protection	Preparedness Hazard Reduction	45 34 19 33 34 17 19 33 34 34 33 34 33 34 28 29 56 65 29 29 56 49 66 66 67 71 72 66 66 69 73 35	Maintain APZs for infrastructure Develop Emergency Management Plan for High Risk Monitor/maintain LGA SFAZ in Very High Risk Area Monitor/maintain Private APZ Very High Risk Area Monitor/maintain LGA APZs in Very High Risk areas Develop Emergency Management Plan for High Risk Monitor/maintain LGA APZs in Very High Risk Area Monitor/maintain LGA APZs in Very High Risk Area Monitor/maintain Private APZ Very High Risk areas Develop Emergency Management Plan for High Risk Monitor/maintain Private APZ Very High Risk areas Develop Emergency Management Plan for High Risk Monitor/maintain NPWS SFAZ in High Risk areas Monitor/maintain NPWS SFAZ in High Risk areas Monitor/maintain TI CL APZ in High Risk areas Monitor/maintain TI CL APZ in High risk areas Monitor/maintain APZs on NP in High Risk areas Monitor/maintain APZs on NP in High Risk areas Monitor/maintain TI CL APZ in Medium Risk areas Monitor/maintain TI CNSW SFAZ in Medium Risk areas Monitor/maintain Private APZ In Medium Risk areas	Other		RFS	Triangle   Triangle	[2122]   [2122]
	127 128  129  130  131  132  133  134  135  136  137  138  139  140  141  142  143  144  145  146  147  148  149  150  151  152  153  154  155  156	SDN Childrens Services  Surf Beach Childcare Centre  IRT Ruth Place  Farnboro Motel  Carl's Mountain  South Durras Telstra Tower  Boundary Comms Tower  Plumwood Fire Tower  Big Bit Comms Tower  Filtration Plant - Tilba  Mogo Public School  St Peter's Catholic School  Turlinjah/Coila/Bergalia  Sunshine Bay Public School  Kianga Telstra Site  Grants Telstra Tower  Beashels Telstra Tower  Round Hill Communications Site  Bolaro Telstra Tower  Narooma (South of Bridge)  Moruya  Batemans Bay High School  Borang Lake/Potato Point Rd/Horse Island Rd  Tuross Beach Holiday park  Tuross Lakeside Tourist Resort  Caseys Beach Holiday Park  Batemans Bay Beach Resort  The Glen Residential Care Service  Eurobodalia Northern System Water Treatment Plant	Narooma  Narooma	Human Settlement Human Settlement Human Settlement Human Settlement Economic Economic Economic Economic Economic Economic Economic Human Settlement Human Settlement Human Settlement Economic Economic Economic Economic Economic Economic Human Settlement	Special Fire Protection  Special Fire Protection  Special Fire Protection  Special Fire Protection  Infrastructure  Special Fire Protection  Special Fire Protection  Special Fire Protection  Infrastructure  Special Fire Protection  Special Fire Protection  Special Fire Protection  Special Fire Protection	Preparedness Hazard Reduction	45 34 19 33 34 17 19 33 34 34 33 34 33 34 28 29 56 65 29 29 56 49 66 66 67 71 72 66 66 69 73 35	Maintain APZs for infrastructure Develop Emergency Management Plan for High Risk Monitor/maintain LGA SFAZ in Very High Risk Area Monitor/maintain Private APZ Very High Risk Area Monitor/maintain LGA APZs in Very High Risk areas Develop Emergency Management Plan for High Risk Monitor/maintain LGA APZs in Very High Risk Area Monitor/maintain LGA APZs in Very High Risk Area Monitor/maintain Private APZ Very High Risk areas Develop Emergency Management Plan for High Risk Monitor/maintain Private APZ Very High Risk areas Develop Emergency Management Plan for High Risk Monitor/maintain NPWS SFAZ in High Risk areas Monitor/maintain NPWS SFAZ in High Risk areas Monitor/maintain TI CL APZ in High Risk areas Monitor/maintain TI CL APZ in High risk areas Monitor/maintain APZs on NP in High Risk areas Monitor/maintain APZs on NP in High Risk areas Monitor/maintain TI CL APZ in Medium Risk areas Monitor/maintain TI CNSW SFAZ in Medium Risk areas Monitor/maintain Private APZ In Medium Risk areas	Other		RFS	Triangle   Triangle	[2122]   [2122]

	160	Buckenbowra Pump Station		Economic	Infrastructure		1			1			$\overline{}$		$\overline{}$	
	161	MORUYA BATEMANS BAY PISTOL CLUB		Economic	Tourist and Recreation							$\longrightarrow$	$\overline{}$		$\overline{}$	
	162	Filtration Plant / Eurobodalla Road		Economic	Infrastructure							$\rightarrow$	$\overline{}$		+	
	163	NAROOMA DISTRICT PONY CLUB		Economic	Tourist and Recreation							$\rightarrow$	$\overline{}$		+	
	164	Kianga Sewage treatment plant		Economic	Infrastructure							<del>-    </del>	-		-	
	165	NSP - NSW RFS Training Building, Mogo		Human Settlement	Other	Hazard Reduction	74	Maintain fuels in accordance with Guidelines	LGA:RFS				[1819]	[1920]	[2021]	[2122]
	166	Bingie Sewer Treatment plant		Economic	Infrastructure				• '							
	167	Tomakin Sewer Treatment Plant		Economic	Infrastructure								ı			
	168	Transfer reservoir Turnbulls Lane Moruya		Economic	Infrastructure								ı			
	169	Endangered Ecological Community 1		Environmental	Endangered											
	170	Endangered Ecological Community 5		Environmental	Vulnerable											
	171	Endangered Ecological Community 7		Environmental	Endangered											
	172	Endangered Ecological Community 15		Environmental	Endangered											
	173	Threatened species fauna 2		Environmental	Endangered								لـــــــا			
	174	Threatened species flora 1		Environmental	Endangered								لــــــا		$\longrightarrow$	
	175	Threatened species flora 2		Environmental	Endangered								-			
	176	Threatened species flora 3		Environmental	Endangered								لــــــا		$\longrightarrow$	
	177	Aboriginal Heritage Low Vulnerability - South		Cultural Heritage	Aboriginal Significance							$\longrightarrow$				
	178 179	Aboriginal Heritage Low Vulnerability - SW Aboriginal Heritage - Mod Vulnerability East		Cultural Heritage Cultural Heritage	Aboriginal Significance							$\longrightarrow$			-	
	180	Aboriginal Heritage - Mod Vulnerability East Aboriginal Heritage Low Vulnerability - East	+	Cultural Heritage	Aboriginal Significance Aboriginal Significance							$\longrightarrow$	$\overline{}$		+	
	181	Aboriginal Heritage Low Vulnerability - East  Aboriginal Heritage Mod Vulnerability - West		Cultural Heritage	Aboriginal Significance							<del></del>	$\vdash$		+	
	182	Aboriginal Heritage Low Vulnerability - West		Cultural Heritage	Aboriginal Significance							$\rightarrow$	$\overline{}$		+	
	183	Aboriginal Heritage Mod Vulnerability - North		Cultural Heritage	Aboriginal Significance								$\overline{}$		-	
	184	Aboriginal Heritage Low Vulnerability - North		Cultural Heritage	Aboriginal Significance								-		-	
	185	NSP - Moruya Heads, Preddy's Wharf		Human Settlement	Other							<del>- + +</del>	$\rightarrow$		$\leftarrow$	
		· · · · ·					75	Monitor/maintain Private APZ Low Risk areas	Private		RFS				[2021]	
	186	Tilba		Human Settlement	Residential	Hazard Reduction	76	Monitor/maintain LGA APZs in Low risk areas	LGA		RFS				[2021]	
							77	Monitor/maintain TI CL APZ in Low risk areas	CL		RFS				[2021]	
							75	Monitor/maintain Private APZ Low Risk areas	Private		RFS				[2021]	_
	187	Tuross Head		Human Settlement	Residential	Hazard Reduction	76	Monitor/maintain LGA APZs in Low risk areas	LGA		RFS		[1819]			
			1				77	Monitor/maintain TI CL APZ in Low risk areas	CL		RFS	[1718]	[1819]	[1920]	[2021]	[2122]
	188	Batemans Bay Public School		Human Settlement	Special Fire Protection								لــــــا		$\longrightarrow$	
	189	Bodalla Public School		Human Settlement	Special Fire Protection								$\vdash$		$\longrightarrow$	
	190 191	Narooma Public School		Human Settlement	Special Fire Protection Special Fire Protection							$\longrightarrow$				
	192	Tilba Public School Moruya Industrial Area (Araluen Rd)		Human Settlement Economic	Commercial							$\longrightarrow$	$\vdash$		-	
	193	Bodalla Industrial Area		Economic	Commercial							$\longrightarrow$	$\longrightarrow$		+	
	194	Moruva Industrial area (John St)		Economic	Commercial							$\longrightarrow$	$\overline{}$		$\overline{}$	
	195	The Oaks Ranch And Country Club		Economic	Tourist and Recreation							$\longrightarrow$	$\overline{}$			
	100	The Gale Handi And Gearly Glas			Tourist and Registration											
	196	MOSSY POINT ZONE SUBSTATION		Economic	Infrastructure								•		$\vdash$	
	196 197	MOSSY POINT ZONE SUBSTATION  Mogo Training Facility		Economic Economic	Infrastructure Infrastructure											
	196 197 198	MOSSY POINT ZONE SUBSTATION  Mogo Training Facility  MORUYA AERO CLUB														
	197	Mogo Training Facility	Moruya Heads	Economic	Infrastructure											
	197 198 199	Mogo Training Facility MORUYA AERO CLUB METEOROLOGICAL STATION	1	Economic Economic Economic	Infrastructure Tourist and Recreation Infrastructure	Hazard Reduction	27	Monitor/maintain Private APZ High Risk areas	Private		RFS				[2021]	
	197 198	Mogo Training Facility MORUYA AERO CLUB	Moruya Heads Dalmeny	Economic Economic	Infrastructure Tourist and Recreation	Hazard Reduction Preparedness	27 14	Monitor/maintain Private APZ High Risk areas Develop Emergency Management Plan for Extreme Risk	Private Private		RFS RFS				[2021] [2021]	
	197 198 199 200 201	Mogo Training Facility MORUYA AERO CLUB METEOROLOGICAL STATION Place Of Worship/Catholic Pumping Station -Tilba	1	Economic Economic Economic Human Settlement Economic	Infrastructure Tourist and Recreation Infrastructure Other Infrastructure	Preparedness			Private		RFS	[1718]	[1819]	[1920]	[2021]	[2122]
	197 198 199 200 201 202	Mogo Training Facility MORUYA AERO CLUB METEOROLOGICAL STATION Place Of Worship/Catholic Pumping Station -Tilba NSP - Wharf St Car Park, Nelligen	Dalmeny	Economic Economic Economic Human Settlement Economic Human Settlement	Infrastructure Tourist and Recreation Infrastructure Other Infrastructure Other	Preparedness  Hazard Reduction	14 82	Develop Emergency Management Plan for Extreme Risk  Maintain fuels in accordance with Guidelines	Private CL;LGA;Private		RFS RFS	[1718]	[1819]	[1920]	[2021]	[2122] [2122]
	197 198 199 200 201 201 202 203	Mogo Training Facility MORUYA AERO CLUB METEOROLOGICAL STATION Place Of Worship/Catholic Pumping Station -Tilba NSP - Wharf St Car Park, Nelligen NSP -Hanging Rock Oval	Dalmeny Batemans Bay	Economic Economic Economic Human Settlement Economic Human Settlement Human Settlement	Infrastructure Tourist and Recreation Infrastructure Other Other Other Other	Preparedness  Hazard Reduction Hazard Reduction	14 82 83	Develop Emergency Management Plan for Extreme Risk  Maintain fuels in accordance with Guidelines  Maintain fuels in accordance with Guidelines	Private CL;LGA;Private LGA		RFS RFS RFS	[1718]	[1819] [1819] [1819]	[1920] [1920] [1920]	[2021] [2021] [2021]	[2122] [2122] [2122]
	197 198 199 200 201 201 202 203 204	Mogo Training Facility MORUYA AERO CLUB METEOROLOGICAL STATION Place Of Worship/Catholic Pumping Station -Tilba NSP - Wharf St Car Park, Nelligen NSP - Hanging Rock Oval NSP - Malua Bay Beach Reserve	Dalmeny  Batemans Bay George Bass Dr, Malua Bay	Economic Economic Economic Human Settlement Economic Human Settlement Human Settlement Human Settlement Human Settlement	Infrastructure Tourist and Recreation Infrastructure Other Infrastructure Other Other Other Other	Preparedness  Hazard Reduction Hazard Reduction Hazard Reduction	14 82 83 84	Develop Emergency Management Plan for Extreme Risk  Maintain fuels in accordance with Guidelines  Maintain fuels in accordance with Guidelines  Maintain fuels in accordance with Guidelines	Private  CL;LGA;Private  LGA  LGA;Private		RFS RFS RFS RFS	[1718]	[1819] [1819] [1819] [1819]	[1920] [1920] [1920] [1920]	[2021] [2021] [2021] [2021]	[2122] [2122] [2122] [2122]
	197 198 199 200 201 202 203 204 205	Mogo Training Facility MORUYA AERO CLUB METEOROLOGICAL STATION Place Of Worship/Catholic Pumping Station -Tilba NSP - Wharf St Car Park, Nelligen NSP - Hanging Rock Oval NSP - Malua Bay Beach Reserve NSP - Jack Buckley Park, Tomakin	Dalmeny Batemans Bay	Economic Economic Economic Human Settlement Economic Human Settlement Human Settlement Human Settlement Human Settlement Human Settlement	Infrastructure Tourist and Recreation Infrastructure Other Infrastructure Other Other Other Other Other	Preparedness  Hazard Reduction Hazard Reduction Hazard Reduction Hazard Reduction	82 83 84 84	Develop Emergency Management Plan for Extreme Risk  Maintain fuels in accordance with Guidelines	Private  CL;LGA;Private  LGA  LGA;Private  LGA;Private  LGA;Private		RFS RFS RFS RFS RFS	[1718]	[1819] [1819] [1819] [1819] [1819]	[1920] [1920] [1920] [1920] [1920]	[2021] [2021] [2021] [2021] [2021]	[2122] [2122] [2122] [2122] [2122]
	197 198 199 200 201 202 203 204 205 206	Mogo Training Facility MORUYA AERO CLUB METEOROLOGICAL STATION Place Of Worship/Catholic Pumping Station -Tilba NSP - Wharf St Car Park, Nelligen NSP - Hanging Rock Oval NSP - Haus Bay Beach Reserve NSP - Jack Buckley Park, Tomakin NSP - Mossy Point Foreshore	Dalmeny  Batemans Bay George Bass Dr, Malua Bay	Economic Economic Economic Human Settlement Economic Human Settlement	Infrastructure Tourist and Recreation Infrastructure Other Infrastructure Other Other Other Other Other Other	Preparedness  Hazard Reduction Hazard Reduction Hazard Reduction Hazard Reduction Hazard Reduction	82 83 84 84 84	Develop Emergency Management Plan for Extreme Risk  Maintain fuels in accordance with Guidelines	Private  CL;LGA;Private  LGA  LGA;Private  LGA;Private  LGA;Private		RFS RFS RFS RFS RFS RFS	[1718]	[1819] [1819] [1819] [1819] [1819] [1819]	[1920] [1920] [1920] [1920] [1920] [1920]	[2021] [2021] [2021] [2021] [2021] [2021]	[2122] [2122] [2122] [2122] [2122] [2122]
	197 198 199 200 201 202 203 204 205 206 207	Mogo Training Facility MORUYA AERO CLUB METEOROLOGICAL STATION Place Of Worship/Catholic Pumping Station -Tilba NSP - Wharf St Car Park, Nelligen NSP - Hanging Rock Oval NSP - Malua Bay Beach Reserve NSP - Jack Buckley Park, Tomakin NSP - Mosy Point Foreshore NSP - Moruya Showgrounds	Dalmeny  Batemans Bay George Bass Dr, Malua Bay	Economic Economic Economic Human Settlement Economic Human Settlement	Infrastructure Tourist and Recreation Infrastructure Other	Preparedness  Hazard Reduction	82 83 84 84 84 84	Develop Emergency Management Plan for Extreme Risk  Maintain fuels in accordance with Guidelines	Private  CL;LGA;Private  LGA  LGA;Private  LGA;Private  LGA;Private  LGA;Private  LGA		RFS RFS RFS RFS RFS RFS RFS RFS	[1718]	[1819] [1819] [1819] [1819] [1819] [1819] [1819]	[1920] [1920] [1920] [1920] [1920] [1920] [1920]	[2021] [2021] [2021] [2021] [2021] [2021] [2021]	[2122] [2122] [2122] [2122] [2122] [2122] [2122]
	197 198 199 200 201 202 203 204 205 206 207 208	Mogo Training Facility MORUYA AERO CLUB METEOROLOGICAL STATION Place Of Worship/Catholic Pumping Station -Tilba NSP - Wharf St Car Park, Nelligen NSP - Hanging Rock Oval NSP - Hanging Rock Dval NSP - Malua Bay Beach Reserve NSP - Jack Buckley Park, Tomakin NSP - Mossy Point Foreshore NSP - Moruya Showgrounds NSP - Bodalla Bowling Club	Dalmeny  Batemans Bay George Bass Dr, Malua Bay	Economic Economic Economic Human Settlement Economic Human Settlement	Infrastructure Tourist and Recreation Infrastructure Other	Preparedness  Hazard Reduction	14 82 83 84 84 84 83 63	Develop Emergency Management Plan for Extreme Risk  Maintain fuels in accordance with Guidelines	Private  CL;LGA;Private  LGA  LGA;Private  LGA;Private  LGA;Private  LGA  CL;LGA;Private		RFS RFS RFS RFS RFS RFS RFS RFS	[1718]	[1819] [1819] [1819] [1819] [1819] [1819] [1819] [1819]	[1920] [1920] [1920] [1920] [1920] [1920] [1920] [1920]	[2021] [2021] [2021] [2021] [2021] [2021] [2021] [2021] [2021]	[2122] [2122] [2122] [2122] [2122] [2122] [2122] [2122] [2122]
	197 198 199 200 201 202 203 204 205 206 207 208 209	Mogo Training Facility MORUYA AERO CLUB METEOROLOGICAL STATION Place Of Worship/Catholic Pumping Station -Tilba NSP - Wharf St Car Park, Nelligen NSP - Hanging Rock Oval NSP - Hanging Rock Oval NSP - Hadua Bay Beach Reserve NSP - Jack Buckley Park, Tomakin NSP - Mossy Point Foreshore NSP - Moruya Showgrounds NSP - Bodalla Bowling Club NSP - Byla Oval, Tuross Head	Dalmeny  Batemans Bay George Bass Dr, Malua Bay	Economic Economic Economic Human Settlement Economic Human Settlement	Infrastructure Tourist and Recreation Infrastructure Other	Preparedness  Hazard Reduction	14 82 83 84 84 84 83 63 83	Develop Emergency Management Plan for Extreme Risk  Maintain fuels in accordance with Guidelines	Private  CL;LGA;Private  LGA  LGA;Private  LGA;Private  LGA;Private  LGA;Private  LGA  CL;LGA;Private  LGA		RFS  RFS  RFS  RFS  RFS  RFS  RFS  RFS	[1718]	[1819] [1819] [1819] [1819] [1819] [1819] [1819] [1819] [1819]	[1920] [1920] [1920] [1920] [1920] [1920] [1920] [1920] [1920]	[2021] [2021] [2021] [2021] [2021] [2021] [2021] [2021] [2021] [2021]	[2122] [2122] [2122] [2122] [2122] [2122] [2122] [2122] [2122] [2122]
	197 198 199 200 201 202 203 204 205 206 207 208 209 210	Mogo Training Facility MORUYA AERO CLUB METEOROLOGICAL STATION Place Of Worship/Catholic Pumping Station -Tilba NSP - Wharf St Car Park, Nelligen NSP - Hanging Rock Oval NSP - Hanging Rock Oval NSP - Jack Buckley Park, Tomakin NSP - Mossy Point Foreshore NSP - Moruya Showgrounds NSP - Bodalla Bowling Club NSP - Kyla Oval, Tuross Head NSP - Potato Point	Dalmeny  Batemans Bay George Bass Dr, Malua Bay	Economic Economic Economic Human Settlement Economic Human Settlement	Infrastructure Tourist and Recreation Infrastructure Other	Preparedness  Hazard Reduction	14 82 83 84 84 84 83 63	Develop Emergency Management Plan for Extreme Risk  Maintain fuels in accordance with Guidelines	Private  CL;LGA;Private  LGA  LGA;Private  LGA;Private  LGA;Private  LGA  CL;LGA;Private		RFS RFS RFS RFS RFS RFS RFS RFS	[1718]	[1819] [1819] [1819] [1819] [1819] [1819] [1819] [1819] [1819] [1819]	[1920] [1920] [1920] [1920] [1920] [1920] [1920] [1920] [1920] [1920]	[2021] [2021] [2021] [2021] [2021] [2021] [2021] [2021] [2021] [2021] [2021]	[2122] [2122] [2122] [2122] [2122] [2122] [2122] [2122] [2122] [2122] [2122]
NA (Low)	197 198 199 200 201 202 203 204 205 206 207 208 209	Mogo Training Facility MORUYA AERO CLUB METEOROLOGICAL STATION Place Of Worship/Catholic Pumping Station -Tilba NSP - Wharf St Car Park, Nelligen NSP - Hanging Rock Oval NSP - Hanging Rock Oval NSP - Hadua Bay Beach Reserve NSP - Jack Buckley Park, Tomakin NSP - Mossy Point Foreshore NSP - Moruya Showgrounds NSP - Bodalla Bowling Club NSP - Byla Oval, Tuross Head	Dalmeny  Batemans Bay George Bass Dr, Malua Bay	Economic Economic Economic Human Settlement Economic Human Settlement	Infrastructure Tourist and Recreation Infrastructure Other	Preparedness  Hazard Reduction	14 82 83 84 84 84 83 63 83 83	Develop Emergency Management Plan for Extreme Risk  Maintain fuels in accordance with Guidelines	Private  CL;LGA;Private  LGA  LGA;Private  LGA;Private  LGA;Private  LGA  CL;LGA;Private  LGA  CL;LGA;Private  LGA  LGA  LGA;Private		RFS  RFS RFS RFS RFS RFS RFS RFS RFS RFS	[1718]	[1819] [1819] [1819] [1819] [1819] [1819] [1819] [1819] [1819] [1819] [1819]	[1920] [1920] [1920] [1920] [1920] [1920] [1920] [1920] [1920] [1920] [1920] [1920]	[2021] [2021] [2021] [2021] [2021] [2021] [2021] [2021] [2021] [2021] [2021] [2021] [2021]	[2122] [2122] [2122] [2122] [2122] [2122] [2122] [2122] [2122] [2122] [2122] [2122]
NA (Low)	197 198 199 200 201 202 203 204 205 206 206 207 208 209 210 211	Mogo Training Facility MORUYA AERO CLUB METEOROLOGICAL STATION Place Of Worship/Catholic Pumping Station -Tilba NSP - Wharf St Car Park, Nelligen NSP - Hanging Rock Oval NSP - Hanging Rock Oval NSP - Malua Bay Beach Reserve NSP - Jack Buckley Park, Tomakin NSP - Mossy Point Foreshore NSP - Moruya Showgrounds NSP - Bodalla Bowling Club NSP - Kyla Oval, Tuross Head NSP - Potato Point NSP - Dalmeny Campground	Dalmeny  Batemans Bay George Bass Dr, Malua Bay	Economic Economic Economic Human Settlement Economic Human Settlement	Infrastructure Tourist and Recreation Infrastructure Other	Preparedness  Hazard Reduction	14 82 83 84 84 84 83 63 83 84 83	Develop Emergency Management Plan for Extreme Risk  Maintain fuels in accordance with Guidelines	Private  CL;LGA;Private  LGA  LGA;Private  LGA;Private  LGA;Private  LGA  CL;LGA;Private  LGA  CL;LGA;Private  LGA  LGA  LGA;Private  LGA  LGA  LGA;Private  LGA		RFS  RFS  RFS  RFS  RFS  RFS  RFS  RFS	[1718]	[1819] [1819] [1819] [1819] [1819] [1819] [1819] [1819] [1819] [1819] [1819] [1819] [1819]	[1920] [1920] [1920] [1920] [1920] [1920] [1920] [1920] [1920] [1920] [1920] [1920] [1920]	[2021] [2021] [2021] [2021] [2021] [2021] [2021] [2021] [2021] [2021] [2021] [2021] [2021]	[2122] [2122] [2122] [2122] [2122] [2122] [2122] [2122] [2122] [2122] [2122] [2122] [2122]
NA (Low)	197 198 199 200 201 202 203 204 205 206 207 208 209 210 211 212	Mogo Training Facility MORUYA AERO CLUB METEOROLOGICAL STATION Place Of Worship/Catholic Pumping Station -Tilba NSP - Wharf St Car Park, Nelligen NSP - Hanging Rock Oval NSP - Hanging Rock Oval NSP - Malua Bay Beach Reserve NSP - Jack Buckley Park, Tomakin NSP - Mossy Point Foreshore NSP - Moruya Showgrounds NSP - Bodalla Bowling Club NSP - Kyla Oval, Tuross Head NSP - Potato Point NSP - Dalmeny Campground NSP - Bill Smythe Oval NSP - Tilba Tilba Sports Ground NSP - Maloneys Beach	Dalmeny  Batemans Bay George Bass Dr, Malua Bay	Economic Economic Economic Economic Human Settlement Economic Human Settlement	Infrastructure Tourist and Recreation Infrastructure Other	Preparedness  Hazard Reduction	14 82 83 84 84 84 83 63 83 84 83 84	Develop Emergency Management Plan for Extreme Risk  Maintain fuels in accordance with Guidelines	Private  CL;LGA;Private  LGA  LGA;Private  LGA;Private  LGA;Private  LGA;Private  LGA  CL;LGA;Private  LGA  LGA;Private  LGA  LGA  LGA;Private		RFS  RFS RFS RFS RFS RFS RFS RFS RFS RFS	[1718]	[1819] [1819] [1819] [1819] [1819] [1819] [1819] [1819] [1819] [1819] [1819] [1819] [1819] [1819]	[1920] [1920] [1920] [1920] [1920] [1920] [1920] [1920] [1920] [1920] [1920] [1920] [1920] [1920] [1920]	[2021] [2021] [2021] [2021] [2021] [2021] [2021] [2021] [2021] [2021] [2021] [2021] [2021] [2021] [2021]	[2122] [2122] [2122] [2122] [2122] [2122] [2122] [2122] [2122] [2122] [2122] [2122] [2122] [2122] [2122]
NA (Low)	197 198 199 200 201 202 203 204 205 206 207 208 209 210 211 212 213	Mogo Training Facility MORUYA AERO CLUB METEOROLOGICAL STATION Place Of Worship/Catholic Pumping Station -Tilba NSP - Wharf St Car Park, Nelligen NSP - Hanging Rock Oval NSP - Hanging Rock Oval NSP - Jack Buckley Park, Tomakin NSP - Mossy Point Foreshore NSP - Moruya Showgrounds NSP - Bodalla Bowling Club NSP - Bodalla Bowling Club NSP - Potato Point NSP - Dalmeny Campground NSP - Bill Smythe Oval NSP - Tilba Tilba Sports Ground	Dalmeny  Batemans Bay George Bass Dr, Malua Bay	Economic Economic Economic Human Settlement Economic Human Settlement	Infrastructure Tourist and Recreation Infrastructure Other	Preparedness  Hazard Reduction	14 82 83 84 84 84 83 63 83 84 83 84 83	Develop Emergency Management Plan for Extreme Risk  Maintain fuels in accordance with Guidelines	Private  CL;LGA;Private  LGA  LGA;Private  LGA;Private  LGA;Private  LGA;Private  LGA  CL;LGA;Private  LGA  LGA;Private		RFS  RFS RFS RFS RFS RFS RFS RFS RFS RFS	[1718]	[1819] [1819] [1819] [1819] [1819] [1819] [1819] [1819] [1819] [1819] [1819] [1819] [1819]	[1920] [1920] [1920] [1920] [1920] [1920] [1920] [1920] [1920] [1920] [1920] [1920] [1920] [1920] [1920]	[2021] [2021] [2021] [2021] [2021] [2021] [2021] [2021] [2021] [2021] [2021] [2021] [2021] [2021] [2021] [2021]	[2122] [2122] [2122] [2122] [2122] [2122] [2122] [2122] [2122] [2122] [2122] [2122] [2122] [2122] [2122] [2122] [2122] [2122]
NA (Low)	197 198 199 200 201 202 203 204 205 206 207 208 209 210 211 212 213 214 215	Mogo Training Facility MORUYA AERO CLUB METEOROLOGICAL STATION Place Of Worship/Catholic Pumping Station -Tilba NSP - Wharf St Car Park, Nelligen NSP - Hanging Rock Oval NSP - Malua Bay Beach Reserve NSP - Jack Buckley Park, Tomakin NSP - Horuya Showgrounds NSP - Moruya Showgrounds NSP - Bodalla Bowling Club NSP - Syla Oval, Tuross Head NSP - Potato Point NSP - Dalmeny Campground NSP - Bill Smythe Oval NSP - Tilba Tilba Sports Ground NSP - Maloneys Beach Moruya Sewer Treatment Plant	Dalmeny  Batemans Bay George Bass Dr, Malua Bay	Economic Economic Economic Economic Human Settlement Economic Human Settlement Economic	Infrastructure Tourist and Recreation Infrastructure Other	Preparedness  Hazard Reduction	14  82 83 84 84 84 83 63 63 83 84 83 84 83 84 87 75	Develop Emergency Management Plan for Extreme Risk  Maintain fuels in accordance with Guidelines	Private  CL;LGA;Private  LGA  LGA;Private  LGA;Private  LGA;Private  LGA  CL;LGA;Private  LGA  CL;LGA;Private  LGA  LGA,Private  LGA  LGA;Private  LGA  LGA;Private  LGA  LGA;Private  LGA  Private  LGA  LGA;Private  LGA  LGA;Private  LGA  LGA;Private  LGA  LGA;Private  LGA  LGA;Private		RFS  RFS RFS RFS RFS RFS RFS RFS RFS RFS	[1718]	[1819] [1819] [1819] [1819] [1819] [1819] [1819] [1819] [1819] [1819] [1819] [1819] [1819] [1819] [1819]	[1920] [1920] [1920] [1920] [1920] [1920] [1920] [1920] [1920] [1920] [1920] [1920] [1920] [1920] [1920] [1920] [1920]	[2021] [2021] [2021] [2021] [2021] [2021] [2021] [2021] [2021] [2021] [2021] [2021] [2021] [2021] [2021] [2021] [2021] [2021] [2021]	[2122] [2122]
NA (Low)	197 198 199 200 201 202 203 203 204 205 206 206 207 208 209 210 211 212 213 214	Mogo Training Facility MORUYA AERO CLUB METEOROLOGICAL STATION Place Of Worship/Catholic Pumping Station -Tilba NSP - Wharf St Car Park, Nelligen NSP - Hanging Rock Oval NSP - Hanging Rock Oval NSP - Malua Bay Beach Reserve NSP - Jack Buckley Park, Tomakin NSP - Mossy Point Foreshore NSP - Moruya Showgrounds NSP - Bodalla Bowling Club NSP - Kyla Oval, Tuross Head NSP - Potato Point NSP - Dalmeny Campground NSP - Bill Smythe Oval NSP - Tilba Tilba Sports Ground NSP - Maloneys Beach	Dalmeny  Batemans Bay George Bass Dr, Malua Bay	Economic Economic Economic Economic Human Settlement Economic Human Settlement	Infrastructure Tourist and Recreation Infrastructure Other	Preparedness  Hazard Reduction	14  82 83 84 84 84 83 63 83 84 83 84 83 84 755 76	Develop Emergency Management Plan for Extreme Risk  Maintain fuels in accordance with Guidelines Monitor/maintain Private APZ Low Risk areas Monitor/maintain LGA APZs in Low risk areas	Private  CL:LGA;Private  LGA  LGA;Private  LGA;Private  LGA;Private  LGA  CL;LGA;Private  LGA  CL;LGA;Private  LGA  LGA;Private  LGA		RFS  RFS RFS RFS RFS RFS RFS RFS RFS RFS	[1718]	[1819] [1819] [1819] [1819] [1819] [1819] [1819] [1819] [1819] [1819] [1819] [1819] [1819] [1819] [1819] [1819]	[1920] [1920] [1920] [1920] [1920] [1920] [1920] [1920] [1920] [1920] [1920] [1920] [1920] [1920] [1920] [1920] [1920] [1920] [1920]	[2021] [2021]	[2122] [2122]
NA (Low)	197 198 199 200 201 202 203 204 205 206 207 208 209 210 211 212 213 214 215	Mogo Training Facility MORUYA AERO CLUB METEOROLOGICAL STATION Place Of Worship/Catholic Pumping Station -Tilba NSP - Wharf St Car Park, Nelligen NSP - Hanging Rock Oval NSP - Malua Bay Beach Reserve NSP - Jack Buckley Park, Tomakin NSP - Horuya Showgrounds NSP - Moruya Showgrounds NSP - Bodalla Bowling Club NSP - Syla Oval, Tuross Head NSP - Potato Point NSP - Dalmeny Campground NSP - Bill Smythe Oval NSP - Tilba Tilba Sports Ground NSP - Maloneys Beach Moruya Sewer Treatment Plant	Dalmeny  Batemans Bay George Bass Dr, Malua Bay	Economic Economic Economic Economic Human Settlement Economic Human Settlement Economic	Infrastructure Tourist and Recreation Infrastructure Other	Preparedness  Hazard Reduction	14  82 83 84 84 84 83 63 83 84 83 84 83 84 75 76 78	Develop Emergency Management Plan for Extreme Risk  Maintain fuels in accordance with Guidelines  Monitor/maintain Private APZ Low Risk areas  Monitor/maintain LGA APZs in Low risk areas  Monitor/maintain APZs on NP in Low Risk areas	Private  CL;LGA;Private  LGA  LGA;Private  LGA;Private  LGA;Private  LGA;Private  LGA  CL;LGA;Private  LGA  LGA;Private		RFS  RFS RFS RFS RFS RFS RFS RFS RFS RFS	[1718] [1718] [1718] [1718] [1718] [1718]	[1819] [1819] [1819] [1819] [1819] [1819] [1819] [1819] [1819] [1819] [1819] [1819] [1819] [1819] [1819] [1819] [1819] [1819]	[1920] [1920]	[2021] [2021]	[2122] [2122]
NA (Low)	197 198 199 200 201 202 203 204 205 206 207 208 209 210 211 212 213 214 215	Mogo Training Facility MORUYA AERO CLUB METEOROLOGICAL STATION Place Of Worship/Catholic Pumping Station -Tilba NSP - Wharf St Car Park, Nelligen NSP - Hanging Rock Oval NSP - Malua Bay Beach Reserve NSP - Jack Buckley Park, Tomakin NSP - Horuya Showgrounds NSP - Moruya Showgrounds NSP - Bodalla Bowling Club NSP - Syla Oval, Tuross Head NSP - Potato Point NSP - Dalmeny Campground NSP - Bill Smythe Oval NSP - Tilba Tilba Sports Ground NSP - Maloneys Beach Moruya Sewer Treatment Plant	Dalmeny  Batemans Bay George Bass Dr, Malua Bay	Economic Economic Economic Economic Human Settlement Economic Human Settlement Economic	Infrastructure Tourist and Recreation Infrastructure Other	Preparedness  Hazard Reduction	14  82 83 84 84 84 83 63 83 84 83 84 83 84 87 75 76 78	Develop Emergency Management Plan for Extreme Risk  Maintain fuels in accordance with Guidelines Monitor/maintain Private APZ Low Risk areas Monitor/maintain APZs on NP in Low Risk areas Monitor/maintain Trivate APZ Low Risk areas	Private  CL;LGA;Private  LGA  LGA;Private  LGA;Private  LGA;Private  LGA  CL;LGA;Private  LGA  CL;LGA;Private  LGA  LGA,Private  LGA  LGA;Private  Private  Private  LGA  NPWS  Private		RFS  RFS RFS RFS RFS RFS RFS RFS RFS RFS	[1718] [1718] [1718] [1718] [1718] [1718]	[1819] [1819] [1819] [1819] [1819] [1819] [1819] [1819] [1819] [1819] [1819] [1819] [1819] [1819] [1819] [1819] [1819] [1819]	[1920] [1920] [1920] [1920] [1920] [1920] [1920] [1920] [1920] [1920] [1920] [1920] [1920] [1920] [1920] [1920] [1920]	[2021] [2021]	[2122] [2122]
NA (Low)	197 198 199 200 201 202 203 204 205 206 207 208 209 210 211 212 213 214 215	Mogo Training Facility MORUYA AERO CLUB METEOROLOGICAL STATION Place Of Worship/Catholic Pumping Station -Tilba NSP - Wharf St Car Park, Nelligen NSP - Hanging Rock Oval NSP - Malua Bay Beach Reserve NSP - Jack Buckley Park, Tomakin NSP - Horuya Showgrounds NSP - Moruya Showgrounds NSP - Bodalla Bowling Club NSP - Syla Oval, Tuross Head NSP - Potato Point NSP - Dalmeny Campground NSP - Bill Smythe Oval NSP - Tilba Tilba Sports Ground NSP - Maloneys Beach Moruya Sewer Treatment Plant	Dalmeny  Batemans Bay George Bass Dr, Malua Bay	Economic Economic Economic Economic Human Settlement Economic Human Settlement Economic	Infrastructure Tourist and Recreation Infrastructure Other	Preparedness  Hazard Reduction	14  82 83 84 84 84 83 63 83 84 83 84 83 84 875 76 76	Develop Emergency Management Plan for Extreme Risk  Maintain fuels in accordance with Guidelines Monitor/maintain Les APZ Low Risk areas Monitor/maintain APZs on NP in Low Risk areas Monitor/maintain Private APZ Low Risk areas Monitor/maintain LGA APZs in Low Risk areas Monitor/maintain LGA APZs in Low Risk areas	Private  CL:LGA;Private  LGA  LGA;Private  LGA;Private  LGA;Private  LGA  CL:LGA;Private  LGA  CL:LGA;Private  LGA  LGA;Private  LGA  NPWS  Private  LGA		RFS  RFS RFS RFS RFS RFS RFS RFS RFS RFS	[1718] [1718] [1718] [1718] [1718] [1718] [1718] [1718]	[1819] [1819]	[1920] [1920]	[2021] [2021]	[2122] [2122]
NA (Low)	197 198 199 200 201 202 203 204 205 206 207 208 209 210 211 212 213 214 215 216	Mogo Training Facility MORUYA AERO CLUB METEOROLOGICAL STATION Place Of Worship/Catholic Pumping Station - Tilba NSP - Wharf St Car Park, Nelligen NSP - Hanging Rock Oval NSP - Hanging Rock Oval NSP - Has Bay Beach Reserve NSP - Jack Buckley Park, Tomakin NSP - Mossy Point Foreshore NSP - Moruya Showgrounds NSP - Moruya Showgrounds NSP - Bodalla Bowling Club NSP - Kyla Oval, Tuross Head NSP - Potato Point NSP - Dalmeny Campground NSP - Bill Smythe Oval NSP - Bill Smythe Oval NSP - Tilba Tilba Sports Ground NSP - Maloneys Beach Moruya Sewer Treatment Plant	Dalmeny  Batemans Bay George Bass Dr, Malua Bay	Economic Economic Economic Economic Human Settlement	Infrastructure Tourist and Recreation Infrastructure Other Residential	Preparedness  Hazard Reduction	14  82 83 84 84 84 83 63 83 84 83 84 83 84 75 76 78 77	Develop Emergency Management Plan for Extreme Risk  Maintain fuels in accordance with Guidelines Monitor/maintain Private APZ Low Risk areas Monitor/maintain LGA APZs in Low risk areas	Private  CL:LGA;Private  LGA  LGA;Private  LGA;Private  LGA;Private  LGA;Private  LGA  CL;LGA;Private  LGA  LGA;Private  LGA  CGA;Private  LGA  LGA;Private  LGA  LGA;Private  LGA  LGA;Private  LGA  LGA;Private  LGA  LGA;Private  LGA  NPWS  Private  LGA  CL		RFS  RFS  RFS  RFS  RFS  RFS  RFS  RFS	[1718] [1718] [1718] [1718] [1718] [1718] [1718] [1718]	[1819] [1819]	[1920] [1920]	[2021] [2021]	[2122] [2122]
NA (Low)	197 198 199 200 201 202 203 204 205 206 207 208 209 210 211 212 213 214 215 216	Mogo Training Facility MORUYA AERO CLUB METEOROLOGICAL STATION Place Of Worship/Catholic Pumping Station - Tilba NSP - Wharf St Car Park, Nelligen NSP - Hanging Rock Oval NSP - Hanging Rock Oval NSP - Has Bay Beach Reserve NSP - Jack Buckley Park, Tomakin NSP - Mossy Point Foreshore NSP - Moruya Showgrounds NSP - Moruya Showgrounds NSP - Bodalla Bowling Club NSP - Kyla Oval, Tuross Head NSP - Potato Point NSP - Dalmeny Campground NSP - Bill Smythe Oval NSP - Bill Smythe Oval NSP - Tilba Tilba Sports Ground NSP - Maloneys Beach Moruya Sewer Treatment Plant	Dalmeny  Batemans Bay George Bass Dr, Malua Bay	Economic Economic Economic Economic Human Settlement	Infrastructure Tourist and Recreation Infrastructure Other Residential	Preparedness  Hazard Reduction	14  82 83 84 84 84 83 63 83 84 83 84 83 84 75 76 78 77	Develop Emergency Management Plan for Extreme Risk  Maintain fuels in accordance with Guidelines Monitor/maintain Fuels No Fuels Wisk areas Monitor/maintain Private APZ Low Risk areas Monitor/maintain APZs on NP in Low Risk areas Monitor/maintain Trivate APZ Low Risk areas Monitor/maintain Trivate APZ Low Risk areas Monitor/maintain Trivate APZ In Low risk areas Monitor/maintain Trivate APZ in Low Risk areas	Private  CL;LGA;Private  LGA  LGA;Private  LGA;Private  LGA;Private  LGA  CL;LGA;Private  LGA  CL;LGA;Private  LGA  LGA;Private  LGA  CGA;Private  LGA  LGA;Private  LGA  LGA;Private  LGA  CGA  NPWS  Private  LGA  NPWS  Private  LGA  CL  FRNSW;Private;RFS		RFS  RFS RFS RFS RFS RFS RFS RFS RFS RFS	[1718] [1718] [1718] [1718] [1718] [1718] [1718] [1718]	[1819] [1819]	[1920] [1920]	[2021] [2021]	[2122] [2122]
NA (Low)	197 198 199 200 201 202 203 204 205 206 207 208 209 210 211 212 213 214 215 216	Mogo Training Facility MORUYA AERO CLUB METEOROLOGICAL STATION Place Of Worship/Catholic Pumping Station - Tilba NSP - Wharf St Car Park, Nelligen NSP - Hanging Rock Oval NSP - Hanging Rock Oval NSP - Has Bay Beach Reserve NSP - Jack Buckley Park, Tomakin NSP - Mossy Point Foreshore NSP - Moruya Showgrounds NSP - Moruya Showgrounds NSP - Bodalla Bowling Club NSP - Kyla Oval, Tuross Head NSP - Potato Point NSP - Dalmeny Campground NSP - Bill Smythe Oval NSP - Bill Smythe Oval NSP - Tilba Tilba Sports Ground NSP - Maloneys Beach Moruya Sewer Treatment Plant	Dalmeny  Batemans Bay George Bass Dr, Malua Bay	Economic Economic Economic Economic Human Settlement	Infrastructure Tourist and Recreation Infrastructure Other Residential	Preparedness  Hazard Reduction	14  82 83 84 84 84 83 63 83 84 83 84 83 84 75 76 77 79 75	Develop Emergency Management Plan for Extreme Risk  Maintain fuels in accordance with Guidelines Monitor/maintain Private APZ Low Risk areas Monitor/maintain APZs on NP in Low Risk areas Monitor/maintain APZs on NP in Low Risk areas Monitor/maintain Trivate APZ Low Risk areas Monitor/maintain Trivate SFAZ in Low Risk areas Monitor/maintain Trivate SFAZ in Low Risk areas Monitor/maintain Trivate APZ Low Risk areas	Private  CL:LGA;Private  LGA  LGA;Private  LGA;Private  LGA;Private  LGA  CL:LGA;Private  LGA  CL:LGA;Private  LGA  LGA;Private  LGA  NPWS  Private  LGA  CL  FRNSW;Private;RFS  Private		RFS  RFS RFS RFS RFS RFS RFS RFS RFS RFS	[1718] [1718] [1718] [1718] [1718] [1718] [1718] [1718] [1718]	[1819] [1819]	[1920] [1920]	[2021] [2021]	[2122] [2122]
NA (Low)	197 198 199 200 201 202 203 204 205 206 207 208 209 210 211 212 213 214 215 216	Mogo Training Facility MORUYA AERO CLUB METEOROLOGICAL STATION Place Of Worship/Catholic Pumping Station -Tilba NSP - Wharf St Car Park, Nelligen NSP - Hanging Rock Oval NSP - Hanging Rock Oval NSP - Malua Bay Beach Reserve NSP - Jack Buckley Park, Tomakin NSP - Mossy Point Foreshore NSP - Moruya Showgrounds NSP - Bodalla Bowling Club NSP - Kyla Oval, Tuross Head NSP - Potato Point NSP - Dalmeny Campground NSP - Bill Smythe Oval NSP - Tilba Tilba Sports Ground NSP - Maloneys Beach Moruya Sewer Treatment Plant Surfside  Batemans Bay	Dalmeny  Batemans Bay George Bass Dr, Malua Bay	Economic Economic Economic Economic Human Settlement Economic Human Settlement	Infrastructure Tourist and Recreation Infrastructure Other Residential	Preparedness  Hazard Reduction	14  82 83 84 84 84 83 63 83 84 83 84 83 84 75 76 78 77	Develop Emergency Management Plan for Extreme Risk  Maintain fuels in accordance with Guidelines Monitor/maintain Fuels No Fuels Wisk areas Monitor/maintain Private APZ Low Risk areas Monitor/maintain APZs on NP in Low Risk areas Monitor/maintain Trivate APZ Low Risk areas Monitor/maintain Trivate APZ Low Risk areas Monitor/maintain Trivate APZ In Low risk areas Monitor/maintain Trivate APZ in Low Risk areas	Private  CL;LGA;Private  LGA  LGA;Private  LGA;Private  LGA;Private  LGA  CL;LGA;Private  LGA  CL;LGA;Private  LGA  LGA;Private  LGA  CGA;Private  LGA  LGA;Private  LGA  LGA;Private  LGA  CGA  NPWS  Private  LGA  NPWS  Private  LGA  CL  FRNSW;Private;RFS		RFS  RFS RFS RFS RFS RFS RFS RFS RFS RFS	[1718] [1718] [1718] [1718] [1718] [1718] [1718] [1718] [1718] [1718] [1718]	[1819] [1819]	[1920] [1920]	[2021] [2021]	[2122] [2122]
NA (Low)	197 198 199 200 201 202 203 204 205 206 207 208 209 210 211 212 213 214 215 216	Mogo Training Facility MORUYA AERO CLUB METEOROLOGICAL STATION Place Of Worship/Catholic Pumping Station - Tilba NSP - Wharf St Car Park, Nelligen NSP - Hanging Rock Oval NSP - Hanging Rock Oval NSP - Has Bay Beach Reserve NSP - Jack Buckley Park, Tomakin NSP - Mossy Point Foreshore NSP - Moruya Showgrounds NSP - Moruya Showgrounds NSP - Bodalla Bowling Club NSP - Kyla Oval, Tuross Head NSP - Potato Point NSP - Dalmeny Campground NSP - Bill Smythe Oval NSP - Bill Smythe Oval NSP - Tilba Tilba Sports Ground NSP - Maloneys Beach Moruya Sewer Treatment Plant	Dalmeny  Batemans Bay George Bass Dr, Malua Bay	Economic Economic Economic Economic Human Settlement	Infrastructure Tourist and Recreation Infrastructure Other Residential	Preparedness  Hazard Reduction	14  82 83 84 84 84 83 63 83 84 83 84 83 84 75 76 77 79 79 75 76	Develop Emergency Management Plan for Extreme Risk  Maintain fuels in accordance with Guidelines Monitor/maintain Frivate APZ Low Risk areas Monitor/maintain LGA APZs in Low Risk areas Monitor/maintain Ti CL APZ in Low Risk areas Monitor/maintain Private SFAZ in Low Risk areas Monitor/maintain Private SFAZ in Low Risk areas Monitor/maintain Private APZ Low Risk areas Monitor/maintain Private APZ Low Risk areas Monitor/maintain Private SFAZ in Low Risk areas Monitor/maintain Private APZ Low Risk areas	Private  CL:LGA;Private  LGA  LGA;Private  LGA;Private  LGA;Private  LGA  CL;LGA;Private  LGA  CL;LGA;Private  LGA  LGA;Private  Private  LGA  CBA  NPWS  Private  LGA  CL  FRNSW;Private;RFS  Private  LGA		RFS  RFS RFS RFS RFS RFS RFS RFS RFS RFS	[1718] [1718] [1718] [1718] [1718] [1718] [1718] [1718] [1718] [1718] [1718]	[1819] [1819]	[1920] [1920]	[2021] [2021]	2122
NA (Low)	197 198 199 200 201 202 203 204 205 206 207 208 209 210 211 212 213 214 215 216	Mogo Training Facility MORUYA AERO CLUB METEOROLOGICAL STATION Place Of Worship/Catholic Pumping Station -Tilba NSP - Wharf St Car Park, Nelligen NSP - Hanging Rock Oval NSP - Hanging Rock Oval NSP - Malua Bay Beach Reserve NSP - Jack Buckley Park, Tomakin NSP - Mossy Point Foreshore NSP - Moruya Showgrounds NSP - Bodalla Bowling Club NSP - Kyla Oval, Tuross Head NSP - Potato Point NSP - Dalmeny Campground NSP - Bill Smythe Oval NSP - Tilba Tilba Sports Ground NSP - Maloneys Beach Moruya Sewer Treatment Plant Surfside  Batemans Bay	Dalmeny  Batemans Bay George Bass Dr, Malua Bay	Economic Economic Economic Economic Human Settlement Economic Human Settlement	Infrastructure Tourist and Recreation Infrastructure Other Residential	Preparedness  Hazard Reduction	14  82 83 84 84 84 83 63 83 84 83 84 83 84 75 76 77 79 75 76 77 77	Develop Emergency Management Plan for Extreme Risk  Maintain fuels in accordance with Guidelines Monitor/maintain Fuels in Accordance with Guidelines Monitor/maintain Parysen NP in Low Risk areas Monitor/maintain APZs on NP in Low Risk areas Monitor/maintain Texte APZ Low Risk areas Monitor/maintain Tic LAPZ in Low Risk areas Monitor/maintain Tic LAPZ in Low Risk areas Monitor/maintain LGA APZs in Low Risk areas Monitor/maintain Tic LAPZ in Low Risk areas Monitor/maintain Tic LAPZ in Low Risk areas	Private  CL;LGA;Private  LGA  LGA;Private  LGA;Private  LGA;Private  LGA;Private  LGA  CL;LGA;Private  LGA  LGA;Private  LGA  LGA;Private  LGA  LGA;Private  LGA  LGA;Private  LGA  LGA;Private  LGA  LGA;Private  LGA  CGA;Private  LGA  CGA;Private  LGA  NPWS  Private  LGA  NPWS  Private  LGA  CL  FRNSW;Private;RFS  Private  LGA  CL		RFS  RFS  RFS  RFS  RFS  RFS  RFS  RFS	[1718] [1718] [1718] [1718] [1718] [1718] [1718] [1718] [1718] [1718] [1718]	[1819] [1819]	[1920] [1920]	[2021] [2021]	[2122] [2122]
NA (Low)	197 198 199 200 201 202 203 204 205 206 207 208 209 210 211 212 213 214 215 216	Mogo Training Facility MORUYA AERO CLUB METEOROLOGICAL STATION Place Of Worship/Catholic Pumping Station -Tilba NSP - Wharf St Car Park, Nelligen NSP - Hanging Rock Oval NSP - Hanging Rock Oval NSP - Malua Bay Beach Reserve NSP - Jack Buckley Park, Tomakin NSP - Mossy Point Foreshore NSP - Moruya Showgrounds NSP - Bodalla Bowling Club NSP - Kyla Oval, Tuross Head NSP - Potato Point NSP - Dalmeny Campground NSP - Bill Smythe Oval NSP - Tilba Tilba Sports Ground NSP - Maloneys Beach Moruya Sewer Treatment Plant Surfside  Batemans Bay	Dalmeny  Batemans Bay George Bass Dr, Malua Bay	Economic Economic Economic Economic Human Settlement Economic Human Settlement	Infrastructure Tourist and Recreation Infrastructure Other Residential	Preparedness  Hazard Reduction	14  82 83 84 84 84 83 63 83 84 83 84 83 84 75 76 76 77 79 75	Develop Emergency Management Plan for Extreme Risk  Maintain fuels in accordance with Guidelines Monitor/maintain Fuels in April Guidelines Monitor/maintain Fuels in April Guidelines Monitor/maintain Paril Guidelines Monitor/maintain April Guidelines Monitor/maintain Private April Guidelines Monitor/maintain Ti CL April In Guidelines Monitor/maintain Ti CL April In Guidelines Monitor/maintain LGA April In Guidelines Monitor/maintain Ti CL April In Low Risk areas Monitor/maintain LGA April In Low Risk Area Monitor/maintain LGA SFAZ In Low Risk Area	Private  CL;LGA;Private  LGA  LGA;Private  LGA;Private  LGA;Private  LGA  CL;LGA;Private  LGA  CL;LGA;Private  LGA  LGA;Private  LGA  LGA;Private  LGA  LGA;Private  LGA  LGA;Private  LGA  CGA;Private  LGA  CGA;Private  LGA  CGA;Private  LGA  CGA;Private  LGA  NPWS  Private  LGA  NPWS  Private  LGA  CL  FRNSW;Private;RFS  Private  LGA  CL  FRNSW;Private;RFS  CL  FRNSW;Private;RFS  LGA  CL  FRNSW;Private;RFS		RFS  RFS RFS RFS RFS RFS RFS RFS RFS RFS	[1718] [1718] [1718] [1718] [1718] [1718] [1718] [1718] [1718] [1718] [1718] [1718]	[1819] [1819]	[1920] [1920]	[2021] [2021]	[2122] [2122]
NA (Low)	197 198 199 200 201 202 203 204 205 206 207 208 209 210 211 212 213 214 215 216	Mogo Training Facility MORUYA AERO CLUB METEOROLOGICAL STATION Place Of Worship/Catholic Pumping Station -Tilba NSP - Wharf St Car Park, Nelligen NSP - Hanging Rock Oval NSP - Hanging Rock Oval NSP - Malua Bay Beach Reserve NSP - Jack Buckley Park, Tomakin NSP - Mossy Point Foreshore NSP - Moruya Showgrounds NSP - Bodalla Bowling Club NSP - Kyla Oval, Tuross Head NSP - Potato Point NSP - Dalmeny Campground NSP - Bill Smythe Oval NSP - Tilba Tilba Sports Ground NSP - Maloneys Beach Moruya Sewer Treatment Plant Surfside  Batemans Bay	Dalmeny  Batemans Bay George Bass Dr, Malua Bay	Economic Economic Economic Economic Human Settlement Economic Human Settlement	Infrastructure Tourist and Recreation Infrastructure Other Residential	Preparedness  Hazard Reduction	14  82 83 84 84 84 83 63 83 84 83 84 83 84 75 76 76 77 79 75 76 80 81	Develop Emergency Management Plan for Extreme Risk  Maintain fuels in accordance with Guidelines Monitor/maintain Private APZ Low Risk areas Monitor/maintain APZs on NP in Low Risk areas Monitor/maintain APZs on NP in Low Risk areas Monitor/maintain Ti CL APZ in Low Risk areas Monitor/maintain Ti CL APZ in Low Risk areas Monitor/maintain Private APZ Low Risk areas Monitor/maintain Private APZ Low Risk areas Monitor/maintain Private APZ Low Risk areas Monitor/maintain Ti CL APZ in Low Risk areas Monitor/maintain Ti CL SFAZ in Low Risk Area	Private  CL;LGA;Private  LGA  LGA;Private  LGA;Private  LGA;Private  LGA  CL;LGA;Private  LGA  CL;LGA;Private  LGA  LGA;Private  LGA  LGA;Private  LGA  LGA;Private  LGA  LGA;Private  LGA  CGA;Private  LGA  LGA;Private  LGA  CGA;Private  LGA  Private  LGA  NPWS  Private  LGA  CL  FRNSW;Private;RFS  Private  LGA  CL  FRNSW;Private;RFS  LGA  CL  Private  LGA  CL		RFS  RFS RFS RFS RFS RFS RFS RFS RFS RFS	[1718] [1718] [1718] [1718] [1718] [1718] [1718] [1718] [1718] [1718] [1718] [1718] [1718] [1718] [1718] [1718]	[1819] [1819]	[1920] [1920]	[2021] [2021]	[2122] [2122]
NA (Low)	197 198 199 200 201 202 203 204 205 206 207 208 209 210 211 212 213 214 215 216	Mogo Training Facility MORUYA AERO CLUB METEOROLOGICAL STATION Place Of Worship/Catholic Pumping Station -Tilba NSP - Wharf St Car Park, Nelligen NSP - Hanging Rock Oval NSP - Hanging Rock Oval NSP - Malua Bay Beach Reserve NSP - Jack Buckley Park, Tomakin NSP - Mossy Point Foreshore NSP - Moruya Showgrounds NSP - Bodalla Bowling Club NSP - Kyla Oval, Tuross Head NSP - Fyla Oval, Tuross Head NSP - Bill Smythe Oval NSP - Bill Smythe Oval NSP - Tilba Tilba Sports Ground NSP - Maloneys Beach Moruya Sewer Treatment Plant Surfside  Batemans Bay  Catalina	Dalmeny  Batemans Bay George Bass Dr, Malua Bay	Economic Economic Economic Economic Human Settlement	Infrastructure Tourist and Recreation Infrastructure Other Residential Residential	Preparedness  Hazard Reduction	14  82 83 84 84 84 83 63 83 84 83 84 83 84 87 75 76 77 79 79 80 81 81 75 76	Develop Emergency Management Plan for Extreme Risk  Maintain fuels in accordance with Guidelines Monitor/maintain fuels APZ Low Risk areas Monitor/maintain Private APZ Low Risk areas Monitor/maintain APZs on NP in Low Risk areas Monitor/maintain LGA APZs in Low risk areas Monitor/maintain Ti CL APZ in Low Risk areas Monitor/maintain Private APZ Low Risk areas Monitor/maintain Private APZ Low Risk areas Monitor/maintain Ti CL APZs in Low Risk Areas Monitor/maintain Ti CL SFAZ in Low Risk Area Monitor/maintain Ti CL SFAZ in Low Risk Area Monitor/maintain Ti CL SFAZ in Low Risk Area Monitor/maintain Ti CL SFAZ in Low Risk Areas	Private  CL:LGA;Private  LGA  LGA;Private  LGA;Private  LGA;Private  LGA  CL:LGA;Private  LGA  CL:LGA;Private  LGA  LGA;Private  LGA  LGA;Private  LGA  LGA;Private  LGA  LGA;Private  LGA  CGA;Private  LGA  LGA;Private  LGA  LGA;Private  LGA  LGA;Private  LGA  CGA;Private  LGA  RPWS  Private  LGA  NPWS  Private  LGA  CL  FRNSW;Private;RFS  Private  LGA  CL  FRNSW;Private;RFS  Private  LGA  CL  FRNSW;Private;RFS  Private  LGA  CL  FRNSW;Private;RFS		RFS  RFS RFS RFS RFS RFS RFS RFS RFS RFS	[1718] [1718] [1718] [1718] [1718] [1718] [1718] [1718] [1718] [1718] [1718] [1718] [1718] [1718] [1718] [1718] [1718]	[1819] [1819]	[1920] [1920]	[2021] [2021]	[2122] [2122]
NA (Low)	197 198 199 200 201 202 203 204 205 206 207 208 209 210 211 212 213 214 215 216	Mogo Training Facility MORUYA AERO CLUB METEOROLOGICAL STATION Place Of Worship/Catholic Pumping Station -Tilba NSP - Wharf St Car Park, Nelligen NSP - Hanging Rock Oval NSP - Hanging Rock Oval NSP - Malua Bay Beach Reserve NSP - Jack Buckley Park, Tomakin NSP - Mossy Point Foreshore NSP - Moruya Showgrounds NSP - Bodalla Bowling Club NSP - Kyla Oval, Tuross Head NSP - Potato Point NSP - Dalmeny Campground NSP - Bill Smythe Oval NSP - Tilba Tilba Sports Ground NSP - Maloneys Beach Moruya Sewer Treatment Plant Surfside  Batemans Bay	Dalmeny  Batemans Bay George Bass Dr, Malua Bay	Economic Economic Economic Economic Human Settlement Economic Human Settlement	Infrastructure Tourist and Recreation Infrastructure Other Residential	Preparedness  Hazard Reduction	14  82 83 84 84 84 83 63 83 84 83 84 83 84 87 75 76 77 79 75 76 77 79 80 81 75 76 77	Develop Emergency Management Plan for Extreme Risk  Maintain fuels in accordance with Guidelines Monitor/maintain Fivate APZ Low Risk areas Monitor/maintain LGA APZs in Low risk areas Monitor/maintain APZs on NP in Low Risk areas Monitor/maintain TI CL APZ in Low risk areas Monitor/maintain TI CL APZ in Low Risk areas Monitor/maintain TCA APZs in Low Risk areas Monitor/maintain TCA SFAZ in Low Risk Area Monitor/maintain TCA APZs in Low Risk Area Monitor/maintain TCAPZ in Low Risk Area	Private  CL;LGA;Private  LGA  LGA;Private  LGA;Private  LGA;Private  LGA;Private  LGA  CL;LGA;Private  LGA  CL;LGA;Private  LGA  LGA;Private  LGA  LGA;Private  LGA  LGA;Private  LGA  CGA;Private  LGA  CGA;Private  LGA  CGA;Private  LGA  NPWS  Private  LGA  NPWS  Private  LGA  CL  FRNSW;Private;RFS  Private  LGA  CL  FRNSW;Private;RFS  CL  FRNSW;Private;RFS  CL  FRNSW;Private;RFS  CL  FRNSW;Private;RFS  CL  CL  FRNSW;Private;RFS  LGA  CL  CL  Private  LGA  CL		RFS  RFS  RFS  RFS  RFS  RFS  RFS  RFS	[1718] [1718] [1718] [1718] [1718] [1718] [1718] [1718] [1718] [1718] [1718] [1718] [1718] [1718] [1718] [1718] [1718]	[1819] [1819]	[1920] [1920]	[2021] [2021]	2122
NA (Low)	197 198 199 200 201 202 203 204 205 206 207 208 209 210 211 212 213 214 215 216	Mogo Training Facility MORUYA AERO CLUB METEOROLOGICAL STATION Place Of Worship/Catholic Pumping Station -Tilba NSP - Wharf St Car Park, Nelligen NSP - Hanging Rock Oval NSP - Hanging Rock Oval NSP - Malua Bay Beach Reserve NSP - Jack Buckley Park, Tomakin NSP - Mossy Point Foreshore NSP - Moruya Showgrounds NSP - Bodalla Bowling Club NSP - Kyla Oval, Tuross Head NSP - Fyla Oval, Tuross Head NSP - Bill Smythe Oval NSP - Bill Smythe Oval NSP - Tilba Tilba Sports Ground NSP - Maloneys Beach Moruya Sewer Treatment Plant Surfside  Batemans Bay  Catalina	Dalmeny  Batemans Bay George Bass Dr, Malua Bay	Economic Economic Economic Economic Human Settlement	Infrastructure Tourist and Recreation Infrastructure Other Residential Residential	Preparedness  Hazard Reduction	14  82 83 84 84 84 83 63 83 84 83 84 83 84 87 75 76 76 77 79 80 81 75 76 77 79	Develop Emergency Management Plan for Extreme Risk  Maintain fuels in accordance with Guidelines Monitor/maintain Private APZ Low Risk areas Monitor/maintain APZs on NP in Low Risk areas Monitor/maintain APZs on NP in Low Risk areas Monitor/maintain TICL APZ in Low Risk areas Monitor/maintain TICL APZ in Low Risk areas Monitor/maintain TiCL APZ in Low Risk areas Monitor/maintain LGA APZs in Low Risk areas Monitor/maintain TICL APZ in Low Risk areas Monitor/maintain TICL SPZ In Low Risk	Private  CL;LGA;Private  LGA  LGA;Private  LGA;Private  LGA;Private  LGA  CL;LGA;Private  LGA  CL;LGA;Private  LGA  LGA;Private  LGA  LGA;Private  LGA  LGA;Private  LGA  LGA;Private  LGA  CGA;Private  LGA  CGA;Private  LGA  CGA;Private  LGA  RPWS  Private  LGA  NPWS  Private  LGA  CL  FRNSW;Private;RFS  CL  FRNSW;Private;RFS  LGA  CL  FRNSW;Private;RFS  LGA  CL  FRNSW;Private;RFS  LGA  CL  FRNSW;Private;RFS  LGA  CL  FRNSW;Private;RFS		RFS  RFS RFS RFS RFS RFS RFS RFS RFS RFS	[1718] [1718] [1718] [1718] [1718] [1718] [1718] [1718] [1718] [1718] [1718] [1718] [1718] [1718] [1718] [1718]	[1819] [1819]	[1920] [1920]	[2021] [2021]	2122
NA (Low)	197 198 199 200 201 202 203 204 205 206 207 208 209 210 211 212 213 214 215 216 217	Mogo Training Facility MORUYA AERO CLUB METEOROLOGICAL STATION Place Of Worship/Catholic Pumping Station -Tilba NSP - Wharf St Car Park, Nelligen NSP - Hanging Rock Oval NSP - Hanging Rock Oval NSP - Malua Bay Beach Reserve NSP - Jack Buckley Park, Tomakin NSP - Mossy Point Foreshore NSP - Moruya Showgrounds NSP - Bodalla Bowling Club NSP - Kyla Oval, Tuross Head NSP - Potato Point NSP - Dalmeny Campground NSP - Bill Smythe Oval NSP - Tilba Tilba Sports Ground NSP - Maloneys Beach Moruya Sewer Treatment Plant Surfside  Batemans Bay  Catalina	Dalmeny  Batemans Bay George Bass Dr, Malua Bay	Economic Economic Economic Human Settlement Economic Human Settlement	Infrastructure Tourist and Recreation Infrastructure Other Residential Residential	Preparedness  Hazard Reduction	14  82 83 84 84 84 83 63 83 84 83 84 83 84 87 75 76 77 79 75 76 77 79 80 81 75 76 77	Develop Emergency Management Plan for Extreme Risk  Maintain fuels in accordance with Guidelines Monitor/maintain Fivate APZ Low Risk areas Monitor/maintain LGA APZs in Low risk areas Monitor/maintain APZs on NP in Low Risk areas Monitor/maintain TI CL APZ in Low risk areas Monitor/maintain TI CL APZ in Low Risk areas Monitor/maintain TCA APZs in Low Risk areas Monitor/maintain TCA SFAZ in Low Risk Area Monitor/maintain TCA APZs in Low Risk Area Monitor/maintain TCAPZ in Low Risk Area	Private  CL;LGA;Private  LGA  LGA;Private  LGA;Private  LGA;Private  LGA;Private  LGA  CL;LGA;Private  LGA  CL;LGA;Private  LGA  LGA;Private  LGA  LGA;Private  LGA  LGA;Private  LGA  CGA;Private  LGA  CGA;Private  LGA  CGA;Private  LGA  NPWS  Private  LGA  NPWS  Private  LGA  CL  FRNSW;Private;RFS  Private  LGA  CL  FRNSW;Private;RFS  CL  FRNSW;Private;RFS  CL  FRNSW;Private;RFS  CL  FRNSW;Private;RFS  CL  CL  FRNSW;Private;RFS  LGA  CL  CL  Private  LGA  CL		RFS  RFS  RFS  RFS  RFS  RFS  RFS  RFS	[1718] [1718] [1718] [1718] [1718] [1718] [1718] [1718] [1718] [1718] [1718] [1718] [1718] [1718] [1718] [1718]	[1819] [1819]	[1920] [1920]	[2021] [2021]	2122
NA (Low)	197 198 199 200 201 201 202 203 204 205 206 207 208 209 210 211 212 213 214 215 216  217  218	Mogo Training Facility MORUYA AERO CLUB METEOROLOGICAL STATION Place Of Worship/Catholic Pumping Station -Tilba NSP - Wharf St Car Park, Nelligen NSP - Hanging Rock Oval NSP - Hanging Rock Oval NSP - Has Bay Beach Reserve NSP - Jack Buckley Park, Tomakin NSP - Mossy Point Foreshore NSP - Moruya Showgrounds NSP - Moruya Showgrounds NSP - Fodalla Bowling Club NSP - Kyla Oval, Tuross Head NSP - Potato Point NSP - Dalmeny Campground NSP - Bill Smythe Oval NSP - Bill Smythe Oval NSP - Tilba Tilba Sports Ground NSP - Maloneys Beach Moruya Sewer Treatment Plant Surfside  Batemans Bay  Catalina  Surf Beach to Denhams residential area	Dalmeny  Batemans Bay George Bass Dr, Malua Bay	Economic Economic Economic Economic Human Settlement Economic Human Settlement	Infrastructure Tourist and Recreation Infrastructure Other Residential Residential Residential	Preparedness  Hazard Reduction	14  82 83 84 84 84 83 63 83 84 83 84 83 84 87 75 76 76 77 79 80 81 75 76 77 79	Develop Emergency Management Plan for Extreme Risk  Maintain fuels in accordance with Guidelines Monitor/maintain Private APZ Low Risk areas Monitor/maintain APZs on NP in Low Risk areas Monitor/maintain APZs on NP in Low Risk areas Monitor/maintain TICL APZ in Low Risk areas Monitor/maintain TICL APZ in Low Risk areas Monitor/maintain TiCL APZ in Low Risk areas Monitor/maintain LGA APZs in Low Risk areas Monitor/maintain TICL APZ in Low Risk areas Monitor/maintain TICL SPZ In Low Risk	Private  CL;LGA;Private  LGA  LGA;Private  LGA;Private  LGA;Private  LGA  CL;LGA;Private  LGA  CL;LGA;Private  LGA  LGA;Private  LGA  LGA;Private  LGA  LGA;Private  LGA  LGA;Private  LGA  CGA;Private  LGA  CGA;Private  LGA  CGA;Private  LGA  RPWS  Private  LGA  NPWS  Private  LGA  CL  FRNSW;Private;RFS  CL  FRNSW;Private;RFS  LGA  CL  FRNSW;Private;RFS  LGA  CL  FRNSW;Private;RFS  LGA  CL  FRNSW;Private;RFS  LGA  CL  FRNSW;Private;RFS		RFS  RFS RFS RFS RFS RFS RFS RFS RFS RFS	[1718] [1718] [1718] [1718] [1718] [1718] [1718] [1718] [1718] [1718] [1718] [1718] [1718] [1718] [1718] [1718]	[1819] [1819]	[1920] [1920]	[2021] [2021]	2122
NA (Low)	197 198 199 200 201 202 203 204 205 206 207 208 209 210 211 212 213 214 215 216  217  218	Mogo Training Facility MORUYA AERO CLUB METEOROLOGICAL STATION Place Of Worship/Catholic Pumping Station - Tilba NSP - Wharf St Car Park, Nelligen NSP - Hanging Rock Oval NSP - Hanging Rock Oval NSP - Malua Bay Beach Reserve NSP - Jack Buckley Park, Tomakin NSP - Moruya Showgrounds NSP - Moruya Showgrounds NSP - Kyla Oval, Tuross Head NSP - Fotato Point NSP - Dalmeny Campground NSP - Bill Smythe Oval NSP - Tilba Tilba Sports Ground NSP - Tilba Tilba Sports Ground NSP - Maloneys Beach Moruya Sewer Treatment Plant Surfside  Batemans Bay  Catalina  Surf Beach to Denhams residential area  Aboriginal Heritage Mod Vulnerability - South Stonemasons Lathe	Dalmeny  Batemans Bay George Bass Dr, Malua Bay	Economic Economic Economic Economic Economic Human Settlement Economic Human Settlement  Human Settlement  Cultural Human  Cultural Heritage Cultural Heritage	Infrastructure Tourist and Recreation Infrastructure Other Residential  Residential  Residential  Aboriginal Significance Non Indigenous	Preparedness  Hazard Reduction	14  82 83 84 84 84 83 63 83 84 83 84 83 84 87 75 76 76 77 79 80 81 75 76 77 79	Develop Emergency Management Plan for Extreme Risk  Maintain fuels in accordance with Guidelines Monitor/maintain Private APZ Low Risk areas Monitor/maintain APZs on NP in Low Risk areas Monitor/maintain APZs on NP in Low Risk areas Monitor/maintain TICL APZ in Low Risk areas Monitor/maintain TICL APZ in Low Risk areas Monitor/maintain TiCL APZ in Low Risk areas Monitor/maintain LGA APZs in Low Risk areas Monitor/maintain TICL APZ in Low Risk areas Monitor/maintain TICL SPZ In Low Risk	Private  CL;LGA;Private  LGA  LGA;Private  LGA;Private  LGA;Private  LGA  CL;LGA;Private  LGA  CL;LGA;Private  LGA  LGA;Private  LGA  LGA;Private  LGA  LGA;Private  LGA  LGA;Private  LGA  CGA;Private  LGA  CGA;Private  LGA  CGA;Private  LGA  RPWS  Private  LGA  NPWS  Private  LGA  CL  FRNSW;Private;RFS  CL  FRNSW;Private;RFS  LGA  CL  FRNSW;Private;RFS  LGA  CL  FRNSW;Private;RFS  LGA  CL  FRNSW;Private;RFS  LGA  CL  FRNSW;Private;RFS		RFS  RFS RFS RFS RFS RFS RFS RFS RFS RFS	[1718] [1718] [1718] [1718] [1718] [1718] [1718] [1718] [1718] [1718] [1718] [1718] [1718] [1718] [1718] [1718]	[1819] [1819]	[1920] [1920]	[2021] [2021]	2122
NA (Low)	197 198 199 200 201 202 203 204 205 206 207 208 209 210 211 212 213 214 215 216  217  218	Mogo Training Facility MORUYA AERO CLUB METEOROLOGICAL STATION Place Of Worship/Catholic Pumping Station -Tilba NSP - Wharf St Car Park, Nelligen NSP - Hanging Rock Oval NSP - Hanging Rock Oval NSP - Malua Bay Beach Reserve NSP - Jack Buckley Park, Tomakin NSP - Mossy Point Foreshore NSP - Moruya Showgrounds NSP - Bodalla Bowling Club NSP - Kyla Oval, Tuross Head NSP - Potato Point NSP - Bill Smythe Oval NSP - Bill Smythe Oval NSP - Tilba Tilba Sports Ground NSP - Maloneys Beach Moruya Sewer Treatment Plant Surfside  Batemans Bay  Catalina  Surf Beach to Denhams residential area  Aboriginal Heritage Mod Vulnerability - South Stonemasons Lathe Lakeview Homestead Complex	Dalmeny  Batemans Bay George Bass Dr, Malua Bay	Economic Economic Economic Economic Human Settlement Economic Human Settlement Cultural Human Human Settlement  Human Settlement  Cultural Heritage Cultural Heritage Cultural Heritage	Infrastructure Tourist and Recreation Infrastructure Other Residential Residential Residential  Aboriginal Significance Non Indigenous Non Indigenous Non Indigenous	Preparedness  Hazard Reduction	14  82 83 84 84 84 83 63 83 84 83 84 83 84 87 75 76 76 77 79 80 81 75 76 77 79	Develop Emergency Management Plan for Extreme Risk  Maintain fuels in accordance with Guidelines Monitor/maintain Private APZ Low Risk areas Monitor/maintain APZs on NP in Low Risk areas Monitor/maintain APZs on NP in Low Risk areas Monitor/maintain TICL APZ in Low Risk areas Monitor/maintain TICL APZ in Low Risk areas Monitor/maintain TiCL APZ in Low Risk areas Monitor/maintain LGA APZs in Low Risk areas Monitor/maintain TICL APZ in Low Risk areas Monitor/maintain TICL SPZ In Low Risk	Private  CL;LGA;Private  LGA  LGA;Private  LGA;Private  LGA;Private  LGA  CL;LGA;Private  LGA  CL;LGA;Private  LGA  LGA;Private  LGA  LGA;Private  LGA  LGA;Private  LGA  LGA;Private  LGA  CGA;Private  LGA  CGA;Private  LGA  CGA;Private  LGA  RPWS  Private  LGA  NPWS  Private  LGA  CL  FRNSW;Private;RFS  CL  FRNSW;Private;RFS  LGA  CL  FRNSW;Private;RFS  LGA  CL  FRNSW;Private;RFS  LGA  CL  FRNSW;Private;RFS  LGA  CL  FRNSW;Private;RFS		RFS  RFS RFS RFS RFS RFS RFS RFS RFS RFS	[1718] [1718] [1718] [1718] [1718] [1718] [1718] [1718] [1718] [1718] [1718] [1718] [1718] [1718] [1718] [1718]	[1819] [1819]	[1920] [1920]	[2021] [2021]	2122
NA (Low)	197 198 199 199 200 201 201 202 203 204 205 206 207 208 209 210 211 212 213 214 215 216  217  218  219 220 221 222 223	Mogo Training Facility MORUYA AERO CLUB METEOROLOGICAL STATION Place Of Worship/Catholic Pumping Station -Tilba NSP - Wharf St Car Park, Nelligen NSP - Hanging Rock Oval NSP - Hanging Rock Oval NSP - Hanging Rock Oval NSP - Malua Bay Beach Reserve NSP - Jack Buckley Park, Tomakin NSP - Mossy Point Foreshore NSP - Moruya Showgrounds NSP - Moruya Showgrounds NSP - Styla Oval, Tuross Head NSP - Fotato Point NSP - Sill Smythe Oval NSP - Bill Smythe Oval NSP - Bill Smythe Oval NSP - Tilba Tilba Sports Ground NSP - Maloneys Beach Moruya Sewer Treatment Plant Surfside  Batemans Bay  Catalina  Surf Beach to Denhams residential area  Aboriginal Heritage Mod Vulnerability - South Stonemasons Lathe Lakeview Homestead Complex Mechanics Institute - Moruya	Dalmeny  Batemans Bay George Bass Dr, Malua Bay	Economic Economic Economic Economic Economic Human Settlement  Human Settlement  Cultural Human Settlement  Cultural Heritage Cultural Heritage Cultural Heritage Cultural Heritage Cultural Heritage	Infrastructure Tourist and Recreation Infrastructure Other Infrastructure Other Othe	Preparedness  Hazard Reduction	14  82 83 84 84 84 83 63 83 84 83 84 83 84 75 76 77 79 75 76 77 79 80 81 77 79 80	Develop Emergency Management Plan for Extreme Risk  Maintain fuels in accordance with Guidelines Monitor/maintain Furyate APZ Low Risk areas Monitor/maintain Pays on NP in Low Risk areas Monitor/maintain APZs on NP in Low Risk areas Monitor/maintain LGA APZs in Low Risk areas Monitor/maintain LGA APZs in Low Risk areas Monitor/maintain Ti CL APZ in Low Risk areas Monitor/maintain Ti CL APZ in Low Risk areas Monitor/maintain LGA APZs in Low Risk areas Monitor/maintain LGA APZs in Low Risk areas Monitor/maintain Ti CL APZ in Low Risk areas Monitor/maintain LGA APZs in Low Risk areas Monitor/maintain Ti CL APZ in Low Risk areas Monitor/maintain Ti CL APZ in Low Risk areas Monitor/maintain Ti CL APZ in Low Risk Area Monitor/maintain Ti CL SFAZ in Low Risk Area Monitor/maintain Ti CL APZ in Low Risk Area	Private  CL;LGA;Private  LGA  LGA;Private  LGA;Private  LGA;Private  LGA  CL;LGA;Private  LGA  CL;LGA;Private  LGA  LGA;Private  LGA  LGA;Private  LGA  LGA;Private  LGA  LGA;Private  LGA  CGA;Private  Private  LGA  CGA  NPWS  Private  LGA  CL  FRNSW;Private;RFS  Private  LGA  CL  FRNSW;Private;RFS  CL  FRNSW;Private;RFS  LGA  CL  FRNSW;Private;RFS  LGA  CL  FRNSW;Private;RFS  LGA  CL  FRNSW;Private;RFS  LGA  CL  Private  LGA  CL  Private;RFS  LGA  CL  Private;RFS  LGA  CL  Private;RFS  LGA		RFS  RFS RFS RFS RFS RFS RFS RFS RFS RFS	[1718] [1718] [1718] [1718] [1718] [1718] [1718] [1718] [1718] [1718] [1718] [1718] [1718] [1718] [1718] [1718]	[1819] [1819]	[1920] [1920]	[2021] [2021]	[2122] [2122]
NA (Low)	197 198 199 200 201 202 203 204 205 206 207 208 209 210 211 212 213 214 215 216  217  218	Mogo Training Facility MORUYA AERO CLUB METEOROLOGICAL STATION Place Of Worship/Catholic Pumping Station -Tilba NSP - Wharf St Car Park, Nelligen NSP - Hanging Rock Oval NSP - Hanging Rock Oval NSP - Malua Bay Beach Reserve NSP - Jack Buckley Park, Tomakin NSP - Mossy Point Foreshore NSP - Moruya Showgrounds NSP - Bodalla Bowling Club NSP - Kyla Oval, Tuross Head NSP - Potato Point NSP - Bill Smythe Oval NSP - Bill Smythe Oval NSP - Tilba Tilba Sports Ground NSP - Maloneys Beach Moruya Sewer Treatment Plant Surfside  Batemans Bay  Catalina  Surf Beach to Denhams residential area  Aboriginal Heritage Mod Vulnerability - South Stonemasons Lathe Lakeview Homestead Complex	Dalmeny  Batemans Bay George Bass Dr, Malua Bay	Economic Economic Economic Economic Human Settlement Economic Human Settlement Cultural Human Human Settlement  Human Settlement  Cultural Heritage Cultural Heritage Cultural Heritage	Infrastructure Tourist and Recreation Infrastructure Other Residential Residential Residential  Aboriginal Significance Non Indigenous Non Indigenous Non Indigenous	Preparedness  Hazard Reduction	14  82 83 84 84 84 83 63 83 84 83 84 83 84 87 75 76 76 77 79 80 81 75 76 77 79	Develop Emergency Management Plan for Extreme Risk  Maintain fuels in accordance with Guidelines Monitor/maintain Private APZ Low Risk areas Monitor/maintain APZs on NP in Low Risk areas Monitor/maintain APZs on NP in Low Risk areas Monitor/maintain TICL APZ in Low Risk areas Monitor/maintain TICL APZ in Low Risk areas Monitor/maintain TiCL APZ in Low Risk areas Monitor/maintain LGA APZs in Low Risk areas Monitor/maintain TICL APZ in Low Risk areas Monitor/maintain TICL SPZ In Low Risk	Private  CL;LGA;Private  LGA  LGA;Private  LGA;Private  LGA;Private  LGA  CL;LGA;Private  LGA  CL;LGA;Private  LGA  LGA;Private  LGA  LGA;Private  LGA  LGA;Private  LGA  LGA;Private  LGA  CGA;Private  LGA  CGA;Private  LGA  CGA;Private  LGA  RPWS  Private  LGA  NPWS  Private  LGA  CL  FRNSW;Private;RFS  CL  FRNSW;Private;RFS  LGA  CL  FRNSW;Private;RFS  LGA  CL  FRNSW;Private;RFS  LGA  CL  FRNSW;Private;RFS  LGA  CL  FRNSW;Private;RFS		RFS  RFS RFS RFS RFS RFS RFS RFS RFS RFS	[1718] [1718]	[1819] [1819]	[1920] [1920]	[2021] [2021]	[2122] [2122]



North - Map Display Area Map 1 of 5

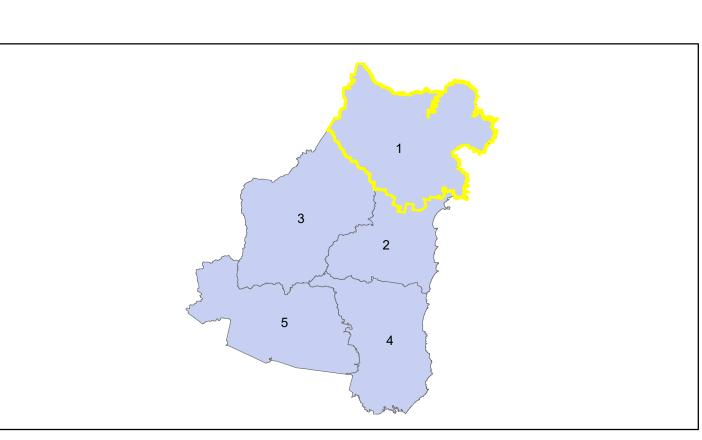
This Bush Fire Risk Management Plan (BFRMP) has been prepared by the Eurobodalla Bush Fire Management Committee (BFMC) pursuant to section 52 of the *Rural Fires Act 1997*.

The **aim** of this BFRMP is to reduce the adverse impact of bush fires on life, property and the environment.

The **objectives** of this BFRMP are to:

reduce the number of human-induced bush fire ignitions that cause damage to life, property or the environment;
manage fuel to reduce the spread and intensity of bush fires while minimising environmental/ecological impacts;
reduce the community's vulnerability to bush fires by improving its preparedness; and
effectively contain fires with a potential to cause damage to life, property and the environment.

This map forms part of the BFRMP for the Eurobodalla BFMC, covering the local government area(s) of Eurobodalla. It should be viewed in conjunction with the accompanying BFRMP document which provides further details on the BFMC area, the assets assessed and the risk assessment process used.



Under the *Rural Fires Act 1997* this plan must be reviewed and updated within each successive five year period following the constitution of the BFMC. The Eurobodalla BFMC will also review this plan as necessary. This may be triggered by a range of circumstances, including but not limited to:
- changes to the BFMC area, organisational reponsibilities or legislation;
- changes to the bush fire risk in the area; or

- following a major fire event.

This BFRMP identifies the assets that are considered by the Eurobodalla BFMC and community to be at risk from bush fires, assesses the bush fire risk to each asset and assigns treatments designed to mitigate the risk. Assets in the BFMC area identified as requiring treatments are listed in the assets table. Other assets within the BFMC area that were assessed as not requiring treatments within the life of this plan are listed in the appendix to the BFRMP document. The Map Ref number "NA" denotes non-spatial assets.

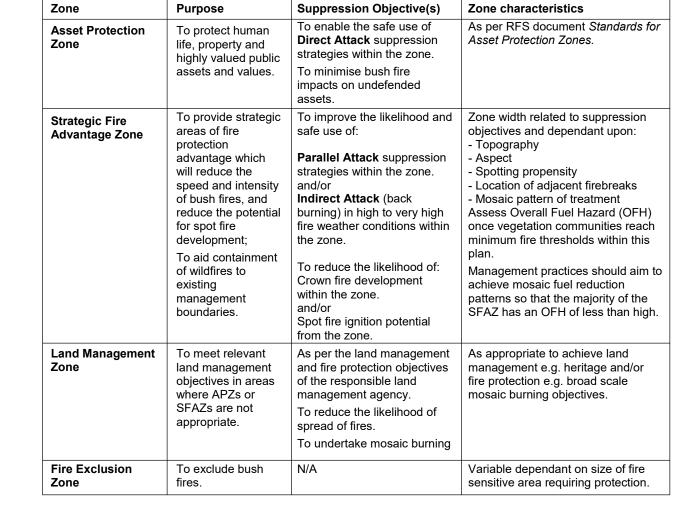
assets which they are designed to protect. Standard BFMC wide treatments (i.e. not linked to a specific asset) which occur on an ongoing basis within the BFMC area are: - reviewing the bush fire prone land map; - ensuring developments in the bush fire prone land comply with Planning for Bush Fire Protection;

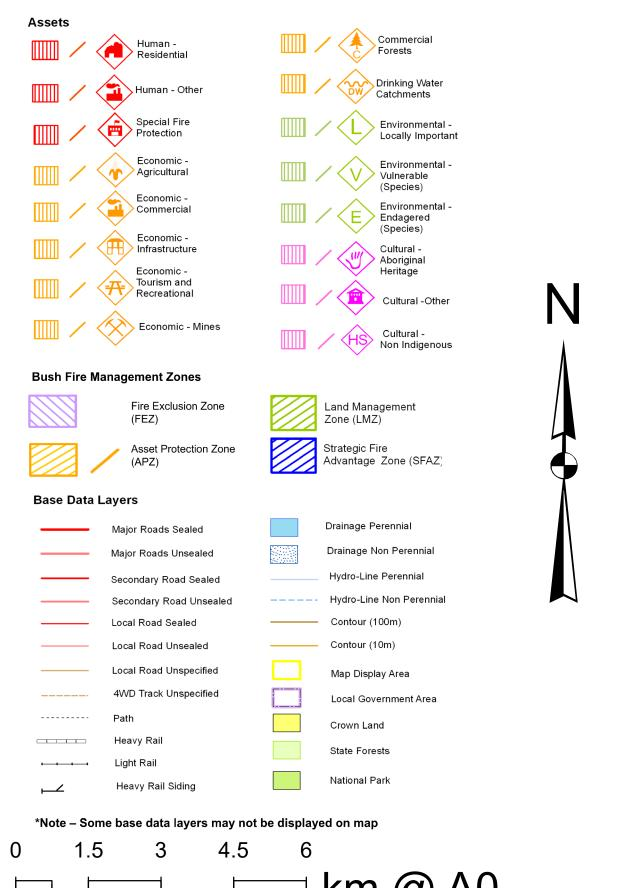
- using the Local Environment Plan/s (LEPs) to control development in areas with a bush fire risk; - varying the standard bush fire danger period as required; - requiring permits during bush fire danger periods

- investigation of bush fire cause; - normal fire suppression activities;

- assessing and managing compliance with strategic fire-fighting resource allocation management systems; - preparation of a S52 Operations Coordination Plan; - fire management plans or plans of management; and - bush fire hazard complaints.

Note on LMZ: All areas not specifically mapped as an APZ, SFAZ or FEZ are considered as LMZ for this risk management plan. For areas identified by an LMZ polygon on the map, please refer to the BFRMP document for the specific land management objectives.

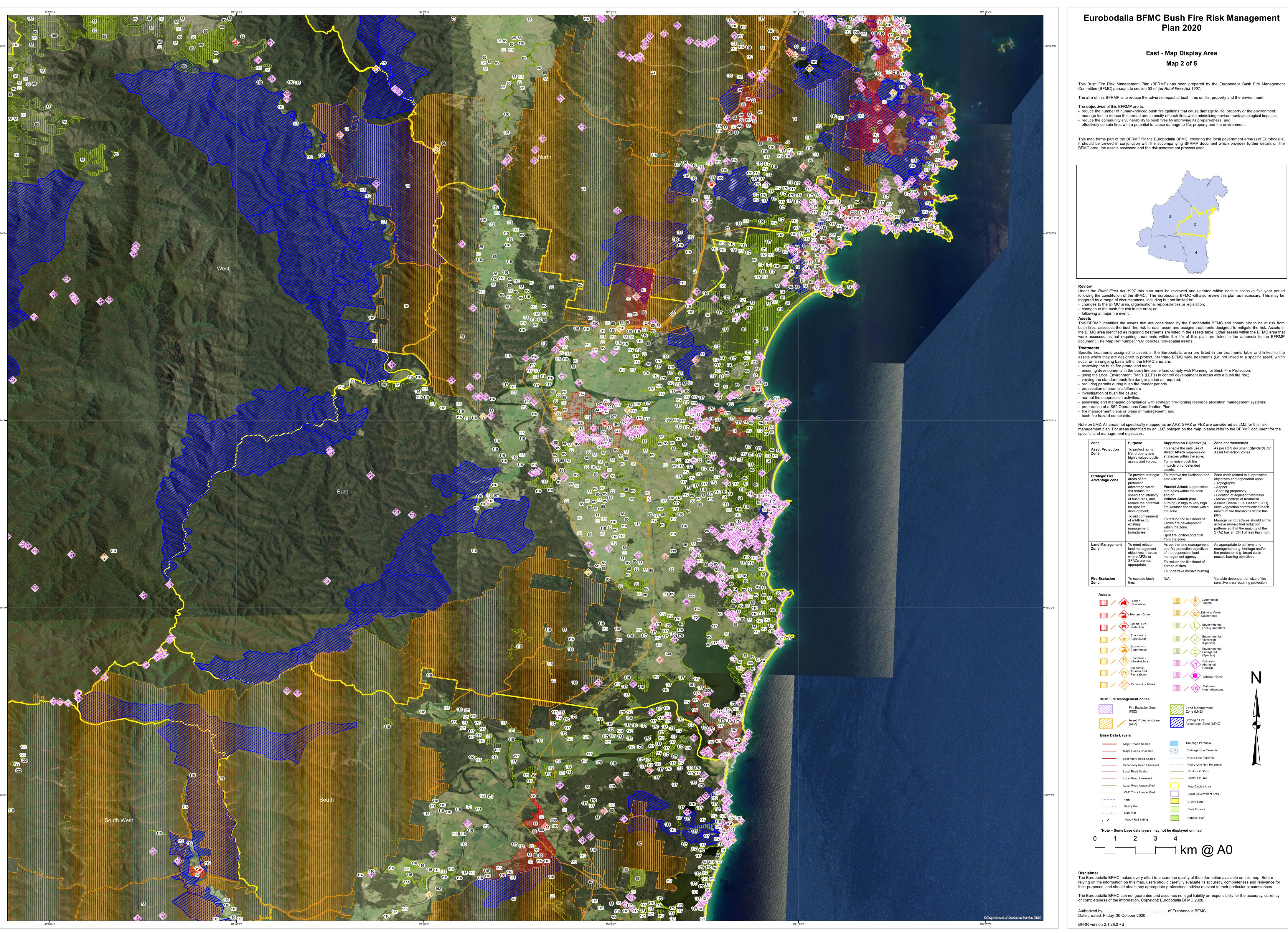




The Eurobodalla BFMC makes every effort to ensure the quality of the information available on this map. Before relying on the information on this map, users should carefully evaluate its accuracy, completeness and relevance for their purposes, and should obtain any appropriate professional advice relevant to their particular circumstances. The Eurobodalla BFMC can not guarantee and assumes no legal liability or responsibility for the accuracy, currency or completeness of the information. Copyright: Eurobodalla BFMC 2020.

.. of Eurobodalla BFMC. Authorized by ... Date created: Friday, 30 October 2020

BFRR version 2.1.28.0 +S



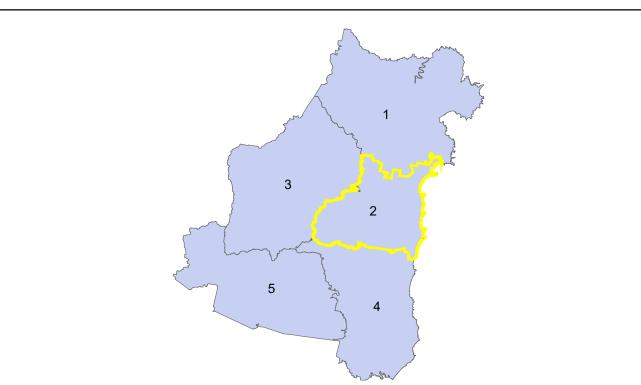
## East - Map Display Area Map 2 of 5

This Bush Fire Risk Management Plan (BFRMP) has been prepared by the Eurobodalla Bush Fire Management Committee (BFMC) pursuant to section 52 of the *Rural Fires Act 1997*.

The **aim** of this BFRMP is to reduce the adverse impact of bush fires on life, property and the environment.

The **objectives** of this BFRMP are to:
- reduce the number of human-induced bush fire ignitions that cause damage to life, property or the environment;
- manage fuel to reduce the spread and intensity of bush fires while minimising environmental/ecological impacts;
- reduce the community's vulnerability to bush fires by improving its preparedness; and
- effectively contain fires with a potential to cause damage to life, property and the environment.

This map forms part of the BFRMP for the Eurobodalla BFMC, covering the local government area(s) of Eurobodalla. It should be viewed in conjunction with the accompanying BFRMP document which provides further details on the BFMC area, the assets assessed and the risk assessment process used.



Under the *Rural Fires Act 1997* this plan must be reviewed and updated within each successive five year period following the constitution of the BFMC. The Eurobodalla BFMC will also review this plan as necessary. This may be triggered by a range of circumstances, including but not limited to:
- changes to the BFMC area, organisational reponsibilities or legislation;
- changes to the bush fire risk in the area; or

## - following a major fire event.

This BFRMP identifies the assets that are considered by the Eurobodalla BFMC and community to be at risk from bush fires, assesses the bush fire risk to each asset and assigns treatments designed to mitigate the risk. Assets in the BFMC area identified as requiring treatments are listed in the assets table. Other assets within the BFMC area that were assessed as not requiring treatments within the life of this plan are listed in the appendix to the BFRMP document. The Map Ref number "NA" denotes non-spatial assets.

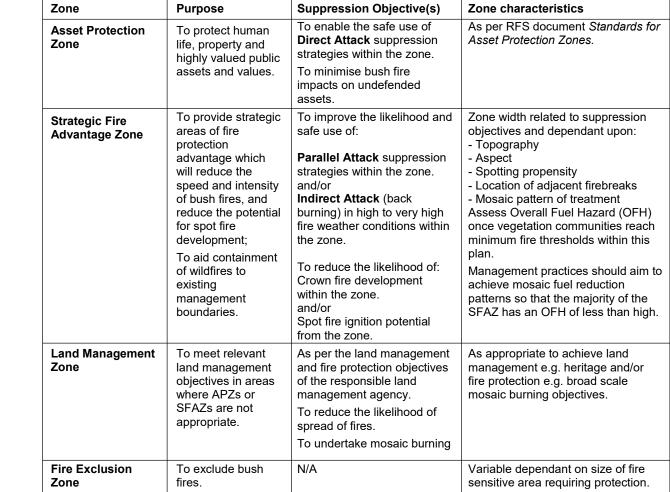
occur on an ongoing basis within the BFMC area are: - reviewing the bush fire prone land map; - ensuring developments in the bush fire prone land comply with Planning for Bush Fire Protection;

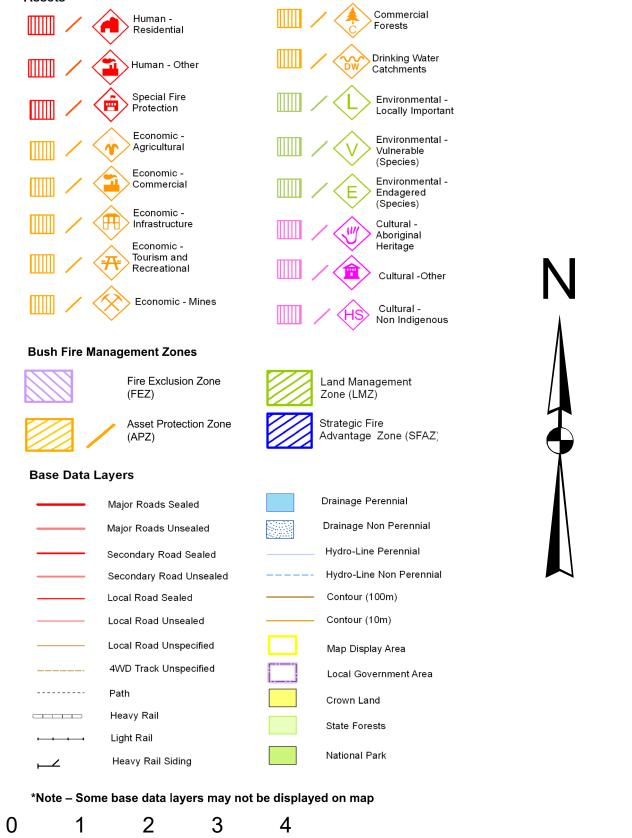
- using the Local Environment Plan/s (LEPs) to control development in areas with a bush fire risk; - varying the standard bush fire danger period as required; - requiring permits during bush fire danger periods - prosecution of arsonists/offenders

#### - investigation of bush fire cause; - normal fire suppression activities;

- assessing and managing compliance with strategic fire-fighting resource allocation management systems; - preparation of a S52 Operations Coordination Plan; - fire management plans or plans of management; and

Note on LMZ: All areas not specifically mapped as an APZ, SFAZ or FEZ are considered as LMZ for this risk management plan. For areas identified by an LMZ polygon on the map, please refer to the BFRMP document for the specific land management objectives.

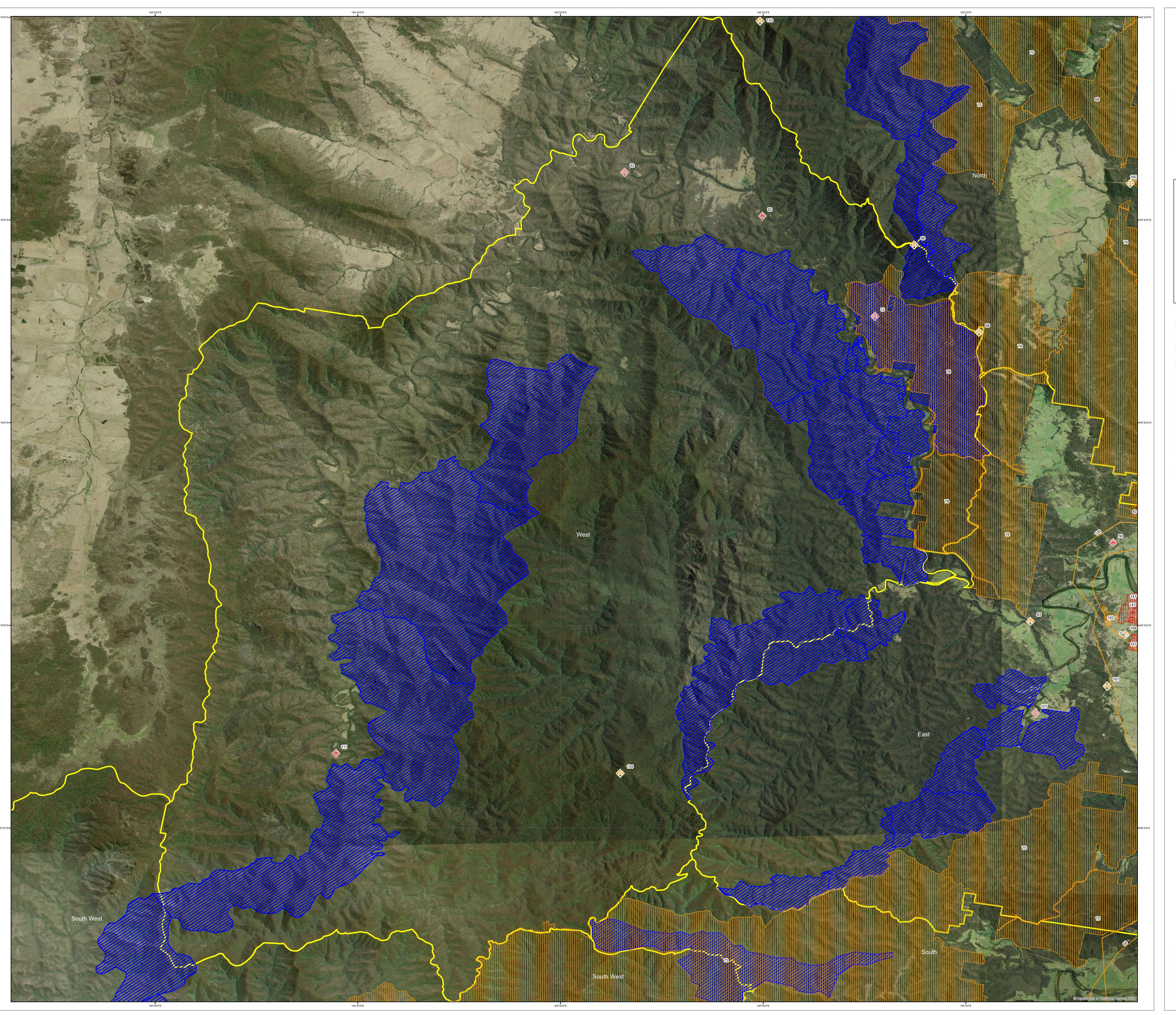




The Eurobodalla BFMC makes every effort to ensure the quality of the information available on this map. Before relying on the information on this map, users should carefully evaluate its accuracy, completeness and relevance for their purposes, and should obtain any appropriate professional advice relevant to their particular circumstances. The Eurobodalla BFMC can not guarantee and assumes no legal liability or responsibility for the accuracy, currency or completeness of the information. Copyright: Eurobodalla BFMC 2020.

.. of Eurobodalla BFMC. Date created: Friday, 30 October 2020

BFRR version 2.1.28.0 +S



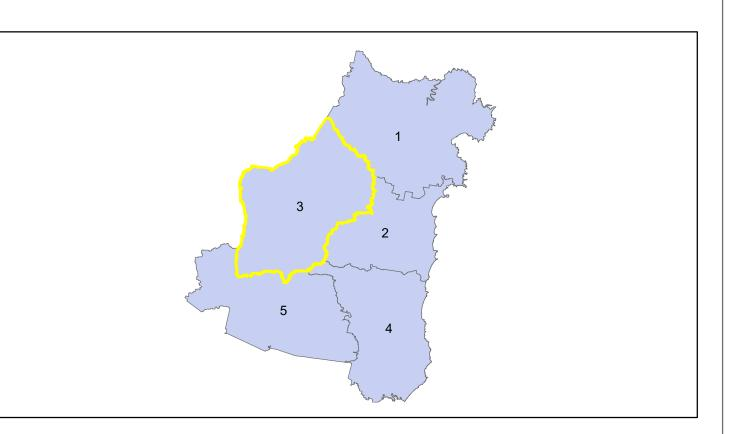
West - Map Display Area Map 3 of 5

This Bush Fire Risk Management Plan (BFRMP) has been prepared by the Eurobodalla Bush Fire Management Committee (BFMC) pursuant to section 52 of the *Rural Fires Act 1997*.

The **aim** of this BFRMP is to reduce the adverse impact of bush fires on life, property and the environment.

The **objectives** of this BFRMP are to:
- reduce the number of human-induced bush fire ignitions that cause damage to life, property or the environment;
- manage fuel to reduce the spread and intensity of bush fires while minimising environmental/ecological impacts;
- reduce the community's vulnerability to bush fires by improving its preparedness; and
- effectively contain fires with a potential to cause damage to life, property and the environment.

This map forms part of the BFRMP for the Eurobodalla BFMC, covering the local government area(s) of Eurobodalla. It should be viewed in conjunction with the accompanying BFRMP document which provides further details on the BFMC area, the assets assessed and the risk assessment process used.



Under the *Rural Fires Act 1997* this plan must be reviewed and updated within each successive five year period following the constitution of the BFMC. The Eurobodalla BFMC will also review this plan as necessary. This may be triggered by a range of circumstances, including but not limited to:
- changes to the BFMC area, organisational reponsibilities or legislation;
- changes to the bush fire risk in the area; or

- following a major fire event.

This BFRMP identifies the assets that are considered by the Eurobodalla BFMC and community to be at risk from bush fires, assesses the bush fire risk to each asset and assigns treatments designed to mitigate the risk. Assets in the BFMC area identified as requiring treatments are listed in the assets table. Other assets within the BFMC area that were assessed as not requiring treatments within the life of this plan are listed in the appendix to the BFRMP document. The Map Ref number "NA" denotes non-spatial assets.

Specific treatments assigned to assets in the Eurobodalla area are listed in the treatments table and linked to the assets which they are designed to protect. Standard BFMC wide treatments (i.e. not linked to a specific asset) which occur on an ongoing basis within the BFMC area are: - reviewing the bush fire prone land map;

- ensuring developments in the bush fire prone land comply with Planning for Bush Fire Protection; - using the Local Environment Plan/s (LEPs) to control development in areas with a bush fire risk; - varying the standard bush fire danger period as required; - requiring permits during bush fire danger periods

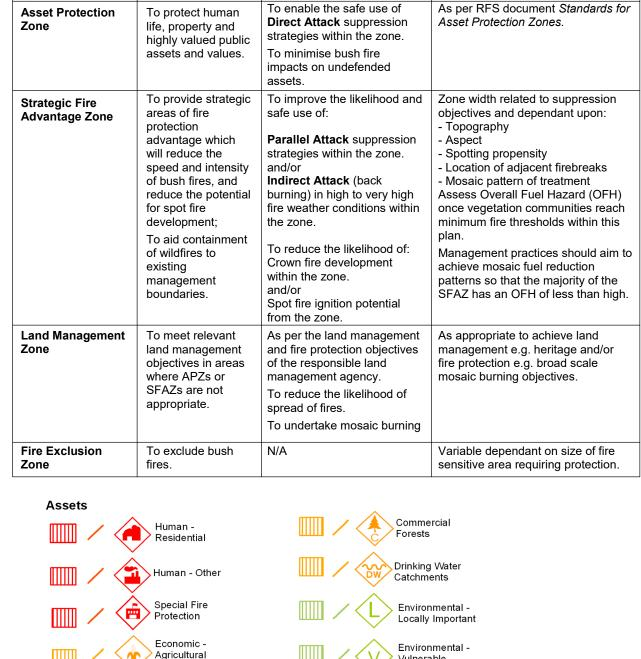
- prosecution of arsonists/offenders investigation of bush fire cause;

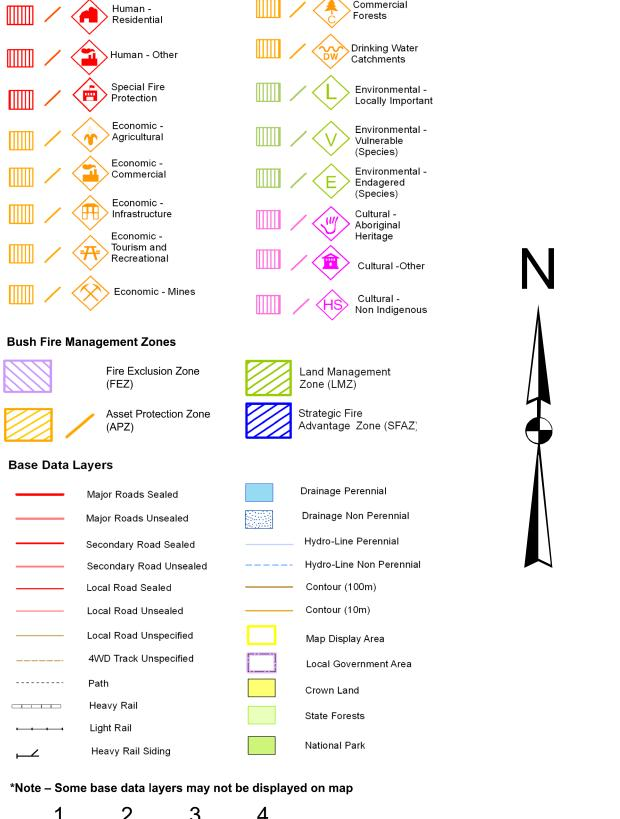
 normal fire suppression activities; - assessing and managing compliance with strategic fire-fighting resource allocation management systems;

- preparation of a S52 Operations Coordination Plan; - fire management plans or plans of management; and - bush fire hazard complaints.

Note on LMZ: All areas not specifically mapped as an APZ, SFAZ or FEZ are considered as LMZ for this risk management plan. For areas identified by an LMZ polygon on the map, please refer to the BFRMP document for the specific land management objectives.

Suppression Objective(s) Zone characteristics

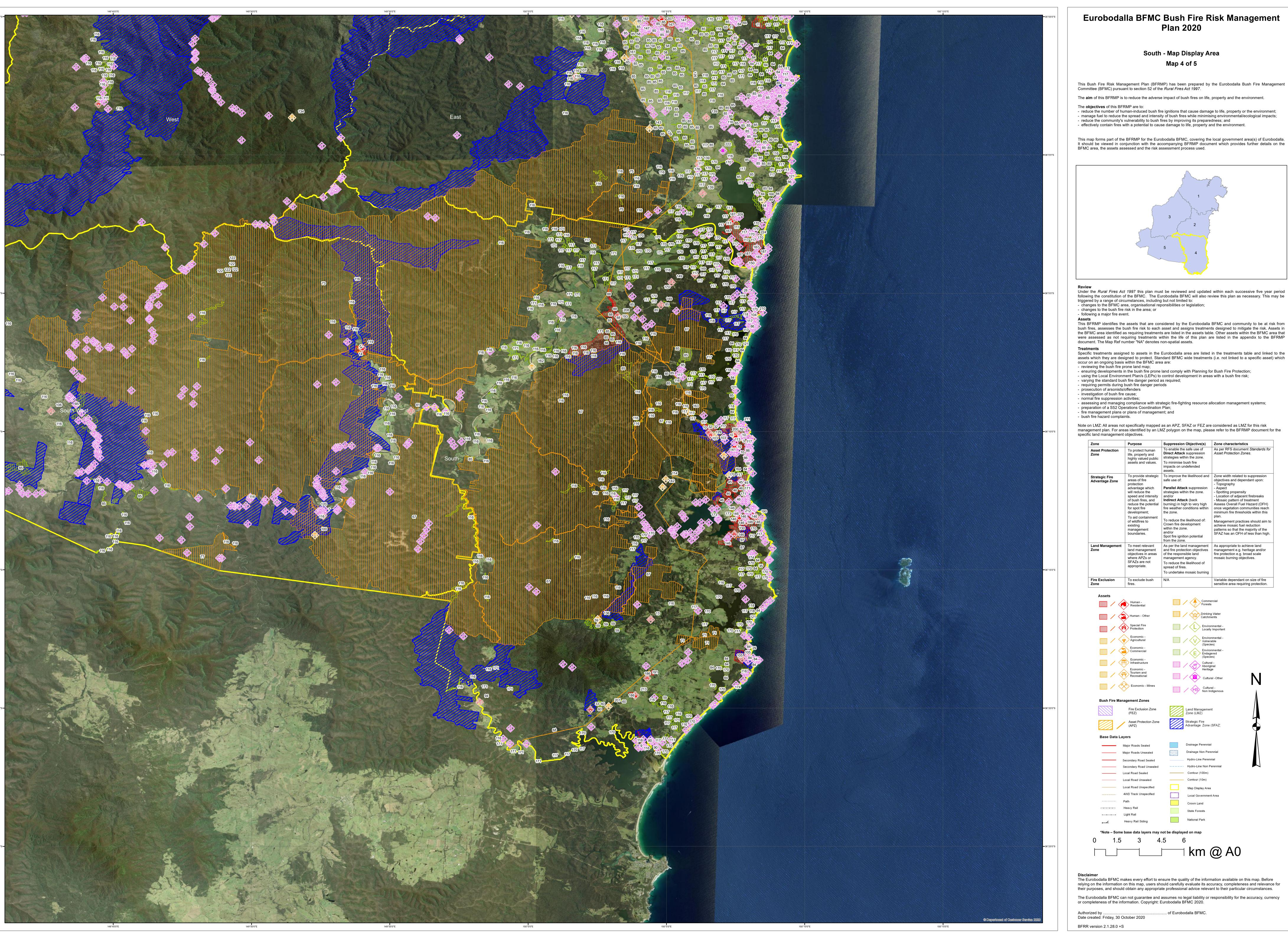




The Eurobodalla BFMC makes every effort to ensure the quality of the information available on this map. Before relying on the information on this map, users should carefully evaluate its accuracy, completeness and relevance for their purposes, and should obtain any appropriate professional advice relevant to their particular circumstances. The Eurobodalla BFMC can not guarantee and assumes no legal liability or responsibility for the accuracy, currency or completeness of the information. Copyright: Eurobodalla BFMC 2020. .. of Eurobodalla BFMC. Authorized by ...

BFRR version 2.1.28.0 +S

Date created: Friday, 30 October 2020



South - Map Display Area Map 4 of 5

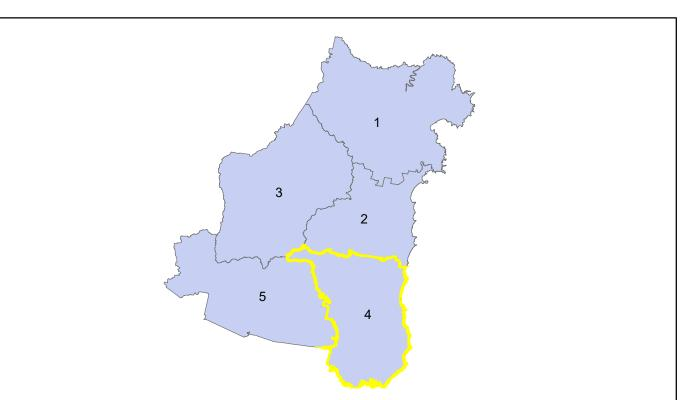
This Bush Fire Risk Management Plan (BFRMP) has been prepared by the Eurobodalla Bush Fire Management Committee (BFMC) pursuant to section 52 of the *Rural Fires Act 1997*.

The **aim** of this BFRMP is to reduce the adverse impact of bush fires on life, property and the environment.

## The **objectives** of this BFRMP are to:

reduce the number of human-induced bush fire ignitions that cause damage to life, property or the environment;
manage fuel to reduce the spread and intensity of bush fires while minimising environmental/ecological impacts;
reduce the community's vulnerability to bush fires by improving its preparedness; and
effectively contain fires with a potential to cause damage to life, property and the environment.

This map forms part of the BFRMP for the Eurobodalla BFMC, covering the local government area(s) of Eurobodalla. It should be viewed in conjunction with the accompanying BFRMP document which provides further details on the BFMC area, the assets assessed and the risk assessment process used.



Under the *Rural Fires Act 1997* this plan must be reviewed and updated within each successive five year period following the constitution of the BFMC. The Eurobodalla BFMC will also review this plan as necessary. This may be triggered by a range of circumstances, including but not limited to:
- changes to the BFMC area, organisational reponsibilities or legislation;
- changes to the bush fire risk in the area; or

- following a major fire event.

This BFRMP identifies the assets that are considered by the Eurobodalla BFMC and community to be at risk from bush fires, assesses the bush fire risk to each asset and assigns treatments designed to mitigate the risk. Assets in the BFMC area identified as requiring treatments are listed in the assets table. Other assets within the BFMC area that were assessed as not requiring treatments within the life of this plan are listed in the appendix to the BFRMP document. The Map Ref number "NA" denotes non-spatial assets.

occur on an ongoing basis within the BFMC area are: - reviewing the bush fire prone land map; - ensuring developments in the bush fire prone land comply with Planning for Bush Fire Protection;

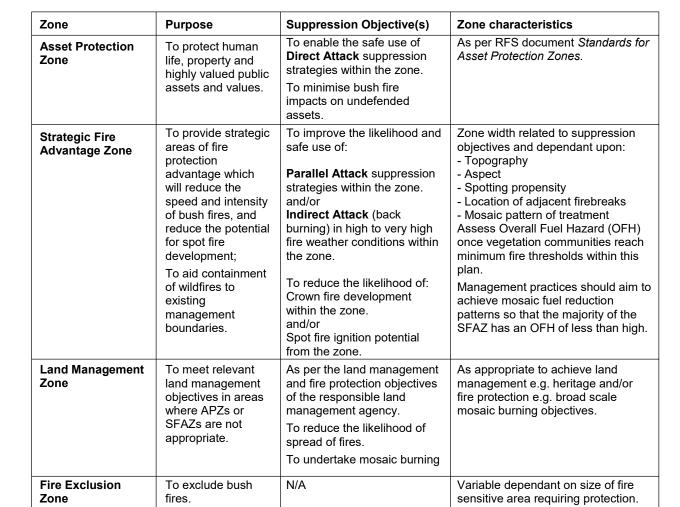
- using the Local Environment Plan/s (LEPs) to control development in areas with a bush fire risk; - varying the standard bush fire danger period as required; - requiring permits during bush fire danger periods

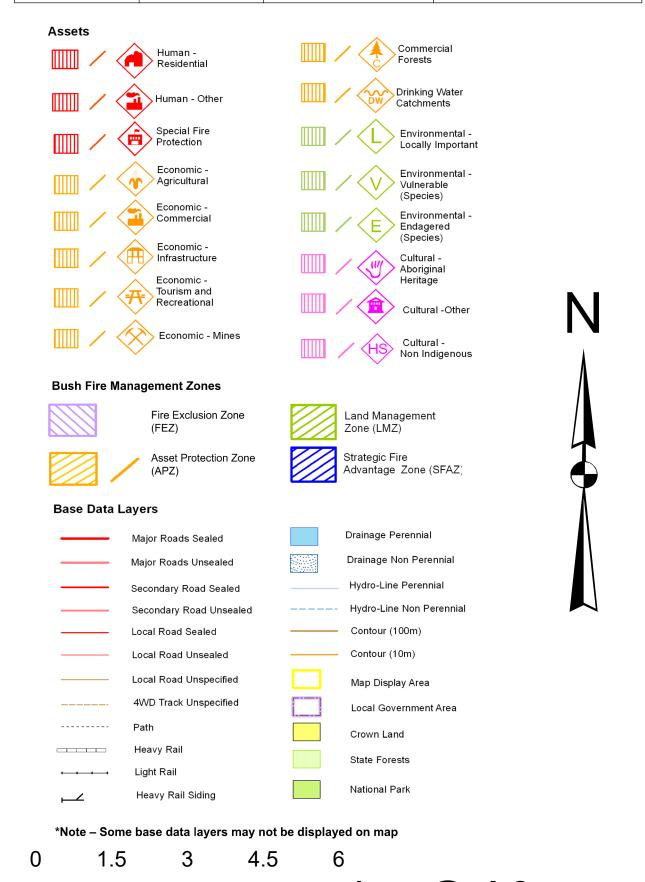
### - prosecution of arsonists/offenders - investigation of bush fire cause;

- normal fire suppression activities;

- assessing and managing compliance with strategic fire-fighting resource allocation management systems; - preparation of a S52 Operations Coordination Plan; - fire management plans or plans of management; and

Note on LMZ: All areas not specifically mapped as an APZ, SFAZ or FEZ are considered as LMZ for this risk management plan. For areas identified by an LMZ polygon on the map, please refer to the BFRMP document for the

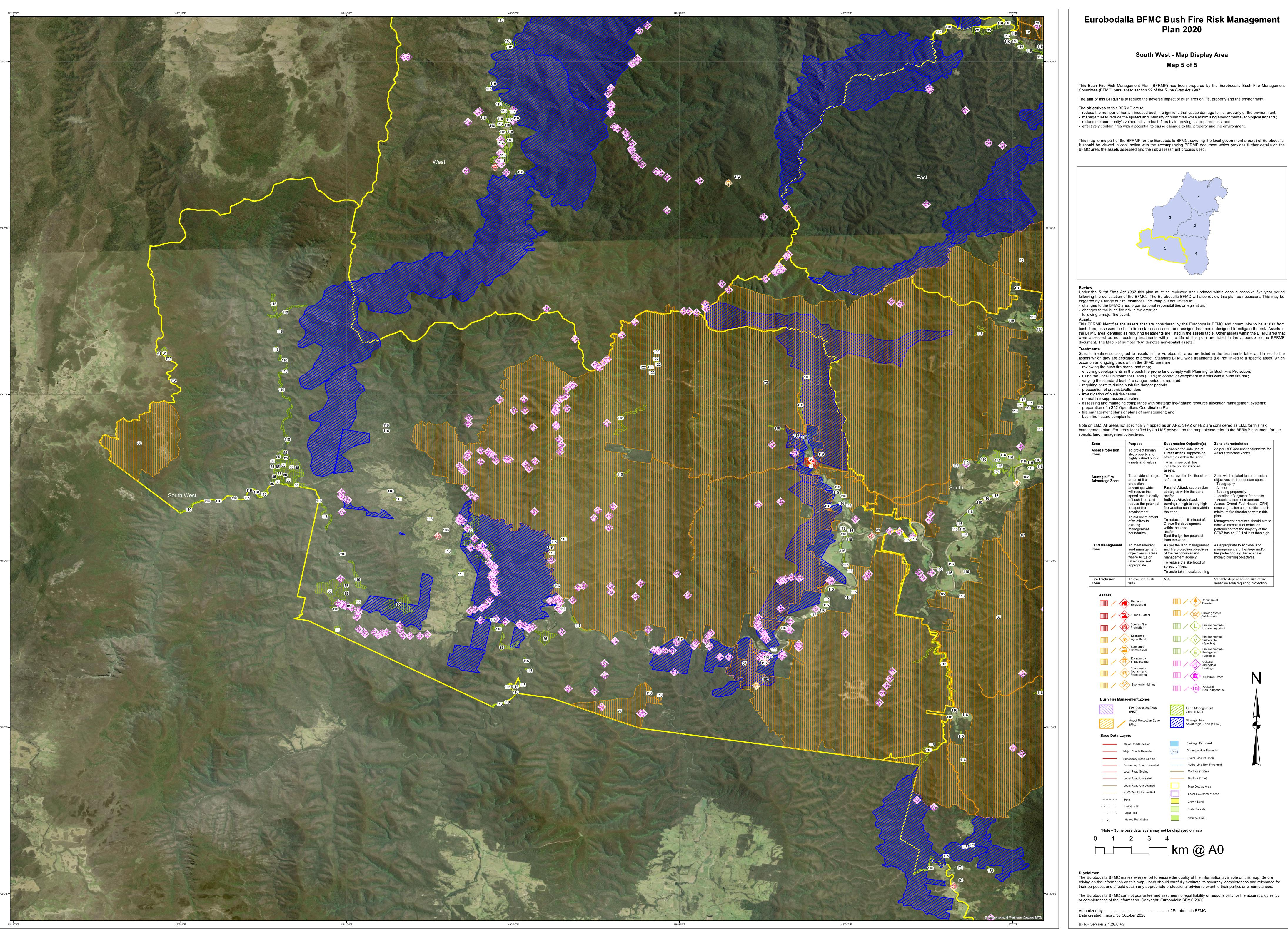




The Eurobodalla BFMC makes every effort to ensure the quality of the information available on this map. Before relying on the information on this map, users should carefully evaluate its accuracy, completeness and relevance for their purposes, and should obtain any appropriate professional advice relevant to their particular circumstances. The Eurobodalla BFMC can not guarantee and assumes no legal liability or responsibility for the accuracy, currency or completeness of the information. Copyright: Eurobodalla BFMC 2020.

.. of Eurobodalla BFMC. Date created: Friday, 30 October 2020

BFRR version 2.1.28.0 +S



## South West - Map Display Area Map 5 of 5

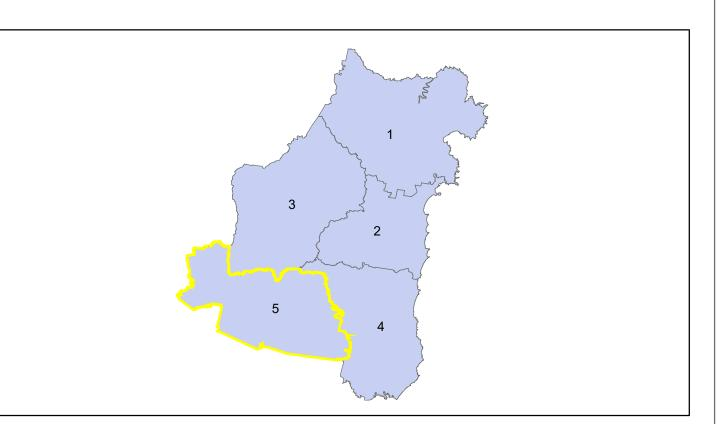
This Bush Fire Risk Management Plan (BFRMP) has been prepared by the Eurobodalla Bush Fire Management Committee (BFMC) pursuant to section 52 of the *Rural Fires Act 1997*.

The **aim** of this BFRMP is to reduce the adverse impact of bush fires on life, property and the environment.

## The **objectives** of this BFRMP are to:

reduce the number of human-induced bush fire ignitions that cause damage to life, property or the environment;
manage fuel to reduce the spread and intensity of bush fires while minimising environmental/ecological impacts;
reduce the community's vulnerability to bush fires by improving its preparedness; and
effectively contain fires with a potential to cause damage to life, property and the environment.

This map forms part of the BFRMP for the Eurobodalla BFMC, covering the local government area(s) of Eurobodalla. It should be viewed in conjunction with the accompanying BFRMP document which provides further details on the BFMC area, the assets assessed and the risk assessment process used.



Under the *Rural Fires Act 1997* this plan must be reviewed and updated within each successive five year period following the constitution of the BFMC. The Eurobodalla BFMC will also review this plan as necessary. This may be triggered by a range of circumstances, including but not limited to:
- changes to the BFMC area, organisational reponsibilities or legislation;
- changes to the bush fire risk in the area; or

## - following a major fire event.

This BFRMP identifies the assets that are considered by the Eurobodalla BFMC and community to be at risk from bush fires, assesses the bush fire risk to each asset and assigns treatments designed to mitigate the risk. Assets in the BFMC area identified as requiring treatments are listed in the assets table. Other assets within the BFMC area that were assessed as not requiring treatments within the life of this plan are listed in the appendix to the BFRMP document. The Map Ref number "NA" denotes non-spatial assets.

#### assets which they are designed to protect. Standard BFMC wide treatments (i.e. not linked to a specific asset) which occur on an ongoing basis within the BFMC area are: - reviewing the bush fire prone land map;

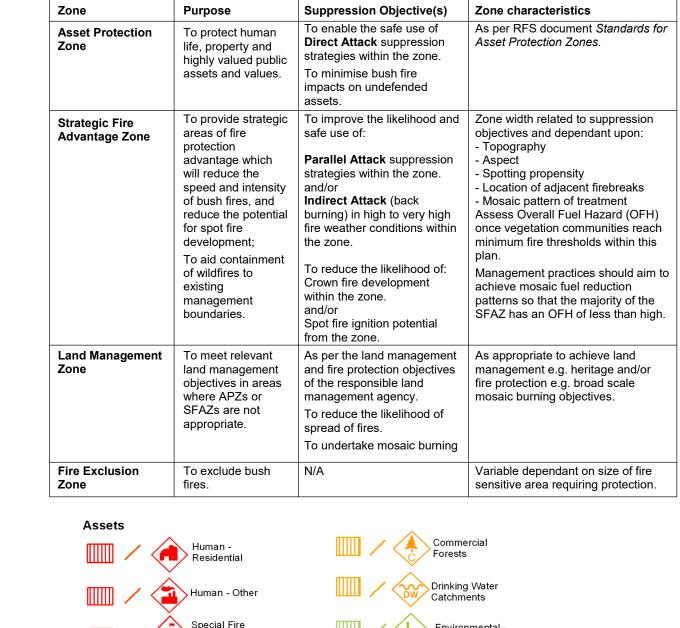
- ensuring developments in the bush fire prone land comply with Planning for Bush Fire Protection; - using the Local Environment Plan/s (LEPs) to control development in areas with a bush fire risk; - varying the standard bush fire danger period as required; - requiring permits during bush fire danger periods

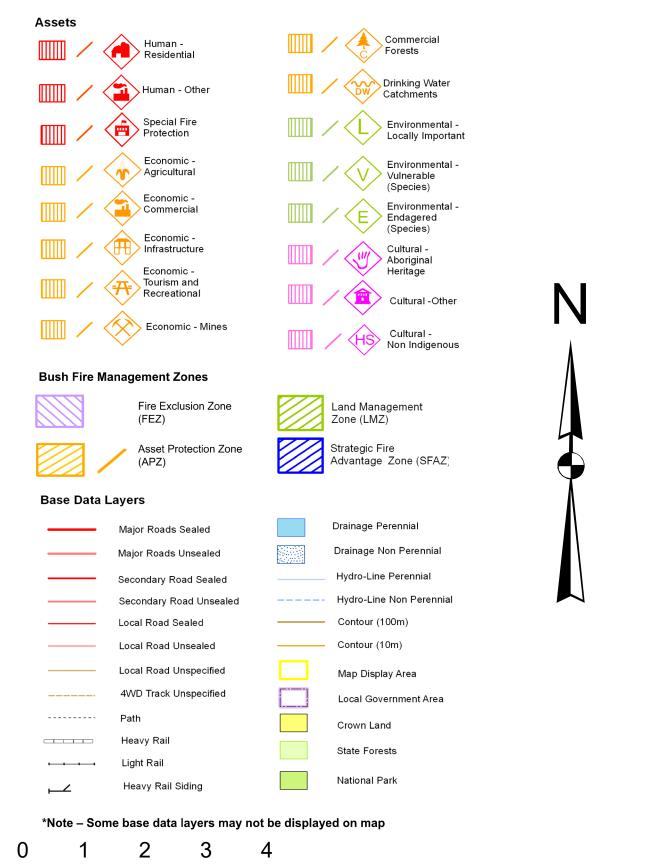
### - investigation of bush fire cause; - normal fire suppression activities;

- assessing and managing compliance with strategic fire-fighting resource allocation management systems; - preparation of a S52 Operations Coordination Plan;

- fire management plans or plans of management; and - bush fire hazard complaints.

Note on LMZ: All areas not specifically mapped as an APZ, SFAZ or FEZ are considered as LMZ for this risk management plan. For areas identified by an LMZ polygon on the map, please refer to the BFRMP document for the specific land management objectives.





The Eurobodalla BFMC makes every effort to ensure the quality of the information available on this map. Before relying on the information on this map, users should carefully evaluate its accuracy, completeness and relevance for their purposes, and should obtain any appropriate professional advice relevant to their particular circumstances. The Eurobodalla BFMC can not guarantee and assumes no legal liability or responsibility for the accuracy, currency or completeness of the information. Copyright: Eurobodalla BFMC 2020.

.. of Eurobodalla BFMC.

□\_\_\_ km @ A0

Date created: Friday, 30 October 2020

BFRR version 2.1.28.0 +S