

GET READY FOR A BUSH FIRE

There are four simple steps to get ready for a bush fire:











Get prepared for the Bush Fire Season and make your Bush Fire Survival Plan now.

Go to www.myfireplan.com.au and discuss with your family what to do if a fire starts near you.



Bush Fire Survival Map



Coolatai

What is Your Bush Fire Threat?

You and your property are likely to be directly impacted by flame deadly levels of radiant heat, significant embers and smoke from a bush fire. The risk of death and property destruction from bush fire is greatest in this area. Leaving early is your safest option.



Radiant Heat Impact

You and your property are likely to be impacted by deadly levels of radiant heat, significant embers and smoke from a bush fire. You and your property must be well prepared if you choose to stay and defend.



Ember Impact

You and your property are likely to be impacted by radiant heat, significant embers and smoke from a bush fire. You and your property must be well prepared if you choose to stay and defend.



Be Aware

Embers can cause fires kilometres from the main fire and can impact on houses up to one hour before the fire arrives and several hours after the fire has passed. It only takes one ember to ignite your house and property. Ensure that you and your property are well prepared and monitor your property carefully during a bush fire.



NOTE: Impact areas have been prepared at a community level and are based on an Extreme Fire Danger Rating. Information provided on this map is not to be used for building / planning purposes.

Homes designed and prepared for bushfire are more resistant to the effects of flame contact, radiant heat and ember attack.



Neighbourhood Safer Place

Neighbourhood Safer Places are a Place of Last Resort during a bush fire. Have you identified a Neighbourhood Safer Place and Other Safer

Your nearest Neighbourhood Safer Place is located at: Coolatai Sportsground

Wallangra Rd., Coolatai



Main Road Roads may become impassable during a bush fire Your safest option is to Leave Early.

Locations in your Bush Fire Survival Plan?



Leaving early means leaving LONG before a bush fire is in your area. On days of Catastrophic fire danger you

Your Bush Fire Survival Options



Know the Fire Danger Rating Stay and Defend a Well **Prepared Property**

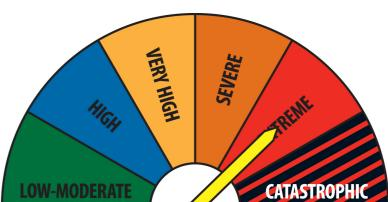
Have a Back Up Plan!

Stay informed about local fire conditions. Check the NSW RFS website or listen to the local emergency radio broadcaster for information on the Fire Danger Rating and Bushfire Alert Level.

Alert Levels

A fire has started. There is no immediate anger. Stay up to date in case the situation

Bush Fire Alert. You may be in danger and need to take action immediately. Any delay now puts



Watch and Act There is a heightened level of threat. Condition are changing and you need to start taking action

now to protect you and your family. An Emergency Warning is the highest level of

The needle indicates the Fire Danger Rating.

SURVIVE.

KEEP YOURSELF INFORMED

Emergency Local Broadcaster ABC Local Radio 819 AM (Glen Innes) ABC Local Radio 107.9 FM (Ashford)

www.twitter/nswrfs

BFMC Approval: March 2018

Traffic Information Line: 132 701 www.facebook.com/nswrfs

PREPARE.

1800679737



Fires Near Me smart phone application My Road Info smart phone application

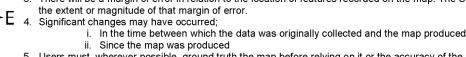
PRODUCTION INFORMATION

Base Data: LPI Cadastral and Topographical Databases Map Projection: GCS GDA 1994

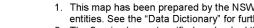
Produced by: NSW Rural Fire Service

WARNING INFORMATION

 This map has been prepared by the NSW Rural Fire Service ("The Service") using data supplied to it by other agencies and entities. See the "Data Dictionary" for further information about the sources of this data. The Service has not verified or checked the data used to prepare this map. The map may contain errors and omissions. The Service has not made any attempt to ground truth the map. 3. There will be a margin of error in relation to the location of features recorded on the map. The Service is unable to specify



5. Users must, wherever possible, ground truth the map before relying on it or the accuracy of the map or the information



i. In the time between which the data was originally collected and the map produced; and

recorded on the map for any purpose. 6. The Service accepts no responsibility for any injury loss or damage arising from the use of this map or any errors or omissions in the information recorded on the map.